## PHASE I ENVIRONMENTAL SITE ASSESSMENT

OF THE PROPERTY KNOWN AS:

9463 - 9477A Slope Street Santee, CA 92071

**Prepared for:** 

New West Investment Inc. 565 North Magnolia Avenue El Cajon, CA 92020

**Prepared by:** 

ROYAL ENVIRONMENTAL SERVICES, INC. 4704 50<sup>th</sup> Street San Diego, California 92115 Phone (619) 985-6363

> As of: August 10, 2020

This report was prepared for the sole use of the party noted within. No part of this report may be used, relied upon, or reproduced without the express written consent of Royal Environmental Services, Inc.

1.0	EXECUTIVE SUMMARY	••••••••••••••••••••••••••••••	.1
2.0	INTRODUCTION		.2
2.1	PURPOSE OF ASSESSMENT	2	
2.2	SPECIAL TERMS AND CONDITIONS	2	
2.3	LIMITATIONS AND EXCEPTIONS		
3.0	SITE DESCRIPTION		.4
3.1	LOCATION		
3.2	SITE AND VICINITY CHARACTERISTICS		
3.3	DESCRIPTION OF STRUCTURES AND OTHER IMPROVEMENTS		
3.4	CURRENT USES OF THE PROPERTY		
3.5	CURRENT USES OF ADJOINING PROPERTIES		
4.0	RECORDS REVIEW AND RESULTS OF SEARCH		.5
4.1	STANDARD SOURCES USED		
4.2	ADDITIONAL RECORD SOURCES	9	
4.3	PHYSICAL SETTING SOURCES		
4.4	HISTORICAL USES OF THE PROPERTY		
5.0	INFORMATION FROM SITE RECONNAISSANCE		13
5.1	OVERALL SITE CONDITION		
5.2	HISTORICAL USTS		
5.3	ASTS		
5.4	DRUMS		
5.5	ADDITIONAL ENVIRONMENTAL CONCERNS	14	
6.0	INTERVIEWS	1	4
7.0	FINDINGS	1	15
8.0	CONCLUSIONS	1	15
9.0	CLOSING	1	15
10.0	REFERENCES	1	15

## FIGURES

Eiguro 1	Site Location Man
Figure 1	Site Location Map

- Figure 2 Figure 3 Site Map Site Detail Map

## APPENDICES

- Appendix A Appendix B Appendix C
- Supporting Documentation Photographs Environmental Data Resources, Inc. (EDR) Reports

## **1.0 EXECUTIVE SUMMARY**

Royal Environmental Services, Inc. (RES) conducted a Phase I Environmental Site Assessment (ESA) for New West Investment Inc. (Client) for the site located at 9463-9477A Slope Street, Santee, California (Figures 1 and 2). RES understands that the Client has owned the property for at least six years and requested this Phase I as part of submitting proposed development plans for the property. The planned development for the site is for single family residences. The greater surrounding area consists of residential uses to the north, west and south, and a large commercial property to the east.

Historical topographic maps depict the general area of the subject site had some human activity and development as early as 1893 with Mission Gorge Road and Cuyamaca Boulevard shown on the topographic map of 1893. However available maps do not depict roads to the area of the site until through 1948. By 1939 several streets are extended south from Mission Gorge Road. No property use such as agriculture is depicted for the site or nearby area through 1948. The site appears to have been first developed with a residence between 1949 and 1953. Available information indicates residential use of the property since that time.

Regulatory agency database, EDR Database Listings and GeoTracker did not indicate any records for the subject site including for historical use of underground storage tanks (USTs) or a hazardous materials business plan for the use of regulated amounts of gasoline or diesel fuel, or the storage and disposal of hazardous materials.

Regulatory agency database review found records pertaining to businesses within the ASTM search radius for historical use of underground storage tanks and hazardous materials. Reports in the public record indicate impacted soil and/or groundwater from these activities were limited to those properties and would not affect the site.

To the extent practicable, RES observed no onsite activities or conditions that would be considered a recognized environmental concern for the intended use of the subject site as future single residential family homes. To the extent practicable, RES observed no offsite activities or conditions that would be considered a recognized environmental concern. Based on RES's site reconnaissance, historical review, and regulatory agency database review, no additional investigation is recommended at this time as part of developing the site as a residential development.

### 2.0 INTRODUCTION

## 2.1 PURPOSE OF ASSESSMENT

At the request of New West Investment Inc. (Client), Royal Environmental Services, Inc. (RES) conducted a Phase I ESA and performed a windshield survey of the vincinity of the site and walk through on August 5, 2020 to observe the current conditions of the site. The purpose of this assessment is to identify, to the extent feasible pursuant to the processes prescribed herein, "recognized environmental conditions" (RECs) on or related to the property, as that term is defined in the American Society of Testing Materials (ASTM) Standard E1527-13, Standard Practice for a Phase I ESA.

### 2.2 SPECIAL TERMS AND CONDITIONS

### 2.2.1 Guidelines

This report generally conforms to the format outlined by ASTM for the execution of environmental hazard assessments pertaining to commercial projects in addition to the ASTM Standards E-1527-13, Standard Practices for a Phase I ESA ("The ASTM Standard"). This information will be used to evaluate potential environmental liabilities associated with the site. The term *"recognized environmental conditions"* is defined as *"the presence or likely presence of any hazardous substances or petroleum products in, on or at a property (1) due to release to the environment; (2) under conditions indicative of a release to the environment; or (3) under conditions that pose a material threat of a future release to the environment. De minimis conditions are not recognized environmental conditions."* 

It is not sufficient to establish a property feature as a "recognized environmental condition" just because it exists. In order to establish a property feature as a "recognized environmental condition", there "must be compelling evidence that either 1) the hazardous substance or petroleum product was released from its container or operation onto (or into) the surface or 2) by virtue of the condition of the container or state of the operation that stores or handles such products, there is reasonable concern in the foreseeable future that such materials will be released to the surface of the property."

The term "historical recognized environmental condition" or HREC is defined as "a past release of any hazardous substances or petroleum products that has occurred in connection with the property and has been addressed to the satisfaction of the applicable regulatory authority or meeting unrestricted use criteria established by the regulatory authority, without subjecting the property to any required controls such as property use restrictions, activity and use limitations, industrial or engineering controls." This term is addressed to clarify that "historical recognized environmental conditions" describe conditions where past releases were addressed at a property to the level of allowing for unrestricted residential use. In addition, a HREC is an environmental condition which in the past would have been considered a recognized environmental condition, but which may or may not be considered a recognized environmental condition currently. If a past release of any hazardous substances or petroleum products has occurred in connection with the site and has been remediated, with such remediation accepted by the responsible regulatory agency, this condition shall be considered a historical recognized environmental condition and included in the findings section of the Phase I ESA report. If the HREC is determined to be a REC at the time of the Phase I ESA, it shall be identified as such.

The term "controlled recognized environmental condition" or CREC is defined as "a recognized environmental condition resulting from a past release of hazardous substances or petroleum products that has been addressed to the satisfaction of the applicable regulatory authority, (for example as evidenced by a no further action letter or equivalent, or meeting risk-based criteria established by regulatory authority), with hazardous substances or petroleum products to remain in place subject to the implementation of required controls such as property use restrictions, activity and use limitations, institutional controls or engineering controls". The term CREC describes the condition where previous releases at properties that underwent risk-

based closures were addressed, but contaminants are allowed to remain in place under certain conditions or restrictions.

The term *De Minimis* refers to a condition(s) that generally does not present a threat to human health or the environment and that generally would not be the subject of an enforcement action if brought to the attention of appropriate governmental agencies. Conditions determined to be *De Minimis* are not recognized environmental conditions nor controlled recognized environmental conditions.

The ASTM guidance defines "material threat" as "...a physically observable or obvious threat, which is reasonably likely to lead to a release that, in the opinion of the environmental professional, is threatening and might result in impact to public health or the environment."

## 2.3 LIMITATIONS AND EXCEPTIONS

## 2.3.1 Confidentiality

The following Phase I was prepared for use by the Client as limited by the terms of the proposal and contract between the Client and RES. The report is confidential and no other person or entity may rely on this or any part thereof without the written consent of RES. Such third party consent may require payment of a fee to RES.

## 2.3.2 Inclusions

A Phase I ESA by definition is limited to the above scope. Information sources that RES uses for the assessment are limited to the following:

- Review of standard environmental records, physical setting records, and historical records obtained partially from a commercially available records research company (EDR).
- Visual assessment made during site inspections.
- Interviews with persons with knowledge concerning the property.
- Review of aerial photographs.

## 2.3.3 Exclusions

The assessment does not include:

- Knowledge or experience of the user or owner about the subject site or surrounding areas which could affect RES conclusions, but which has not been provided to RES.

\_

Modeling of vapor intrusion from impacted groundwater and soil underlying the site.

## 2.3.4 Nature of Investigation

RES's investigation has been conducted to the professional standards current at the time of performance. This assessment cannot wholly eliminate uncertainly regarding the potential for such conditions, but is intended to reduce uncertainty regarding the potential for such conditions, and is intended to reduce uncertainty regarding such potential within reasonable cost and time constraints. If the assessment reveals evidence of a REC that has not been addressed, a Phase II ESA may be necessary.

RES makes no other warranty or representation. RES's conclusions do not constitute an exhaustive study of the subject site or a certification of the absence of any physical defects. The conclusions do represent a diligent and prudent review of available data within established time and cost constraints. RES's conclusions are made on the basis of this data without regard to economic consequences created thereby.

## 2.3.5 Date of Investigation

RES observed the conditions at the subject site described in this report on August 5, 2020. Continuing investigation may identify new information not disclosed herein. Changes in the conditions of the subject site and future information generated regarding these matters may result in the need for re-examination.

## 2.3.6 Reliance on Information

RES conducted this assessment in general accordance with the ASTM Standard 1527-13. Through the course of this assessment, RES has relied on information provided by third party sources including independent environmental database research firms, government agencies, third-party vendors, previous studies by others and present or past owners of the property. RES is not required to verify this information independently unless RES has actual knowledge that certain information is incorrect or unless it is obvious that the information is incorrect based on other information obtained during the assessment.

## 2.3.7 Report "Shelf Life"

This report is presumed valid for Client use for 180 days following the date prepared by RES. It should not be relied upon beyond this period without first consulting RES or another environmental firm, which subscribes to the ASTM standard regarding the need for an updated investigation.

### 2.3.8 User's Responsibilities

The Client is responsible for advising RES of certain matters relating to the property which may impact the conclusions of the assessment such as:

- Environmental liens recorded against the subject site;
- User's specialized knowledge or experience material to possible recognized environmental conditions on the subject site;
- User's knowledge that the sale price of the subject site is significantly lower than market value, thus potentially indicating a known defect.

#### 2.3.9 **Previous Investigations**

The Client provided no previous environmental investigations for the site. The Client provided a preliminary development map; a copy is included in Appendix A-Supporting Documentation.

## 3.0 SITE DESCRIPTION

## 3.1 LOCATION

The subject site is a rectangular shaped residential zoned property located south of Slope Street at the corner with Rhone Road in Santee, California. The site is bounded by Slope Street to the north, single family residential properties on the west, a large single commercial property on the east and Weld Boulevard on the south (Figure 2). The site consists of one parcel Assessor's Parcel Number (APN) 384-23-203.

## **3.2 SITE AND VICINITY CHARACTERISTICS**

The approximate outline of the subject site is depicted on Figure 2. The site is approximately 236 feet west to east and 430 feet north to south, approximately 2.48 acres. The site is topographically variable. The surface generally slopes down from the south to north and from west to east. This surface is modified by an approximately 3 to 5 foot deep drainage that originates at the base of a moderately steep 30 foot high slope on the south of the site and trends northeast across the site to the northeastern side of the site. Surface elevations range from 413 to 436 feet above msl. Photographs of the subject site and adjacent properties are included in Appendix B.

## 3.3 DESCRIPTION OF STRUCTURES AND OTHER IMPROVEMENTS

The subject site is currently supports two single-family residential dwellings; the majority of the site is undeveloped.

## 3.4 CURRENT USES OF THE PROPERTY

The subject site is currently supports two single family dwellings. One of the dwellings is vacant with boarded up windows and doors, the other dwelling is occupied. A 40 foot shipping container used for storage by the resident is present near the occupied dwelling.

## 3.5 CURRENT USES OF ADJOINING PROPERTIES

The subject site is located in an area of residential use with commercial properties east of the site.

The following adjacent properties were visually assessed to the extent practicable during the site visit:

North:	Slope Street beyond which are single family residences.
West:	Single family residences.
South:	Weld Boulevard beyond which are single-family residences.
East:	A large commercial property with two large buildings occupied by commercial businesses.

## 4.0 RECORDS REVIEW AND RESULTS OF SEARCH

## 4.1 STANDARD SOURCES USED

RES conducted a review of the appropriate Federal and State environmental records in general accordance with the ASTM Practice E1527-13 in order to identify sites or facilities with known environmental conditions, which could have an adverse impact on the Property. These data were obtained from a contracted data research firm, Environmental Data Resources (EDR), and are assumed to be complete and accurate. The Environmental Data Resources Radius Map with GeoCheck report (the EDR report).

In addition, RES conducted a review of supplemental Federal, State and local environmental records to enhance and supplement the Federal and State sources required within the ASTM Practice E1527-13. The supplemental environmental data included information obtained from Federal and State databases; county or local environmental records obtained from the county health or environmental department; state environmental records obtained from the state environmental offices; and site-specific data records (if available) obtained from the subject site.

RES reviewed environmental information provided by Environmental Data Resources, Inc. (EDR) to identify recognized environmental conditions on the subject site and surrounding areas. A copy of the EDR reports are provided in Appendix C with an effective date of July 24, 2020 as noted on the front page of the report. Table 2 incorporates regulatory search summaries of both reports. Detailed information of the search can be found in the appropriate EDR report. The latest government agency updates for individual databases are noted in the last section of the EDR report labeled "Government Records Searched/Data Currency Tracking." The subsection headings below are keyed to the headings of the EDR descriptions.

Table 2: Regulatory Search Summary						
List	Search Radius (miles)	Subject Site	< 1/8 mi.	1/8 - 1/4 mi.	1/4 - 1/2 mi.	1/2 - 1 mi.
NPL	1	None	None	None	None	None
PROPOSED NPL	1	None	None	None	None	None
NPL LIENS	1	None	None	None	None	N/A
Delisted NPL	1	None	None	None	None	None
FEDERAL FACILITY	1/2	None	None	None	None	N/A
SEMS	1/2	None	None	None	None	N/A
CERC-NFRAP	1/2	None	None	None	None	N/A
CORRACTS	1	None	None	None	None	None
RCRA TSDF	1/2	None	None	None	None	N/A
RCRA GEN-Large	1/4	None	None	None	N/A	N/A
RCRA GEN-Small	1/4	None	1	1	N/A	N/A
RCRA GEN-Very Small	1/4	None	None	None	N/A	N/A
RCRA NON-GEN	1/4	None	1	1	N/A	N/A
LUCIS	1/2	None	None	None	None	N/A
US ENG CONTROLS	1/2	None	None	None	None	N/A
US INST CONTROLS	1/2	None	None	None	None	N/A
ERNS	Site	None	N/A	N/A	N/A	N/A
RESPONSE	1	None	None	None	None	None
CA ENVIROSTOR	1	None	None	None	None	10
SWF/LF	1/2	None	None	None	1	N/A
COUNTY LUST	1/2	None	None	1	2	N/A
STATE LUST	1/2	None	None	2	3	N/A
INDIAN LUST	1/2	None	None	None	None	N/A
CA SLIC	1/2	None	None	None	1	N/A
FEMA UST	1/4	None	None	None	N/A	N/A
UST	1/4	None	1	1	N/A	N/A
AST	1/4	None	None	1	N/A	N/A
INDIAN UST	1/4	None	None	None	N/A	N/A
VCP/INDIAN VCP	1/2	None	None	None	None	N/A
STATE BROWNFIELDS	1/2	None	None	None	None	N/A
US BROWNFIELDS	1/2	None	None	None	None	N/A
SWAT	1/2	None	None	None	None	N/A
CERS HAZ Waste	1/4	None	2	None	N/A	N/A
TOXIC PITS	1	None	None	None	None	None
SWEEPS UST	1/4	None	None	1	N/A	N/A
HIST UST	1/4	None	None	2	N/A	N/A
CERS TANKS	1/4	None	1	None	N/A	N/A
DEED	1/2	None	None	None	None	N/A
FINDS	Site	None	None	N/A	N/A	N/A
ЕСНО	Site	None	None	N/A	N/A	N/A
UXO	1	None	None	None	None	1
CORTESE	1/2	None	1	1	None	N/A
DRYCLEANERS	1/4	None	None	None	N/A	N/A
Haznet	Site	None	None	N/A	N/A	N/A

RES' review of the EDR report identified the following:

Table 2: Regulatory Search Summary						
List	Search Radius (miles)	Subject Site	< 1/8 mi.	1/8 - 1/4 mi.	1/4 - 1/2 mi.	1/2 - 1 mi.
Hist. Cortese	1/2	None	None	1	1	N/A
NOTIFY Prop 65	1	None	None	None	None	3
HWTS	Site	None	N/A	N/A	N/A	N/A
HIST AUTO STATIONS	1/8	None	None	N/A	N/A	N/A
HIST DRYCLEANERS	1/8	None	None	N/A	N/A	N/A
<b>Recovered Gov. Rec LUST</b>	Site	None	N/A	N/A	N/A	N/A

Note: "N/A" indicates not applicable, as the search distance was less than the corresponding distance. For a complete list of abbreviations with greater discussion, see the EDR environmental database report attached in the Appendices.

## LIST OF DEFINITIONS OF ABBREVIATIONS AND DATABASES

NPL	National Priorities List (Superfund)
PROPOSED NPL	Sites proposed to be added to the NPL
NPL LIENS	EPA liens against properties that are liable for remedial action expenditures
Delisted NPL	Sites removed from NPL list where no further response is appropriate
CERCLIS	Comprehensive Environmental Response, Compensation, and Liability Information System
CHMIRS	California Hazardous Material Incident Reporting System
FEDERAL FACILITY	Federal facilities found on CERCLIS where EPA is involved in cleanup
CERC-NFRAP	CERCLIS sites with No Further Remedial Action Planned
CORRACTS	List of hazardous waste handlers with RCRA corrective action activity
RCRA TSDF	RCRA Hazardous Waste Treatment, Storage, and Disposal Facilities
RCRA GEN	RCRA Hazardous Waste Generators
RCRA NonGen / NLR	RCRA Non Generators / No Longer Regulated
US ENG CONTROLS	Listing of sites with engineering controls in place
US INST CONTROLS	Listing of sites with institutional controls in place
LUCIS	Land Use Control Information System from Department of the Navy
ERNS	Emergency Response Notification System for spills
RESPONSE	State- and tribal - equivalent NPL
SLIC	Spills, Leaks Investigations and Clean-Up
SPL	Sites and potential sites within jurisdiction of the Superfund Program Section
SHWS	State list sites subject to investigation under CERCLA programs
SWF/LF	State directory of solid waste landfills and related facilities
LUST/INDIAN LUST	State Leaking Underground Storage Tank lists for State and Tribal lands
UST/INDIAN UST	State registered Underground Storage Tank lists for State and Tribal lands
FEMA UST	Listing of FEMA-owned Underground Storage Tanks
RGA LUST	Recovered Government Archive Leaking Underground Storage Tank database
AST	State above-ground Storage Tanks list
VCP/INDIAN VCP	State/Tribal database of sites included in a State Voluntary Cleanup Program
BROWNFIELDS	State brownfields tracking database
CERS TANKS	California Environmental Reporting System (CERS) Tanks
FINDS	General listing of sites found on various databases that may indicate environmental issues exist
UXO	Unexploded Ordnance Sites
MANIFEST	Database of Hazardous Waste Manifest Reporting
HWTS	Hazardous Waste Tracking System, DTSC data for hazardous waste ID and manifests
EDR HISTORICAL AU	
DRYCLEANERS	State listing of registered drycleaner facilities
AQUIFER	State list of facilities with aquifer protection permits for discharge
COUNTY PERMIT	Local County Hazardous Material Permit
·	

## 4.1.1 SUBJECT SITE DATABASE LISTING

Based on the listings identified in the EDR search database, <u>the subject parcel was not identified on any of the EDR search database listings</u>.

## 4.1.2 LISTINGS FOR NEARBY SITES WITH POTENTIAL TO IMPACT THE PROPERTY

Databases listing off-site properties were analyzed to determine whether they were likely to have an adverse impact on the site. The automated analysis included consideration of factors including: the nature and extent of a given release, the distance of the reported release from the site, the stratigraphy of soils, the expected soil permeability, and the topographic position of a reported release site with respect to known or expected local and/or regional groundwater flow direction. Based on the automated evaluation criteria, the following facilities were listed on the database, and are considered to have the potential to be a source of impact to the site, until reviewed during a site visit.

### 1900 Weld Avenue

The site walk found that this address is for a very large building that is subdivided into tenant spaces. The closest corner of the main building of the property is located approximately 60 feet west from the subject site with an access road along the property line. Access roads or parking areas of the facility are adjacent to the property boundary with the subject site along the entire length. The building was formerly occupied by Buck Knives, Inc. and was a manufacturing facility for this company from its initial construction in approximately 1980, until the business moved from the building in approximately 2005. The facility is listed in the RCRA-SQG, CERS HAZ WASTE, EMI, HAZNET and CERS database listings. The business was a small quantity waste generator. Its inclusion on these lists is due to the generation of small quantities of hazardous waste and disposing of them in accordance with regulations. It should be noted that the business operated under a comprehensive regulatory framework with multiple agencies having oversight and regular inspections of the operations of the facility during a time when such regulatory systems were already well established. Based on the lack of evidence of any release of contaminates from the former operations, the time since such operations ended, the remodeling of the building for new occupants and the distance to the subject site it is unlikely that the former operations pose a recognized environmental concern to the subject site.

Another business FLIGHT SUITS DBA GIBSON & BARNES was addressed at 1900 Weld Avenue #140 and is listed in on environmental databases from 2017 through 2019 for disposing of "Other organic solids, Oxygenated solvents (acetone, butanol, ethyl acetate, etc.)" and "Unspecified organic liquid mixture for proper offsite disposal". The business in on the RCRA NonGen / NLR and is no longer a regulated generator of wastes. The facility was found to have violation of universal waste materials (manage batteries, lamps and mercury containing equipment or components) during San Diego County Department of Environmental Health inspection in 2015 and returned to compliance in 2015. Later inspections in 2017 and 2019 did not find violations. Based on the lack of evidence of any release of contaminates from the operations, the Agency recorded return to compliance and the distance to the subject site it is unlikely that the operations pose a recognized environmental concern to the subject site.

Another business RUSSELL SIGLER, INC. addressed as 1900 Weld Boulevard, Suite 100 was found on the CER data base for Chemical Storage Facilities. San Diego County Department of Environmental Health inspections in 2015 to 2016 found violations regarding hazardous materials business plans and current updating these permits to the State website. One violation was described as: Failure of the universal waste handler of electronic devices, CRTs, and CRT glass to prevent the release of the universal waste to the environment under reasonable conditions by the following methods: 1) Immediately clean spills and leaks of universal wastes; and 2) Place all universal waste spills and leaks in containers that are structurally sound and compatible with the universal waste." Available information indicates the violations occurred in 2015 to 2016 and the facility returned to compliance in each instance. Based on the lack of evidence of any release of contaminates from the operations, the Agency recorded return to compliance and the distance to the subject site it is unlikely that the operations pose a recognized environmental concern to the subject site.

## 1840 and 1875 Weld Boulevard

The two addresses appear to be shared by one physical site that operates under the designations Santee Service Station and County of San Diego Fleet Services El Cajon Operations Center. The sites appear on a number of data bases including San Diego Co. HMMD, CERS HAZ WASTE, CERS TANKS, LUST, SAN DIEGO CO. SAM, SWEEPS UST, HIST UST and AST. The majority of these listings are duplications.

The address 1840 Weld Boulevard is a former leaking underground storage tank (LUST) site. In August of 1998 two underground storage tanks (USTs) used to store gasoline and one used to store waste oil were removed from the site. Approximately 115 cubic yards of contaminated soil was excavated and removed from the site. Impact to groundwater was investigated from 2000 through 2014. Depth to water at the site was found to vary from approximately 32 to 61 feet below ground surface. A Corrective Action Plan developed for the site found that there was no risk to occupants of the site or surrounding properties and that there was no water supply well within 2,000 feet of the site. The case of the site was closed in October 2015. A copy of the closure letter is included in Appendix A.

The facility also appears on data bases indicating that UST are currently used to store fuel on site and that the facility stores, generates and disposes of hazardous wastes associated with vehicle maintenance and servicing. The facility is subject to regular inspection by the San Diego County Department of Environmental Health (DEH) and the UST system is required to have continuous leak monitoring. The facility has received violations during DEH inspections in however the facility returned to compliance. The facility is located greater than 600 feet to the east of the site. Based on the approved closure of the LUST case and the lack of evidence of any release of contaminates from the ongoing operations, the Agency recorded return to compliance and the distance to the subject site it is unlikely that the operations pose a recognized environmental concern to the subject site.

Based upon our review of the available information on the database, the site walk and information available on the State GeoTracker website no other environmental site within the general area would present a recognized environmental concern to the subject site

## 4.2 ADDITIONAL RECORD SOURCES

## 4.2.1 Water Supply, Sewage Disposal, Gas and Electric

According to RES research, water and sewer service are provided by the Padre Dam Municipal Water District, electrical service and gas service by Southern California Gas and Electric.

## 4.2.2 Sanborn Fire Insurance Maps

The complete holdings of the Sanborn Library, LLC collection have been searched based on target property information and no records were found.

## 4.2.2 Water Well Search

The site is not served by a water well and there was no visual evidence of a water supply well on adjacent properties. RES found no evidence of a water supply well within 0.5 mile of the site in modern records. Monitoring well data in the general area indicates a ground water flow direction to the north and west although groundwater would be expected to follow surface topography northwest toward Forrester Creek.

## 4.3 PHYSICAL SETTING SOURCES

## 4.3.1 USGS Topographic Maps

According to United States Geographical Survey (USGS), El Cajon and La mesa 7.5 minute series topographical map dated 2012; the subject site is generally located at an elevation of 420 to 440 feet above mean sea level (msl). The site is topographically is sloped to the north and east. Topography in the general area of the subject sites drains to the Forrester Creek Channel, located approximately 1,900 feet to the northeast.

## 4.3.2 Basin Water Quality Control Plan

Based upon available references (the SDRWQCB Basin Plan with amendments effective on or before May 17, 2016) the site is located in the El Cajon Hydrologic Sub Area (907.13). The Basin Plan designates existing beneficial uses of groundwater for municipal supply and domestic supply (MUN), industrial service supply (IND) and industrial process water (PROC). Surface waters of Forrester Creek have potential beneficial uses for municipal supple and existing beneficial uses for industrial supply, use for contact recreation (REC1) and non-contact recreation (REC2), warm water habitat (WARM) and wildlife habitats (WILD).

## 4.3.3 Geology, Hydrogeology and Soil Conditions

The USGS 2004 Preliminary geologic map of the El Cajon 30' X 60' quadrangle, southern California: U.S. Geological Survey indicates that the subject site and surrounding area are underlain by the Tertiary Age Friars Formation. This formation consists of non-marine and lagoonal deposits of sandstone and claystone. Soil information provided in the EDR report indicates that soils below the subject site generally consist of DIABLO clay. These soils consist of silt and clay materials with very slow infiltration rates.

Depth to water on a site located approximately 600 feet east of the site, the former LUST site at 1840 Weld Boulevard measured in monitoring wells from 2000 through 2014 at a depth of approximately 32 to 61 feet below ground surface.

## 4.3.4 Flood Plain Setting and National Wetland Inventory Maps

A flood plain is the area adjacent a river, stream, drain, or lake that is utilized to convey floodwaters during high water events. The flood plain primarily is divided into two categories: (1) the 100-year flood zone and, (2) the 500-year flood zone. The 100-year flood zone is defined as having a one percent or higher chance of floodwaters reaching that level of floodwater conveyance. Many cities participate in the National Flood Insurance Program and usually have Flood Insurance Rate Maps developed by the Federal Emergency Management Association (FEMA) or an equivalent map. The FEMA maps generally have designated three primary zones of flooding potential. These zones are identified as A, B, and C; although specific areas can have sub-designations. An area identified as a "Zone A" is located in the 100-year flood zone, a"Zone B" area is located in the 500-year flood zone, a "Zone C" is located in an area of minimal flooding potential, and a "Zone X" is located in an area of minimal flooding potential, and a "Zone X" is located in an area of minimal flooding potential, and a "Zone X" is located in an area of minimal flooding potential, and a "Zone X" is located in an area of minimal flooding potential, and a "Zone X" is located in an area determined to be outside the 500-year flood zone. Certain maps depict sub designations within Zone X. A copy of a FEMA map and the National Wetlands Inventory Web page for the area are included in Appendix A.

Based on the review of the FEMA Detail Map, the Property is:

• Considered within a 100-year flood zone, Zone X area of minimal flood hazard on FEMA Flood Panel 06073C1653G, effective 5/16/2012.

Based on the review of the EDR database listing Overview Map the Property is:

• *Not located in a listed wetland.* 

## 4.4 HISTORICAL USES OF THE PROPERTY

Aerial photographs and topographic maps depicting the subject site were obtained from EDR to evaluate historical usage of the subject site. City directories were also obtained from EDR for additional historical information on the subject site. RES requested information from the County of San Diego Department of Environmental Health for any files held for the site and nearby environmental cases.

## 4.4.1 Aerial Photograph Review

RES obtained aerial photographs depicting the subject site and surrounding vicinity for the years 1928, 1949, 1953, 1964, 1970, 1979, 1985, 1989, 1994, 1996, 2005, 2009, 2012 and 2016 from EDR. The EDR information including copies of the photographs is included in Appendix C.

- 1928 The site and surrounding area are undeveloped land with no indication of use including agriculture. A natural stream channel crosses the site from the mid-southern property line to the northeastern area of the east property line similar to the current alignment. Two tree groves are present on distant properties to the west and north east. A dirt road from the northeast extends to the location of the future sand mine although the area only appears to have a very small residence. A dirt road extends from the south to the general area southeast of the site. The southern boundary of the site is part of what appears to be a fence line based upon the ground pattern.
- 1949 The site and immediate surrounding area are undeveloped land with no indication of use including agriculture. In 1949 the sand mine east of the site appears active. To the north some roads have been extended from the Mission Gorge Road area, the roads appear to be bare dirt. Cuyamaca Street is present to the east.
- 1953 The site has a single building that appears to be a residence in the same location as a current residence on the site on along the middle of the western property line. The immediate surrounding areas to the west, south and east are undeveloped land with no indication of use including agriculture. The sand mine east of the site appears active. To the north roads such as Atlas View Drive have been extended from the Mission Gorge Road area and Slope Street has been graded, the roads appear to be bare dirt. Scattered residences appear to have been built along Atlas View Drive.
- 1964 The site has a second building in the northeast corner in the location of the current building. A third building is present in the southern most area of the site. Residences are being constructed west of the site and north of the site. The large lot immediately east of the site appears to have been cleared of grass in a manner that suggests agricultural use. The areas to the south remain undeveloped land with no indication of use including agriculture. The sand mine east of the site appears to have been developed with buildings in a similar pattern to the existing County Operation Center. The facility is accessed by the existing road that meets Cuyamaca Street to the east.
- 1966-70 The site appears unchanged from the 1964 photograph other than trees on the site have grown more significant. Residences continue to be constructed west of the site and north of the site. The large lot immediately east of the site appears to have been left to go fallow and the site has several dirt roads across it. The areas to the south remain undeveloped land with no indication of use including agriculture. The County Operation Center appears more developed.
- 1979 The site appears in its current configuration of just two buildings as the third building on the south end of the site is no longer present. Weld Boulevard had been constructed south of the site and substantial residential development is occurring. The large lot immediately east of the site remains fallow and the site has several dirt roads across it. The County Operation Center appears active.
- 1985 The site appears in its current configuration. Infilling of larger suburban lots to more dense single family homes is apparent. Weld Boulevard had been completed by extending the road to the west. The large lot immediately east of the site has been developed with the one large building that currently exists on the site. The County Operation Center appears active.
- 1989-94 The site appears in its current configuration. Infilling of larger suburban lot to more dense single family home is apparent. The County Operation Center appears active.
- 1996 The site appears in its current configuration. Infilling of larger suburban lot to more dense single family home is apparent. Large commercial lots are being developed along Cuyamaca Street east of the site. The County Operation Center appears active.

2005-16 The site and surrounding areas appear as they currently appeared during our site walk with the exception that a second building on the property east of the site was not present or under construction in the 2016 photograph.

Based upon aerial photographs the main use of the site was as vacant land until 1953 when the first residential type building was present. Since that time a second residence was built and a third building was built that could be a residence or barn type building. No evidence of this third building was noted during our site walk. Based on the aerial photographs the site use has not varied since the 1960's. No indications of a recognized environmental concern were observed in the aerial photographs.

## 4.4.2 Topographic Map Review

RES obtained topographic maps which include the Anaheim and Orange Quadrangles depicting the subject site and surrounding vicinity for the years 1893, 1901, 1903, 1939, 1942, 1947, 1948, 1953, 1955, 1967, 1975, 1994, 1996 and 2012 from EDR. It should be noted that the area west of the site but not the subject site is depicted in maps from 1930, 1942, and 1947.

- 1893 -1948 Mission Gorge Road is depicted as early as 1893. However available maps do not depict roads to the area of the site until the site through 1948. By 1939 several streets are extended from Mission Gorge Road. No property use such as agriculture is depicted for the site or nearby area through 1948. A railroad line, the Cuyamaca and Eastern Railroad is present as early as 1893.
- 1953-1955 Slope Road is depicted adjacent to the site, several residential structure symbols are present along Slope Road, however none are depicted on or adjacent to the subject site. No development is depicted west, south or east of the site. A small intermittent stream is depicted at the southeast corner of the site.
- 1967 Three residential sized buildings are depicted on the site. Residential buildings are depicted west of the site as currently exist. No development is shown south of the site. Several buildings are depicted in the location of the current County Operations Center at 1840 Weld Boulevard along with a gravel pit. However the road to those facilities extends from Cuyamaca Boulevard and Weld Boulevard is not yet present.
- 1975 There are no changes to the subject site or adjacent areas. A new building is depicted at the County Operations Center, and the gravel pit notation remains.
- 1994, 1996 The subject site and surrounding area are shown with a red color indicating increased development without showing individual buildings. Weld Boulevard is show along with current residential streets. The very large building is depicted at 1900 Weld Boulevard. The gravel pit designation east of the site is gone.
- 2012 The site and surrounding areas have no map symbols and with mostly roads and fire stations depicted on the map.

## 4.4.3 City Directory Review

EDR provided a city directory abstract from EDR which included the years 1955 to 2017. The site addresses 9463 and/or 9477 Slope Street were listed in the oldest directory from 1964 through 2016 and were listed as residential phone numbers. No additional businesses of potential environmental concern were noted based upon our review of the directory information. Several addresses and businesses name that are noted elsewhere in this report were found and provided additional data on tenure at that address, these are listed below.

• The County Operations Center addressed 1840 Weld Boulevard was first listed in 1979. The address has several variations that all indicate a County operation. The address 1875 Weld Boulevard was never listed.

- 1900 Weld Boulevard was first listed in 1982 with Buck Knives and later BOS Paul Heat Treating through 2005. After 2005 the address lists multiple commercial tenants some of which are discussed in the government listings section.
- 1756 Weld Boulevard located east of 1840 Weld Boulevard was first listed as a golf driving range in 1979 through 2005.

As discussed in other sections none of these businesses are considered likely to impact the site and would not pose a recognized environmental concern.

## 4.4.4 Regulatory Agency Record Review

RES submitted a request on July 23, 2020 to review any potential hazardous material records and or previous environmental site investigations of the parcel from the County of San Diego, Department of Environmental Health. Regulatory agency database inquiry found no records pertaining to the parcel for environmental site investigations or historical use of underground storage tanks (USTs) or a hazardous materials business plan for the storage of gasoline or diesel fuel, or the storage and disposal of hazardous materials. A permit and follow up report for a geotechnical boring was found for the parcel, a copy of these documents are provided in Appendix A-supporting documentation.

RES reviewed the State of California GeoTracker website on August 6, 2020 where all current open and closed environmental cleanup cases for leaking USTs, military, Department Toxic Substances Control (DTSC), land disposal and "other" cleanup sites with State or County regulatory oversight as well as currently permitted UST are required to post environmental reports and regulatory agency correspondence. There were no other identified sites within a 1,000 feet radius from the sites that would indicate a recognized environmental concern other than those previously identified and evaluated in the data base discussion. A screen view of the GeoTracker map reviewed with a measurement of 1,000 feet for scale is provided in Appendix A.

## 5.0 INFORMATION FROM SITE RECONNAISSANCE

## 5.1 **OVERALL SITE CONDITION**

RES conducted a reconnaissance of the subject site on August 5, 2020. Structures on the site include a boarded up residential building in the northeast corner of the site and a second on the west side of the site. Discarded items, debris and building materials are present in small quantities in scatted areas around the site. Several trailers are present. A large area of the site, predominately the southeast third of the site is generally fallow consisting of native plants and planted trees. One building that is in the same location as the building first identified in the 1953 aerial photograph is occupied and has a vegetable garden. The residence uses a nearby shipping container for storage. Notable on the southern area of the site is some imported rip-rap type rock. The rock is intended for use in the development of the site and for other uses. Several small piles of soil imported by the owner are present and are to be exported off site as part of the preparation for development. The southern end of the site is adjacent to an approximately 30 foot high slope up to Weld Boulevard. RES noted a storm drain outlet along Weld Boulevard that is directly south of the site and discharges to the drainage on the site. The storm drain inlet was free of trash, staining, or odors. The drainage channel onsite was found to be dry at the time of our site visit and was free of trash and debris. Harbor Avenue that was free of trash. Channels and storm drain inlets in other areas of the site were free of trash, staining, or odors, typical minor amounts of leaves and sediment were present in the catch basins.

Single family residences are present along the western property boundary. A large a commercial property is present along the eastern property boundary. Between the buildings on the commercial site and the subject site are internal access roads and parking areas. These features are shown on the site detail map Figure 3.

During our site walk we found no indications of spilled or leaked potentially hazardous products such as motor oil, vehicle fuel We found no indication of trash burning as was often a practice in rural lots in the past such as accumulation of rusty metal, bottles and food can or other charred materials. Detailed photographs of the site are presented in Appendix B in place of an extended site description.

## 5.2 HISTORICAL USTs

Based on the site reconnaissance and available information obtained, there does not appear to have been evidence of USTs present at the subject site.

## 5.3 ASTs

Based on the site reconnaissance, there did not appear to be any ASTs on the subject site.

## 5.4 DRUMS

RES observed no evidence of used, stored or abandoned drums throughout the subject site.

## 5.5 ADDITIONAL ENVIRONMENTAL CONCERNS

## 5.5.1 Drains and Drainage

The subject site is surrounded by level ground at generally the same elevation. One storm drain inlet was observed one the north side of Weld Boulevard at the top of the slope adjacent to the southern end of the site. This inlet discharges directly to the flood control channel north of the site via pipe that passed underground to the channel. The pavement around the drain was clean and free of obvious staining or bleaching such as from oil or chemical spillage.

## 5.5.2 Housekeeping

The property exhibited an unorganized appearance often observed in rural properties.

## 5.5.3 Local Registered Environmental Sites

RES submitted a request on July 23, 2020 to review any potential hazardous material records and or previous environmental site investigations of the parcel from the County of San Diego, Department of Environmental Health. Regulatory agency database inquiry found no records pertaining to the parcel for environmental site investigations or historical use of underground storage tanks (USTs) or a hazardous materials business plan for the storage of gasoline or diesel fuel, or the storage and disposal of hazardous materials.

## 5.5.4 Historical Agriculture

Historical topographic maps depict the general area of the subject site had some human activity and development as early as 1928 with Mission Gorge Road and Cuyamaca Street. Historical aerial photographs indicate the site never displayed typical indications of agricultural use such as plowed ground, or rows of trees. Based upon available information the site was never used for agriculture beyond small personal vegetable gardens or fruit trees. Based upon the available information the environmental risk from pesticide use is not considered an environmental concern.

## 6.0 INTERVIEWS

RES reviewed the owner questionnaire completed by Jon Cloud, of New West Investment Inc. Mr. Cloud completed the questionnaire and a copy is included in Appendix A. RES discussed information on the form and the observations of our site walk. The response of on the form "Borings were done, AAI has them" refers to previous geotechnical borings boring logs obtained by RES from County records. Jon explained the origin and intended use of the rip-rap stone on the site as well as some of the minor piles of imported soil and the intended

removal prior to development of the site. He discussed the use of the shipping container and the current tenant of the site. He was not aware of any environmental investigations or problems on the site or adjacent sites. The information gained is incorporated throughout the report.

#### 7.0 FINDINGS

#### Onsite RECs, HRECs, CRECs or Environmental Issues

There does not appear to be any recognized environmental concerns onsite based on the information gathered from the investigation and site reconnaissance.

#### Offsite Historical RECs or Environmental Issues

There does not appear to be recognized environmental concerns from adjacent sites based on the information gathered from the investigation and site reconnaissance.

#### 8.0 CONCLUSIONS

RES has performed a Phase I ESA of the subject site described herein in conformance with the scope and limitations of the ASTM Practice E1527-13 at the subject site. Any exceptions to or deletions from this practice are described in Sections 2.3.2 and 2.3.3 of this report. This assessment has not revealed evidence of recognized environmental conditions in connection with the property or nearby properties. RES does not recommend further assessment.

#### 9.0 CLOSING

RES appreciates the opportunity to have assisted New West Investment Inc with this Phase I ESA. Should you have any questions pertaining to this report, or require additional environmental services, please do not hesitate to contact RES at (619) 985-6363.

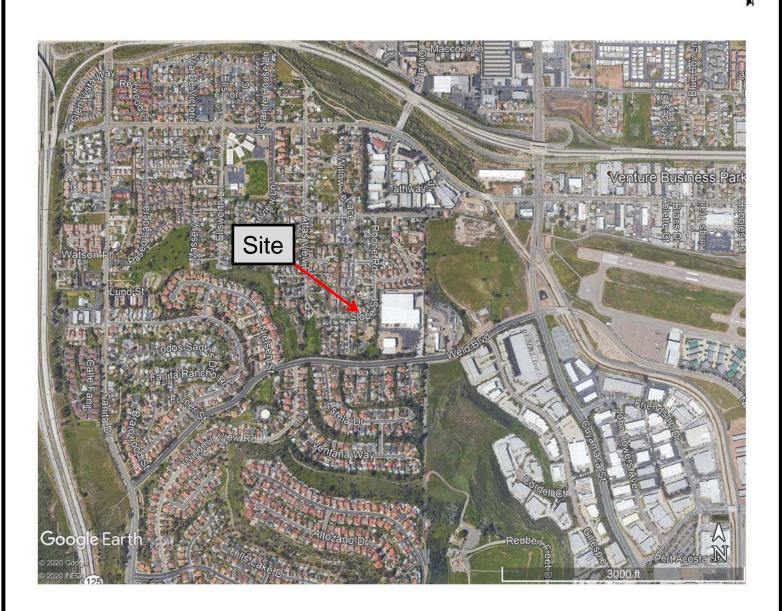
Prepared By:

John W. Royal PG 6757 Principal Geologist

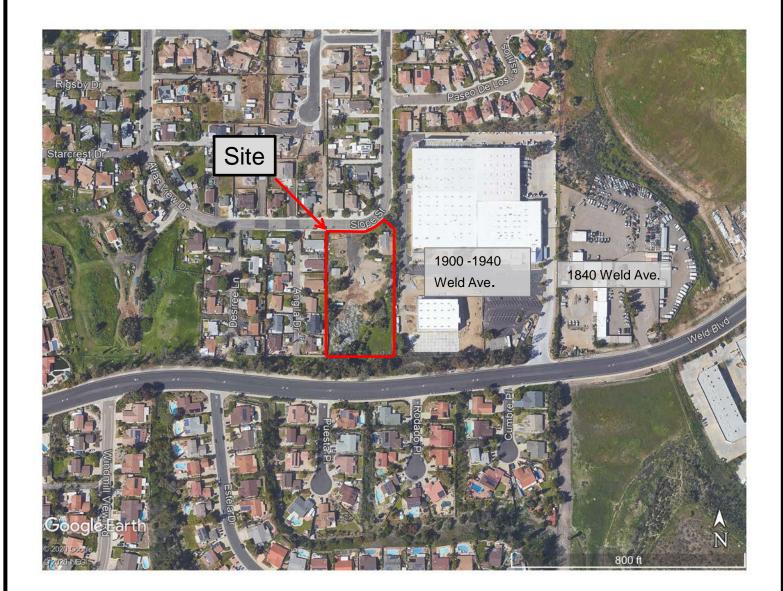
#### **10.0 REFERENCES**

- EDR Aerial Photo Decade Package, dated July 24, 2020.
- GEOTRACKER, <u>http://www.geotracker.swrcb.ca.gov</u>,
- EDR Historical Topographic Map Report, July 24, 2020
- EDR City Directory Abstract, dated July 27, 2020.
- EDR Radius Map, Report with GeoCheck, dated July 24, 2020.
- EDR Certified Sanborn Map Report, dated July 24, 2020.
- Google Earth online maps

FIGURES 1, 2 and 3



ROYAL Environmental Services Inc. 4704 50th Street, San Diego, California 92115	Site Location Map		Checked By: JWR
Date: 8/10/2020	<b>New West Investment Inc.</b> 9463- 9477A Slope Street Santee, CA	Figure No: 1	Drawn By: ZR



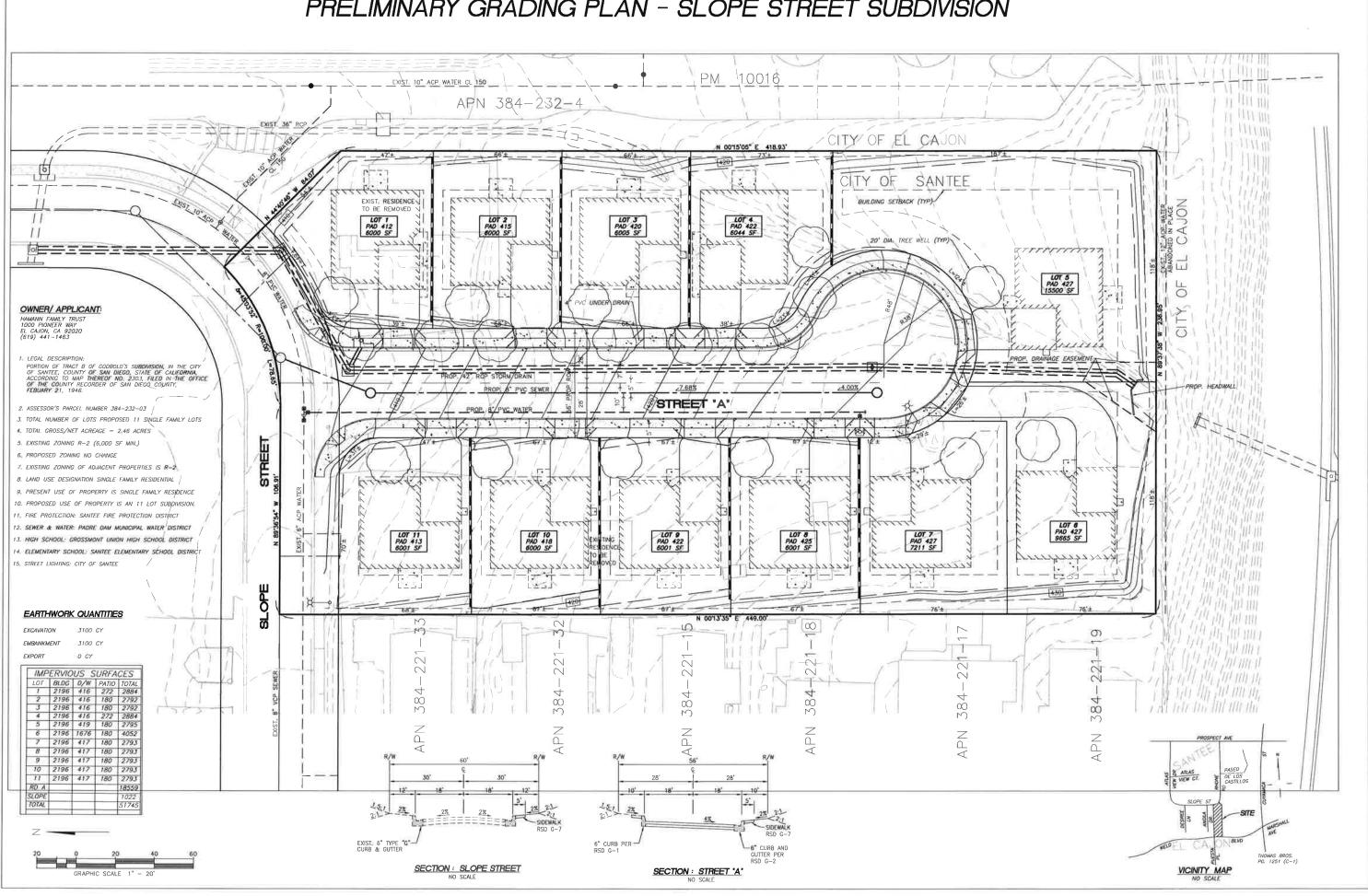
ROYAL Environmental Services Inc. 4704 50th Street, San Diego, California 92115	Site Detail Map		Checked By: JWR
Date: 8/10/2020	<b>New West Investment Inc.</b> 9463- 9477A Slope Street Santee, CA	Figure No: 2	Drawn By: ZR



ROYAL Environmental Services Inc. 4704 50th Street, San Diego, California 92115	Site Detail Map		Checked By: JWR
Date: 8/10/2020	<b>New West Investment Inc.</b> 9463- 9477A Slope Street Santee, CA	Figure No: 3	Drawn By: ZR

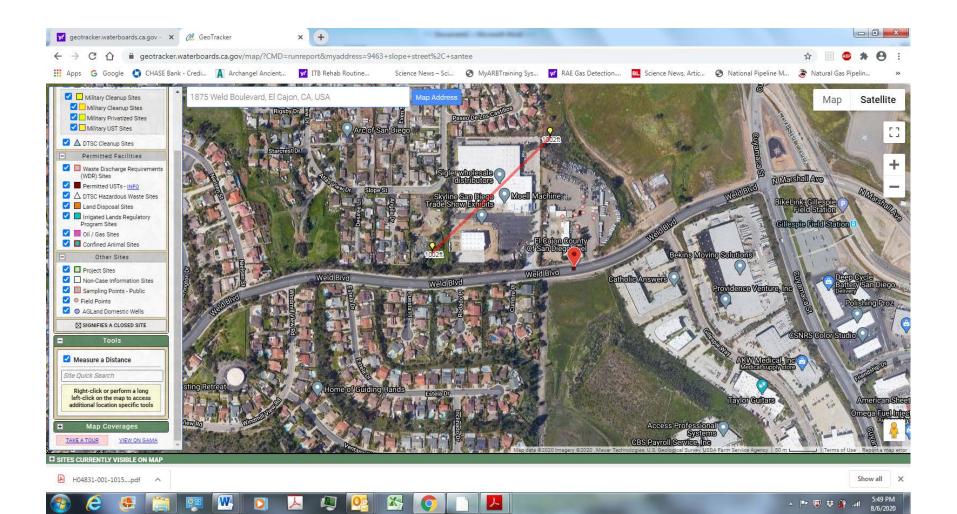
## APPENDIX A SUPPORTING DOCUMENTATION

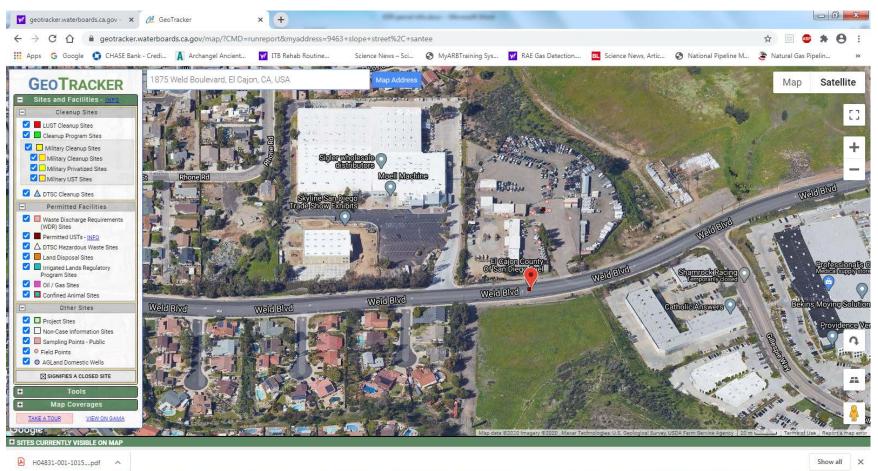
# PRELIMINARY GRADING PLAN - SLOPE STREET SUBDIVISION



565 Norti El Cajon Yes/No	9463 to 9477A Slope Street, Santee, CA         Jon Cloud/ Project Coordinator         st Investments Inc         h Magnolia Ave         Ca. 92020         Please Explain         Borings were done - AAI has them.         None
565 Norti El Cajon Yes/No	st Investments Inc h Magnolia Ave Ca. 92020 Please Explain Borings were done - AAI has them. None
565 Norti El Cajon Yes/No	h Magnolia Ave Ca. 92020 Please Explain Borings were done - AAI has them. None
El Cajon Yes/No	Ca. 92020 Please Explain Borings were done - AAI has them. None
El Cajon Yes/No	Ca. 92020 Please Explain Borings were done - AAI has them. None
	Borings were done - AAI has them. None
	Borings were done - AAI has them. None
	None
3	
	None
	None
	None
	Property has been owned for at least 6 years.
	N/A
	None
	Residential
	None

12) Do you know of spills or other chemical releases that have taken place at the subject property or adjoining properties?		None
13) Do you know of any environmental clean ups that have taken place at the subject property or adjoining properties?		None
14) Based on your knowledge and experience related to the subject property, are there any obvious indicators that point to the presence or likely presence of contamination at the subject property?		None
15) Are you aware of any tenants that store, use or dispose of hazardous materials?		None
16) Have any past or current tenants been subject environmental agency enforcement actions or been required to perform environmental clean up activities?		None
Signature		fon Claud
Print Name	1	Jon Cloud
Date		Aug 4th, 2020



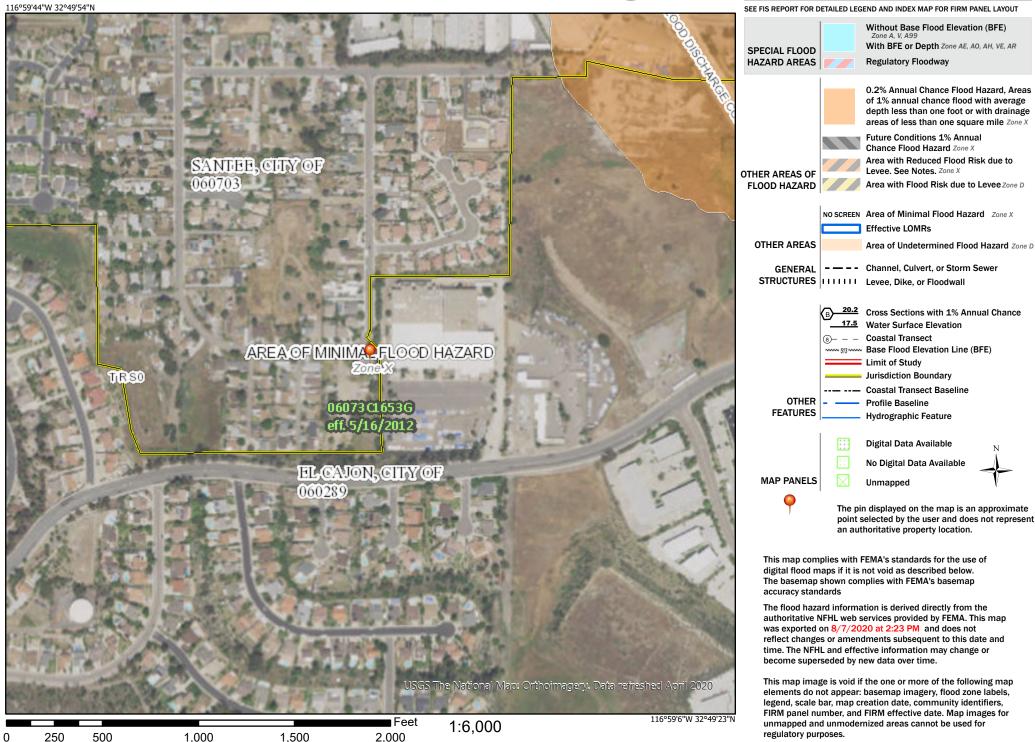




# National Flood Hazard Layer FIRMette



## Legend





County of San Diego

ELIZABETH A. POZZEBON DIRÉCTOR DEPARTMENT OF ENVIRONMENTAL HEALTH LAND AND WATER QUALITY DIVISION P.O. BOX 129261, SAN DIEGO, CA 92112-9261 Phone: (858) 505-6700 or (800) 253-9933 Fax: (858) 505-6786 www.sdcdeh.org AMY HARBERT ASSISTANT DIRECTOR

October 21, 2015

Mr. Tim Manzano County of San Diego Department of General Services 5560 Overland Avenue, Suite 410 San Diego, CA 92123

Dear Mr. Manzano:

UNDERGROUND STORAGE TANK (UST) CASE #H04831-001 COUNTY OF SD – FLEET SERVICE 1840 WELD BOULEVARD, EL CAJON, CA 92020

This letter confirms the completion of a site investigation and corrective action for the underground storage tanks formerly located at the above-described location. Thank you for your cooperation throughout this investigation. Your willingness and promptness in responding to our inquiries concerning the former underground storage tanks is greatly appreciated.

Based on information in the above-referenced file and with the provision that the information provided to this agency was accurate and representative of site conditions, this agency finds that the site investigation and corrective action carried out at your underground storage tanks site is in compliance with the requirements of subdivisions (a) and (b) of Section 25296.10 of the Health and Safety Code and with corrective action regulations adopted pursuant to Section 25299.3 of the Health and Safety Code, and that no further action related to the petroleum release at the site is required.

Claims for reimbursement of corrective action costs submitted to the Underground Storage Tank Cleanup Fund more than 365 days after the date of this letter or issuance or activation of the Fund's Letter of Commitment, whichever occurs later, will not be reimbursed unless one of the following exceptions applies:

- Claims are submitted pursuant to Section 25299.57, subdivision (k) (reopened UST case); or
- Submission within the timeframe was beyond the claimant's reasonable control, ongoing
  work is required for closure that will result in the submission of claims beyond that time
  period, or that under the circumstances of the case, it would be unreasonable or inequitable
  to impose the 365-day time period.

This notice is issued pursuant to subdivision (g) of Section 25296.10 of the Health and Safety Code.

Please contact Colleen Hines, at (858) 505-6874, if you have questions regarding this matter.

Sincerely,

0

MARK MCPHERSON, CHIEF Department of Environmental Health Site Assessment and Mitigation Program

Enclosure: Case Closure Summary

cc: Mr. Steven Fry, Ninyo & Moore

# UST Case Closure Summary Form

Agency Information	Date: October 21, 2015
Agency Name:	Address:
San Diego County LOP	5500 Overland Avenue, Suite 210
City/State/Zip:	Phone:
San Diego, CA 92123	858-505-6874
Staff Person:	Title:
Colleen Hines	Supervising Environmental Health Specialist

## **Case Information**

Facility Name:			
County of SD-Fleet Service			
Facility Address:			
1840 Weld Boulevard, El Cajon, C	A, 92020-1067		
RB LUSTIS Case No:	Local Case No.:		LOP Case No.:
9UT3732	H04831-001		H04831-001
URF Filing Date:		Sweeps No.:	
10/8/1998		N/A	
Responsible Party(s):	Address:		Phone:
County of San Diego	County of San D	iego	858-694-2167
Attn: Mr. Tim Manzano	Department of G	eneral Services	
	5560 Overland A	venue, Suite 410	
	San Diego, CA 9	2123	

## Tank Information

Tank No.	Size (gal)	Contents	Closed in-Place/ Removed/Active	Date
T001	6,000	Gasoline	Removed	8/26/1998
T002	6,000	Gasoline	Removed	8/26/1998
T003	300	Waste Oil	Removed	8/26/1998
T004	12,000	Gasoline	Active	12/3/1998

Conceptual Site Model: See attached CSM Report.

Closure Criteria Met: See attached LTCP Checklist.

**Optional Site Maps:** See attached Groundwater Elevations Map and Groundwater Benzene Concentrations Map.

# UST Case Closure Summary Form

### Additional Information

#### H04831-001

On August 26, 1998, two underground storage tanks (USTs) containing gasoline, one UST containing waste oil, two dispensers, and associated piping were removed from the site. Soil samples collected from beneath the gasoline USTs did not contain detectable concentrations of total petroleum hydrocarbons (TPH), and a soil sample collected from beneath the waste oil UST did not contain detectable concentrations of total recoverable petroleum hydrocarbons. Soil samples collected from beneath the dispensers contained TPH as gasoline (TPHg) at a maximum concentration of 17,000 milligrams per kilogram (mg/kg) and benzene at 3.21 mg/kg. TPH as diesel (TPHd) was detected in one soil sample at a concentration of 1,100 mg/kg. Based upon the analytical results, Unauthorized Release Case H04831-001 was opened.

The dispenser area was over-excavated and approximately 115 cubic yards of petroleum-impacted soil was removed from the site. After completion of the excavation, a new gasoline UST, two fuel dispensers, and associated piping were installed in the vicinity of the former gasoline USTs and dispensers.

Soil assessment continued with drilling of three borings in 2000 and 11 monitoring wells from 2000 to 2013. TPHd was the only petroleum constituent detected in soil samples at a maximum concentration of 43 mg/kg. Based upon the analytical data, the consultant estimates that approximately 1,500 cubic yards of petroleum-impacted soil with concentrations exceeding 100 mg/kg TPH remains at the site at depths of up to 40 feet below ground surface (bgs).

Groundwater monitoring and sampling was performed at the site from 2000 to 2004 and in 2008, 2013, and 2014. Depth to groundwater at the site has ranged from 32.69 to 61.25 feet bgs. Free product has never been detected at the site. The dissolved-phase plume is centered in the vicinity of the dispensers and is limited to the site.

The Site is located within the El Cajon Hydrologic Subarea (907.13), which is considered Beneficial for groundwater use. During the last groundwater monitoring event, benzene was detected above the maximum contaminant level (MCL) and *tert*-butyl alcohol (TBA) was detected above the California Notification Level in two monitoring wells. The consultant estimates that benzene concentrations in groundwater will attenuate to the MCL in 30 years.

The following table shows the highest petroleum constituent concentrations that remain at the site:

	TPH-G	TPH-D	Benzene	Toluene	Ethylbenzene	Total Xylenes	MTBE	TBA
Groundwater (µg/L)	329	131	10.8	4.8	10.4	52.12	6.95	87.9
Soil (mg/kg)	1,005	<10	<0.005	<0.005	0.0021	0.0283	<0.005	<0.1

Soil vapor samples collected from four soil vapor probes located adjacent to the Main Maintenance Building and the El Cajon Parks and Recreation Building in January and February 2013 did not contain detectable concentrations of volatile organic compounds.

The Corrective Action Plan (CAP) prepared for the site recommends remediation of the site by natural attenuation. The CAP includes an evaluation of potential sensitive receptors. The consultant states that there are no probable current direct exposures to humans via contaminated soil, soil vapor, groundwater, or surface water, and there are no public supply wells within 2,000 feet of the site. The 60 day public review period for the CAP was completed on July 15, 2015, and neither DEH nor the consultant received any comments. Based upon these findings, the consultant recommends that the case be closed. DEH concurs with the consultant's conclusions and recommendation to close the case.

An application for destruction of the monitoring wells has been submitted and the permit number is DEH2015-LMWP-001892.

.

Local Agency Representative	H04831-001
Name: Kevin Heaton	Title: Senior Hydrogeologist, PG 4163, CHg 163
Signature: RmA	Date: 10/21/2015

COUNTY OF SD- FLE	ET SERVICE						Page	e 1 of 3
CSM Report		Go		GEOTRACKER HO	OME   MANA	GE PROJECTS   REPC	RTS   SEARCH	<u>LOGOU</u>
COUNTY OF SD- FLEET	SERVICE (T060	)7302500) - N	AP THIS SITE			OPEN - ELIGI	BLE FOR CLO	SURE
1840 WELD BL EL CAJON , CA 9202010 SAN DIEGO COUNTY	067	ACTIVITIES RE	EPORT	CASEWORK	UNTY LOP (	ENCIES (LEAD) - CASE #: H0483 <u>EN HINES</u> - <b>SUPERVI</b> ON 9) - CASE #: 9UT37	SOR: SCOTT W	'ELDON
VIEW PRINTABLE CASE SUMM	ARY FOR THIS SITE					Priority Assigned: D	CUF Amount I	Paid: <u>\$0</u>
				CR Site ID #: N				
	THIS PROJECT WA							
THIS SITE HA	S SUBMITTALS. CLIC	CK HERE TO OPE		OW WITH THE SUBI		ROVAL PAGE FOR TH	13 311 E.	
CSM REPORT - VIEW PU	BLIC NOTICING VE	RSION OF THIS	REPORT					
UST CLEANUP FUND		ATION (DAT	A PULLED F	ROM SCUFIIS)				
					FIVE YEAR		DN .	
CLAIM PRIORITY CLAIM	ANT <u>SITE</u> ADDRESS	AMT REIMB OF TO DATE LO	WELLS2	REVIEW REVIEW	VER RECO		RSIGHT CLAT	IO MANT ATE
	C EL (S CAJON, CA LAND 92123 UE, 320, DIEGO						N	
PROJECT INFORMATI	ON (DATA PUL	ED FROM G	EOTRACKE	R) - MAP THIS	SITE			
SITE NAME / ADDRESS	STA		STATUS DATE	RELEASE REPORT DATE	AGE OF CASE	CLEANUP OVERSIG	HT AGENCIES	
COUNTY OF SD- FLEB SERVICE (Global ID: T0607302500) 1840 WELD BL EL CAJON, CA 920201 STAFF NOTES (INTERNAL)	for	en - Eligible Closure	10/20/2015	9/2/1998	17	SAN DIEGO COUNT #: H04831-001 CASEWORKER: SUPERVISOR: SC SAN DIEGO RWQCI #: 9UT3732	<u>COLLEEN HIN</u> OTT WELDON	<u>IES</u> -
- Complaint Date: 02-SEP <u>SITE HISTORY</u> On August 26, 1998, two piping were removed from petroleum hydrocarbons ( recoverable petroleum hydrocarbons) concentration of 17,000 m a concentration of 1,100 m The dispenser area was of completion of the excavat	underground storag the site. Soil samp TPH), and a soil sa drocarbons. Soil sa illigrams per kilogr ng/kg. Based upon ver-excavated and	bles collected fi imple collected imples collecte am (mg/kg) and the analytical i approximately	rom beneath th I from beneath d from beneath d benzene at 3 results, Unauth 115 cubic vare	the gasoline USTs of the waste oil UST the dispensers of .21 mg/kg. TPH a orized Release Ca ds of petroleum-im	did not con did not co ontained T s diesel (Tl ase H0483 npacted soi	tain detectable conc ntain detectable con PH as gasoline (TPH PHd) was detected i 1-001 was opened. I was removed from	entrations of to centrations of Ig) at a maxim n one soil sam the site. After	total total num nple at
gasoline USTs and disper Soil assessment continue constituent detected in so approximately 1,500 cubic to 40 feet below ground so Groundwater monitoring a	nsers. d with drilling of thr l samples at a may yards of petroleur urface (bgs). and sampling was p	ee borings in 2 kimum concent n-impacted soi performed at th	000 and 11 mo ration of 43 mg I with concentr e site from 200	onitoring wells fron /kg. Based upon t ations exceeding <sup>-</sup> 0 to 2004 and in 2	n 2000 to 2 he analytic 100 mg/kg 2008, 2013	2013. TPHd was the cal data, the consulta TPH remains at the , and 2014. Depth to	only petroleun int estimates t site at depths groundwater	of up at the
site has ranged from 32.6 vicinity of the dispensers a			has never bee	n detected at the s	site. The di	ssolved-phase plum	e is centered i	n the

The Site is located within the El Cajon Hydrologic Subarea (907.13), which is considered Beneficial for groundwater use. During the last groundwater monitoring event, benzene was detected above the maximum contaminant level (MCL) and tert-butyl alcohol (TBA) was detected above the California Notification Level in two monitoring wells. The consultant estimates that benzene concentrations in groundwater will attenuate to the MCL in 30 years.

## COUNTY OF SD- FLEET SERVICE

Soil vapor samples collected from four soil vapor probes located adjacent to the Main Maintenance Building and the El Cajon Parks and Recreation Building in January and February 2013 did not contain detectable concentrations of volatile organic compounds.

The Corrective Action Plan (CAP) prepared for the site recommends remediation of the site by natural attenuation. The CAP includes an evaluation of potential sensitive receptors. The consultant states that there are no probable current direct exposures to humans via contaminated soil, soil vapor, groundwater, or surface water, and there are no public supply wells within 2,000 feet of the site. The 60 day public review period for the CAP was completed on July 15, 2015, and neither DEH nor the consultant received any comments. Based upon these findings, the consultant recommends that the case be closed. DEH concurs with the consultant's conclusions and recommendation to close the case.

An application for destruction of the monitoring wells has been submitted and the permit number is DEH2015-LMWP-001892.

	ORGANI	ZATION	ADD	DRESS			ITY	EMAIL
IM MANZANO	COUNT	Y OF SAN DIEGO	556	0 OVERLAND	AV, SUITE 410	S	an Diego	
LEANUP ACTIC	ON INFO							
ACTION TYPE	BEGIN DATE EN	D DATE PHASE	CONTAMINANT MA	SS REMOVED	DESCRIPTION			
EXCAVATION		3/1998 Soil	183 Tons	S	Approximately 115 cub over-excavation of disp	ic yards of petrole enser area.	eum-impacted so	oil removed by
	TION	VIEW LTCP CI	HECKLIST	VIEW PA	TH TO CLOSURE PLA	AN	VIEW C	ASE REVIEW
CONTAMINANTS OF CONCERN	<u>CURRENT</u> LAND USE	Supply (PROC)	<u>=</u> ral Supply, GW - In ), GW - Industrial S GW - Municipal and	Service Water		<u>DATE</u> <u>REPORTED</u>		<u>NEARBY /</u> IMPACTED WELLS
Gasoline	Commercial	SW - Cold Free Service Supply Supply, SW - N Warm Freshwa	shwater Habitat, SV v, SW - Municipal a Jon-Contact Water ater Habitat, SW - V V - Wildlife Habitat	W - Industrial Ind Domestic Recreation, S Water Contact	Tank SW -	9/2/1998	Close and Remove Tank	0
FREE PRODUCT	OTHER CONSTITUENTS	NAME OF WATER SYSTEM	LAST REGULATO	RY LAST E		EXPECTEI		<u>T RECENT</u> RE REQUEST
NO	NO	Helix Water District.	8/10/2015	8/10/20	015 7/29/2015	1/4/2016		
NONE	WITHIN 1500 FEE	OF THIS SITE	NGITUDE)					
NONE CALCULATED F	WITHIN 1500 FEE FIELDS (BASED O	OF THIS SITE	WATERSHED NAM	<u>e</u> wer San Die	go - El Cajon (907	.13)		
NONE CALCULATED F APN 3871900800 COUNTY	WITHIN 1500 FEE <sup>-</sup> FIELDS (BASED O <u>GW BAS</u> PUBLIC W	T OF THIS SITE N LATITUDE / LOP IN NAME ATER SYSTEM(S)	WATERSHED NAM San Diego - Lov	wer San Die	go - El Cajon (907 BOX 54153, LOS AN		0054	
NONE CALCULATED F APN 3871900800 COUNTY San Diego	WITHIN 1500 FEE FIELDS (BASED O <u>GW BAS</u> <u>PUBLIC W</u> • METR	T OF THIS SITE N LATITUDE / LOP IN NAME ATER SYSTEM(S) OPOLITAN WAT	WATERSHED NAM San Diego - Lov	wer San Dieg CAL P.O. E	BOX 54153, LOS AN			SI SUBMITTA
NONE CALCULATED F APN 3871900800 COUNTY San Diego MOST RECENT FIELD PT NAME MW-1 MW-1 MW-2 MW-2 MW-3 MW-3 MW-3 MW-3 MW-4 MW-5 MW-6 MW-6 MW-7 MW-8 MW-9 QCEB	WITHIN 1500 FEE FIELDS (BASED O <u>GW BAS</u> <u>PUBLIC W</u> • METR CONCENTRATION	T OF THIS SITE N LATITUDE / LOP IN NAME ATER SYSTEM(S) OPOLITAN WAT	WATERSHED NAM San Diego - Lov TER DIST. OF SO. M CONSTITUENTS BENZENE TO 1.5 UG/L 2 ND 1.9 UG/L 1. ND 1.9 UG/L 0. ND 10.8 UG/L 3.3 ND ND ND ND	wer San Dieg CAL P.O. E IN GROUNDW	BOX 54153, LOS AN	NGELES, CA 9 <u>XYLENES</u> <u>OTHER</u> <u>OTHER</u> <u>OTHER</u> <u>OTHER</u> <u>OTHER</u> <u>OTHER</u> <u>OTHER</u>		51 SUBMITTA TBA ND ND ND 87.9 UG/L ND ≤39.1 UG/L ND ND ND 210 UG/L ND
NONE CALCULATED F APN 3871900800 COUNTY San Diego MOST RECENT FIELD PT NAME MW-1 MW-1 MW-2 MW-2 MW-2 MW-2 MW-3 MW-3 MW-3 MW-4 MW-5 MW-5 MW-6 MW-7 MW-8 MW-9 QCEB QCTB	WITHIN 1500 FEE FIELDS (BASED O <u>GW BAS</u> <u>PUBLIC W</u> • METR CONCENTRATION <u>DATE</u> 9/23/2002 12/3/2014 9/23/2002 12/3/2014 12/3/2014 12/3/2014 12/3/2014 12/3/2014 12/3/2014 12/3/2014 12/3/2014 12/3/2014 12/3/2014	N LATITUDE / LON IN NAME ATER SYSTEM(S) OPOLITAN WAT NS OF PETROLEU TPHg OTHER	WATERSHED NAM           San Diego - Low           TER DIST. OF SO.           UM CONSTITUENTS           BENZENE           1.5 UG/L           2.1 UG/L           1.9 UG/L           5.1 UG/L           0.8 UG/L           ND           10.8 UG/L           ND           Structure	wer San Dieg CAL P.O. E IN GROUNDW DLUENE E 2 UG/L ND 32 UG/L ND 32 UG/L ND ND 1 UG/L ND 1 UG/L ND	BOX 54153, LOS AN ATER - <u>HIDE</u> THYL-BENZENE ND ND ND 1.33 UG/L ND 10.4 UG/L ND ND ND SD 	NGELES, CA 9 <u>XYLENES</u> <u>OTHER</u> <u>OTHER</u> <u>OTHER</u> <u>OTHER</u> <u>OTHER</u> <u>OTHER</u> <u>OTHER</u> <u>OTHER</u> <u>OTHER</u> <u>OTHER</u> <u>OTHER</u> <u>OTHER</u> <u>OTHER</u> <u>OTHER</u> <u>OTHER</u> <u>OTHER</u> <u>OTHER</u> <u>OTHER</u> <u>OTHER</u>	VIEW ES <u>MTBE</u> <u>1.1 UG/L</u> <u>ND</u> <u>1.8 UG/L</u> <u>ND</u> <u>4.4 UG/L</u> <u>6.95 UG/L</u> <u>ND</u> <u>2.16 UG/L</u> <u>ND</u> <u>ND</u> <u>ND</u> <u>ND</u> <u>ND</u> <u>SD</u> <u>SD</u> <u>SD</u> <u>SD</u> <u>SD</u> <u>SD</u> <u>SD</u> <u>SD</u> <u>SD</u> <u>SD</u> <u>SD</u> <u>SD</u> <u>SD</u> <u>SD</u> <u>SD</u> <u>SD</u> <u>SD</u> <u>SD</u> <u>SD</u> <u>SD</u> <u>SD</u> <u>SD</u> <u>SD</u> <u>SD</u> <u>SD</u> <u>SD</u> <u>SD</u> <u>SD</u> <u>SD</u> <u>SD</u> <u>SD</u> <u>SD</u> <u>SD</u> <u>SD</u> <u>SD</u> <u>SD</u> <u>SD</u> <u>SD</u> <u>SD</u> <u>SD</u> <u>SD</u> <u>SD</u> <u>SD</u> <u>SD</u> <u>SD</u> <u>SD</u> <u>SD</u> <u>SD</u> <u>SD</u> <u>SD</u> <u>SD</u> <u>SD</u> <u>SD</u> <u>SD</u> <u>SD</u> <u>SD</u> <u>SD</u> <u>SD</u> <u>SD</u> <u>SD</u> <u>SD</u> <u>SD</u> <u>SD</u> <u>SD</u> <u>SD</u> <u>SD</u> <u>SD</u> <u>SD</u> <u>SD</u> <u>SD</u> <u>SD</u> <u>SD</u> <u>SD</u> <u>SD</u> <u>SD</u> <u>SD</u> <u>SD</u> <u>SD</u> <u>SD</u> <u>SD</u> <u>SD</u> <u>SD</u> <u>SD</u> <u>SD</u> <u>SD</u> <u>SD</u> <u>SD</u> <u>SD</u> <u>SD</u> <u>SD</u> <u>SD</u> <u>SD</u> <u>SD</u> <u>SD</u> <u>SD</u> <u>SD</u> <u>SD</u> <u>SD</u> <u>SD</u> <u>SD</u> <u>SD</u> <u>SD</u> <u>SD</u> <u>SD</u> <u>SD</u> <u>SD</u> <u>SD</u> <u>SD</u> <u>SD</u> <u>SD</u> <u>SD</u> <u>SD</u> <u>SD</u> <u>SD</u> <u>SD</u> <u>SD</u> <u>SD</u> <u>SD</u> <u>SD</u> <u>SD</u> <u>SD</u> <u>SD</u> <u>SD</u> <u>SD</u> <u>SD</u> <u>SD</u> <u>SD</u> <u>SD</u> <u>SD</u> <u>SD</u> <u>SD</u> <u>SD</u> <u>SD</u> <u>SD</u> <u>SD</u> <u>SD</u> <u>SD</u> <u>SD</u> <u>SD</u> <u>SD</u> <u>SD</u> <u>SD</u> <u>SD</u> <u>SD</u> <u>SD</u> <u>SD</u> <u>SD</u> <u>SD</u> <u>SD</u> <u>SD</u> <u>SD</u> <u>SD</u> <u>SD</u> <u>SD</u> <u>SD</u> <u>SD</u> <u>SD</u> <u>SD</u> <u>SD</u> <u>SD</u> <u>SD</u> <u>SD</u> <u>SD</u> <u>SD</u> <u>SD</u> <u>SD</u> <u>SD</u> <u>SD</u> <u>SD</u> <u>SD</u> <u>SD</u> <u>SD</u> <u>SD</u> <u>SD</u> <u>SD</u> <u>SD</u> <u>SD</u> <u>SD</u> <u>SD</u> <u>SD</u> <u>SD</u> <u>SD</u> <u>SD</u> <u>SD</u> <u>SD</u> <u>SD</u> <u>SD</u> <u>SD</u> <u>SD</u> <u>SD</u> <u>SD</u> <u>SD</u> <u>SD</u> <u>SD</u> <u>SD</u> <u>SD</u> <u>SD</u> <u>SD</u> <u>SD</u> <u>SD</u> <u>SD</u> <u>SD</u> <u>SD</u> <u>SD</u> <u>SD</u> <u>SD</u> <u>SD</u> <u>SD</u> <u>SD</u> <u>SD</u> <u>SD</u> <u>SD</u> <u>SD</u> <u>SD</u> <u>SD</u> <u>SD</u> <u>SD</u> <u>SD</u> <u>SD</u> <u>SD</u> <u>SD</u> <u>SD</u> <u>SD</u> <u>SD</u> <u>SD</u> <u>SD</u> <u>SD</u> <u>SD</u> <u>SD</u> <u>SD</u> <u>SD</u> <u>SD</u> <u>SD</u> <u>SD</u> <u>SD</u> <u>SD</u> <u>SD</u> <u>SD</u> <u>SD</u> <u>SD</u> <u>SD</u> <u>SD</u> <u>SD</u> <u>SD</u> <u>SD</u> <u>SD</u> <u>SD</u> <u>SD</u> <u>SD</u> <u>SD</u> <u>SD</u> <u>SD</u> <u>SD</u> <u>SD</u> <u>SD</u> <u>SD</u> <u>SD</u> <u>SD</u> <u>SD</u> <u>SD</u> <u>SD</u> <u>SD</u> <u>SD</u> <u>SD</u> <u>SD</u> <u>SD</u> <u>SD</u> <u>SD</u> <u>SD</u> <u>SD</u> <u>SD</u> <u>SD</u> <u>SD</u> <u>SD</u> <u>SD</u> <u>SD</u> <u>SD</u> <u>SD</u> <u>SD</u> <u>SD</u> <u>SD</u> <u>SD</u> <u>SD</u> <u>SD</u> <u>SD</u> <u>SD</u> <u>SD</u> <u>SD</u> <u>SD</u> <u>SD</u> <u>SD</u> <u>SD</u> <u>SD</u> <u>SD</u> <u>SD</u> <u>SD</u> <u>SD</u> <u>SD</u> <u>SD</u> <u>SD</u> <u>SD</u> <u>SD</u> <u>SD</u> <u>SD</u> <u>SD</u> <u>SD</u> <u>SD</u> <u>SD</u> <u>SD</u> <u>SD</u> <u>SD</u> <u>SD</u> <u>SD</u> <u>SD</u> <u>SD</u> <u>SD</u> <u>SD</u> <u>SD</u> <u>SD</u> <u>SD</u>	TBA ND ND ND ND ND 87.9 UG/L ND <39.1 UG/L ND ND ND ND ND ND ND ND 210 UG/L

https://geotracker.waterboards.ca.gov/regulators/screens/menu.asp?GLOBAL\_ID=T0607302500&TABLE... 10/20/2015

## COUNTY OF SD- FLEET SERVICE

MVV-6 MVV-7 MVV-8	4/2/2008 1/15/2013 1/11/2013	<u>&lt;0.5 MG/KG</u>	<u>&lt;5 UG/KG</u> <u>ND</u> <u>ND</u>	<u>&lt;5 UG/KG</u> <u>ND</u> <u>ND</u>	<u>&lt;5 UG/KG</u> <u>ND</u> <u>ND</u>	ND ND	<u>&lt;5 UG/KG</u> <u>ND</u> <u>ND</u>	<u>&lt;50 UG/KG</u> <u>ND</u> <u>ND</u>
MOST RECENT GEO	WELL DATA -	HIDE					VIEW	ESI SUBMITTALS
FIELD PT NAME MW-1 MW-1A MW-2 MW-2A MW-2A MW-3 MW-3A MW-3A MW-4 MW-5 MW-6 MW-7 MW-7 MW-8 MW-9	9/19, 9/19, 9/19, 9/19, 9/19, 9/19, 9/19, 9/19, 9/19, 9/19, 9/19, 9/19, 9/19,	ATE /2015 /2015 /2015 /2015 /2015 /2015 /2015 /2015 /2015 /2015 /2015 /2015 /2015	DEPTH TO WA 47.71 48.3 37.5 37 46.6 39.7 45.43 38.89 52.15 35.05 49.36 49.36 42.85		SHEEN N N N N N N N N N N N N N	<u>DEPTH T</u>	D FREE PRODUC	<u>T (FT)</u>

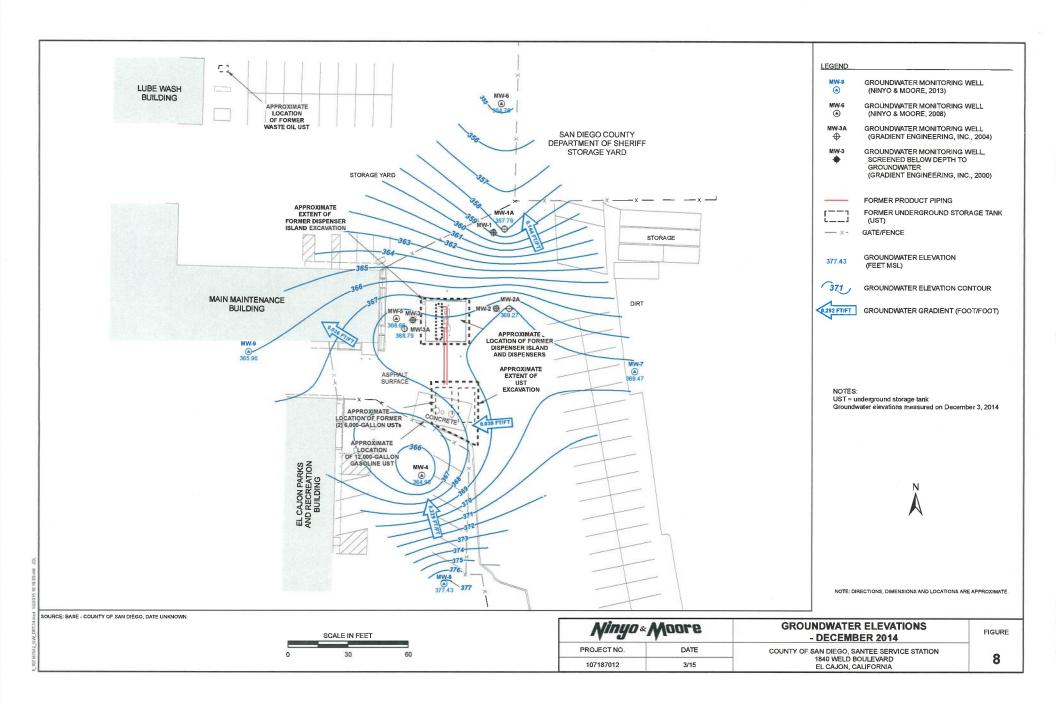
LOGGED IN AS CHINES

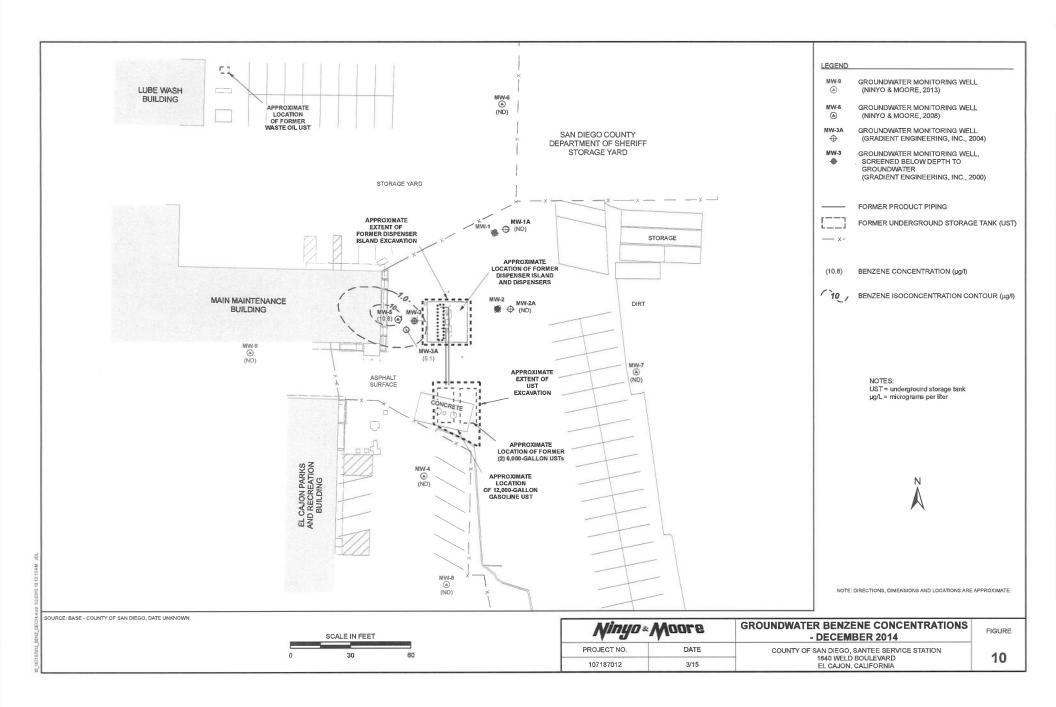
CONTACT GEOTRACKER HELI

#### COUNTY OF SD-FLEET SERVICE

LTCP Checklist	✓ Go		GEOTRACKE	R HOME   MANAGE PROJECTS   REPOR	RTS   SEARC	H   LOGOUT
COUNTY OF SD- FLEET SERVICE (	T0607302500) -	MAP THIS SITE		OPEN - ELIGIB	LE FOR CLO	OSURE
1840 WELD BL EL CAJON , CA 920201067 SAN DIEGO COUNTY		ACTIVITIES REPORT	CASEWORKER:	HT AGENCIES ( LOP (LEAD) - CASE #: H04831-001 <u>COLLEEN HINES</u> - <b>SUPERVISOR:</b> SCC (REGION 9) - CASE #: 9UT3732	TT WELDON	-
VIEW PRINTABLE CASE SUMMARY FOR THIS	SITE			CUF Priority Assigned: D CUF Am	ount Paid: <u>\$0</u>	2
			CR Site ID #: NOT S			
		T WAS LAST MODIFIED BY <u>COLLEEN HINES</u> 3. CLICK <u>HERE</u> TO OPEN A NEW WINDOW WIT				
		S FINAL AS OF 10/20/2015			JRE POLICY	HISTORY
					Г	]
General Criteria - The site satisfies	the policy gener	ral criteria - CLEAR SECTION ANSWERS			L	YES
a. Is the unauthorized release located w	ithin the service an	rea of a public water system?				
Helix Water District.	and the second				YES	O NO
b. The unauthorized release consists or	ly of petroleum (in	<u>nfo)</u> .			YES	O NO
c. The unauthorized ("primary") release	from the UST syst	tem has been stopped.			YES	O NO
d. Free product has been removed to th	e maximum exten	t practicable <u>(info)</u> .		FP Not Encountered	O YES	O NO
e. A conceptual site model that assesse	s the nature, exter	nt, and mobility of the release has been de	veloped <u>(info)</u> .		YES	O NO
f. Secondary source has been removed	to the extent prac	ticable <u>(info)</u> .			• YES	O NO
g. Soil or groundwater has been tested	for MTBE and resu	ults reported in accordance with Health and	d Safety Code Section	O Not Required	d 🖲 YES	O NO
25296.15. h. Does a nuisance exist, as defined by	Water Code secti	on 13050			() YES	• NO
1. Media-Specific Criteria: Ground meets all of the additional character	water - The con istics of one of th	ntaminant plume that exceeds water que five classes of sites listed below <u>c</u>	uality objectives is stab DLEAR SECTION ANSWERS	le or decreasing in areal extent,	and	YES
EXEMPTION - Soil Only Case (Release	e has <u>not</u> Affecte	ed Groundwater - <u>Info</u> )			O YES	NO
Does the site meet any of the Ground					• YES	O NO
1.4 - The contaminant plume that exceed or surface water body is >1,000 feet fro	ds water quality ol n the defined plun	bjectives is <1,000 feet in length. There is ne boundary. The dissolved concentration:	no free product. The nea s of benzene and MTBE a	rest existing water supply well are both <1,000 μg/L.	• YES	O NO
2. Media Specific Criteria: Petrole site-specific conditions satisfy items	um Vapor Intru 2a, 2b, or 2c - <u>c</u>	sion to Indoor Air - The site is consid	lered low-threat for the	vapor-intrusion-to-air pathway i	if [	YES
EXEMPTION - Active Commercial Pe	roleum Fueling F	Facility			O yes	I NO
Does the site meet any of the Petrole	um Vapor Intrusi	on to Indoor Air specific criteria scenar	ios?		• YES	O NO
measurements must satisfy one i, ii, or	iii):	ncentrations Only in Groundwater (Low co				YES
continuous zone that provides a sep building; and contain total TPH <100	aration of at least mg/kg throughout	nts or oxygen <4% and benzene concentra 5 feet vertically between the dissolved pha t the entire depth of the bioattenuation zon	se benzene and the foun e.	dation of existing of potential	• YES	O NO
zone: Is a continuous zone that prov potential building, and contain total T	ides a separation o PH <100 mg/kg th	nts or oxygen <4% and benzene concentra of at least 10 feet vertically between the dia proughout the entire depth of the bioattenu	ation zone.	ind the foundation of existing of	O yes	● NO
iii. For bioattenuation zone with oxyg separation of at least 5 feet vertically <100 mg/kg throughout the entire de	between the disso	zene concentration are <1,000 μg/L, the bio olved phase benzene and the foundation α uation zone.	oattenuation zone: Is a co of existing or potential buil	ntinuous zone that provides a Iding, and contain total TPH	O YES	NO
3. Media Specific Criteria: Direct if it meets 1, 2, or 3 below CLEAR S		tdoor Air Exposure - The site is cons	sidered low-threat for d	irect contact and outdoor air ex	posure	YES
EXEMPTION - The upper 10 feet of s	il is free of petro	bleum contamination			• YES	O NO
Additional Information						
This case should be kept OPEN in spite	of meeting policy	criteria.			O YES	● NO
Has this LTCP Checklist been updated	for FY 15/16?				• YES	O NO
		SPELL CHECK				
	Save F	orm as Partially Completed	Save Form as C	Complete		
LOGGED IN AS CHINES				CONT	ACT GEOTR	ACKER HELF

https://geotracker.waterboards.ca.gov/regulators/screens/closure\_policy.asp?global\_id=T0607302500&ltcp... 10/20/2015





#### John Royal

From:	DEH, Public Records < PublicRecords.DEH@sdcounty.ca.gov>
Sent:	Friday, July 24, 2020 9:44 AM
То:	John Royal
Subject:	Records Request 9463 Slope St
Attachments:	DEH2006-LMWP-104041-DEH-LWQD-Monitoring Well Permit Application.pdf;
	DEH2006-LMWP-104041-DEH-LWQD-Monitoring Well Technical Reports.pdf

Good Morning,

Records found for the requested address and APN have been attached.

No records were found for 9477 & 9477A Slope St.

New Search Function: Scanned files for closed Site Assessment and Mitigation Program cases and Monitoring Well Program permits can be downloaded directly through the new DEH Document Library at:

http://www.sandiegocounty.gov/content/sdc/deh/doclibrary/

You can search by Record ID, APN, address, document category, or keyword.

Thank you,

Edwin C. Andrus

Edwin C. Andrus Office Support Specialist DEH – LWQ

Help us make sure our customers have a positive experience. Please take 60 seconds to provide us with your feedback.



For local information and daily updates on COVID-19, please visit <u>www.coronavirus-sd.com</u>. To receive updates via text, send **COSD COVID19** to **468-311**.

Coronavirus Disease 2019

From: John Royal <jroyal1@cox.net>
Sent: Thursday, July 23, 2020 5:41 PM
To: DEH, Public Records <PublicRecords.DEH@sdcounty.ca.gov>
Subject: file request

Dear DEH: attached are file requests for several addresses and an APN. Your assistance is greatly appreciated.

Sincerely, John Royal PG 6757 Royal Environmental Services, Inc. 619 985 6363



PERMIT #LMON104041 A.P.N. # 384-232-03-00 EST # NONE

#### COUNTY OF SAN DIEGO DEPARTMENT OF ENVIRONMENTAL HEALTH LAND AND WATER QUALITY DIVISION <u>MONITORING WELL PROGRAM</u> <u>GEOTECHNICAL BORING CONSTRUCTION PERMIT</u>

SITE NAME: PROPOSED 10-LOT SUBDIVISION SITE ADDRESS: 9463 SLOPE ST., SANTEE, CA 92071 PERMIT FOR: **ONE LARGE DIAMETER GEOTECHNICAL SOIL BORING** PERMIT APPROVAL DATE: JUNE 9, 2006 PERMIT EXPIRES ON: OCTOBER 7, 2006 RESPONSIBLE PARTY: MR. BRIAN SNOW

#### **PERMIT CONDITIONS:**

- 1. The proposed boring backfill procedures as provided in your permit application is acceptable as long as there is adequate sealing material (bentonite) placed above, across and below any identified slip plane. It is recommended in these situations a minimum of 5 feet of bentonite should straddle any slip plane.
- 2. All borings must be properly destroyed within 24 hours of drilling.
- 3. Placement of any sealing material at a depth greater than 30 feet must be done using the tremie method.
- 4. This work is not connected to any known unauthorized release of hazardous substances. Any contamination found in the course of drilling and sampling must be reported to DEH. All water and soil resulting from the activities covered by this permit must be managed, stored and disposed of as specified in the SAM Manual in Section 5, II, E- 4. (<u>http://www.sdcounty.ca.gov/deh/lwq/sam/manual\_guidelines.html</u>). In addition, drill cuttings must be properly handled and disposed in compliance with the Stormwater Best Management Practices of the local jurisdiction.
- 5. Within 60 days of completing work, submit a well/boring construction report, including all well and/or boring logs and laboratory data to the Well Permit Desk. This report must include all items required by the SAM Manual, Section 5, Pages 6 & 7.
- 6. This office must be given 48-hour notice of any drilling activity on this site and advanced notification of drilling cancellation. Please contact the Well Permit Desk at 619) 338-2339.

DATE: 06/09/2006 APPROVED BY: RNIE L. PROFETA NOTIFIED:

DEH:SAM-9075 (4/03)

	AND VADOSE MONI	ATER TORING WELLS	OFFICE USE ON PERMIT LMON # 104 SAM CASE YN # No DATE RECEIVED: 5-3 FEE PAID: 446.50 CHECK # 11767	1041 ne 31-04
	company responsible for the cons 34 Hubbles Lone	D.E.H. Hold Rantenance, and destruction City <u>Sont</u> ee Phone <u>(6/9) 8</u> 06-3710		3710 ) 92071
B. SITE ASSESSMENT	PROJECT NUMBER - IF	APPLICABLE #		<u>_</u>
	<u>Christian</u> Wheeler <i>Ei</i> 25 Mercary Street onal <u>Troy</u> Wilson Sel Flowers	Gineering City <u>Son</u> Diege Registration # <u>8</u> Phone(8 <u>58) 49</u> 6-9760	0000 ( <u>RG</u> )	<u>921</u> 11 16-9758
D. DRILLING COMPAN Contact Name Rick	<b>J</b>	C57# <u>4271</u> 57		
	3 Gretchen Road	City <u>Chula</u> Uis	Ho⊾ State <u>∠</u> A Zip _	<u>9191</u> 0-6
E. CONSTRUCTION IN	<u> </u>			
TYPE OF WELLS/ BORINGS TO BE CONSTRUCTED	MATERIAL CASING	S TO BE USED SEAL/BORING BACKFILL	PROPOSED CONSTRU Estimated groundwater dept Estimated depth of boring	h: <u>100</u> f
# Groundwater Vadose	Not Applicable Type Gauge	Cement & Bentonite Sand-Cement	Concrete <u>0</u> t surface seal	II. :0 <u>3</u>
Boring     Other	Diameter Well Screen Size	Bentonite		io <u>40</u>
NUMBER OF WELLS TO BE DESTROYED	Filter Pack	Borehole diameter <u>30</u>	Filter Packt	o
_	X Auger	Air Rotary	NOTE: Attach a well construction	
	Percussion		for wells with multiple com	pletions
I agree to comply with the laws of the County of Sa	e requirements of the curr n Diego and the State of C	ent Site Assessment and Mitiga California pertaining to well/bori	ation Manual, and with all ordin ng construction and destruction	ances and
I agree to comply with the laws of the County of Sa DRILLER'S SIGNATURE Within 60 days of comple	e requirements of the curr n Diego and the State of C <i>Market</i> etion, I will furnish the Mon	california pertaining to well/bori	ation Manual, and with all ordin ng construction and destruction DATE $5/25/26$ complete and accurate well/bu	n.

		· · · · · · · · · · · · · · · · · · ·
F. SITE INFORMATION		
<ul> <li><b>1. ASSESSOR'S PARCEL NUMBER</b> <u>384-232-03</u> Site Name <u>Proposed 10-Lot Subdivision</u> Site Address <u>9463 Slope Street</u></li> <li><b>PROPERTY OWNER</b> <u>Brian Snow</u> Phone (<u>619) 806-3710</u> Mailing Address <u>8534 Hubbles Lane</u> <u>92071-</u></li> </ul>	City <u>Santee</u> Ext. Fax City <u>Santee</u>	Zip <u>92071-</u> State <u>CA</u> Zip
NUMBER OF WELLS	TYPE OF WELLS	
2. ASSESSOR'S PARCEL NUMBER Site Name Site Address	City Zip _	
	Fax City State	Zip
NUMBER OF WELLS	TYPE OF WELLS	
3. ASSESSOR'S PARCEL NUMBER Site Name Site Address	City Zip _	
	Fax City State	Zip
NUMBER OF WELLS	TYPE OF WELLS	
4. ASSESSOR'S PARCEL NUMBER Site Name Site Address	City Zip _	· · ·
PROPERTY OWNER Phone Ext Mailing Address	Fax City State	Zip
NUMBER OF WELLS	TYPE OF WELLS	

• . •

.

#### G. FEES (in effect beginning July 1, 2005, through June 30, 2006)

The County Board of Supervisors authorized a *one-time 10% credit* to be applied to the Department of Environmental Health customers. This credit is being provided to qualified fee-based programs that have contributed to the cost reduction/cost containment/cost avoidance efforts initiated by the Department. This is a *one-time fee adjustment* and is applicable to fees and permits due and/or obtained during the period of July 1, 2005 through June 30, 2006. The 10% is <u>not</u> applicable to enforcement fees or fees relating to non-compliance of permit regulations.

ACTIVITY	FEE SCHEDULE	AMOUNT
	FEE ONE-TIME FISCAL YEAR 10% CREDIT	
Permit for Well Installations Only (Groundwater Monitoring Wells, Vadose, Vapor Extraction Wells)	\$185.00 for the first monitoring well \$185.00 10% <\$18.50> =	x \$166.50 \$
Permit for Well Maintenance Inspection (Valid for three years)	\$100.00 for first well maintenance inspection \$100.00 – 10% <\$10.00> =	1 x \$ 90.00 \$
	\$160.00 for each additional well installation \$160.00 – 10% <\$16.00> =	x \$144.00 \$
Each Additional New Well	\$ 30.00 for each additional well maintenance inspection \$ 30.00 - 10% <\$ 3.00> =	x \$ 27.00 \$
<b>Permit for Borings Only</b> (CPT's, Hydropunch, Geoprobes, Temporary Well Points, etc.)	\$185.00 for the first boring \$185.00 – 10% <\$18.50> = \$ 50.00 for each additional boring \$ 50.00 – 10% <\$ 5.00> =	x \$166.50 \$ <u>166.50</u> x \$ 45.00 \$
Permit for Well Destructions Only	\$185.00 for the first destruction \$185.00 – 10% <\$18.50> = \$120.00 for each additional destruction \$120.00 – 10% <\$12.00> =	x \$166.50 \$ x \$108.00 \$
Permit for any Combination of Well Installations, Borings, & Destructions (except UST backfill permit) Permit for any Combination of Well Installations, Borings, & Destructions (except UST backfill permit)	The first activity will be \$185.00. \$185.00 - 10% <\$18.50> = Additional activities will be as follows: \$160.00 for each additional well \$160.00 - 10% <\$16.00> = \$100.00 - 10% <\$10.00> = \$100.00 - 10% <\$10.00> = \$ 30.00 for each additional well maintenance inspection \$ 30.00 - 10% <\$ 3.00> = \$ 50.00 for each additional boring \$ 50.00 - 10% <\$ 5.00> = \$120.00 for each well destruction \$120.00 - 10% <\$12.00> = TOTAL COST OF PERMIT	
Permit for Underground Storage Tank Monitoring System in Backfill (i.e. Enhanced Leak Detection)	(Flat Fee) \$320.00 – 10% <\$32.00> =	-

## H. QUESTIONNAIRE: Please answer all applicable questions completely. For well destructions, complete only #1 below and submit any required supportive documentation.

- 1. If wells are to be destroyed, provide a description of method of destruction N/A
- 2. What is the purpose of the well/boring investigation?
  - a. Part of an ongoing site assessment case in which DEH or another government regulator is the lead agency.
  - b. Part of a Phase I investigation for property ownership transfer or: \_\_\_\_\_
  - c. Geotechnical investigation for proposed construction, land stabilization or:
  - d. Other: \_\_\_\_\_
- 3. What procedures will be used to prevent the well/boring from providing an avenue to contamination during construction? <u>PROPER BACKFILL OF BORING</u>
- 4. What field procedures will be utilized to determine if contamination exists? <u>VISUAL AND OLFACTORY</u> <u>EXAMINATION</u>
- 5. What procedures will be used to determine whether samples will be sent for laboratory testing or archiving? NO SAMPLES SENT TO LABORATORY, GEOTECHNICAL ONLY
- 6. What constituents will be monitored and tested (Include EPA Laboratory Test Methods to be used)? N/A
- 7. How will samples be transported and preserved? TO CWE FACILITIES
- 8. What sampling methods will be used? SPLIT SPOON/BARREL SAMPLING
- 9. Are you proposing a variation from the methods and/or procedures presented in the requirements for the construction or destruction of Vadose and Groundwater Monitoring Wells (Current SAM Manual Requirements)? If yes, specify these variations and include a well construction diagram and all required supporting documentation. Refer to the SAM Manual Appendix B for monitoring well guidelines (<u>http://www/sdcounty.ca.gov/deh/lwq/sam/monitoring\_well.html</u>). :NO
- 10. Are you proposing a variation in drilling and destruction of soil borings from the methods and/or procedures specified in the current SAM manual? If yes, specify these variations and include a destruction diagram. NO
- 11. What procedures will be used to ensure that the drilling equipment will introduce no contamination? <u>ALL</u> <u>EQUIPMENT WILL BE STEAM CLEANED PRIOR TO ARRIVAL</u>
- 12. What methods will be used to clean sampling equipment? ON-SITE WASH AND RINSE
- 13. What cleaning method will be used to clean casing and screen prior to installation? N/A

Page 4 of 4

# Proposed O Lot Residential Development 9463 Slope Street, Santee, CA





+ = Proposed 30 "Diameter Boring Location

May 25, 2006

County of San Diego Department of Environmental Health P.O. Box 129261 San Diego, California 92112-9261

APN: 384-232-0300

#### SUBJECT: ALTERNATIVE FOR BACKFILLING A LARGE DIAMETER GEOTECHNICAL BORING, PROPOSED 10-LOT RESIDENTIAL DEVELOPMENT, 9463 SLOPE STREET, SANTEE, CALIFORNIA.

To Whom It May Concern:

This letter is to describe the backfilling method of a proposed 30-inch diameter bucket auger boring at the at the subject site identified as a residential property located between Slope Street and Weld Boulevard, in the city of Santee, California. The property is identified by Assessor's Parcel Number 384-232-03, and is bounded by Slope Street on the north, the old Buck Knife facilities on the east, and residential properties on the west. It is proposed to drill one geotechnical boring using a 30 inch diameter, truck mounted, bucket auger drill rig. Soil samples will be taken for geotechnical analysis and the boring is expected to be approximately 30 feet deep. We do not anticipate encountering groundwater considering that the water table may be up to 100 feet deep from the existing grade. Upon completion, the boring will be properly backfilled with alternating lifts of excavated soil material and bentonite grout as offered by the Site Assessment and Mitigation Program as an alternative for backfilling large diameter geotechnical borings. Attached is a diagram showing the backfilling procedure and a map with the location of the proposed boring. To the best of our knowledge, the subject site has not or is not now storing substances that could lower the quality of the groundwater beneath the site.

Respectfully submitted,

CHRISTIAN WHEELER ENGINEERING

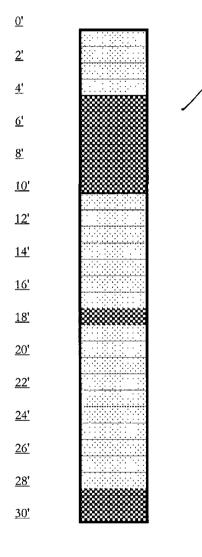
Troy Wilson, PG #8000

#### Alternative for Backfilling Large Diameter Geotechnical Borings



- Clean Native Material

- Bentonite Grout



05/26/2006 13:34	8584509758	GHRISTIAN WHEELEN EN	PAGE PAGE Ø
	County	of San Diego	
GARY W. ERBECK DIRECTOR	LAND ANI P.Q. BQX 12: 619-818-2222	TOF ENVIRONMENTAL HEALTH D WATER QUALITY DIVISION 9261, SAN DIEGO, CA 92112-9261 JFAX 619-338-2316/1-800-263-9922 W.sdcounty.ca.gov/doh/iwq	RICHARD HAAS Asbirtant Director
P	ROPERTY OWNER R	ESPONSIBILITY ACKNOWLEDGEM	ENT
Proposed locations for sub Property Address;	osurface work:	Assessor's Parcel Number	(APN):
9463 Slope Street	t, santer	384-232-03	
<u>LA 92.071</u>			
1 D. BRIAN	SNOW .	owner of the property/properties listed abo	ve, give my permission to
Christian Wheeler	Engineering (consul	iting company, contractor) to conduct the i	ollowing work at the locatio
Instali monitor	vína wells	Destroy monitoring wells	🛛 Drill soil boring
Party must repair, reconstr Responsible Party, must it standards if the Responsib A soil boring is used specifi the definition of a monitorin	ruct or destroy the monitori take the necessary action ble Party does not comple fically to sample soil and, ng well even though no ma	because there are construction and destru aintenance is required. These standards an	erty owner, if different than t onitoring well so it meets t action standards, is included a putlined in the County of S
l understand that <u>Tree</u> authorized signer for <u>Las</u> of Environmental Health in	registered p (registered p ) ماند Poilling n which they have agreed rdinances and laws of the	ial and the State of California Well Standa professional) of <u>Chrithion Whealth En</u> (drilling company) have submitted a signa d to complete the above-stated work acco	e (consulting company) and a displication to the Departments of the requirements of th
		County of San Diego and the State of Cali	fornia pertaining to well/bori
as defined in San Diego C	County Code, Section 67.4	County of San Diego and the State of Cali onal and/or the licensed drilling company sh 424, I, as the property owner, must take th s the standards if the Responsible Party do	ould fail in their responsibiliti e necessary actions to repa
as defined in San Diego C reconstruct or destroy the r actions. The scope of work covere	County Code, Section 67.4 monitoring well so it meets ed by this Acknowledgeme time beyond one year is n	County of San Diego and the State of Cali onal and/or the licensed drilling company sh 424, I, as the property owner, must take th s the standards if the Responsible Party do ent will expire one year from the date of t equired to complete the proposed drilling	ould fail in their responsibiliti e necessary actions to repa as not complete the necessa
as defined in San Diego C reconstruct or destroy the r actions. The scope of work covere below. If an extension of ti	County Code, Section 67.4 monitoring well so it meets ad by this Acknowledgeme time beyond one year is n Owner Responsibility Ag	County of San Diego and the State of Cali onal and/or the licensed drilling company sh 424, I, as the property owner, must take th s the standards if the Responsible Party do ent will expire one year from the date of t equired to complete the proposed drilling reement will be required.	ould fail in their responsibiliti e necessary actions to repare as not complete the necessan he proparty owner's signatu activities or additional work
as defined in San Diego C reconstruct or destroy the r actions. The scope of work covere below. If an extension of ti proposed, a new Property Property Owner Signature:	County Code, Section 67.4 monitoring well so it meets ad by this Acknowledgeme time beyond one year is n Owner Responsibility Ag	County of San Diego and the State of Cali onal and/or the licensed drilling company sh 424, I, as the property owner, must take the s the standards if the Responsible Party do ent will expire one year from the date of t equired to complete the proposed drilling regement will be required.	ould fail in their responsibilitie necessary actions to repare not complete the necessant he proparty owner's signatu activities or additional work
as defined in San Diego C reconstruct or destroy the r actions. The scope of work covere below. If an extension of ti proposed, a new Property Property Owner Signature:	County Code, Section 67.4 monitoring well so it meets ad by this Acknowledgeme time beyond one year is n Owner Responsibility Ago	County of San Diego and the State of Cali onal and/or the licensed drilling company sh 424, I, as the property owner, must take th s the standards if the Responsible Party do ent will expire one year from the date of t equired to complete the proposed drilling reement will be required.	ould fail in their responsibiliti e necessary actions to repa as not complete the necessa

• .

July 20, 2006

RECEIVED 2006 JUL 25 AM 12 03 • •

County of San Diego Department of Environmental Health P.O. Box 129261 San Diego, California 92112-9261

Permit #: LMON 104041 APN: 384-232-03

## SUBJECT: 60-DAY BORING REPORT FOR GEOTECHNICAL INVESTIGATION, PROPOSED 10-LOT RESIDENTIAL DEVELOPMENT, 9463 SLOPE STREET, SANTEE, CALIFORNIA.

To Whom It May Concern:

This letter is to confirm the excavation and backfill of one, 30-inch-diameter bucket auger boring at the subject site. The excavation was drilled to a depth of 37 feel below the existing site grade. Upon completion the boring was backfilled with alternating lifts of bentonite grout and clean native soil material as offered by the Site Assessment and Mitigation Program as an acceptable alternative for backfilling large diameter geotechnical borings. Attached is a plan to scale of the backfilling procedure. The volume-of-backfill material is not encountered in the boring.

Respectfully submitted, CHRISTIAN WHEELER ENGINEERING

Troy Wilson, RG #8000

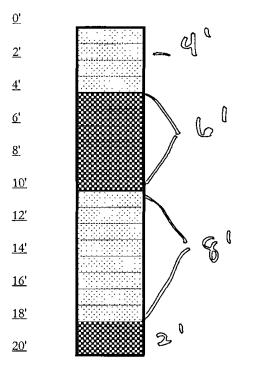
LOG OF TEST BORING NUMBER B-1									
	-		251 BOKING NUMBE				mow		
		avated: 6/15/2006 nt: Larive Bucket Rig		Logge	•	ager	TSW CHC		
Equipment:Larive Bucket RigExisting Elevation:N/A					Project Manager: CHC Depth to Water: N/A				
	-	evation: N/A		Drive			N/A		
				54	MPLES		T		1
t)	Ð							<b>.</b>	~
DEPTH (feet)	<b>GRAPHIC LOG</b>						MOISTURE (%)	LM.	OR
HT	)HI(	SUMMARY OF SUBSUF	FACE CONDITIONS	1   E	BULK	PENETRATIO	URI	DRY UNIT WT (pcf)	LABORATOR) TESTS
OEP	RAF					VET	IST	л ЦП Д	TE BOF
	G			14.2		PEN	MO	DR	LAJ
	ويوني دوني دوني	Artificial Fill (Qaf): Light brown, dat	np to moist, loose to medium				1		
	121. 14.683 14.683	dense, SILTY SAND (SM), with some	•	C	<				
$\begin{bmatrix} 2 \\ \end{bmatrix}$		diameter. Contact at 2½ feet.							
		Landslide Deposits (Qls): Dark brownish-gray, moist, medium stiff,							
		SANDY CLAY (CL), with some rock up to 6 inches in diameter.							
							1		
- 6									
		Pale olive to grayish-brown, moist to v	ery moist, loose to medium			1			
Γ°		dense, CLAYEY GRAVEL (GC), with	-						
		Contact at 8 feet-8 inches.		cate to the ca	1*	1			
Γ		Light to medium olive green, moist, m	edium stiff, SANDY		$\square$				
		CLAY (CL), massive, with some grave	l and cobble sized rock.	C	մ				
		Fractures near vertical and horizontal	present from 9 to 20 feet.	C	< []]				
		At 13 feet fine decrease and becomes				1			
- 14				С	J				
Γ									
- 16		Slight to moderate plastic lense 1/16 t	o 1/18 inch thick present at						
		18 feet-2 inches.	<b>1</b>						
- 18		Hard rock floater > 30 inches in diam	eter sloping to the southwest						
20		present at 19 feet-8 inches.		C	al	3			
- 20		Test boring terminated at 20 feet and	properly backfilled with $\pm$ 7 cubic f	eet of be	ntonii	te grou	t mix.		
		473	PROPOSED 10-LOT R	ESIDE	NTI	AL D	EVEL	.OPM	ENT
			9463 Slope S	treet, S	antee	e, Cali	fornia		
	Cŀ	IRISTIAN WHEELER NGINEERING	BY: MW		ATE:			July 20	06
	L:	NGINEERING	JOB NO. : 2051040	PI	ATE	NO.:		2	

## Alternative for Backfilling Large Diameter Geotechnical Boring Number B-1



- Clean Native Material

- Bentonite Grout



	LOG OF TEST BORING NUMBER B-2						. <u>.</u>			]
Date Excavated:6/15/2006Equipment:Larive Bucket RigExisting Elevation:N/AFinish Elevation:N/A				I F I	Logged Project I Depth to Drive W	Man o Wa	ater:	TSW CHC N/A N/A		
DEPTH (feet)	GRAPHIC LOG	SUMMARY OF SUBSUI	RFACE CONDITIO	NS	SAMPLE TYPE		PENETRATION (blows/foot)	MOISTURE (%)	DRY UNIT WT. (pcf)	LABORATORY TESTS
- 2		<u>Artificial Fill (Qaf):</u> Light brown, dat dense, SILTY SAND (SM), with some diameter. Contact at 2½ feet.	-							
- 4 - 6		Landslide Deposits (Qls): Dark bro SANDY CLAY (CL), with some rock								
- 8	<ul> <li>Pale olive to grayish-brown, moist, medium stiff, CLAYEY</li> <li>GRAVEL (GC), with abundant cobbles. Contact at 8½ feet.</li> <li>Light to medium olive green, moist, medium stiff, SANDY</li> </ul>									
- 12 - 14 - 16		CLAY (CL), with slight to moderate c At 12½ feet becomes stiff.	aliche infilled fractures.							
- 18	<ul> <li>Precipitate infilled fractures present at 17 feet.</li> <li>Gradational decrease in fines from 18<sup>1</sup>/<sub>2</sub> to 20 feet.</li> </ul>									
<b>└</b> 20		Test boring continued on Plate No. 5						I		,I
			PROPOSED 94	10-LOT RES					ОРМЈ	ENT
	Cŀ	IRISTIAN WHEELER.	BY:	MW	DAT				July 200	)6
		NGINEERING	JOB NO. : 2	051040	PLA	ATE NO.: 4				

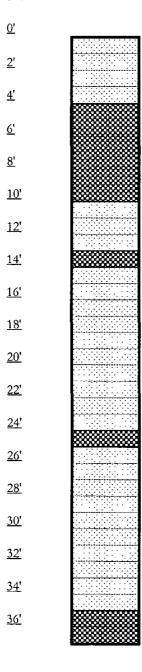
Ų									
LOG OF TEST BORING NUMBER B-2 Continued									
Equip Exist	Equipment:Larive Bucket RigPrExisting Elevation:N/ADescription:			Project Depth t	ogged by: TSW roject Manager: CHC repth to Water: N/A rive Weight: N/A				
DEPTH (feet)	SUMMARY OF SUBSURF				BULK	PENETRATION (blows/foot)	MOISTURE (%)	DRY UNIT WT. (pcf)	LABORATORY TESTS
- 22	Landslide Deposits (Qls): Light red to olive green, moist, stiff,         SANDY CLAY (CL), with trace gravels.         Brecciated zone of claystone with chunks of sandstone and some								
- 24 - 26 - 28	<ul> <li>24</li> <li>24</li> <li>24</li> <li>26</li> <li>26</li> <li>26</li> <li>27</li> <li>27</li> <li>28</li> <li>28</li> <li>29</li> <li>29</li> <li>20</li> <li>20</li> <li>21</li> <li>21</li> <li>22</li> <li>23</li> <li>24</li> <li>24</li> <li>24</li> <li>25</li> <li>25</li> <li>26</li> <li>27</li> <li>28</li> <li>28</li> <li>29</li> <li>29</li> <li>29</li> <li>20</li> <li>21</li> <li>21</li> <li>22</li> <li>24</li> <li>24</li> <li>25</li> <li>25</li> <li>26</li> <li>27</li> <li>28</li> <li>29</li> <li>29</li> <li>20</li> <li>21</li> <li>21</li> <li>22</li> <li>23</li> <li>24</li> <li>24</li> <li>25</li> <li>25</li> <li>26</li> <li>27</li> <li>28</li> <li>29</li> <li>29</li> <li>20</li> <li>21</li> <li>21</li> <li>22</li> <li>23</li> <li>24</li> <li>24</li> <li>25</li> <li>24</li> <li>25</li> <li>24</li> <li>25</li> <li>24</li> <li>25</li> <li>25</li> <li>24</li> <li>25</li> <li>25</li> <li>26</li> <li>27</li> <li>28</li> <li>29</li> <li>29</li> <li>29</li> <li>20</li> <li>21</li> <li>21</li> <li>22</li> <li>23</li> <li>24</li> <li>24</li> <li>25</li> <li>24</li> <li>25</li> <li>24</li> <li>25</li> <li>24</li> <li>25</li> <li>25</li> <li>26</li> <li>27</li> <li>28</li> <li>29</li> <li>29</li> <li>29</li> <li>20</li> <li>21</li> <li>21</li> <li>21</li> <li>21</li> <li>21</li> <li>22</li> <li>23</li> <li>24</li> <li>24</li> <li>25</li> <li>24</li> <li>25</li> <li>24</li> <li>25</li> <li>24</li> <li>25</li> <li>25</li> <li>26</li> <li>27</li> <li>28</li> <li>28</li> <li>29</li> <li>29</li> <li>20</li> <li>21</li> <li>21</li> <li>21</li> <li>22</li> <li>23</li> <li>24</li> <li>24</li> <li>24</li> <li>25</li> <li>24</li> <li>25</li> <li>24</li> <li>25</li> <li>24</li> <li>25</li> <li>24</li> <li>25</li> <li>26</li> <li>27</li> <li>28</li> <li>28</li> <li>29</li> <li>29</li> <li>20</li> <li>20</li> <li>21</li> <li>21</li> <li>22</li> <li>23</li> <li>24</li> <li>24</li> <li>24</li> <li>25</li> <li>24</li> <li>25</li> <li>24</li> <li>25</li> <li>24</li> <li>25</li> <li>24</li> <li>25</li> <li>26</li> <li>26</li> &lt;</ul>			Cal		4			
30	Seepage becomes heavy at 29½ feet.			Cal		6/5"			
- 32 - 34 - 36	<ul> <li>Weathered Granitic Rock (Kgr): Medium gray to medium reddishbrown, moist to very moist, dense to very dense, SILTY SAND-WELL GRADED SAND (SM-SP).</li> <li>34</li> </ul>			СК					
- 38	- 38 Test boring terminated at 37 feet.								
40	Boring properly backfilled with $\pm$ 13 cubic feet of bentonite grout mix.								
		PROPOS	ED 10-LOT RI 9463 Slope St					OPM	ENT
		3Y:	MW	DATE: July 2006			06		
	ENGINEERING	OB NO. :	2051040	PLA	TE	NO.: 5			

## Alternative for Backfilling Large Diameter Geotechnical Boring Number B-2



- Clean Native Material

- Bentonite Grout



## APPENDIX B PHOTOGRAPHS



Photograph 1: View of front of property from Slope Street looking south.



Photograph 2: View of front of property along Slope Street looking east. Large commercial building 1900 Weld Boulevard is visible in background.



Photograph 3: View of front of property looking east to southeast across Slope Street. Residential building is 9477A Slope Street.



Photograph 4: View of front of property looking west to southwest along Slope Street.



Photograph 5: View of residential properties along Slope Street north of property looking west.




Photograph 6: View of adjacent property from Weld Boulevard looking northeast from top of slope on Weld Boulevard at south end of property. Fence along eastern property line is visible in center of view.



Photograph 7: View of property from Weld Boulevard looking north from top of slope looking north.



Photograph 8: View of property from Weld Boulevard looking northwest from top of slope.



Photograph 9: View of Weld Boulevard looking east at south end of property. Storm drain is directed to drainage channel onsite.



Photograph 10: View of adjacent property from Weld Boulevard looking northeast from top of slope on Weld Boulevard at south end of property. New building on 1900 Weld Boulevard property is visible in center of view.



Photograph 11: View of adjacent property and slope up to Weld Boulevard at south end of property. Fence along eastern property line is visible in center of view.



Photograph 12: View of adjacent property from midway along the eastern side of the site.



Photograph 13: View of drainage onsite where it exits the subject site to the adjacent property looking northeast.



Photograph 14: View of adjacent property at northwestern corner of the site along Slope Street.



Photograph 15: View of second residence along western side of site. Western property line is just beyond left side of view.



Photograph 16: View of western property line from near southwest corner of site looking north.



Photograph 17: View of southwestern corner of property looking west along property lines of adjacent residences.



Photograph 18: View of drainage ditch along bottom of slope on southern end of site looking west.



Photograph 19: View of mid-potion of southern end of site looking south and stored Rip Rap material in this area.



Photograph 20: View of mid-potion of site on east side looking north and minor soil stored in this area.



Photograph 21: View of mid-potion of north end of site looking north.



Photograph 22: View of second residence 9477A Slope Street in northeast corner of site looking northeast.



Photograph 23: Detail view of current occupants of the business park east of site.



Photograph 24: Detail view of road sign for 1840 Weld Boulevard a former leaking underground storage tank site.

APPENDIX C EDR REPORTS

### **Slope Road**

9463-9477A Slope Road Santee, CA 92071

Inquiry Number: 6133299.8 July 24, 2020

# **The EDR Aerial Photo Decade Package**



6 Armstrong Road, 4th floor Shelton, CT 06484 Toll Free: 800.352.0050 www.edrnet.com

## EDR Aerial Photo Decade Package

#### Site Name:

#### Client Name:

07/24/20

Slope Road 9463-9477A Slope Road Santee, CA 92071 EDR Inquiry # 6133299.8 Royal Environmental Services 4704 50th Street SanDiego, CA 92115 Contact: John Royal



Environmental Data Resources, Inc. (EDR) Aerial Photo Decade Package is a screening tool designed to assist environmental professionals in evaluating potential liability on a target property resulting from past activities. EDR's professional researchers provide digitally reproduced historical aerial photographs, and when available, provide one photo per decade.

Search	Results:		
<u>Year</u>	Scale	Details	Source
2016	1"=500'	Flight Year: 2016	USDA/NAIP
2012	1"=500'	Flight Year: 2012	USDA/NAIP
2009	1"=500'	Flight Year: 2009	USDA/NAIP
2005	1"=500'	Flight Year: 2005	USDA/NAIP
1996	1"=500'	Flight Date: September 30, 1996	USGS
1994	1"=500'	Acquisition Date: May 31, 1994	USGS/DOQQ
1989	1"=500'	Flight Date: August 14, 1989	USDA
1985	1"=500'	Flight Date: July 29, 1985	USDA
1979	1"=500'	Flight Date: January 27, 1979	EDR Proprietary Landiscor
1970	1"=500'	Flight Date: March 06, 1970	EDR Proprietary Landiscor
1966	1"=500'	Flight Date: November 02, 1966	USGS
1964	1"=500'	Flight Date: April 08, 1964	USDA
1953	1"=500'	Flight Date: April 14, 1953	USDA
1949	1"=500'	Flight Date: February 16, 1949	USDA
1928	1"=500'	Flight Date: November 01, 1928	EDR Proprietary Landiscor

When delivered electronically by EDR, the aerial photo images included with this report are for ONE TIME USE ONLY. Further reproduction of these aerial photo images is prohibited without permission from EDR. For more information contact your EDR Account Executive.

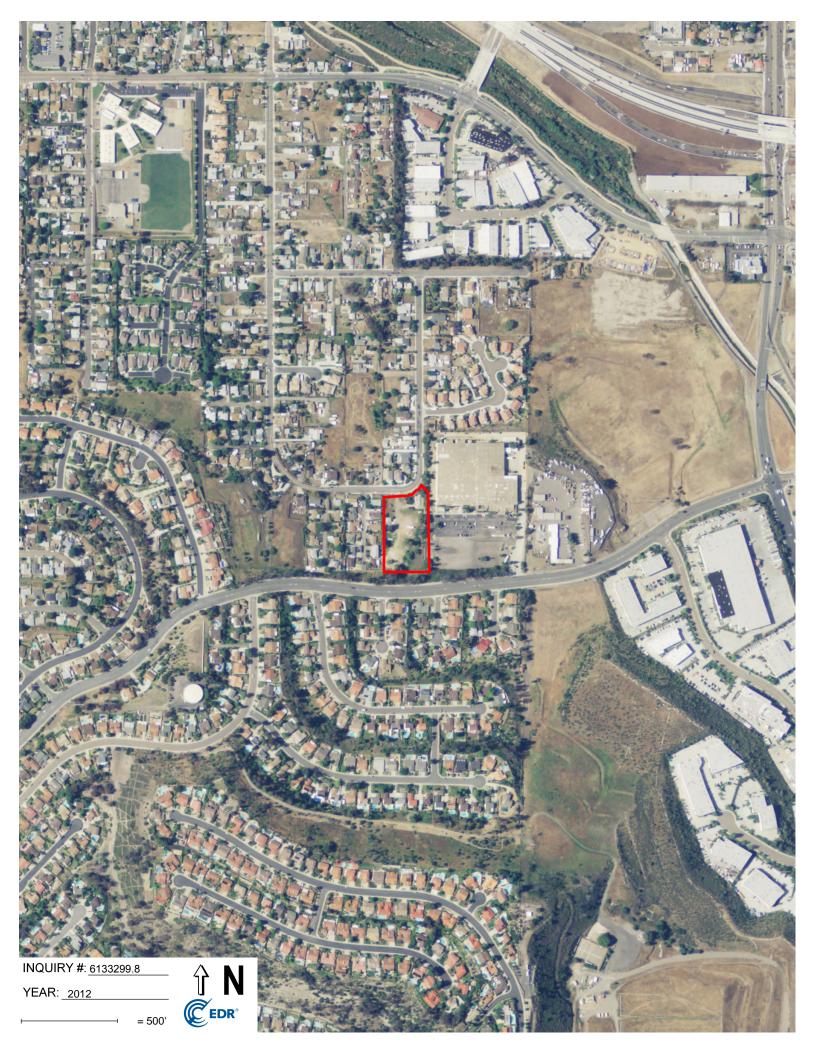
#### **Disclaimer - Copyright and Trademark Notice**

This Report contains certain information obtained from a variety of public and other sources reasonably available to Environmental Data Resources, Inc. It cannot be concluded from this Report that coverage information for the target and surrounding properties does not exist from other sources. NO WARRANTY EXPRESSED OR IMPLIED, IS MADE WHATSOEVER IN CONNECTION WITH THIS REPORT. ENVIRONMENTAL DATA RESOURCES, INC. SPECIFICALLY DISCLAIMS THE MAKING OF ANY SUCH WARRANTIES, INCLUDING WITHOUT LIMITATION, MERCHANTABILITY OR FITNESS FOR A PARTICULAR USE OR PURPOSE. ALL RISK IS ASSUMED BY THE USER. IN NO EVENT SHALL ENVIRONMENTAL DATA RESOURCES, INC. BE LIABLE TO ANYONE, WHETHER ARISING OUT OF ERRORS OR OMISSIONS, NEGLIGENCE, ACCIDENT OR ANY OTHER CAUSE, FOR ANY LOSS OF DAMAGE, INCLUDING, WITHOUT LIMITATION, SPECIAL, INCIDENTAL, CONSEQUENTIAL, OR EXEMPLARY DAMAGES. ANY LIABILITY ON THE PART OF ENVIRONMENTAL DATA RESOURCES, INC. IS STRICTLY LIMITED TO A REFUND OF THE AMOUNT PAID FOR THIS REPORT. Purchaser accepts this Report "AS IS". Any analyses, estimates, ratings, environmental risk levels or risk codes revision or prediction or forecast of, any environmental risk for any property. Only a Phase I Environmental Ste Assessment performed by an environmental professional can provide information regarding the environmental risk for any property. Additionally, the information provide in this Report as legal advice.

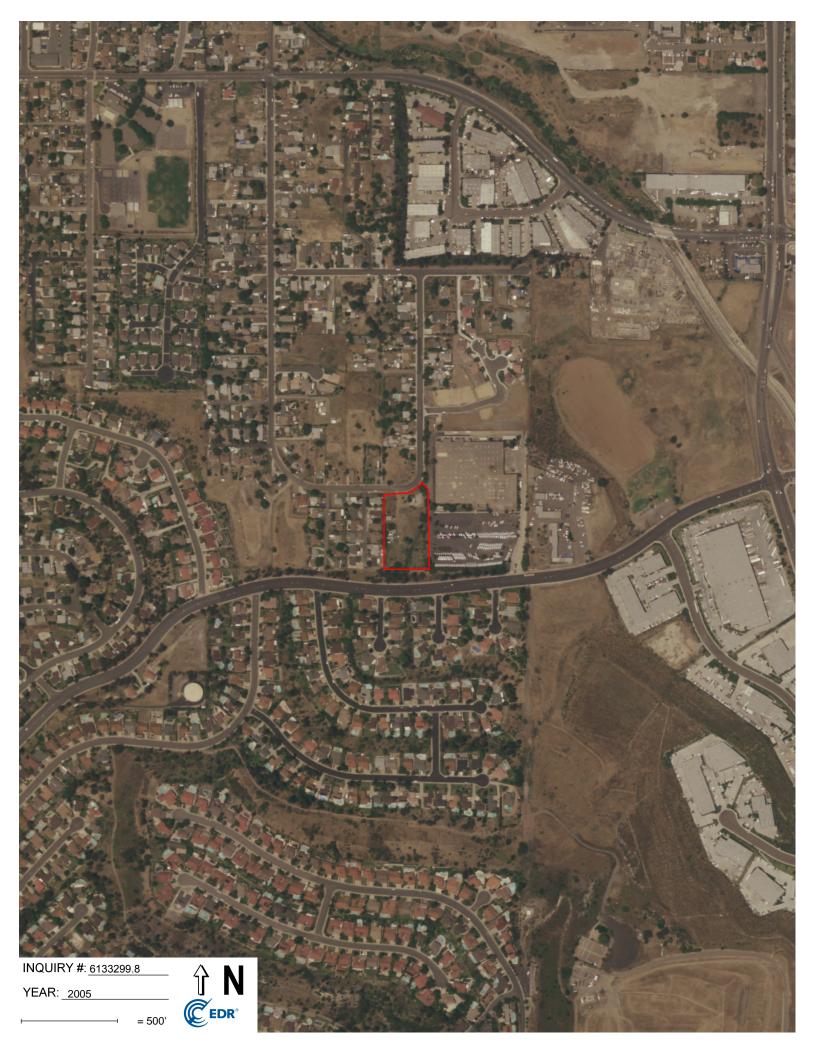
Copyright 2020 by Environmental Data Resources, Inc. All rights reserved. Reproduction in any media or format, in whole or in part, of any report or map of Environmental Data Resources, Inc., or its affiliates, is prohibited without prior written permission.

EDR and its logos (including Sanborn and Sanborn Map) are trademarks of Environmental Data Resources, Inc. or its affiliates. All other trademarks used herein are the property of their respective owners.


































Slope Road 9463-9477A Slope Road Santee, CA 92071

Inquiry Number: 6133299.4 July 24, 2020

# EDR Historical Topo Map Report with QuadMatch™



6 Armstrong Road, 4th floor Shelton, CT 06484 Toll Free: 800.352.0050 www.edrnet.com

#### Site Name:

#### **Client Name:**

07/24/20

Slope Road 9463-9477A Slope Road Santee, CA 92071 EDR Inquiry # 6133299.4 Royal Environmental Services 4704 50th Street SanDiego, CA 92115 Contact: John Royal



EDR Topographic Map Library has been searched by EDR and maps covering the target property location as provided by Royal Environmental Services were identified for the years listed below. EDR's Historical Topo Map Report is designed to assist professionals in evaluating potential liability on a target property resulting from past activities. EDRs Historical Topo Map Report includes a search of a collection of public and private color historical topographic maps, dating back to the late 1800s.

Search Resul	lts:	Coordinates:	
P.O.#	NA	Latitude:	32.826873 32° 49' 37" North
Project:	Slope Road	Longitude:	-116.990471 -116° 59' 26" West
-	·	UTM Zone:	Zone 11 North
		UTM X Meters:	500891.89
		UTM Y Meters:	3632094.37
		Elevation:	425.40' above sea level
Maps Provide	ed:		
2012	1939		
1994, 1996	1930		
1975	1903		
1967	1901		
1953, 1955	1893		
1948			
1947			
1942			

#### **Disclaimer - Copyright and Trademark Notice**

This Report contains certain information obtained from a variety of public and other sources reasonably available to Environmental Data Resources, Inc. It cannot be concluded from this Report that coverage information for the target and surrounding properties does not exist from other sources. NO WARRANTY EXPRESSED OR IMPLIED, IS MADE WHATSOEVER IN CONNECTION WITH THIS REPORT. ENVIRONMENTAL DATA RESOURCES, INC. SPECIFICALLY DISCLAIMS THE MAKING OF ANY SUCH WARRANTIES, INCLUDING WITHOUT LIMITATION, MERCHANTABILITY OR FITNESS FOR A PARTICULAR USE OR PURPOSE. ALL RISK IS ASSUMED BY THE USER. IN NO EVENT SHALL ENVIRONMENTAL DATA RESOURCES, INC. BE LIABLE TO ANYONE, WHETHER ARISING OUT OF ERRORS OR OMISSIONS, NEGLIGENCE, ACCIDENT OR ANY OTHER CAUSE, FOR ANY LOSS OF DAMAGE, INCLUDING, WITHOUT LIMITATION, SPECIAL, INCIDENTAL, CONSEQUENTIAL, OR EXEMPLARY DAMAGES. ANY LIABILITY ON THE PART OF ENVIRONMENTAL DATA RESOURCES, INC. IS STRICTLY LIMITED TO A REFUND OF THE AMOUNT PAID FOR THIS REPORT. Purchaser accepts this Report "AS IS". Any analyses, estimates, ratings, environmental risk levels or risk codes provided in this Report are provided for illustrative purposes only, and are not intended to provide, nor should they be interpreted as providing any facts regarding, or prediction or forecast of, any environmental risk for any property. Only a Phase I Environmental Site Assessment performed by an environmental professional can provide information regarding the environmental risk for any property. Additionally, the information provide in this Report is not to be construed as legal advice.

Copyright 2020 by Environmental Data Resources, Inc. All rights reserved. Reproduction in any media or format, in whole or in part, of any report or map of Environmental Data Resources, Inc., or its affiliates, is prohibited without prior written permission.

EDR and its logos (including Sanborn and Sanborn Map) are trademarks of Environmental Data Resources, Inc. or its affiliates. All other trademarks used herein are the property of their respective owners.

This EDR Topo Map Report is based upon the following USGS topographic map sheets.

#### **2012 Source Sheets**



El Cajon 2012 7.5-minute, 24000

La Mesa 2012 7.5-minute, 24000

#### 1994, 1996 Source Sheets





La Mesa 1994 7.5-minute, 24000 Aerial Photo Revised 1994

El Cajon 1996 7.5-minute, 24000

#### **1975 Source Sheets**



El Cajon 1975 7.5-minute, 24000 Aerial Photo Revised 1953

La Mesa 1975 7.5-minute, 24000 Aerial Photo Revised 1975

#### **1967 Source Sheets**



El Cajon 1967 7.5-minute, 24000 Aerial Photo Revised 1966



1967 7.5-minute, 24000 Aerial Photo Revised 1966

This EDR Topo Map Report is based upon the following USGS topographic map sheets.

#### 1953, 1955 Source Sheets





7.5-minute, 24000

Aerial Photo Revised 1953

1955

La Mesa 1953 7.5-minute, 24000 Aerial Photo Revised 1950

#### **1948 Source Sheets**



EL CAJON 1948 15-minute, 50000

#### **1947 Source Sheets**



La Mesa 1947 7.5-minute, 24000

#### **1942 Source Sheets**



La Mesa 1942 7.5-minute, 31680

This EDR Topo Map Report is based upon the following USGS topographic map sheets.

#### **1939 Source Sheets**



El Cajon 1939 15-minute, 62500

#### **1930 Source Sheets**



La Jolla 1930 15-minute, 62500

#### **1903 Source Sheets**



La Jolla 1903 15-minute, 62500



Elcajon 1903 15-minute, 62500



El Cajon 1903 15-minute, 62500

#### **1901 Source Sheets**



Elcajon 1901 15-minute, 62500

This EDR Topo Map Report is based upon the following USGS topographic map sheets.

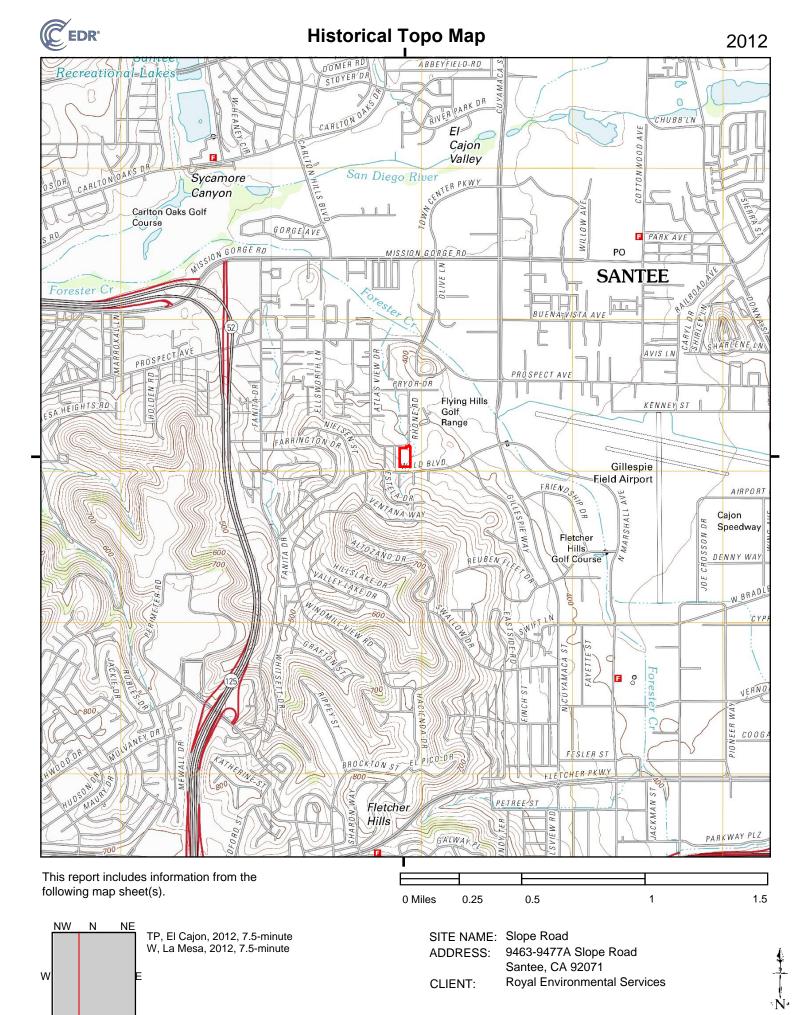
#### **1893 Source Sheets**





El Cajon 1893 15-minute, 62500

Elcajon 1893 15-minute, 62500



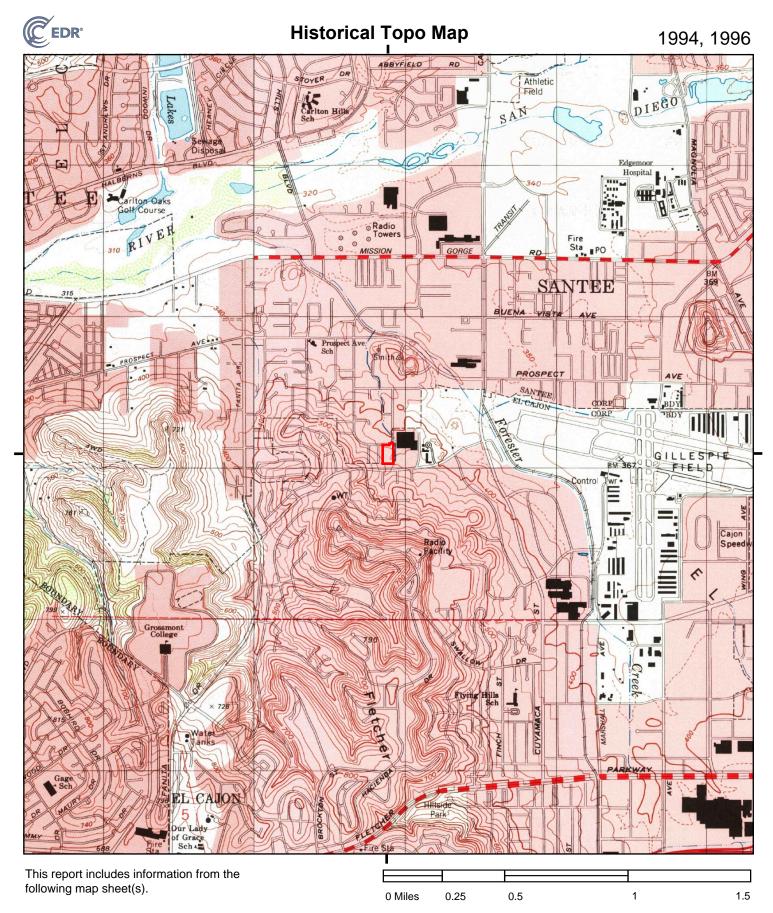
SW

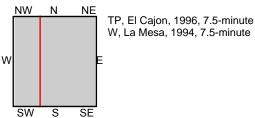
S

SE

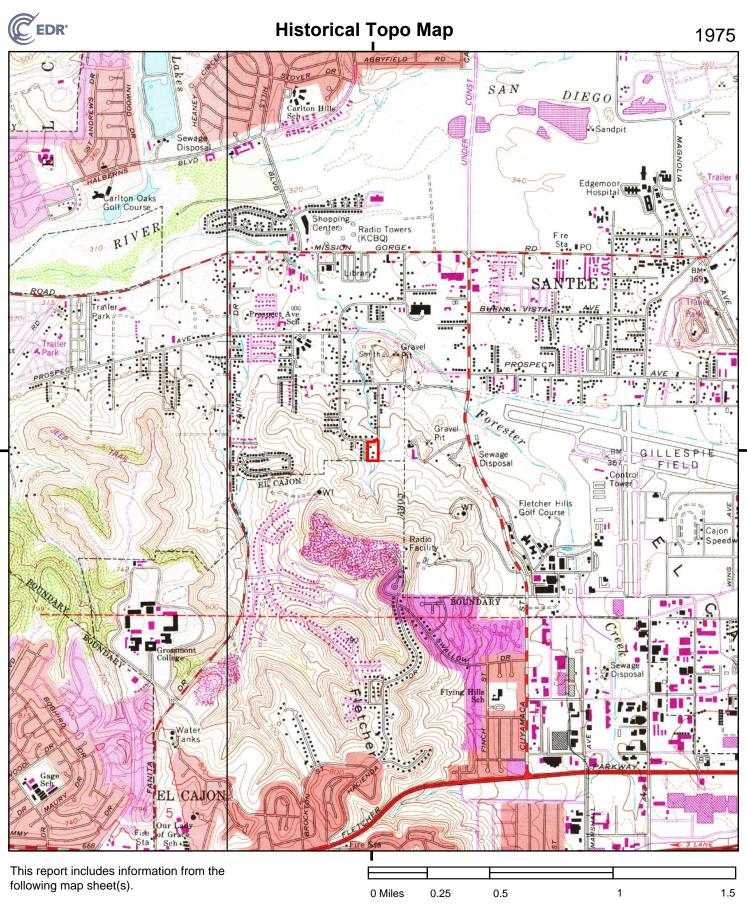
6133299 - 4 pag

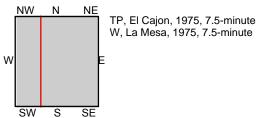
page 7



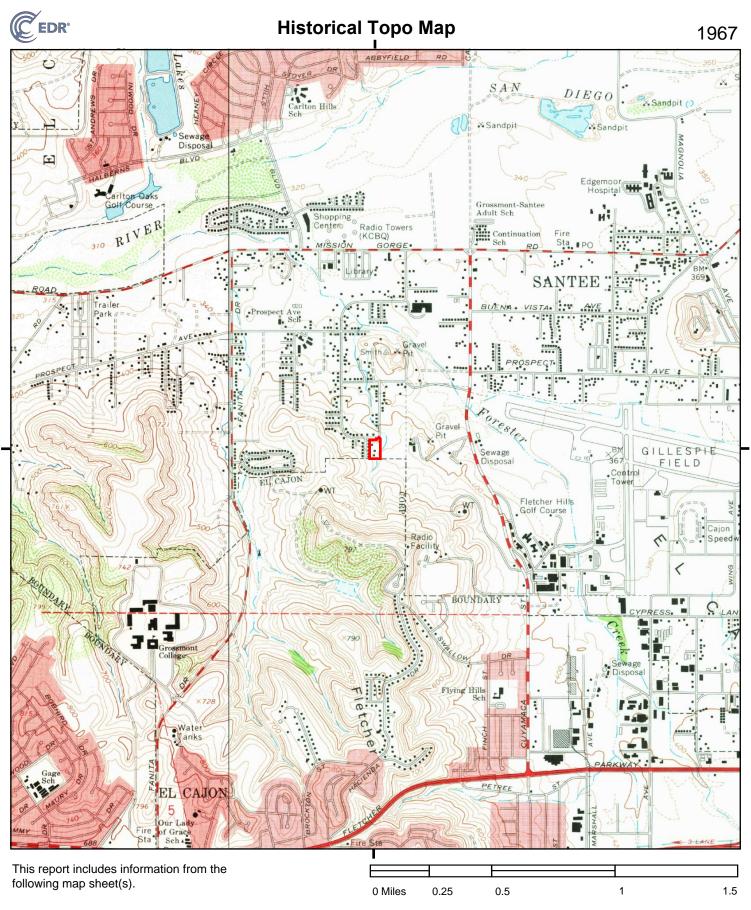


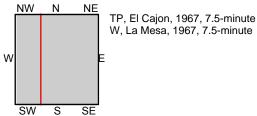




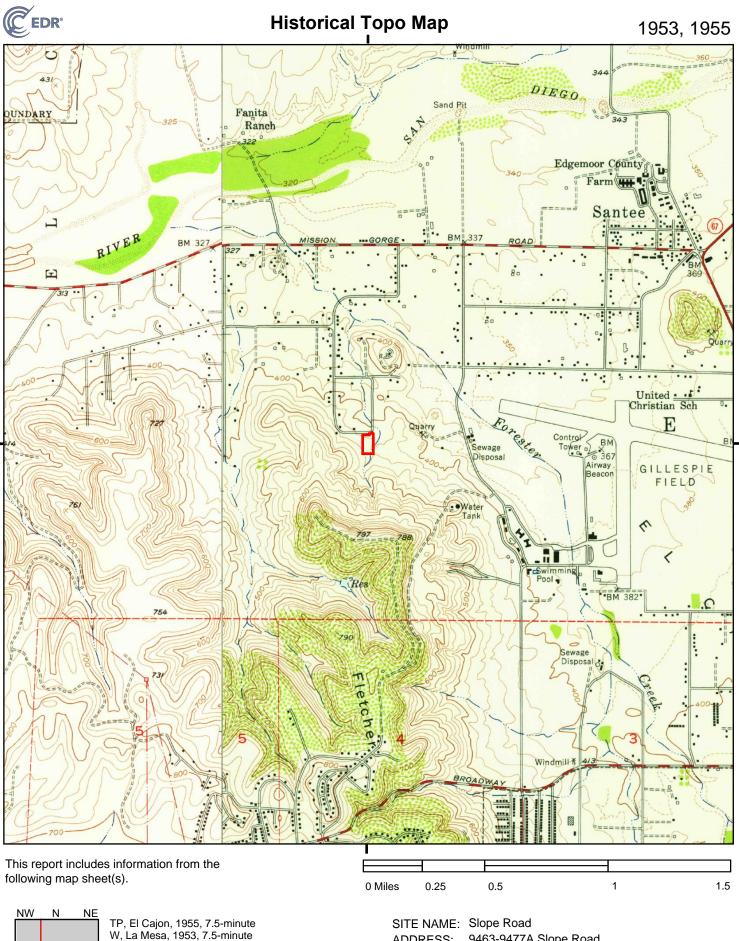



SITE NAME:	Slope Road
ADDRESS:	9463-9477A Slope Road
	Santee, CA 92071
CLIENT:	Royal Environmental Services





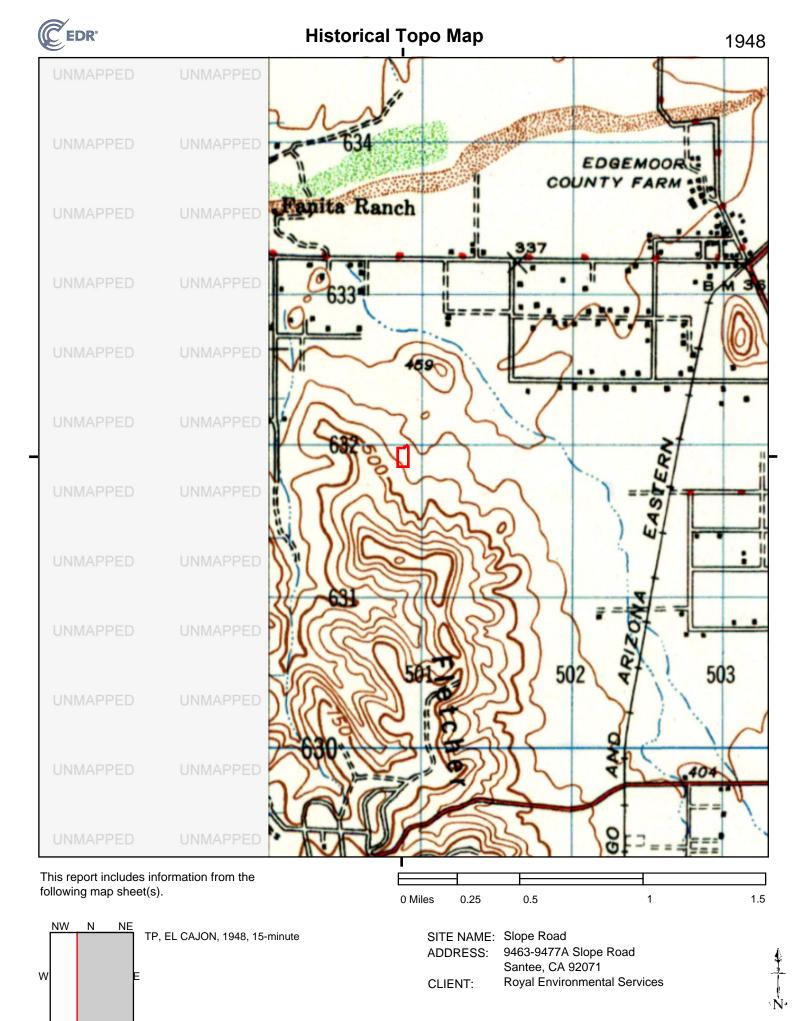
SITE NAME:	Slope Road
ADDRESS:	9463-9477A Slope Road
	Santee, CA 92071
CLIENT:	Royal Environmental Services





W

SITE NAME: Slope Road ADDRESS: 9463-9477A Slope Road Santee, CA 92071 CLIENT: Royal Environmental Services

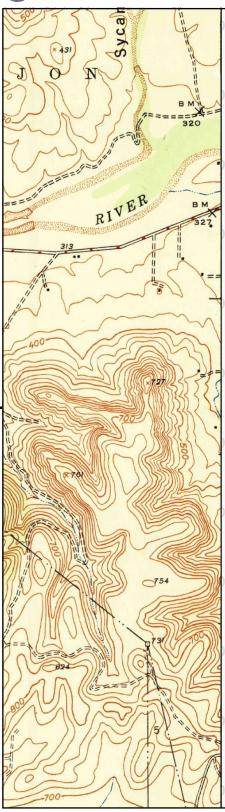


SW

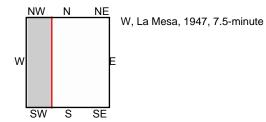
S

SE





This report includes information from the following map sheet(s).



	ADDRESS: 9463 Sant	e Road 9-9477A Slope Road ee, CA 92071	os
	0 Miles 0.25 0	.5 1	1.5
UNMAPPED	UNMAPPED	UNMAPPED	UNMAPPED
UNMAPPED	UNMAPPED	UNMAPPED	UNMAPPED
UNMAPPED	UNMAPPED	UNMAPPED	UNMAPPED
UNMAPPED	UNMAPPED	UNMAPPED	UNMAPPED
UNMAPPED	UNMAPPED	UNMAPPED	UNMAPPED
UNMAPPED	UNMAPPED	UNMAPPED	UNMAPPED
UNMAPPED	UNMAPPED	UNMAPPED	UNMAPPED
UNMAPPED	UNMAPPED	UNMAPPED	UNMAPPED
UNMAPPED	UNMAPPED	UNMAPPED	UNMAPPED
UNMAPPED	UNMAPPED	UNMAPPED	UNMAPPED
UNMAPPED	UNMAPPED	UNMAPPED	UNMAPPED
UNMAPPED	UNMAPPED	UNMAPPED	UNMAPPED

Royal Environmental Services

CLIENT:

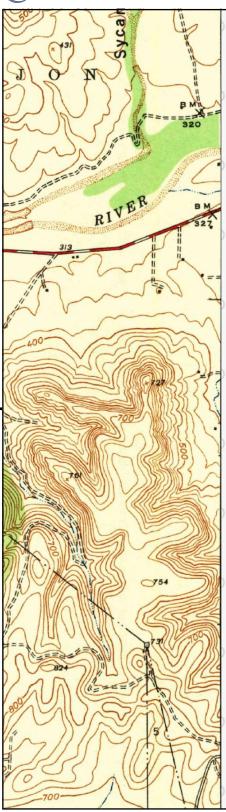
# Historical Topo Map

6133299 - 4 page 13

٠N

1947





Historical Topo Map

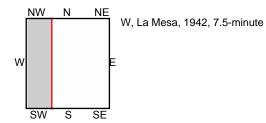
1942

	ADDRESS: 9463	e Road 3-9477A Slope Road ee, CA 92071	
	0 Miles 0.25 0	.5	1 1.5
UNMAPPED	UNMAPPED	UNMAPPED	UNMAPPED
UNMAPPED	UNMAPPED	UNMAPPED	UNMAPPED
UNMAPPED	UNMAPPED	UNMAPPED	UNMAPPED
UNMAPPED	UNMAPPED	UNMAPPED	UNMAPPED
UNMAPPED	UNMAPPED	UNMAPPED	UNMAPPED
UNMAPPED	UNMAPPED	UNMAPPED	UNMAPPED
UNMAPPED	UNMAPPED	UNMAPPED	UNMAPPED
UNMAPPED	UNMAPPED	UNMAPPED	UNMAPPED
UNMAPPED	UNMAPPED	UNMAPPED	UNMAPPED
UNMAPPED	UNMAPPED	UNMAPPED	UNMAPPED
UNMAPPED	UNMAPPED	UNMAPPED	UNMAPPED
UNMAPPED	UNMAPPED	UNMAPPED	UNMAPPED

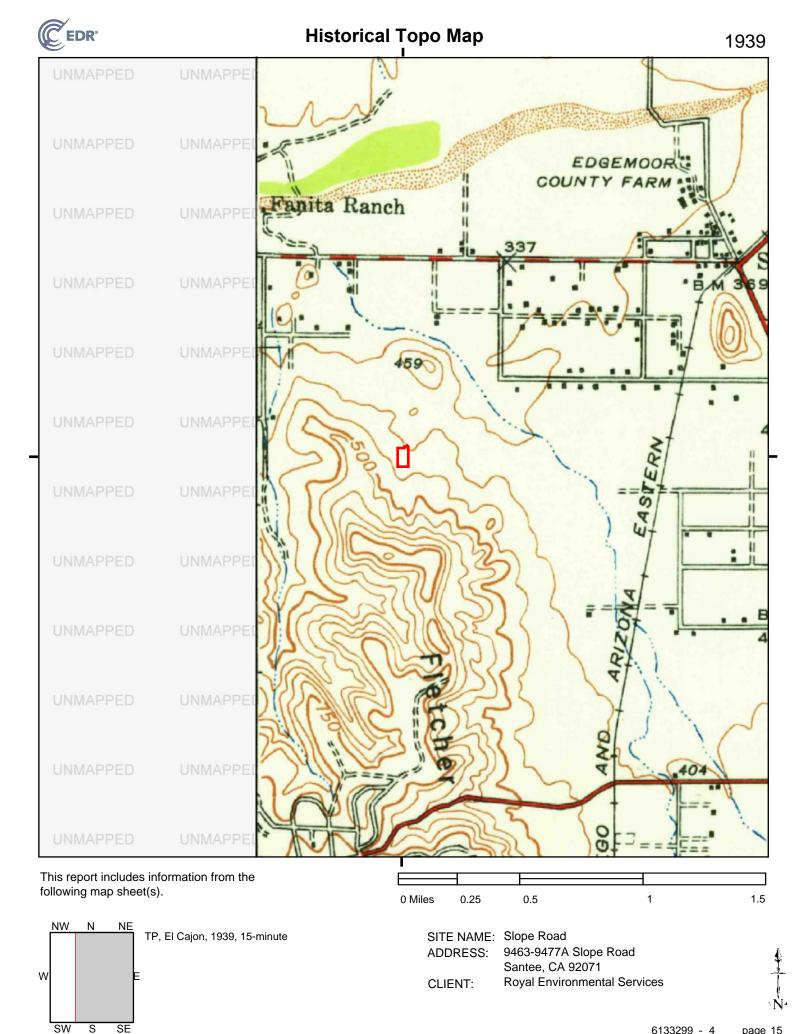
Royal Environmental Services

CLIENT:

This report includes information from the following map sheet(s).

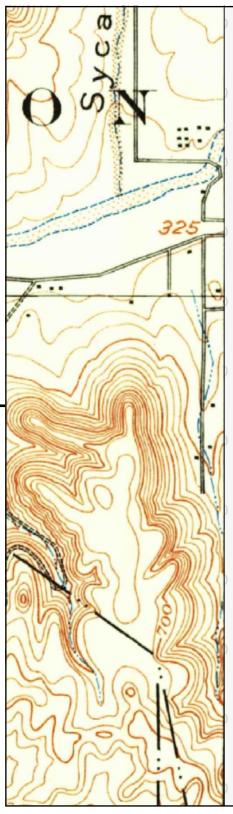


٠N



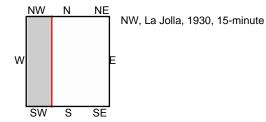
S



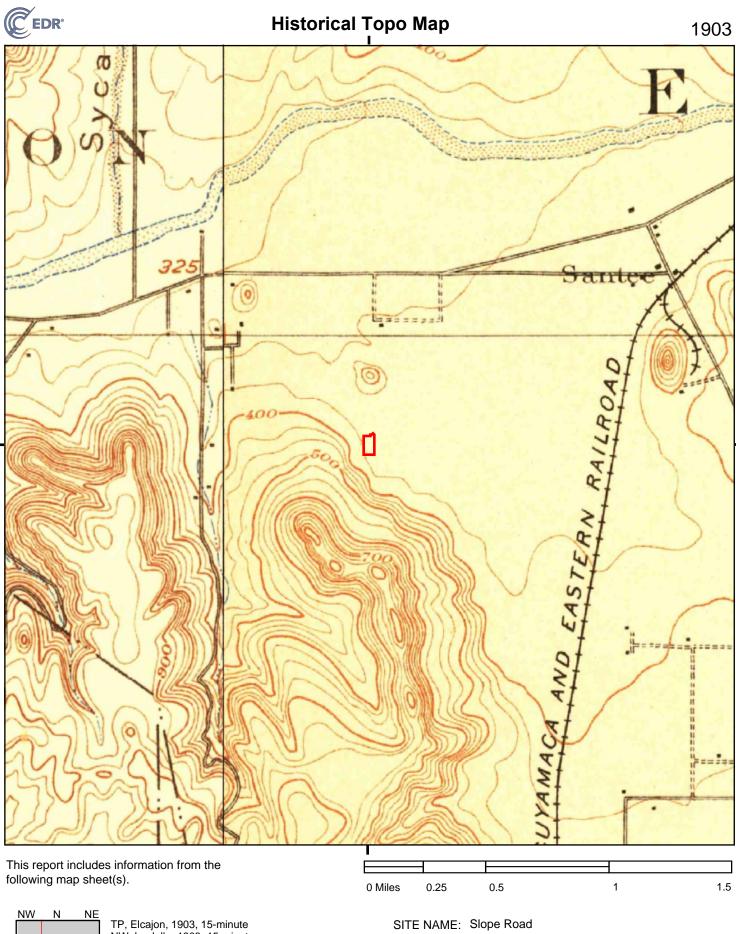


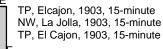
Historical	Торо Мар		1930
UNMAPPED	UNMAPPE	ED UNMAPPE	D UNMAPPED
UNMAPPED	UNMAPPE	ED UNMAPPE	D UNMAPPED
UNMAPPED	UNMAPPE	ED UNMAPPE	D UNMAPPED
UNMAPPED	UNMAPPE	ED UNMAPPE	D UNMAPPED
UNMAPPED	UNMAPPE	ED UNMAPPE	D UNMAPPED
UNMAPPED		ED UNMAPPE	D UNMAPPED
UNMAPPED	UNMAPPE	ED UNMAPPE	D UNMAPPED
UNMAPPED	UNMAPPE	ED UNMAPPE	D UNMAPPED
UNMAPPED	UNMAPPE	ED UNMAPPE	D UNMAPPED
UNMAPPED	UNMAPPE	ED UNMAPPE	D UNMAPPED
UNMAPPED	UNMAPPE	ED UNMAPPE	D UNMAPPED
UNMAPPED	UNMAPPE	ED UNMAPPE	D UNMAPPED
	0 Miles 0.25	0.5	1 1.5
	SITE NAME: ADDRESS:	Slope Road 9463-9477A Slope R Santee, CA 92071	bad
	CLIENT:	Royal Environmental	Services

This report includes information from the following map sheet(s).



۰N





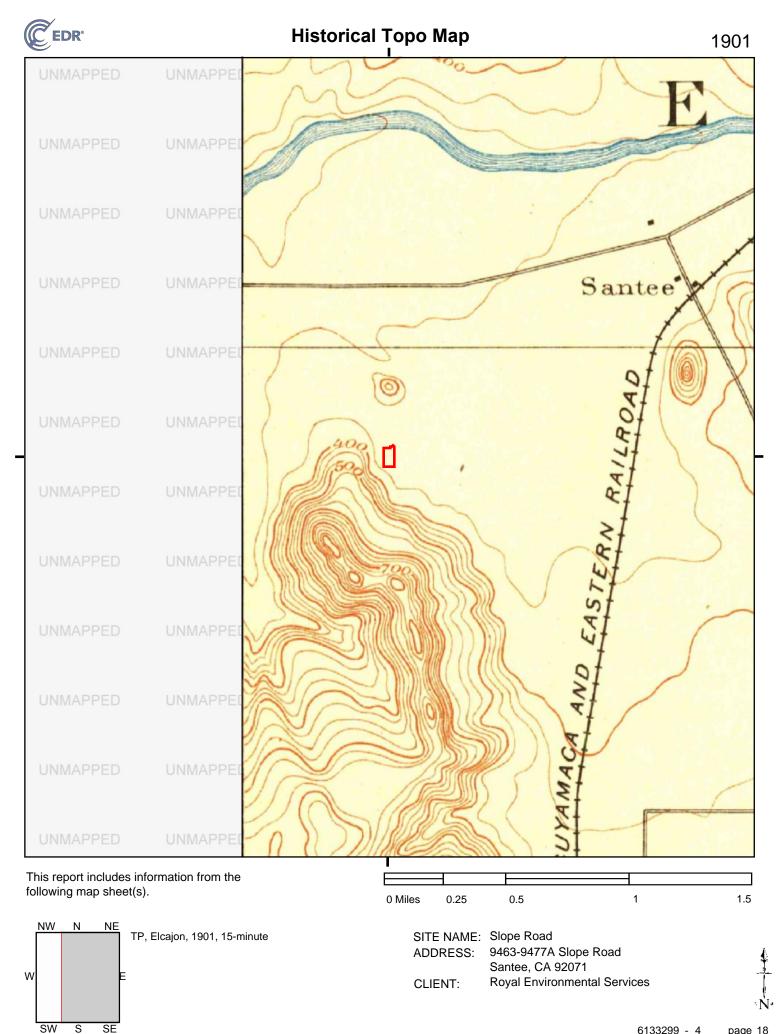
W

SW

S

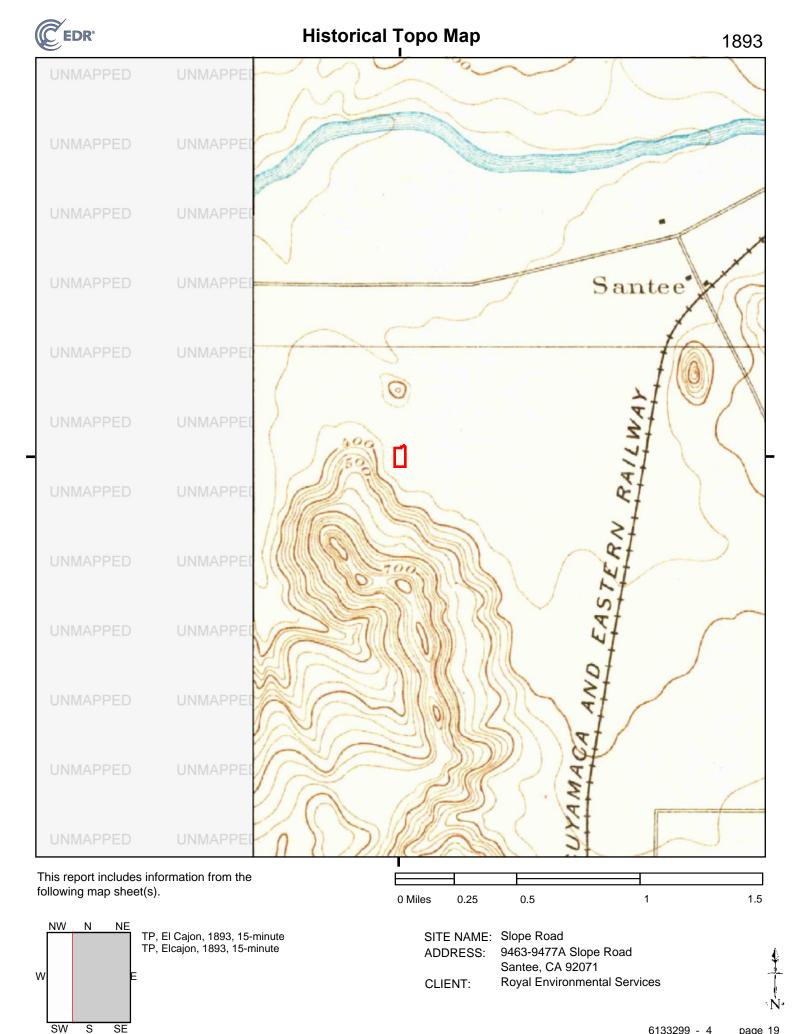
SE

SITE NAME:	Slope Road
ADDRESS:	9463-9477A Slope Road
	Santee, CA 92071
CLIENT:	Royal Environmental Services



S

6133299 - 4 page 18



S

6133299 - 4 page 19 Slope Road 9463-9477A Slope Road Santee, CA 92071

Inquiry Number: 6133299.2s July 24, 2020

# The EDR Radius Map<sup>™</sup> Report with GeoCheck®



6 Armstrong Road, 4th floor Shelton, CT 06484 Toll Free: 800.352.0050 www.edrnet.com

FORM-LBC-LMI

# TABLE OF CONTENTS

#### SECTION

#### PAGE

Executive Summary	ES1
Overview Map	2
Detail Map	3
Map Findings Summary	4
Map Findings	9
Orphan Summary	432
Government Records Searched/Data Currency Tracking	GR-1

### **GEOCHECK ADDENDUM**

Physical Setting Source Addendum	A-1
Physical Setting Source Summary	A-2
Physical Setting SSURGO Soil Map	A-6
Physical Setting Source Map	A-12
Physical Setting Source Map Findings	A-14
Physical Setting Source Records Searched	PSGR-1

*Thank you for your business.* Please contact EDR at 1-800-352-0050 with any questions or comments.

#### **Disclaimer - Copyright and Trademark Notice**

This Report contains certain information obtained from a variety of public and other sources reasonably available to Environmental Data Resources, Inc. It cannot be concluded from this Report that coverage information for the target and surrounding properties does not exist from other sources. NO WARRANTY EXPRESSED OR IMPLIED, IS MADE WHATSOEVER IN CONNECTION WITH THIS REPORT. ENVIRONMENTAL DATA RESOURCES, INC. SPECIFICALLY DISCLAIMS THE MAKING OF ANY SUCH WARRANTIES, INCLUDING WITHOUT LIMITATION, MERCHANTABILITY OR FITNESS FOR A PARTICULAR USE OR PURPOSE. ALL RISK IS ASSUMED BY THE USER. IN NO EVENT SHALL ENVIRONMENTAL DATA RESOURCES, INC. BE LIABLE TO ANYONE, WHETHER ARISING OUT OF ERRORS OR OMISSIONS, NEGLIGENCE, ACCIDENT OR ANY OTHER CAUSE, FOR ANY LOSS OF DAMAGE, INCLUDING, WITHOUT LIMITATION, SPECIAL, INCIDENTAL, CONSEQUENTIAL, OR EXEMPLARY DAMAGES. ANY LIABILITY ON THE PART OF ENVIRONMENTAL DATA RESOURCES, INC. IS STRICTLY LIMITED TO A REFUND OF THE AMOUNT PAID FOR THIS REPORT. Purchaser accepts this Report "AS IS". Any analyses, estimates, ratings, environmental risk levels or risk codes provided in this Report are provided for illustrative purposes only, and are not intended to provide, nor should they be interpreted as providing any facts regarding, or prediction or forecast of, any environmental risk for any property. Only a Phase I Environmental St Assessment performed by an environmental professional can provide information regarding the environmental risk for any property. Additionally, the information provided in this Report is not to be construed as legal advice.

Copyright 2020 by Environmental Data Resources, Inc. All rights reserved. Reproduction in any media or format, in whole or in part, of any report or map of Environmental Data Resources, Inc., or its affiliates, is prohibited without prior written permission.

EDR and its logos (including Sanborn and Sanborn Map) are trademarks of Environmental Data Resources, Inc. or its affiliates. All other trademarks used herein are the property of their respective owners.

A search of available environmental records was conducted by Environmental Data Resources, Inc (EDR). The report was designed to assist parties seeking to meet the search requirements of EPA's Standards and Practices for All Appropriate Inquiries (40 CFR Part 312), the ASTM Standard Practice for Environmental Site Assessments (E 1527-13), the ASTM Standard Practice for Environmental Site Assessments for Forestland or Rural Property (E 2247-16), the ASTM Standard Practice for Limited Environmental Due Diligence: Transaction Screen Process (E 1528-14) or custom requirements developed for the evaluation of environmental risk associated with a parcel of real estate.

## TARGET PROPERTY INFORMATION

#### ADDRESS

9463-9477A SLOPE ROAD SANTEE, CA 92071

#### COORDINATES

Latitude (North):	32.8268730 - 32° 49' 36.74"
Longitude (West):	116.9904710 - 116° 59' 25.69"
Universal Tranverse Mercator:	Zone 11
UTM X (Meters):	500891.9
UTM Y (Meters):	3631903.8
Elevation:	421 ft. above sea level

2012

#### USGS TOPOGRAPHIC MAP ASSOCIATED WITH TARGET PROPERTY

Target Property Map:
Version Date:

5622828 LA MESA, CA 2012

5622884 EL CAJON, CA

#### **AERIAL PHOTOGRAPHY IN THIS REPORT**

West Map: Version Date:

Portions of Photo from:	20140530
Source:	USDA

# Target Property Address: 9463-9477A SLOPE ROAD SANTEE, CA 92071

Click on Map ID to see full detail.

MAP ID	SITE NAME	ADDRESS		LATIVE EVATION	DIST (ft. & mi.) DIRECTION
A1	BUCK KNIVES INC.	1900 WELD BLVD.	RCRA-SQG, CERS HAZ WASTE, EMI, HAZNET, CERS	Lower	275, 0.052, ENE
A2	FLIGHT SUITS DBA GIB	1900 WELD BLVD	RCRA NonGen / NLR	Lower	275, 0.052, ENE
B3	SD CNTY FLEET SERVIC	1875 WELD BLVD	San Diego Co. HMMD, CERS HAZ WASTE, CERS TANKS,	Higher	567, 0.107, ESE
B4	SD CNTY FLEET SERVIC	1875 WELD BLVD	UST	Higher	567, 0.107, ESE
B5	COUNTY OF SAN DIEGO-	1840 WELD BLVD	LUST, SAN DIEGO CO. SAM, SWEEPS UST, HIST UST,	Lower	822, 0.156, ESE
B6	SANTEE COUNTY GARAGE	1840 WELD BLVD	HIST UST	Lower	822, 0.156, ESE
B7	SD CNTY - FLEET SERV	1840 WELD BL	AST	Lower	822, 0.156, ESE
B8	COUNTY OF SD- FLEET	1840 WELD BLVD	UST	Lower	822, 0.156, ESE
<b>B</b> 9	SANTEE SERVICE STATI	1840 WELD BD	RCRA-SQG, FINDS	Lower	822, 0.156, ESE
B10	COUNTY OF SD- FLEET	1840 WELD BL	LUST, HIST CORTESE	Lower	822, 0.156, ESE
11	GARY KLEIN	2749 WINDMILL VIEW R	RCRA NonGen / NLR	Higher	909, 0.172, SW
C12	GILLESPIE LANDFILL/B	REUBEN FLEET DRIVE	SWF/LF, CERS	Higher	2367, 0.448, SSE
C13	UNDERGROUND E O C -	1801 HACIENDA DR	SAN DIEGO CO. SAM, CPS-SLIC, UST, San Diego Co	Higher	2406, 0.456, SSE
D14	7-ELEVEN #20611	9805 PROSPECT AVE	LUST, CERS	Lower	2438, 0.462, NE
D15	7-11 STORE 20611	9805 PROSPECT	LUST, SAN DIEGO CO. SAM, San Diego Co. HMMD, HIST	Lower	2438, 0.462, NE
D16	SOUTHLAND 7-11 STORE	9805 PROSPECT AVE	LUST	Lower	2438, 0.462, NE
17	HOGAN'S HYDRAULICS	8656 CUYAMACA ST	ENVIROSTOR, LUST, SAN DIEGO CO. SAM, CPS-SLIC, San.	Lower	2704, 0.512, NE
18	VISION SYSTEMS INC	1895 GILLESPIE WY	ENVIROSTOR, NPDES	Higher	3040, 0.576, SE
19	MONTES METAL FINISHI	10039 PROSPECT AVENU	ENVIROSTOR	Lower	3875, 0.734, ENE
E20	GROSSMONT UNION H.S.	1600 N CUYAMACA ST	ENVIROSTOR, SCH, HAZNET, HWTS	Lower	4006, 0.759, ESE
21	MONTES METAL FINISHI	1903 FRIENDSHIP DR	RCRA-SQG, ENVIROSTOR, San Diego Co. HMMD, HAZNET,	Lower	4055, 0.768, ESE
22	GILLESPIE FIELD		ENVIROSTOR	Lower	4246, 0.804, East
E23	CHEM-TRONICS INC (3)	FRIENDSHIP & BILLY M	ENVIROSTOR	Lower	4260, 0.807, ESE
24	CARPENTER SPECIAL PR	1717 CUYAMACA STREET	ENVIROSTOR	Lower	4316, 0.817, SE
F25	MARINE PARACHUTE SCH		FUDS	Lower	4644, 0.880, East
F26	MARINE PARACHUTE SCH	THE MARINE PARACHUTE	ENVIROSTOR	Lower	4644, 0.880, East
F27	SMALL ARMS RANGE		UXO	Lower	4644, 0.880, East
28	7-11 STORE #19006	9111 MISSION GORGE R	LUST, San Diego Co. HMMD, CERS HAZ WASTE, HIST	Lower	4939, 0.935, NW
29	GILLESPIE FIELD	BILLY MITCHEL	LUST, HIST CORTESE, Notify 65	Lower	5122, 0.970, East
G30	CHEM-TRONICS, INC.	1150 W. BRADLEY AVEN	ENVIROSTOR	Lower	5149, 0.975, SE
G31	CHEMTRONICS INC	1150 W BRADLEY AVE	San Diego Co. HMMD, SWEEPS UST, HIST UST, CHMIRS,	Lower	5149, 0.975, SE

#### TARGET PROPERTY SEARCH RESULTS

The target property was not listed in any of the databases searched by EDR.

#### DATABASES WITH NO MAPPED SITES

No mapped sites were found in EDR's search of available ("reasonably ascertainable ") government records either on the target property or within the search radius around the target property for the following databases:

#### STANDARD ENVIRONMENTAL RECORDS

#### Federal NPL site list

NPL	National Priority List
	Proposed National Priority List Sites
NPL LIENS	- Federal Superfund Liens

#### Federal Delisted NPL site list

Delisted NPL\_\_\_\_\_ National Priority List Deletions

#### Federal CERCLIS list

FEDERAL FACILITY\_\_\_\_\_\_ Federal Facility Site Information listing SEMS\_\_\_\_\_\_ Superfund Enterprise Management System

### Federal CERCLIS NFRAP site list

SEMS-ARCHIVE...... Superfund Enterprise Management System Archive

## Federal RCRA CORRACTS facilities list

CORRACTS..... Corrective Action Report

#### Federal RCRA non-CORRACTS TSD facilities list

RCRA-TSDF..... RCRA - Treatment, Storage and Disposal

#### Federal RCRA generators list

RCRA-LQG\_\_\_\_\_\_RCRA - Large Quantity Generators RCRA-VSQG\_\_\_\_\_\_RCRA - Very Small Quantity Generators (Formerly Conditionally Exempt Small Quantity Generators)

#### Federal institutional controls / engineering controls registries

LUCIS	Land Use Control Information System
US ENG CONTROLS	Engineering Controls Sites List

US INST CONTROLS..... Institutional Controls Sites List

### Federal ERNS list

ERNS\_\_\_\_\_ Emergency Response Notification System

### State- and tribal - equivalent NPL

RESPONSE..... State Response Sites

### State and tribal leaking storage tank lists

INDIAN LUST..... Leaking Underground Storage Tanks on Indian Land

### State and tribal registered storage tank lists

FEMA UST...... Underground Storage Tank Listing INDIAN UST...... Underground Storage Tanks on Indian Land

## State and tribal voluntary cleanup sites

### State and tribal Brownfields sites

BROWNFIELDS..... Considered Brownfieds Sites Listing

#### ADDITIONAL ENVIRONMENTAL RECORDS

#### Local Brownfield lists

US BROWNFIELDS..... A Listing of Brownfields Sites

#### Local Lists of Landfill / Solid Waste Disposal Sites

SWRCY HAULERS INDIAN ODI DEBRIS REGION 9 ODI	Registered Waste Tire Haulers Listing Report on the Status of Open Dumps on Indian Lands Torres Martinez Reservation Illegal Dump Site Locations Open Dump Inventory
IHS OPEN DUMPS	Open Dumps on Indian Land

## Local Lists of Hazardous waste / Contaminated Sites

US HIST CDL	Delisted National Clandestine Laboratory Register
HIST Cal-Sites	Historical Calsites Database
	School Property Evaluation Program
CDL	Clandestine Drug Labs
San Diego Co. HMMD	Hazardous Materials Management Division Database
Toxic Pits	
US CDL	National Clandestine Laboratory Register
PFAS	PFAS Contamination Site Location Listing

# Local Lists of Registered Storage Tanks

CA FID UST..... Facility Inventory Database

## Local Land Records

LIENS	Environmental Liens Listing
LIENS 2	
DEED	Deed Restriction Listing

# Records of Emergency Release Reports

HMIRS	Hazardous Materials Information Reporting System
	California Hazardous Material Incident Report System
LDS	Land Disposal Sites Listing
MCS	Military Cleanup Sites Listing
	SPILLS 90 data from FirstSearch

### Other Ascertainable Records

US FIN ASSUR_ EPA WATCH LIST_ 2020 COR ACTION_ TSCA_ TRIS_ SSTS. ROD_ RMP_ RAATS_ PRP_ PADS_ ICIS_ FTTS_	<ul> <li>2020 Corrective Action Program List</li> <li>Toxic Substances Control Act</li> <li>Toxic Chemical Release Inventory System</li> <li>Section 7 Tracking Systems</li> <li>Records Of Decision</li> <li>Risk Management Plans</li> <li>RCRA Administrative Action Tracking System</li> <li>Potentially Responsible Parties</li> <li>PCB Activity Database System</li> <li>Integrated Compliance Information System</li> <li>FIFRA/ TSCA Tracking System - FIFRA (Federal Insecticide, Fungicide, &amp; Rodenticide)</li> </ul>
MLTS. COAL ASH DOE. COAL ASH EPA. PCB TRANSFORMER. RADINFO. HIST FTTS. DOT OPS. CONSENT. INDIAN RESERV. FUSRAP. UMTRA. LEAD SMELTERS. US AIRS. US MINES. ABANDONED MINES. FINDS. ECHO.	<ul> <li>Superfund (CERCLA) Consent Decrees</li> <li>Indian Reservations</li> <li>Formerly Utilized Sites Remedial Action Program</li> <li>Uranium Mill Tailings Sites</li> <li>Lead Smelter Sites</li> <li>Aerometric Information Retrieval System Facility Subsystem</li> <li>Mines Master Index File</li> </ul>

CA BOND EXP. PLAN. CUPA Listings. DRYCLEANERS. EMI. ENF. Financial Assurance. HAZNET. ICE. HWP. HWT. MINES. MWMP. NPDES. PEST LIC. PROC. UIC. UIC GEO. WASTEWATER PITS. WDS. WIP. MILITARY PRIV SITES. PROJECT. WDR. SAN DIEGO CO LOP. CIWQS. CERS. NON-CASE INFO. OTHER OIL GAS. PROD WATER PONDS. SAMPLING POINT. WELL STIM PROJ.	<ul> <li>CUPA Resources List</li> <li>Cleaner Facilities</li> <li>Emissions Inventory Data</li> <li>Enforcement Action Listing</li> <li>Financial Assurance Information Listing</li> <li>Facility and Manifest Data</li> <li>ICE</li> <li>EnviroStor Permitted Facilities Listing</li> <li>Registered Hazardous Waste Transporter Database</li> <li>Mines Site Location Listing</li> <li>Medical Waste Management Program Listing</li> <li>NPDES Permits Listing</li> <li>Pesticide Regulation Licenses Listing</li> <li>Certified Processors Database</li> <li>UIC GEO (GEOTRACKER)</li> <li>Oil Wastewater Pits Listing</li> <li>Waste Discharge System</li> <li>Well Investigation Program Listing</li> <li>Local Oversight Program Listing</li> <li>Local Oversight Program Listing</li> <li>CertS</li> <li>NON-CASE INFO (GEOTRACKER)</li> <li>OTHER OIL &amp; GAS (GEOTRACKER)</li> <li>PROD WATER PONDS (GEOTRACKER)</li> <li>SAMPLING POINT (GEOTRACKER)</li> <li>Well Stimulation Project (GEOTRACKER)</li> </ul>
MINES MRDS	. Well Stimulation Project (GEOTRACKER) . Mineral Resources Data System . Hazardous Waste Tracking System
	- Hazaraodo Wable Habiling Oystern

## EDR HIGH RISK HISTORICAL RECORDS

## EDR Exclusive Records

EDR MGP	EDR Proprietary Manufactured Gas Plants
EDR Hist Auto	EDR Exclusive Historical Auto Stations
EDR Hist Cleaner	EDR Exclusive Historical Cleaners

# EDR RECOVERED GOVERNMENT ARCHIVES

# **Exclusive Recovered Govt. Archives**

RGA LF	Recovered Government Archive Solid Waste Facilities List
RGA LUST	Recovered Government Archive Leaking Underground Storage Tank

# SURROUNDING SITES: SEARCH RESULTS

Surrounding sites were identified in the following databases.

Elevations have been determined from the USGS Digital Elevation Model and should be evaluated on a relative (not an absolute) basis. Relative elevation information between sites of close proximity should be field verified. Sites with an elevation equal to or higher than the target property have been differentiated below from sites with an elevation lower than the target property. Page numbers and map identification numbers refer to the EDR Radius Map report where detailed data on individual sites can be reviewed.

Sites listed in **bold italics** are in multiple databases.

Unmappable (orphan) sites are not considered in the foregoing analysis.

### STANDARD ENVIRONMENTAL RECORDS

## Federal RCRA generators list

RCRA-SQG: RCRAInfo is EPA's comprehensive information system, providing access to data supporting the Resource Conservation and Recovery Act (RCRA) of 1976 and the Hazardous and Solid Waste Amendments (HSWA) of 1984. The database includes selective information on sites which generate, transport, store, treat and/or dispose of hazardous waste as defined by the Resource Conservation and Recovery Act (RCRA). Small quantity generators (SQGs) generate between 100 kg and 1,000 kg of hazardous waste per month.

A review of the RCRA-SQG list, as provided by EDR, and dated 03/23/2020 has revealed that there are 2 RCRA-SQG sites within approximately 0.25 miles of the target property.

Lower Elevation	Address	Direction / Distance	Map ID	Page
BUCK KNIVES INC. EPA ID:: CAD008233462	1900 WELD BLVD.	ENE 0 - 1/8 (0.052 mi.)	A1	9
SANTEE SERVICE STATI EPA ID:: CAD981695034	1840 WELD BD	ESE 1/8 - 1/4 (0.156 mi.)	B9	52

#### State- and tribal - equivalent CERCLIS

ENVIROSTOR: The Department of Toxic Substances Control's (DTSC's) Site Mitigation and Brownfields Reuse Program's (SMBRP's) EnviroStor database identifes sites that have known contamination or sites for which there may be reasons to investigate further. The database includes the following site types: Federal Superfund sites (National Priorities List (NPL)); State Response, including Military Facilities and State Superfund; Voluntary Cleanup; and School sites. EnviroStor provides similar information to the information that was available in CalSites, and provides additional site information, including, but not limited to, identification of formerly-contaminated properties that have been released for reuse, properties where environmental deed restrictions have been recorded to prevent inappropriate land uses, and risk characterization information that is used to assess potential impacts to public health and the environment at contaminated sites.

A review of the ENVIROSTOR list, as provided by EDR, and dated 04/27/2020 has revealed that there are 10 ENVIROSTOR sites within approximately 1 mile of the target property.

Equal/Higher Elevation	Address	Direction / Distance	Map ID	Page
VISION SYSTEMS INC Facility Id: 71003812 Status: Inactive - Needs Evaluation	1895 GILLESPIE WY	SE 1/2 - 1 (0.576 mi.)	18	93
Lower Elevation	Address	Direction / Distance	Map ID	Page
HOGAN'S HYDRAULICS	8656 CUYAMACA ST	NE 1/2 - 1 (0.512 mi.)	17	89

Facility Id: 37000066 Status: Refer: 1248 Local Agency				
MONTES METAL FINISHI Facility Id: 71003667 Status: No Further Action	10039 PROSPECT AVENU	ENE 1/2 - 1 (0.734 mi.)	19	101
GROSSMONT UNION H.S. Facility Id: 60001910 Status: No Further Action	1600 N CUYAMACA ST	ESE 1/2 - 1 (0.759 mi.)	E20	102
<i>MONTES METAL FINISHI</i> Facility Id: 71003759 Status: Inactive - Needs Evaluation	1903 FRIENDSHIP DR	ESE 1/2 - 1 (0.768 mi.)	21	117
GILLESPIE FIELD Facility Id: 80001010 Status: Inactive - Needs Evaluation		E 1/2 - 1 (0.804 mi.)	22	155
CHEM-TRONICS INC (3) Facility Id: 37370117 Status: Refer: Other Agency	FRIENDSHIP & BILLY M	ESE 1/2 - 1 (0.807 mi.)	E23	156
CARPENTER SPECIAL PR Facility Id: 71003659 Status: No Further Action	1717 CUYAMACA STREET	SE 1/2 - 1 (0.817 mi.)	24	157
MARINE PARACHUTE SCH Facility Id: 80001087 Status: No Further Action	THE MARINE PARACHUTE	E 1/2 - 1 (0.880 mi.)	F26	162
CHEM-TRONICS, INC. Facility Id: 71003200 Status: No Action Required	1150 W. BRADLEY AVEN	SE 1/2 - 1 (0.975 mi.)	G30	200

## State and tribal landfill and/or solid waste disposal site lists

SWF/LF: The Solid Waste Facilities/Landfill Sites records typically contain an inventory of solid waste disposal facilities or landfills in a particular state. The data come from the Integrated Waste Management Board's Solid Waste Information System (SWIS) database.

A review of the SWF/LF list, as provided by EDR, has revealed that there is 1 SWF/LF site within approximately 0.5 miles of the target property.

Equal/Higher Elevation	Address	Direction / Distance	Map ID	Page
GILLESPIE LANDFILL/B	REUBEN FLEET DRIVE	SSE 1/4 - 1/2 (0.448 mi.)	C12	59
Database: SAN DIEGO CO. LF, Da	ate of Government Version: 04/18/2018	. ,		
Database: SWF/LF (SWIS), Date o	f Government Version: 02/10/2020			
Facility ID: 37-AA-0019				
Operational Status: Closed				
Operational Status: CLOSED				
Regulation Status: To Be Determin	ed			
Facility Status: CLOSED SITES				

#### State and tribal leaking storage tank lists

SAN DIEGO CO. SAM: The listing contains all underground tank release cases and projects pertaining to properties contaminated with hazardous substances that are actively under review by the Site Assessment and Mitigation Program.

A review of the SAN DIEGO CO. SAM list, as provided by EDR, and dated 03/23/2010 has revealed that there are 3 SAN DIEGO CO. SAM sites within approximately 0.5 miles of the target property.

Equal/Higher Elevation	Address	Direction / Distance	Map ID	Page
<b>UNDERGROUND E O C -</b> Case Number: H20175-001 Facility Status: Closed Case	1801 HACIENDA DR	SSE 1/4 - 1/2 (0.456 mi.)	C13	61
Lower Elevation	Address	Direction / Distance	Map ID	Page
<b>COUNTY OF SAN DIEGO-</b> Case Number: H04831-001 Facility Status: Remedial Investigation	1840 WELD BLVD	ESE 1/8 - 1/4 (0.156 mi.)	B5	45
7-11 STORE 20611 Case Number: H20832-001 Case Number: H20832-002 Facility Status: Remedial Action (Clean-U Facility Status: Closed Case	<b>9805 PROSPECT</b> Jp)	NE 1/4 - 1/2 (0.462 mi.)	D15	69

LUST: Leaking Underground Storage Tank (LUST) Sites included in GeoTracker. GeoTracker is the Water Boards data management system for sites that impact, or have the potential to impact, water quality in California, with emphasis on groundwater.

A review of the LUST list, as provided by EDR, has revealed that there are 5 LUST sites within approximately 0.5 miles of the target property.

Lower Elevation	Address	Direction / Distance	Map ID	Page
COUNTY OF SAN DIEGO- Database: LUST REG 9, Date of C Case Number: 9UT3732 Status: Preliminary site assessment		ESE 1/8 - 1/4 (0.156 mi.)	B5	45
COUNTY OF SD- FLEET Database: LUST, Date of Governm Global Id: T0607302500 Status: Completed - Case Closed	<b>1840 WELD BL</b> nent Version: 05/13/2020	ESE 1/8 - 1/4 (0.156 mi.)	B10	53
7-ELEVEN #20611 Database: LUST REG 9, Date of C Case Number: 9UT3841 Status: Preliminary site assessment		NE 1/4 - 1/2 (0.462 mi.)	D14	64
7-11 STORE 20611 Database: LUST, Date of Governm Global Id: T0607302140 Global Id: T0607302599 Status: Completed - Case Closed	<b>9805 PROSPECT</b> nent Version: 05/13/2020	NE 1/4 - 1/2 (0.462 mi.)	D15	69
SOUTHLAND 7-11 STORE Database: LUST REG 9, Date of 0	9805 PROSPECT AVE Government Version: 03/01/2001	NE 1/4 - 1/2 (0.462 mi.)	D16	88

Case Number: 9UT3379 Closed Date: 11/12/97 Status: Case Closed

CPS-SLIC: Cleanup Program Sites (CPS; also known as Site Cleanups [SC] and formerly known as Spills, Leaks, Investigations, and Cleanups [SLIC] sites) included in GeoTracker. GeoTracker is the Water Boards data management system for sites that impact, or have the potential to impact, water quality in California, with emphasis on groundwater.

A review of the CPS-SLIC list, as provided by EDR, has revealed that there is 1 CPS-SLIC site within approximately 0.5 miles of the target property.

Equal/Higher Elevation	Address	Direction / Distance	Map ID	Page
UNDERGROUND E O C -	1801 HACIENDA DR	SSE 1/4 - 1/2 (0.456 mi.)	C13	61
Database: CPS-SLIC, Date of Gove	ernment Version: 05/13/2020			
Facility Status: Completed - Case C	Closed			
Global Id: T0608139038				

### State and tribal registered storage tank lists

UST: The Underground Storage Tank database contains registered USTs. USTs are regulated under Subtitle I of the Resource Conservation and Recovery Act (RCRA). The data come from the State Water Resources Control Board's Hazardous Substance Storage Container Database.

A review of the UST list, as provided by EDR, has revealed that there are 2 UST sites within approximately 0.25 miles of the target property.

Equal/Higher Elevation	Address	Direction / Distance	Map ID	Page
SD CNTY FLEET SERVIC Database: UST, Date of Governme Facility Id: 37-000-104831	1875 WELD BLVD ent Version: 03/09/2020	ESE 0 - 1/8 (0.107 mi.)	B4	45
Lower Elevation	Address	Direction / Distance	Map ID	Page
COUNTY OF SD- FLEET Database: UST, Date of Governme Facility Id: H04831	1840 WELD BLVD ent Version: 03/09/2020	ESE 1/8 - 1/4 (0.156 mi.)	B8	51

AST: A listing of aboveground storage tank petroleum storage tank locations.

A review of the AST list, as provided by EDR, has revealed that there is 1 AST site within approximately 0.25 miles of the target property.

Lower Elevation	Address	Direction / Distance	Map ID	Page
SD CNTY - FLEET SERV	1840 WELD BL	ESE 1/8 - 1/4 (0.156 mi.)	B7	51
Database: AST, Date of Government Ver	sion: 07/06/2016			

### ADDITIONAL ENVIRONMENTAL RECORDS

#### Local Lists of Hazardous waste / Contaminated Sites

CERS HAZ WASTE: List of sites in the California Environmental Protection Agency (CalEPA) Regulated Site Portal which fall under the Hazardous Chemical Management, Hazardous Waste Onsite Treatment, Household Hazardous Waste Collection, Hazardous Waste Generator, and RCRA LQ HW Generator programs.

A review of the CERS HAZ WASTE list, as provided by EDR, and dated 04/20/2020 has revealed that there are 2 CERS HAZ WASTE sites within approximately 0.25 miles of the target property.

Equal/Higher Elevation	Address	Direction / Distance	Map ID	Page
SD CNTY FLEET SERVIC	1875 WELD BLVD	ESE 0 - 1/8 (0.107 mi.)	<b>B</b> 3	31
Lower Elevation	Address	Direction / Distance	Map ID	Page
BUCK KNIVES INC.	1900 WELD BLVD.	ENE 0 - 1/8 (0.052 mi.)	A1	9

#### Local Lists of Registered Storage Tanks

SWEEPS UST: Statewide Environmental Evaluation and Planning System. This underground storage tank listing was updated and maintained by a company contacted by the SWRCB in the early 1990's. The listing is no longer updated or maintained. The local agency is the contact for more information on a site on the SWEEPS list.

A review of the SWEEPS UST list, as provided by EDR, and dated 06/01/1994 has revealed that there is 1 SWEEPS UST site within approximately 0.25 miles of the target property.

Lower Elevation	Address	Direction / Distance	Map ID	Page	
COUNTY OF SAN DIEGO-	1840 WELD BLVD	ESE 1/8 - 1/4 (0.156 mi.)	B5	45	
Status: A					
Tank Status: A					
Comp Number: 4831					

#### HIST UST: Historical UST Registered Database.

A review of the HIST UST list, as provided by EDR, and dated 10/15/1990 has revealed that there are 2 HIST UST sites within approximately 0.25 miles of the target property.

Lower Elevation	Address	Direction / Distance	Map ID	Page	
COUNTY OF SAN DIEGO-	1840 WELD BLVD	ESE 1/8 - 1/4 (0.156 mi.)	B5	45	
SANTEE COUNTY GARAGE	1840 WELD BLVD	ESE 1/8 - 1/4 (0.156 mi.)	B6	50	
Facility Id: 00000044147					

CERS TANKS: List of sites in the California Environmental Protection Agency (CalEPA) Regulated Site Portal which fall under the Aboveground Petroleum Storage and Underground Storage Tank regulatory programs.

A review of the CERS TANKS list, as provided by EDR, and dated 04/20/2020 has revealed that there is 1 CERS TANKS site within approximately 0.25 miles of the target property.

Equal/Higher Elevation	Address	Direction / Distance	Map ID	Page	
SD CNTY FLEET SERVIC	1875 WELD BLVD	ESE 0 - 1/8 (0.107 mi.)	B3	31	

### Other Ascertainable Records

RCRA NonGen / NLR: RCRAInfo is EPA's comprehensive information system, providing access to data supporting the Resource Conservation and Recovery Act (RCRA) of 1976 and the Hazardous and Solid Waste Amendments (HSWA) of 1984. The database includes selective information on sites which generate, transport, store, treat and/or dispose of hazardous waste as defined by the Resource Conservation and Recovery Act (RCRA). Non-Generators do not presently generate hazardous waste.

A review of the RCRA NonGen / NLR list, as provided by EDR, and dated 03/23/2020 has revealed that there are 2 RCRA NonGen / NLR sites within approximately 0.25 miles of the target property.

Equal/Higher ElevationAddressGARY KLEIN2749 WINDMILL VIEW REPA ID:: CAC0029756242749 WINDMILL VIEW R		Direction / Distance	Map ID	<b>Page</b> 58	
		SW 1/8 - 1/4 (0.172 mi.)	11		
Lower Elevation	Address	Direction / Distance	Map ID	Page	
				I ugo	

FUDS: The Listing includes locations of Formerly Used Defense Sites Properties where the US Army Corps Of Engineers is actively working or will take necessary cleanup actions.

A review of the FUDS list, as provided by EDR, and dated 01/28/2020 has revealed that there is 1 FUDS site within approximately 1 mile of the target property.

Lower Elevation	Address	Direction / Distance	Map ID	Page
MARINE PARACHUTE SCH		E 1/2 - 1 (0.880 mi.)	F25	160

UXO: A listing of unexploded ordnance site locations

A review of the UXO list, as provided by EDR, and dated 12/31/2017 has revealed that there is 1 UXO site within approximately 1 mile of the target property.

Lower Elevation	Address	Direction / Distance	Map ID	Page
SMALL ARMS RANGE		E 1/2 - 1 (0.880 mi.)	F27	163

Cortese: The sites for the list are designated by the State Water Resource Control Board (LUST), the Integrated Waste Board (SWF/LS), and the Department of Toxic Substances Control (Cal-Sites).

A review of the Cortese list, as provided by EDR, and dated 03/23/2020 has revealed that there are 2 Cortese sites within approximately 0.5 miles of the target property.

Lower Elevation	Address	Direction / Distance	Map ID	Page	
COUNTY OF SAN DIEGO- Cleanup Status: COMPLETED - C	1840 WELD BLVD	ESE 1/8 - 1/4 (0.156 mi.)	B5	45	
7-11 STORE 20611	9805 PROSPECT	NE 1/4 - 1/2 (0.462 mi.)	D15	69	
Cleanup Status: COMPLETED - C			2.0		

HIST CORTESE: The sites for the list are designated by the State Water Resource Control Board [LUST], the Integrated Waste Board [SWF/LS], and the Department of Toxic Substances Control [CALSITES]. This listing is no longer updated by the state agency.

A review of the HIST CORTESE list, as provided by EDR, and dated 04/01/2001 has revealed that there are 2 HIST CORTESE sites within approximately 0.5 miles of the target property.

Lower Elevation	Address	Direction / Distance	Map ID	Page	
COUNTY OF SD- FLEET Reg Id: 9UT3732	1840 WELD BL	ESE 1/8 - 1/4 (0.156 mi.)	B10	53	
<b>7-11 STORE 20611</b> Reg Id: 9UT3841 Reg Id: 9UT3379	9805 PROSPECT	NE 1/4 - 1/2 (0.462 mi.)	D15	69	

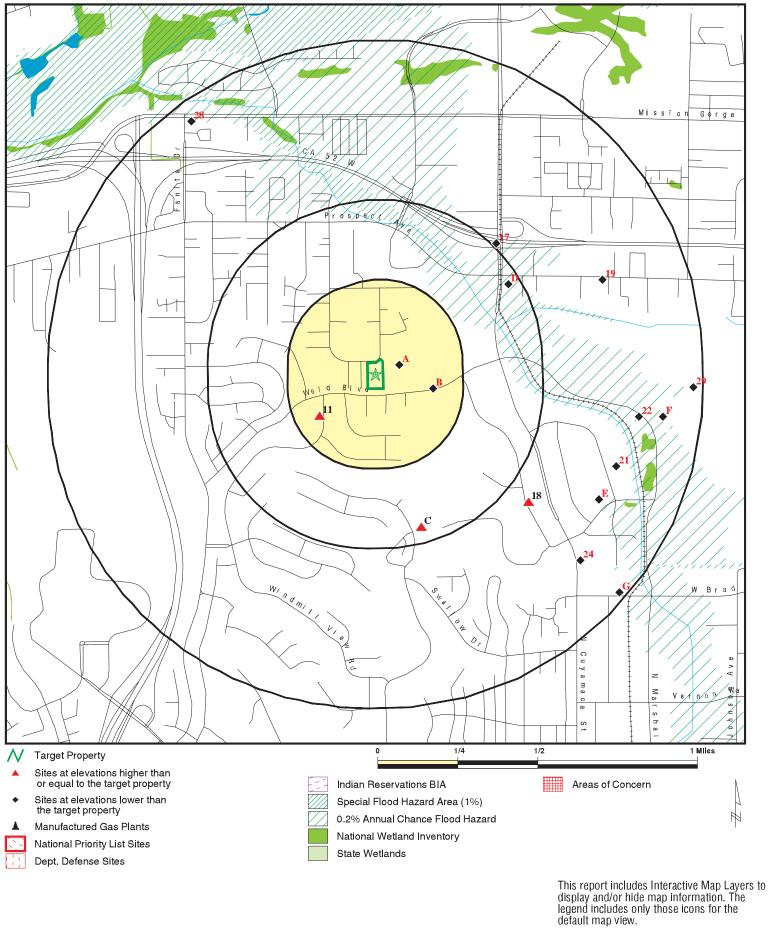
Notify 65: Listings of all Proposition 65 incidents reported to counties by the State Water Resources Control Board and the Regional Water Quality Control Board. This database is no longer updated by the reporting agency.

A review of the Notify 65 list, as provided by EDR, and dated 03/12/2020 has revealed that there are 3 Notify 65 sites within approximately 1 mile of the target property.

Lower Elevation	Address	Direction / Distance	Map ID	Page	
7-11 STORE #19006	9111 MISSION GORGE R	NW 1/2 - 1 (0.935 mi.)	28	164	
GILLESPIE FIELD	BILLY MITCHEL	E 1/2 - 1 (0.970 mi.)	29	199	
CHEMTRONICS INC	1150 W BRADLEY AVE	SE 1/2 - 1 (0.975 mi.)	G31	201	

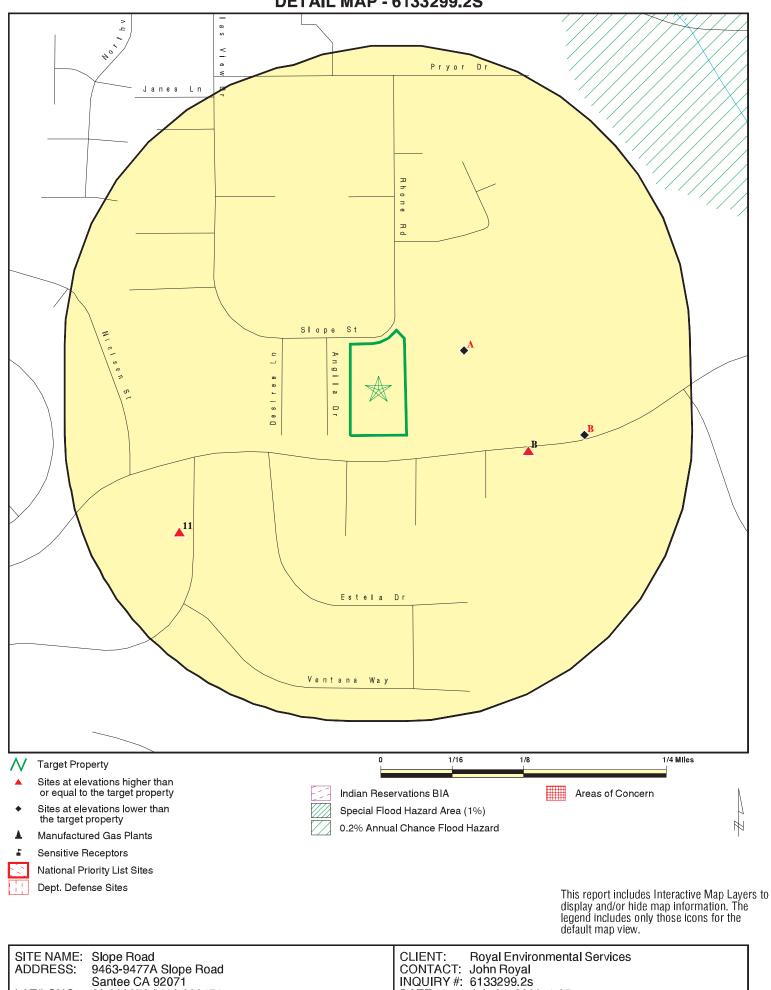
There were no unmapped sites in this report.

**OVERVIEW MAP - 6133299.2S** 



1	9463-9477A Slope Road	Royal Environmental Services John Royal 6133299.2s July 24, 2020 1:33 pm

**DETAIL MAP - 6133299.2S** 



LAT/LONG:

32.826873/116.990471

: July 24, 2020 1:35 pm Copyright © 2020 EDR, Inc. © 2015 TomTom Rel. 2015.

DATE:

Database	Search Distance (Miles)	Target Property	< 1/8	1/8 - 1/4	1/4 - 1/2	1/2 - 1	> 1	Total Plotted
STANDARD ENVIRONMEN	TAL RECORDS							
Federal NPL site list								
NPL Proposed NPL NPL LIENS	1.000 1.000 1.000		0 0 0	0 0 0	0 0 0	0 0 0	NR NR NR	0 0 0
Federal Delisted NPL sit	te list							
Delisted NPL	1.000		0	0	0	0	NR	0
Federal CERCLIS list								
FEDERAL FACILITY SEMS	0.500 0.500		0 0	0 0	0 0	NR NR	NR NR	0 0
Federal CERCLIS NFRA	P site list							
SEMS-ARCHIVE	0.500		0	0	0	NR	NR	0
Federal RCRA CORRAC	TS facilities li	ist						
CORRACTS	1.000		0	0	0	0	NR	0
Federal RCRA non-COR	RACTS TSD f	acilities list						
RCRA-TSDF	0.500		0	0	0	NR	NR	0
Federal RCRA generato	rs list							
RCRA-LQG RCRA-SQG RCRA-VSQG	0.250 0.250 0.250		0 1 0	0 1 0	NR NR NR	NR NR NR	NR NR NR	0 2 0
Federal institutional cor engineering controls reg								
LUCIS	0.500		0	0	0	NR	NR	0
US ENG CONTROLS US INST CONTROLS	0.500 0.500		0 0	0 0	0 0	NR NR	NR NR	0 0
Federal ERNS list								
ERNS	0.001		0	NR	NR	NR	NR	0
State- and tribal - equiva	alent NPL							
RESPONSE	1.000		0	0	0	0	NR	0
State- and tribal - equiva	alent CERCLIS	S						
ENVIROSTOR	1.000		0	0	0	10	NR	10
State and tribal landfill a solid waste disposal site								
SWF/LF	0.500		0	0	1	NR	NR	1
State and tribal leaking	storage tank l	lists						
SAN DIEGO CO. SAM	0.500		0	1	2	NR	NR	3

Database	Search Distance (Miles)	Target Property	< 1/8	1/8 - 1/4	1/4 - 1/2	1/2 - 1	> 1	Total Plotted
LUST INDIAN LUST CPS-SLIC	0.500 0.500 0.500		0 0 0	2 0 0	3 0 1	NR NR NR	NR NR NR	5 0 1
State and tribal register	ed storage ta	nk lists						
FEMA UST UST AST INDIAN UST	0.250 0.250 0.250 0.250		0 1 0 0	0 1 1 0	NR NR NR NR	NR NR NR NR	NR NR NR NR	0 2 1 0
State and tribal volunta	ry cleanup sit	es						
VCP INDIAN VCP	0.500 0.500		0 0	0 0	0 0	NR NR	NR NR	0 0
State and tribal Brownfi	elds sites							
BROWNFIELDS	0.500		0	0	0	NR	NR	0
ADDITIONAL ENVIRONME	NTAL RECORD	S						
		-						
Local Brownfield lists								
US BROWNFIELDS	0.500		0	0	0	NR	NR	0
Local Lists of Landfill / Waste Disposal Sites	Solid							
WMUDS/SWAT SWRCY HAULERS INDIAN ODI DEBRIS REGION 9 ODI IHS OPEN DUMPS	0.500 0.500 0.001 0.500 0.500 0.500 0.500		0 0 0 0 0 0	0 0 NR 0 0 0 0	0 0 NR 0 0 0 0	NR NR NR NR NR NR	NR NR NR NR NR NR	0 0 0 0 0 0
Local Lists of Hazardou Contaminated Sites	s waste /							
US HIST CDL HIST Cal-Sites SCH CDL San Diego Co. HMMD Toxic Pits CERS HAZ WASTE US CDL PFAS	$\begin{array}{c} 0.001 \\ 1.000 \\ 0.250 \\ 0.001 \\ 0.001 \\ 1.000 \\ 0.250 \\ 0.001 \\ 0.500 \end{array}$		0 0 0 0 0 2 0 0	NR 0 NR 0 NR 0 NR 0	NR 0 NR NR 0 NR 0 NR 0	NR 0 NR NR 0 NR NR NR	NR NR NR NR NR NR NR NR	0 0 0 0 0 2 0 0
Local Lists of Registere	d Storage Tai	nks						
SWEEPS UST HIST UST CA FID UST CERS TANKS	0.250 0.250 0.250 0.250		0 0 0 1	1 2 0 0	NR NR NR NR	NR NR NR NR	NR NR NR NR	1 2 0 1
Local Land Records								
LIENS	0.001		0	NR	NR	NR	NR	0

Database	Search Distance (Miles)	Target Property	< 1/8	1/8 - 1/4	1/4 - 1/2	1/2 - 1	> 1	Total Plotted
LIENS 2 DEED	0.001 0.500		0 0	NR 0	NR 0	NR NR	NR NR	0 0
Records of Emergency F	Release Repo	orts						
HMIRS CHMIRS LDS MCS SPILLS 90	0.001 0.001 0.001 0.001 0.001		0 0 0 0	NR NR NR NR NR	NR NR NR NR NR	NR NR NR NR NR	NR NR NR NR NR	0 0 0 0
Other Ascertainable Rec	ords							
RCRA NonGen / NLR FUDS DOD SCRD DRYCLEANERS US FIN ASSUR EPA WATCH LIST 2020 COR ACTION TSCA TRIS SSTS ROD RMP RAATS PRP PADS ICIS FTTS MLTS COAL ASH DOE COAL ASH DOE COAL ASH EPA PCB TRANSFORMER RADINFO HIST FTTS DOT OPS CONSENT INDIAN RESERV FUSRAP UMTRA LEAD SMELTERS US AIRS US MINES ABANDONED MINES FINDS ECHO DOCKET HWC	0.250 1.000 1.000 0.500 0.001 0.250 0.001 0.250 0.001 0.001 0.250 0.001 0.		$ \begin{array}{c} 1\\ 0\\ 0\\ 0\\ 0\\ 0\\ 0\\ 0\\ 0\\ 0\\ 0\\ 0\\ 0\\ 0\\$	1 0 0 0 RR 0 RR 0 R RR RR RR RR 0 RR 0	NR 0 0 0 RR RR NR 0 RR RR RR RR RR NR 0 0 0 0	NR 1 0 NR NR NR 0 NR	NR N	$ \begin{array}{c} 2\\ 1\\ 0\\ 0\\ 0\\ 0\\ 0\\ 0\\ 0\\ 0\\ 0\\ 0\\ 0\\ 0\\ 0\\$
DOCKET HWC UXO FUELS PROGRAM CA BOND EXP. PLAN Cortese CUPA Listings	0.001 1.000 0.250 1.000 0.500 0.250		0 0 0 0 0	NR 0 0 1 0	NR 0 NR 0 1 NR	NR 1 NR 0 NR NR	NR NR NR NR NR NR	0 1 0 2 0

Database	Search Distance (Miles)	Target Property	< 1/8	1/8 - 1/4	1/4 - 1/2	1/2 - 1	> 1	Total Plotted
	(111100)		<u>&lt; 170</u>					
DRYCLEANERS	0.250		0	0	NR	NR	NR	0
EMI	0.001		Ō	NR	NR	NR	NR	Ō
ENF	0.001		0	NR	NR	NR	NR	0
Financial Assurance	0.001		Ō	NR	NR	NR	NR	0
HAZNET	0.001		Õ	NR	NR	NR	NR	Õ
ICE	0.001		0	NR	NR	NR	NR	0
HIST CORTESE	0.500		Ō	1	1	NR	NR	2
HWP	1.000		Ō	0	Ö	0	NR	0
HWT	0.250		0	0	NR	NR	NR	0
MINES	0.250		0	0	NR	NR	NR	0
MWMP	0.250		0	0	NR	NR	NR	0
NPDES	0.001		0	NR	NR	NR	NR	0
PEST LIC	0.001		0	NR	NR	NR	NR	0
PROC	0.500		0	0	0	NR	NR	0
Notify 65	1.000		0	0	0	3	NR	3
UIC	0.001		0	NR	NR	NR	NR	0
UIC GEO	0.001		0	NR	NR	NR	NR	0
WASTEWATER PITS	0.500		0	0	0	NR	NR	0
WDS	0.001		0	NR	NR	NR	NR	0
WIP	0.250		0	0	NR	NR	NR	0
MILITARY PRIV SITES	0.001		0	NR	NR	NR	NR	0
PROJECT	0.001		0	NR	NR	NR	NR	0
WDR	0.001		0	NR	NR	NR	NR	0
SAN DIEGO CO LOP	0.001		0	NR	NR	NR	NR	0
CIWQS	0.001		0	NR	NR	NR	NR	0
CERS	0.001		0	NR	NR	NR	NR	0
NON-CASE INFO	0.001		0	NR	NR	NR	NR	0
OTHER OIL GAS	0.001		0	NR	NR	NR	NR	0
PROD WATER PONDS	0.001		0	NR	NR	NR	NR	0
SAMPLING POINT	0.001		0	NR	NR	NR	NR	0
WELL STIM PROJ	0.001		0	NR	NR	NR	NR	0
MINES MRDS	0.001		0	NR	NR	NR	NR	0
HWTS	TP		NR	NR	NR	NR	NR	0
EDR HIGH RISK HISTORICA	L RECORDS							
EDR Exclusive Records								
EDR MGP	1.000		0	0	0	0	NR	0
EDR Hist Auto	0.125		0	NR	NR	NR	NR	0
EDR Hist Cleaner	0.125		0	NR	NR	NR	NR	0
EDR RECOVERED GOVERN		/ES						
Exclusive Recovered Go	vt. Archives							
RGA LF	0.001		0	NR	NR	NR	NR	0
RGA LUST	0.001		0	NR	NR	NR	NR	0
	0.001		U	INIX	INIX		INIX	U
- Totals		0	6	12	9	15	0	42

	Search							
Database	Distance (Miles)	Target Property	< 1/8	1/8 - 1/4	1/4 - 1/2	1/2 - 1	> 1	Total Plotted
	(							

NOTES:

TP = Target Property

NR = Not Requested at this Search Distance

Sites may be listed in more than one database

Database(s)

EDR ID Number EPA ID Number

A1 ENE < 1/8 0.052 mi. 275 ft.	BUCK KNIVES INC. 1900 WELD BLVD. EL CAJON, CA 92020 Site 1 of 2 in cluster A		00266704 \D008233462
Relative:	RCRA-SQG:		
Lower	Date form received by agency	· 2002-08-14 00·00·00 0	
Actual:	Facility name:	BUCK KNIVES INC.	
419 ft.	Facility address:	1900 WELD BLVD.	
	2	EL CAJON, CA 92020	
	EPA ID:	CAD008233462	
	Mailing address:	WELD BLVD.	
		EL CAJON, CA 92020	
	Contact:	PHIL DUCKETT	
	Contact address:	Not reported	
	_	Not reported	
	Contact country:	US	
	Contact telephone:	619-449-1000	
	Telephone ext.:	286 Not reported	
	Contact email: EPA Region:	Not reported 09	
	Land type:	Private	
	Classification:	Small Small Quantity Generator	
	Description:	Handler: generates more than 100 and less than 1000 kg of hazardous	
	·	waste during any calendar month and accumulates less than 6000 kg of	
		hazardous waste at any time; or generates 100 kg or less of hazardous	
		waste during any calendar month, and accumulates more than 1000 kg of	
		hazardous waste at any time	
	Handler Activities Summary: U.S. importer of hazardous wa Mixed waste (haz. and radioad Recycler of hazardous waste: Transporter of hazardous wass Treater, storer or disposer of H Underground injection activity: On-site burner exemption: Furnace exemption: Used oil fuel burner: Used oil fuel burner: Used oil processor: User oil refiner: Used oil fuel marketer to burnet Used oil fuel marketer to burnet Used oil Specification marketer Used oil transfer facility: Used oil transporter:	ctive): No No te: No HW: No No No No No No No No	
	Historical Generators: Date form received by agency Site name: Classification:	: 2002-08-14 00:00:00.0 BUCK KNIVES INC. Large Quantity Generator	
		- 2020 40 40 00-00-00 0	
	Date form received by agency Site name:	:2000-10-12 00:00:00.0 BUCK KNIVES INC	
	Classification:	Large Quantity Generator	
	Date form received by agency	: 1996-09-01 00:00:00.0	
	Site name:	BUCK KNIVES INC	

Database(s)

EDR ID Number EPA ID Number

BUCK KNIVES INC. (Continued)	
Classification:	Large Quantity Generator
Date form received by agency	
Site name:	BUCK KNIVES, INC.
Classification:	Large Quantity Generator
Date form received by agency Site name:	/: 1994-03-01 00:00:00.0 BUCK KNIVES INC.
Classification:	Large Quantity Generator
Classification.	Large Quantity Generator
Date form received by agency	/: 1992-02-29 00:00:00.0
Site name:	BUCK KNIVES INC
Classification:	Large Quantity Generator
Date form received by agency	
Site name:	BUCK KNIVES INC
Classification:	Large Quantity Generator
Date form received by agency	
Site name:	BUCK KNIVES INC
Classification:	Large Quantity Generator
Hazardous Waste Summary:	
. Waste code:	131
. Waste name:	Aqueous solution (2 < pH < 12.5) containing reactive anions (azide,
	bromate, chlorate, cyanide, fluoride, hypochlorite, nitrite,
	perchlorate, and sulfide anions)
	405
. Waste code: . Waste name:	135 Unspecified aqueous solution
. Waste hame.	Onspecified aqueous solution
. Waste code:	211
. Waste name:	Halogenated solvents (chloroform, methyl chloride, perchloroethylene,
	etc.)
. Waste code:	213
. Waste name:	Hydrocarbon solvents (benzene, hexane, Stoddard, etc.)
. Waste code:	223
. Waste name:	Unspecified oil-containing waste
. Waste code:	352 Other annualistic solida
. Waste name:	Other organic solids
. Waste code:	741
. Waste name:	Liquids with halogenated organic compounds > 1000 mg/l
. Waste code:	D001
. Waste name:	IGNITABLE WASTE
Wasto codo:	D003
. Waste code: . Waste name:	D002 CORROSIVE WASTE
. Waste code:	D004
. Waste name:	ARSENIC

Database(s)

EDR ID Number EPA ID Number

## BUCK KNIVES INC. (Continued)

•	Waste code: Waste name:	D007 CHROMIUM
•	Waste code: Waste name:	D008 LEAD
•	Waste code: Waste name:	D039 TETRACHLOROETHYLENE
	Waste code:	U210 ETHENE TETRACHLORO, (OR) TETRACHLOR

. Waste name: ETHENE, TETRACHLORO- (OR) TETRACHLOROETHYLENE

Facility Has Received Notices of Violations:

Fa	acility Has Received Notices of	Violations:
	Regulation violated:	Not reported
	Area of violation:	Generators - General
	Date violation determined:	2007-03-06 16:26:48.0
	Date achieved compliance:	2003-12-08 00:00:00.0
	Violation lead agency:	State
	Enforcement action:	Not reported
	Enforcement action date:	Not reported
	Enf. disposition status:	Not reported
	Enf. disp. status date:	Not reported
	Enforcement lead agency:	Not reported
	Proposed penalty amount:	Not reported
	Final penalty amount:	Not reported
	Paid penalty amount:	Not reported
	Regulation violated:	Not reported
	Area of violation:	Not reported Generators - General
	Date violation determined:	2007-03-06 16:25:29.0
	Date achieved compliance:	2004-01-27 00:00:00.0
	Violation lead agency:	State
	Enforcement action:	Not reported
	Enforcement action date:	Not reported
	Enf. disposition status:	•
	•	Not reported
	Enf. disp. status date:	Not reported
	Enforcement lead agency:	Not reported
	Proposed penalty amount:	Not reported
	Final penalty amount:	Not reported
	Paid penalty amount:	Not reported
	Regulation violated:	Not reported
	Area of violation:	Generators - General
	Date violation determined:	2007-03-06 16:25:45.0
	Date achieved compliance:	2004-01-27 00:00:00.0
	Violation lead agency:	State
	Enforcement action:	Not reported
	Enforcement action date:	Not reported
	Enf. disposition status:	Not reported
	Enf. disp. status date:	Not reported
	Enforcement lead agency:	Not reported
	Proposed penalty amount:	Not reported
	Final penalty amount:	Not reported
	Paid penalty amount:	Not reported
	Regulation violated:	Not reported
	Area of violation:	Generators - General

Database(s)

EDR ID Number EPA ID Number

# BUCK KNIVES INC. (Continued)

Date violation determined: Date achieved compliance: Violation lead agency: Enforcement action: Enforcement action date: Enf. disposition status: Enf. disp. status date: Enforcement lead agency: Proposed penalty amount: Final penalty amount: Paid penalty amount:	2007-03-06 16:26:27.0 2003-12-08 00:00:00.0 State Not reported Not reported Not reported Not reported Not reported Not reported Not reported Not reported Not reported Not reported
Regulation violated: Area of violation: Date violation determined: Date achieved compliance: Violation lead agency: Enforcement action: Enforcement action date: Enf. disposition status: Enf. disp. status date: Enforcement lead agency: Proposed penalty amount: Final penalty amount: Paid penalty amount:	Not reported Generators - General 2007-03-06 16:25:59.0 2004-01-27 00:00:00.0 State Not reported Not reported
Regulation violated: Area of violation: Date violation determined: Date achieved compliance: Violation lead agency: Enforcement action: Enforcement action date: Enf. disposition status: Enf. disp. status date: Enforcement lead agency: Proposed penalty amount: Final penalty amount: Paid penalty amount:	Not reported Generators - General 2007-03-06 16:27:12.0 2003-12-08 00:00:00.0 State Not reported Not reported
Regulation violated: Area of violation: Date violation determined: Date achieved compliance: Violation lead agency: Enforcement action: Enforcement action date: Enf. disposition status: Enf. disp. status date: Enforcement lead agency: Proposed penalty amount: Final penalty amount: Paid penalty amount:	Not reported Generators - General 2004-10-15 16:03:19.0 2003-12-02 00:00:00.0 State Not reported Not reported
Regulation violated: Area of violation: Date violation determined:	Not reported Generators - General 2004-10-15 16:03:19.0

Map ID Direction Distance Elevation Site MAP FINDINGS

Database(s)

EDR ID Number EPA ID Number

## BUCK KNIVES INC. (Continued)

2004-01-27 00:00:00.0 State
Not reported Not reported Not reported Not reported Not reported Not reported Not reported Not reported Not reported Not reported Senerators - General 2004-10-15 16:03:19.0
2003-12-08 00:00:00.0
State
Not reported
Not reported Generators - General 2004-10-15 16:03:19.0 2004-01-06 00:00:00.0 State Not reported Not reported Not reported Not reported Not reported Not reported
Not reported
Not reported
Not reported
FR - 262.10-12.A Generators - General 2003-01-10 17:18:00.0 1993-11-05 00:00:00.0 State Not reported Not reported Not reported Not reported Not reported Not reported Not reported
Not reported
Not reported
Not reported
FR - 262.10-12.A Generators - General 2003-01-10 17:18:00.0 1992-07-31 00:00:00.0

Database(s)

EDR ID Number EPA ID Number

# BUCK KNIVES INC. (Continued)

Violation lead agency:	State
Enforcement action:	Not reported
Enforcement action date:	Not reported
Enf. disposition status:	Not reported
Enf. disp. status date:	Not reported
Enforcement lead agency:	Not reported
Proposed penalty amount:	Not reported
Final penalty amount:	Not reported
Paid penalty amount:	Not reported
Regulation violated: Area of violation: Date violation determined: Date achieved compliance: Violation lead agency: Enforcement action date: Enf. disposition status: Enf. disp. status date: Enforcement lead agency: Proposed penalty amount: Final penalty amount: Paid penalty amount:	FR - 262.10-12.A Generators - General 2003-01-10 17:18:00.0 1998-11-05 00:00:00.0 State Not reported Not reported
Evaluation Action Summary: Evaluation date: Evaluation: Area of violation: Date achieved compliance: Evaluation lead agency:	2003-12-01 00:00:00.0 COMPLIANCE EVALUATION INSPECTION ON-SITE Generators - General 2004-01-27 00:00:00.0 State Contractor/Grantee
Evaluation date:	2003-12-01 00:00:00.0
Evaluation:	COMPLIANCE EVALUATION INSPECTION ON-SITE
Area of violation:	Generators - General
Date achieved compliance:	2004-01-06 00:00:00.0
Evaluation lead agency:	State Contractor/Grantee
Evaluation date:	2003-12-01 00:00:00.0
Evaluation:	COMPLIANCE EVALUATION INSPECTION ON-SITE
Area of violation:	Generators - General
Date achieved compliance:	2003-12-08 00:00:00.0
Evaluation lead agency:	State Contractor/Grantee
Evaluation date:	2003-12-01 00:00:00.0
Evaluation:	COMPLIANCE EVALUATION INSPECTION ON-SITE
Area of violation:	Generators - General
Date achieved compliance:	2003-12-02 00:00:00.0
Evaluation lead agency:	State Contractor/Grantee
Evaluation date:	1993-11-05 00:00:00.0
Evaluation:	COMPLIANCE EVALUATION INSPECTION ON-SITE
Area of violation:	Generators - General
Date achieved compliance:	1998-11-05 00:00:00.0
Evaluation lead agency:	State Contractor/Grantee
Evaluation date:	1992-07-31 00:00:00.0
Evaluation:	COMPLIANCE EVALUATION INSPECTION ON-SITE

Database(s)

EDR ID Number EPA ID Number

### BUC

UCK KNIVES INC. (Continued) Area of violation: Date achieved compliance:	Generators - G 1993-11-05 00	:00:00.0
Evaluation lead agency:	State Contracto	or/Grantee
Evaluation date: Evaluation: Area of violation: Date achieved compliance: Evaluation lead agency:	1992-07-12 00 COMPLIANCE Generators - G 1992-07-31 00 State Contracto	EVALUATION INSPECTION ON-SITE eneral :00:00.0
CERS HAZ WASTE:		
Name:	GIBSON	& BARNES
Address:		ELD BLVD
City,State,Zip:	EL CAJO	DN, CA 92020
Site ID:	33178	
CERS ID:	1036582	-
CERS Description:	Hazardo	us Waste Generator
<b>EN4</b>		
EMI: Name:		BUCK KNIVES INC.
Address:		1900 WELD BLVD
City,State,Zip:		EL CAJON, CA 920200000
Year:		1990
County Code:		37
Air Basin:		SD
Facility ID:		639
Air District Name:		SD
SIC Code:		3421
Air District Name:		SAN DIEGO COUNTY APCD
Community Health Air Pollution		Not reported
Consolidated Emission Repo		Not reported
Total Organic Hydrocarbon G		22
Reactive Organic Gases Ton		0
Carbon Monoxide Emissions		0
NOX - Oxides of Nitrogen To SOX - Oxides of Sulphur Ton		0
Particulate Matter Tons/Yr:	5/11.	0
Part. Matter 10 Micrometers a	and Smllr Tons/Y	-
Name:		BUCK KNIVES INC.
Address:		1900 WELD BLVD
City,State,Zip: Year:		EL CAJON, CA 920200000 1993
County Code:		37
Air Basin:		SD
Facility ID:		639
Air District Name:		SD
SIC Code:		3421
Air District Name:		SAN DIEGO COUNTY APCD
Community Health Air Pollution	on Info System:	Not reported
Consolidated Emission Repo		Not reported
Total Organic Hydrocarbon G	acoc Tone/Vr	22

22

0

0

0

0

0

Total Organic Hydrocarbon Gases Tons/Yr:

Reactive Organic Gases Tons/Yr:

NOX - Oxides of Nitrogen Tons/Yr:

SOX - Oxides of Sulphur Tons/Yr:

Particulate Matter Tons/Yr:

Carbon Monoxide Emissions Tons/Yr:

Database(s)

EDR ID Number EPA ID Number

## BUCK KNIVES INC. (Continued)

Part. Matter 10 Micrometers and Smllr Tons/Yr:0

Name: Address: City,State,Zip: Year: County Code: Air Basin: Facility ID: Air District Name: SIC Code: Air District Name: Community Health Air Pollution Info System: Consolidated Emission Reporting Rule: Total Organic Hydrocarbon Gases Tons/Yr: Reactive Organic Gases Tons/Yr: Reactive Organic Gases Tons/Yr: Carbon Monoxide Emissions Tons/Yr: NOX - Oxides of Nitrogen Tons/Yr: SOX - Oxides of Sulphur Tons/Yr: Particulate Matter Tons/Yr:	BUCK KNIVES INC. 1900 WELD BLVD EL CAJON, CA 920200000 1995 37 SD 639 SD 3421 SAN DIEGO COUNTY APCD Not reported Not reported 22 0 0 0 0 0 0 0 0 0 0 0 0 0
Name: Address: City,State,Zip: Year: County Code: Air Basin: Facility ID: Air District Name: SIC Code: Air District Name: Community Health Air Pollution Info System: Consolidated Emission Reporting Rule: Total Organic Hydrocarbon Gases Tons/Yr: Reactive Organic Gases Tons/Yr: Reactive Organic Gases Tons/Yr: Carbon Monoxide Emissions Tons/Yr: NOX - Oxides of Nitrogen Tons/Yr: SOX - Oxides of Sulphur Tons/Yr: Particulate Matter Tons/Yr: Part. Matter 10 Micrometers and Smllr Tons/Yr	BUCK KNIVES INC. 1900 WELD BLVD EL CAJON, CA 920200000 1996 37 SD 639 SD 3421 SAN DIEGO COUNTY APCD Not reported Not reported 22 0 0 0 0 0 0 0 7:0
Name: Address: City,State,Zip: Year: County Code: Air Basin: Facility ID: Air District Name: SIC Code: Air District Name: Community Health Air Pollution Info System: Consolidated Emission Reporting Rule: Total Organic Hydrocarbon Gases Tons/Yr: Reactive Organic Gases Tons/Yr: Carbon Monoxide Emissions Tons/Yr:	BUCK KNIVES, INC 1900 WELD BL EL CAJON, CA 920200000 1997 37 SD 639 SD 3421 SAN DIEGO COUNTY APCD Not reported Not reported 2 0 0

Database(s)

EDR ID Number EPA ID Number

#### BUCK KNIVES INC. (Continued)

NOX - Oxides of Nitrogen Tons/Yr:0SOX - Oxides of Sulphur Tons/Yr:0Particulate Matter Tons/Yr:0Part. Matter 10 Micrometers and Smllr Tons/Yr:0

Name: Address: City,State,Zip: Year: County Code: Air Basin: Facility ID: Air District Name: SIC Code: Air District Name: Community Health Air Pollution Info System: Consolidated Emission Reporting Rule: Total Organic Hydrocarbon Gases Tons/Yr: Reactive Organic Gases Tons/Yr: Reactive Organic Gases Tons/Yr: Carbon Monoxide Emissions Tons/Yr: NOX - Oxides of Nitrogen Tons/Yr:	BUCK KNIVES, INC 1900 WELD BL EL CAJON, CA 920200000 1998 37 SD 639 SD 3421 SAN DIEGO COUNTY APCD Not reported Not reported 2 0 0 0
Particulate Matter Tons/Yr:	0
Part. Matter 10 Micrometers and Smllr Tons/Y	′r:0
Name:	BUCK KNIVES, INC
Address:	1900 WELD BL
City,State,Zip:	EL CAJON, CA 920200000
Year:	1999
County Code:	37
Air Basin:	SD
Facility ID:	639
Air District Name:	SD
SIC Code:	3421
Air District Name:	SAN DIEGO COUNTY APCD
Community Health Air Pollution Info System:	Not reported
Consolidated Emission Reporting Rule:	Not reported
Total Organic Hydrocarbon Gases Tons/Yr:	2
Reactive Organic Gases Tons/Yr:	1

Part. Matter 10 Micrometers and Smllr Tons/Yr:0 Name: BUCK KNIVES, INC Address: 1900 WELD BL City,State,Zip: EL CAJON, CA 920200000 Year: 2000 County Code: 37 Air Basin: SD Facility ID: 639 Air District Name: SD SIC Code: 3421 SAN DIEGO COUNTY APCD Air District Name: Community Health Air Pollution Info System: Not reported Consolidated Emission Reporting Rule: Not reported

0

0

0

0

Carbon Monoxide Emissions Tons/Yr:

NOX - Oxides of Nitrogen Tons/Yr:

SOX - Oxides of Sulphur Tons/Yr:

Particulate Matter Tons/Yr:

Map ID Direction Distance Elevation Site

Database(s)

EDR ID Number EPA ID Number

BUCK KNIVES INC. (Continued)	
Total Organic Hydrocarbon Gases Tons/Yr: Reactive Organic Gases Tons/Yr: Carbon Monoxide Emissions Tons/Yr: NOX - Oxides of Nitrogen Tons/Yr: SOX - Oxides of Sulphur Tons/Yr: Particulate Matter Tons/Yr: Part. Matter 10 Micrometers and Smllr Tons/Y	2 0 0 0 0 0 (r:0
Name: Address: City,State,Zip: Year: County Code: Air Basin: Facility ID: Air District Name: SIC Code: Air District Name: Community Health Air Pollution Info System: Consolidated Emission Reporting Rule: Total Organic Hydrocarbon Gases Tons/Yr: Reactive Organic Gases Tons/Yr: Reactive Organic Gases Tons/Yr: Carbon Monoxide Emissions Tons/Yr: NOX - Oxides of Nitrogen Tons/Yr: SOX - Oxides of Sulphur Tons/Yr: Particulate Matter Tons/Yr:	BUCK KNIVES, INC 1900 WELD BL EL CAJON, CA 920200000 2001 37 SD 639 SD 3421 SAN DIEGO COUNTY APCD Not reported Not reported 2 1 0 0 0 0 0
Name: Address: City,State,Zip: Year: County Code: Air Basin: Facility ID: Air District Name: SIC Code: Air District Name: Community Health Air Pollution Info System: Consolidated Emission Reporting Rule: Total Organic Hydrocarbon Gases Tons/Yr: Reactive Organic Gases Tons/Yr: Reactive Organic Gases Tons/Yr: Carbon Monoxide Emissions Tons/Yr: NOX - Oxides of Nitrogen Tons/Yr: SOX - Oxides of Sulphur Tons/Yr: Particulate Matter Tons/Yr:	BUCK KNIVES, INC 1900 WELD BL EL CAJON, CA 920200000 2002 37 SD 639 SD 3421 SAN DIEGO COUNTY APCD Not reported Not reported 2 1 0 0 0 0
Address:19Address 2:NoCity,State,Zip:ELContact:TCTelephone:61Mailing Name:No	LIGHT SUITS DBA GIBSON & BARNES 100 WELD BLVD 100 treported 100 CAJON, CA 920200503 100 CHARPENTIER 101 94406977 101 reported 100 WELD BLVD #140

Database(s)

EDR ID Number **EPA ID Number** 

#### **BUCK KNIVES INC. (Continued)**

1000266704 Year: 2019 CAL000305362 Gepaid: TSD EPA ID: CAD044429835 CA Waste Code: 352 - Other organic solids **Disposal Method:** H141 - Storage, Bulking, And/Or Transfer Off Site--No Treatment/Reovery (H010-H129) Or (H131-H135) Tons: 0.03750 Year: 2018 Gepaid: CAL000305362 TSD EPA ID: CAD044429835 CA Waste Code: 352 - Other organic solids H141 - Storage, Bulking, And/Or Transfer Off Site--No **Disposal Method:** Treatment/Reovery (H010-H129) Or (H131-H135) Tons: 0.04250 2018 Year: CAL000305362 Gepaid: TSD EPA ID: CAD044429835 CA Waste Code: 212 - Oxygenated solvents (acetone, butanol, ethyl acetate, etc.) H141 - Storage, Bulking, And/Or Transfer Off Site--No **Disposal Method:** Treatment/Reovery (H010-H129) Or (H131-H135) Tons: 0.02750 Year: 2018 CAL000305362 Gepaid: TSD EPA ID: NED981723513 CA Waste Code: 343 - Unspecified organic liquid mixture **Disposal Method:** H040 - Incineration--Thermal Destruction Other Than Use As A Fuel 0.12000 Tons: Year: 2017 Gepaid: CAL000305362 TSD EPA ID: CAD044429835 CA Waste Code: 212 - Oxygenated solvents (acetone, butanol, ethyl acetate, etc.) H141 - Storage, Bulking, And/Or Transfer Off Site--No **Disposal Method:** Treatment/Reovery (H010-H129) Or (H131-H135) Tons: 0.0375 Additional Info: Year: 2017 Gen EPA ID: CAL000305362 Shipment Date: 20171227 Creation Date: 10/27/2018 18:30:26 Receipt Date: 20180116 Manifest ID: 006427512SKS Trans EPA ID: TXR000081205 Trans Name: SAFETY-KLEEN SYSTEMS INC Trans 2 EPA ID: MAD039322250 Trans 2 Name: CLEAN HARBORS ENVIRONMENTAL SVC INC TSDF EPA ID: NED981723513 CLEAN HARBORS ENVIRONMENTAL SERVICES IN Trans Name: TSDF Alt EPA ID: Not reported TSDF Alt Name: Not reported Waste Code Description: 352 - Other organic solids

EDR ID Number Database(s) EPA ID Number

#### **BUCK KNIVES INC. (Continued)**

RCRA Code:

Quantity Tons:

Meth Code:

Waste Quantity: Quantity Unit: Additional Code 1: Additional Code 2: Additional Code 3: Additional Code 4: Additional Code 5: Shipment Date: Creation Date: Receipt Date: Manifest ID: Trans EPA ID: Trans Name: Trans 2 EPA ID: Trans 2 Name: TSDF EPA ID: Trans Name: TSDF Alt EPA ID: **TSDF Alt Name:** Waste Code Description: RCRA Code: Meth Code: Quantity Tons: Waste Quantity: Quantity Unit: Additional Code 1: Additional Code 2: Additional Code 3: Additional Code 4: Additional Code 5: Shipment Date: Creation Date: Receipt Date: Manifest ID: Trans EPA ID: Trans Name: Trans 2 EPA ID: Trans 2 Name: TSDF EPA ID: Trans Name: TSDF Alt EPA ID: **TSDF Alt Name:** Waste Code Description: RCRA Code: Meth Code: Quantity Tons: Waste Quantity: Quantity Unit: Additional Code 1: Additional Code 2:

1000266704 Not reported H141 - Storage, Bulking, And/Or Transfer Off Site--No Treatment/Reovery (H010-H129) Or (H131-H135) 0.05 100 Р Not reported Not reported Not reported Not reported Not reported 20171220 6/20/2018 18:31:41 20180112 006418479SKS TXR000081205 SAFETY-KLEEN SYSTEMS INC MAD039322250 CLEAN HARBORS ENVIRONMENTAL CAD044429835 CLEAN HARBORS OF WILMINGTON LLC Not reported Not reported 212 - Oxygenated solvents (acetone, butanol, ethyl acetate, etc. F003 H141 - Storage, Bulking, And/Or Transfer Off Site--No Treatment/Reovery (H010-H129) Or (H131-H135) 0.01 20 Ρ D039 D035 D018 D001 Not reported 20170728 10/5/2018 18:30:23 20170815 006024407SKS TXR000081205 SAFETY-KLEEN SYSTEMS INC MAD039322250 CLEAN HARBORS ENVIRONMENTAL SVC INC NED981723513 CLEAN HARBORS ENVIRONMENTAL SERVICES IN Not reported Not reported 343 - Unspecified organic liquid mixture F005 H040 - Incineration--Thermal Destruction Other Than Use As A Fuel 0.13 260 Ρ F003 D006

Database(s)

EDR ID Number EPA ID Number

1000266704

#### **BUCK KNIVES INC. (Continued)**

Additional Code 3: Additional Code 4: Additional Code 5: Shipment Date: Creation Date: Receipt Date: Manifest ID: Trans EPA ID: Trans Name: Trans 2 EPA ID: Trans 2 Name: TSDF EPA ID: Trans Name: TSDF Alt EPA ID: **TSDF Alt Name:** Waste Code Description: RCRA Code: Meth Code: Quantity Tons: Waste Quantity: Quantity Unit: Additional Code 1: Additional Code 2: Additional Code 3: Additional Code 4: Additional Code 5: Shipment Date: Creation Date: Receipt Date: Manifest ID: Trans EPA ID: Trans Name: Trans 2 EPA ID: Trans 2 Name: TSDF EPA ID: Trans Name: TSDF Alt EPA ID: TSDF Alt Name: Waste Code Description: RCRA Code: Meth Code: Quantity Tons: Waste Quantity: Quantity Unit: Additional Code 1: Additional Code 2: Additional Code 3: Additional Code 4: Additional Code 5: Shipment Date: Creation Date:

Receipt Date:

D005 D001 Not reported 20170602 10/16/2018 18:30:28 20170622 005735502SKS TXR000081205 SAFETY-KLEEN SYSTEMS INC MAD039322250 **CLEAN HARBORS** NED981723513 CLEAN HARBORS ENVIRONMENTAL SERVICES IN Not reported Not reported 352 - Other organic solids Not reported H141 - Storage, Bulking, And/Or Transfer Off Site--No Treatment/Reovery (H010-H129) Or (H131-H135) 0.04 80 Р Not reported Not reported Not reported Not reported Not reported 20170403 5/4/2018 18:30:58 20170406 005783610SKS TXR000081205 SAFETY-KLEEN SYSTEMS INC MAD039322250 **CLEAN HARBORS** CAD044429835 CLEAN HARBORS OF WILMINGTON LLC Not reported Not reported 212 - Oxygenated solvents (acetone, butanol, ethyl acetate, etc. F003 H141 - Storage, Bulking, And/Or Transfer Off Site--No Treatment/Reovery (H010-H129) Or (H131-H135) 0.015 30 Ρ D039 D035 D018 D001 Not reported 20170207 5/18/2017 18:32:03 20170217

Database(s) EPA ID N

EDR ID Number EPA ID Number

1000266704

#### **BUCK KNIVES INC. (Continued)**

Manifest ID: 005771099SKS Trans EPA ID: TXR000081205 Trans Name: SAFETY-KLEEN SYSTEMS, INC. Trans 2 EPA ID: Not reported Trans 2 Name: Not reported TSDF EPA ID: CAD044429835 CLEAN HARBORS OF WILMINGTON, LLC Trans Name: TSDF Alt EPA ID: Not reported TSDF Alt Name: Not reported Waste Code Description: 212 - Oxygenated solvents (acetone, butanol, ethyl acetate, etc. RCRA Code: F003 Meth Code: H141 - Storage, Bulking, And/Or Transfer Off Site--No Treatment/Reovery (H010-H129) Or (H131-H135) 0.0125 Quantity Tons: Waste Quantity: 25 Quantity Unit: Р Additional Code 1: D039 Additional Code 2: D035 Additional Code 3: D018 Additional Code 4: D001 Additional Code 5: Not reported CERS: RUSSELL SIGLER, INC. Name: 1900 WELD BLVD STE 100 Address: City,State,Zip: EL CAJON, CA 92020 Site ID: 60651 CERS ID: 10365940 **CERS** Description: **Chemical Storage Facilities** Violations: Site ID: 60651 Site Name: Russell Sigler, Inc. Violation Date: 03-05-2015 19 CCR 6.95 25508(a)(1) - California Code of Regulations, Title 19, Citation: Chapter 6.95, Section(s) 25508(a)(1) Violation Description: Failure to complete and electronically submit the Business Activities Page and/or Business Owner Operator Identification Page. Violation Notes: Returned to compliance on 04/14/2015. Violation Division: San Diego County Department of Env Health Violation Program: HMRRP Violation Source: CERS Site ID: 60651 Site Name: Russell Sigler, Inc. 06-24-2016 Violation Date: Citation: 22 CCR 12 66262.11 - California Code of Regulations, Title 22, Chapter 12, Section(s) 66262.11 Violation Description: Failure to determine if wastes generated are hazardous waste by using generator knowledge or applying testing method. Returned to compliance on 07/11/2016. Violation Notes: Violation Division: San Diego County Department of Env Health HW Violation Program: Violation Source: CERS Site ID: 60651 Site Name: Russell Sigler, Inc.

EDR ID Number Database(s) EPA ID Number

## BUCK KNIVES INC. (Continued)

CK KNIVES INC. (Continued)	1000
Violation Date:	06-24-2016
Citation:	22 CCR 12 66262.34(f) - California Code of Regulations, Title 22, Chapter 12, Section(s) 66262.34(f)
Violation Description:	Failure to properly label hazardous waste accumulation containers and portable tanks with the following requirements: "Hazardous Waste", name and address of the generator, physical and chemical characteristics of the Hazardous Waste, and starting accumulation date.
Violation Notes:	Returned to compliance on 07/11/2016.
Violation Division:	San Diego County Department of Env Health
Violation Program:	HW
Violation Source:	CERS
Site ID:	60651
Site Name:	Russell Sigler, Inc.
Violation Date:	03-05-2015
Citation:	HSC 6.95 25508(d) - California Health and Safety Code, Chapter 6.95, Section(s) 25508(d)
Violation Description:	Failure to complete and/or electronically submit a business plan when storing/handling a hazardous material at or above reportable quantities.
Violation Notes:	Returned to compliance on 04/14/2015.
Violation Division:	San Diego County Department of Env Health
Violation Program:	HMRRP
Violation Source:	CERS
Site ID:	60651
Site Name:	Russell Sigler, Inc.
Violation Date:	03-05-2015
Citation:	HSC 6.95 25508.2 - California Health and Safety Code, Chapter 6.95, Section(s) 25508.2
Violation Description:	Failure to annually review and electronically certify that the business plan is complete, accurate, and up-to-date.
Violation Notes:	Returned to compliance on 04/14/2015.
Violation Division:	San Diego County Department of Env Health
Violation Program: Violation Source:	HMRRP CERS
violation Source.	CERS
Site ID:	60651
Site Name:	Russell Sigler, Inc.
Violation Date: Citation:	06-24-2016 22 CCR 23 66273.33.5 - California Code of Regulations, Title 22,
Citation.	Chapter 23, Section(s) 66273.33.5
Violation Description:	Failure of the universal waste handler of electronic devices, CRTs, and CRT glass to prevent the release of the universal waste to the environment under reasonable conditions by the following methods: 1) Immediately clean spills and leaks of universal wastes; and 2) Place
	all universal waste spills and leaks in containers that are
Violation Notes:	structurally sound and compatible with the universal waste." Returned to compliance on 07/19/2016.
Violation Division:	San Diego County Department of Env Health
Violation Program:	HW
Violation Source:	CERS
Site ID:	60651
Site Name:	Russell Sigler, Inc.
Violation Date:	06-24-2016

EDR ID Number Database(s) EPA ID Number

K KNIVES INC. (Continued)	10002
Citation:	40 CFR 1 265.173 - U.S. Code of Federal Regulations, Title 40, Chapter 1, Section(s) 265.173
Violation Description:	Failure to meet the following container management requirements: (a) A container holding hazardous waste must always be closed during storage, except when it is necessary to add or remove waste. (b) A
	container holding hazardous waste must not be opened, handled, or stored in a manner which may rupture the container or cause it to leak.
Violation Notes:	Returned to compliance on 07/11/2016.
Violation Division:	San Diego County Department of Env Health
Violation Program:	HW
Violation Source:	CERS
valuation:	
Eval General Type:	Compliance Evaluation Inspection
Eval Date:	09-10-2019
Violations Found:	No
Eval Type:	Routine done by local agency
Eval Notes:	Inspector: Yousif Teaba Inspection ID:6228326
Eval Division: Eval Program:	San Diego County Department of Env Health HMRRP
Eval Source:	CERS
Eval General Type:	Compliance Evaluation Inspection
Eval Date:	03-05-2015
Violations Found:	Yes
Eval Type:	Routine done by local agency
Eval Notes:	Inspector: Maschue Manon Inspection ID:4088737
Eval Division:	San Diego County Department of Env Health
Eval Program:	HMRRP
Eval Source:	CERS
Eval General Type:	Compliance Evaluation Inspection
Eval Date:	06-24-2016
Violations Found:	No
Eval Type:	Routine done by local agency
Eval Notes: Eval Division:	Inspector: Zahra Alaaeddine Inspection ID:5527049 San Diego County Department of Env Health
Eval Program:	HMRRP
Eval Source:	CERS
Eval General Type:	Compliance Evaluation Inspection
Eval Date:	06-24-2016
Violations Found:	Yes
Eval Type:	Routine done by local agency
Eval Notes:	Inspector: Zahra Alaaeddine Inspection ID:5527049
Eval Division: Eval Program:	San Diego County Department of Env Health HW
Eval Source:	CERS
filiation:	
Affiliation Type Desc: Entity Name:	Legal Owner Russell Sigler, Inc.
Entity Title:	Not reported
Affiliation Address:	1900 Weld Blvd Ste 100
Affiliation City:	El Cajon

Database(s)

EDR ID Number EPA ID Number

#### BUCK KNIVES INC. (Continued)

Affiliation State: CA United States Affiliation Country: Affiliation Zip: 92020 Affiliation Phone: (858) 357-5159 Affiliation Type Desc: Operator Russell Sigler, Inc. Entity Name: Entity Title: Not reported Affiliation Address: Not reported Affiliation City: Not reported Affiliation State: Not reported Affiliation Country: Not reported Not reported Affiliation Zip: Affiliation Phone: (619) 948-9233 Affiliation Type Desc: Parent Corporation Entity Name: Russell Sigler Inc./dba sigler Entity Title: Not reported Affiliation Address: Not reported Affiliation City: Not reported Affiliation State: Not reported Affiliation Country: Not reported Affiliation Zip: Not reported Affiliation Phone: Not reported **Document Preparer** Affiliation Type Desc: Entity Name: Ji-Tu Brown Entity Title: Not reported Affiliation Address: Not reported Affiliation City: Not reported Affiliation State: Not reported Not reported Affiliation Country: Affiliation Zip: Not reported Affiliation Phone: Not reported CUPA District Affiliation Type Desc: Entity Name: San Diego County Env Health Entity Title: Not reported Affiliation Address: PO Box 129261 Affiliation City: San Diego Affiliation State: CA Affiliation Country: Not reported Affiliation Zip: 92112-9261 (858) 505-6880 Affiliation Phone: Affiliation Type Desc: Facility Mailing Address Entity Name: Mailing Address Entity Title: Not reported Affiliation Address: 1900 Weld Blvd Ste 100 Affiliation City: El Cajon Affiliation State: CA Affiliation Country: Not reported Affiliation Zip: 92020 Affiliation Phone: Not reported Affiliation Type Desc: Property Owner Entity Name: silvergate financial

Database(s)

EDR ID Number EPA ID Number

#### BUCK KNIVES INC. (Continued)

Entity Title:

Affiliation Address:

Affiliation Country: Affiliation Zip:

Affiliation Phone:

Entity Name:

Affiliation City:

Affiliation Zip:

Entity Name:

Affiliation Citv:

Affiliation State:

Affiliation Zip: Affiliation Phone:

Name:

Address:

CERS ID:

Site Name: Violation Date:

Citation:

Violations: Site ID:

City,State,Zip: Site ID:

CERS Description:

Violation Description:

Violation Notes:

Violation Division:

Violation Program: Violation Source:

Entity Title:

Affiliation State:

Entity Title:

Affiliation Type Desc:

Affiliation Address:

Affiliation Country:

Affiliation Phone:

Affiliation Type Desc:

Affiliation Address:

Affiliation Country:

Affiliation City:

Affiliation State:

Not reported 2205 congress st suite 100 san diego CA United States 92110 (619) 277-8701 **Environmental Contact** Jitu Brown Not reported 1900 weld blv el cajon CA Not reported 92020 Not reported Identification Signer Ji-Tu Brown warehouse manager Not reported Not reported Not reported Not reported Not reported Not reported **GIBSON & BARNES** 1900 WELD BLVD EL CAJON, CA 92020 33178 10365826 **Chemical Storage Facilities** 33178 **GIBSON & BARNES** 03-02-2015 HSC 6.5 Multiple - California Health and Safety Code, Chapter 6.5, Section(s) Multiple Haz Waste Generator Program - Release/Leaks/Spills - General Returned to compliance on 03/02/2015. Inspection Sequence ID:4091122; Violation: HMD0238 Failure of the universal waste handler to manage batteries, lamps and mercury containing equipment or components of the universal waste to prevent releases of the universal waste or its components to the environment. 22 CCR 23 66273.33. San Diego County Department of Env Health HW CERS

Evaluation: Eval General Type: Eval Date: Violations Found: Eval Type:

Compliance Evaluation Inspection 03-02-2015 Yes Routine done by local agency

Database(s)

EDR ID Number EPA ID Number

## BUCK KNIVES INC. (Continued)

Eval Notes:	Inspector: Munad Amirah Inspection ID:4091122
Eval Division:	San Diego County Department of Env Health
Eval Program:	HW
Eval Source:	CERS
Eval General Type:	Compliance Evaluation Inspection
Eval Date:	09-09-2019
Violations Found:	No
Eval Type:	Routine done by local agency
Eval Notes:	Inspector: Yousif Teaba Inspection ID:6085773
Eval Division:	San Diego County Department of Env Health
Eval Program:	HW
Eval Source:	CERS
Eval General Type:	Compliance Evaluation Inspection
Eval Date:	01-10-2017
Violations Found:	No
Eval Type:	Routine done by local agency
Eval Notes:	Inspector: Zahra Alaaeddine Inspection ID:5617113
Eval Division:	San Diego County Department of Env Health
Eval Program:	HW
Eval Source:	CERS
Coordinates: Site ID: Facility Name: Env Int Type Code: Program ID: Coord Name: Ref Point Type Desc: Latitude: Longitude:	33178 GIBSON & BARNES HWG 10365826 Not reported Unknown 32.827350 -116.989181
Affiliation: Affiliation Type Desc: Entity Name: Entity Title: Affiliation Address: Affiliation City: Affiliation State: Affiliation Country: Affiliation Zip: Affiliation Phone:	Facility Mailing Address Mailing Address Not reported 1900 WELD BLVD. #140 EL CAJON CA Not reported 92020 Not reported
Affiliation Type Desc:	Identification Signer
Entity Name:	THOMAS J. CHARPENTIER
Entity Title:	QUALITY MANAGER
Affiliation Address:	Not reported
Affiliation City:	Not reported
Affiliation State:	Not reported
Affiliation Country:	Not reported
Affiliation Zip:	Not reported
Affiliation Phone:	Not reported
Affiliation Type Desc:	Operator
Entity Name:	FLIGHT SUITS

Database(s)

EDR ID Number **EPA ID Number** 

#### **BUCK KNIVES INC. (Continued)**

Entity Title: Not reported Not reported Affiliation Address: Affiliation City: Not reported Affiliation State: Not reported Affiliation Country: Not reported Affiliation Zip: Not reported Affiliation Phone: (619) 440-6977 Affiliation Type Desc: Legal Owner Entity Name: FLIGHT SUITS Entity Title: Not reported Affiliation Address: 1900 WELD BLVD #140 Affiliation City: EL CAJON Affiliation State: CA United States Affiliation Country: Affiliation Zip: 92020 Affiliation Phone: (619) 440-4618 Affiliation Type Desc: Parent Corporation **GIBSON & BARNES** Entity Name: Entity Title: Not reported Affiliation Address: Not reported Affiliation Citv: Not reported Affiliation State: Not reported Affiliation Country: Not reported Not reported Affiliation Zip: Affiliation Phone: Not reported Affiliation Type Desc: Property Owner Entity Name: SILVERGATE FINANCIAL, INC. Entity Title: Not reported Affiliation Address: 2505 CONGRESS ST #100 Affiliation City: SAN DIEGO Affiliation State: CA United States Affiliation Country: Affiliation Zip: 92110 Affiliation Phone: (619) 398-8826 Affiliation Type Desc: **CUPA** District San Diego County Env Health Entity Name: Entity Title: Not reported Affiliation Address: PO Box 129261 Affiliation City: San Diego Affiliation State: CA Affiliation Country: Not reported 92112-9261 Affiliation Zip: Affiliation Phone: (858) 505-6880 Affiliation Type Desc: **Document Preparer** Entity Name: THOMAS J. CHARPENTIER Entity Title: Not reported Affiliation Address: Not reported Affiliation City: Not reported Affiliation State: Not reported Affiliation Country: Not reported Affiliation Zip: Not reported Affiliation Phone: Not reported

Database(s)

EDR ID Number EPA ID Number

#### BUCK KNIVES INC. (Continued)

Affiliation Type Desc: **Environmental Contact** Entity Name: Aaron Longbrake Entity Title: Not reported Affiliation Address: 1900 WELD BLVD Affiliation City: EL CAJON Affiliation State: CA Affiliation Country: Not reported Affiliation Zip: 92020 Affiliation Phone: Not reported BUCK KNIVES INC Name: 1900 WELD BLVD. Address: City,State,Zip: EL CAJON, CA 92020-1099 Site ID: 455890 CERS ID: 110000844258 **CERS** Description: US EPA Air Emission Inventory System (EIS) Affiliation: Affiliation Type Desc: **Environmental Contact** Entity Name: PHIL DUCKETT Entity Title: Not reported Affiliation Address: Not reported Affiliation City: Not reported Affiliation State: Not reported Affiliation Country: Not reported Affiliation Zip: Not reported Affiliation Phone: Not reported Public Contact Affiliation Type Desc: PHIL DUCKETT Entity Name: Entity Title: Not reported Affiliation Address: Not reported Affiliation City: Not reported Affiliation State: Not reported Affiliation Country: Not reported Affiliation Zip: Not reported Affiliation Phone: Not reported

A2 ENE < 1/8 0.052 mi.	FLIGHT SUITS DBA GIBSON & 1900 WELD BLVD EL CAJON, CA 92020	BARNES	RCRA NonGen / NLR	1024813707 CAL000305362
275 ft.	Site 2 of 2 in cluster A			
Relative: Lower	RCRA NonGen / NLR: Date form received by ager	ncv: 2006-04-10 00:00:00.0		
Actual: 419 ft.	Facility name: Facility address:	FLIGHT SUITS DBA GIBSON & BARNES 1900 WELD BLVD EL CAJON, CA 92020-1065		
	EPA ID: Mailing address:	CAL000305362 1900 WELD BLVD #140 EL CAJON, CA 92020-0503		
	Contact: Contact address:	TOM CHARPENTIER 1900 WELD BLVD #140 EL CAJON, CA 92020-0503		
	Contact country:	Not reported		

Database(s) EPA

EDR ID Number EPA ID Number

Contact telephone:	619-440-6977
Contact email:	TOM@GIBSON-BARNES.COM
EPA Region:	09
Classification:	Non-Generator
Description:	Handler: Non-Generators do not presently generate hazardous waste
Owner/Operator Summary:	
Owner/operator name:	FLIGHT SUITS
Owner/operator address:	1900 WELD BLVD #140
<b>o</b> /	EL CAJON, CA 92020
Owner/operator country:	Not reported
Owner/operator telephone:	619-440-2700
Owner/operator email:	Not reported
Owner/operator fax:	Not reported
Owner/operator extension:	Not reported
Legal status:	Other Owner
Owner/Operator Type:	
Owner/Op start date: Owner/Op end date:	Not reported Not reported
Oursen/ourseter reserve	
Owner/operator name:	
Owner/operator address:	1900 WELD BLVD #140 EL CAJON, CA 92020
Owner/operator country:	Not reported
Owner/operator telephone:	619-440-6977
Owner/operator email:	Not reported
Owner/operator fax:	Not reported
Owner/operator extension:	Not reported
Legal status:	Other
Owner/Operator Type:	Operator
Owner/Op start date:	Not reported
Owner/Op end date:	Not reported
Handler Activities Summary:	
U.S. importer of hazardous w	vaste: No
Mixed waste (haz. and radioa	
Recycler of hazardous waste	
Transporter of hazardous wa	ste: No
Treater, storer or disposer of	HW: No
Underground injection activity	y: No
On-site burner exemption:	No
Furnace exemption:	No
Used oil fuel burner:	No
Used oil processor:	No
User oil refiner:	No
Used oil fuel marketer to burr	
Used oil Specification market	
Used oil transfer facility:	No
Used oil transporter:	No
Violation Status:	No violations found

Database(s)

B3 ESE < 1/8 0.107 mi. 567 ft.	SD CNTY FLEET SERVICE 1875 WELD BLVD EL CAJON, CA 92020 Site 1 of 8 in cluster B	San Diego Co. HMMD S123406617 CERS HAZ WASTE N/A CERS TANKS CERS
Relative: Higher Actual: 426 ft.	HMMD SAN DIEGO: Name: Address: City,State,Zip: Permit Number: Business Type: EPA Id Number: APN: Last HMMD Inspection: Facility Telephone: Permit Status: Permit Expiration: Date Last Updated: Facility Owner: Facility Owner: Facility Mailing Address: Facility Mailing City: Facility Mailing State: Facility Mailing State: Facility Mailing Zip: UST Owner: Handle Regulated Hazmat: Own Or Operate UST: Subject To APSA: Generate Haz Waste: Treat Haz Waste: Cenerate Medical Waste:	SD CNTY FLEET SERVICE 1875 WELD BLVD EL CAJON, CA 92020 Not reported CAD981695034 Not reported 619-956-4701 Permit Renewed Not reported 02/25/2020 Not reported 5560 Overland Ave. 4th Floor, Suite 410, San Diego, CA 92123 Not reported Not reported
	Record ID: Permit Status: Active Permit: Facility Id Number: Program Element: Inspection Type: Inspection Number: Return To Compliance Date: Nov: Violation Classification: Underground Storage Tank Id: Container/Tank Id: Last Update: Inspection Date: Violation Code:	DEH2002-HUPFP-104831 Permit Renewed Y 37-000-104831 Hazardous Materials Release Response Plans Routine 5846889 2018-04-25T00:00:00.000 No Class II Not reported Not reported Not reported 2020-02-25T00:00:00.000 2018-03-08T12:00:00.000 1010008 HMBP not certified annually as complete and accurate in CERS. HSC 25508(a)(1)(A), 25508.2, 19 CCR 2654(b)
	Record ID: Permit Status: Active Permit: Facility Id Number: Program Element: Inspection Type: Inspection Number: Return To Compliance Date: Nov: Violation Classification:	DEH2002-HUPFP-104831 Permit Renewed Y 37-000-104831 Aboveground Petroleum Storage Act Routine 5846889 2018-04-25T00:00:00.000 No Minor

Database(s) E

EDR ID Number EPA ID Number

## SD CNTY FLEET SERVICE (Continued)

Underground Storage Tank Id: Container/Tank Id: Last Update: Inspection Date: Violation Code:	Not reported Not reported 2020-02-25T00:00:00.000 2018-03-08T12:00:00.000 4010032 Failed to submit a tank facility statement or update/certify Business Plan annually. HSC 25270.6(a)(1) or (a)(2)
Record ID: Permit Status: Active Permit: Facility Id Number: Program Element: Inspection Type: Inspection Number: Return To Compliance Date: Nov: Violation Classification: Underground Storage Tank Id: Container/Tank Id: Last Update: Inspection Date: Violation Code:	DEH2002-HUPFP-104831 Permit Renewed Y 37-000-104831 Underground Storage Tank Routine 6107811 2019-04-26T00:00:00.000 No Not reported 18590 Not reported 2020-02-25T00:00:00.000 2060020 (TCR 9a) Failure to meet one or more of the following requirements: Install or maintain a liquid-tight spill container. Have a minimum capacity of 5 gallons. Have a functional drain valve or other method for the removal of liquid from the spill container. Be resistant to galvanic corrosion. Perform a tightness test at installation, every 12 months thereafter, or within 30 days after a repair to the spill container, tested using applicable manufacturer guidelines, industry codes, engineering standards, or a method approved by a professional engineer. Tested by a certified UST service technician. Maintain records of spill containent testing for 36 months. 23 CCR 2635(b), 2637.1(a-c), 2665(a-b), 2712(b)(1)(F); HSC 25284.2
UST DTL: Record ID: Permit Status: Active Permit: Facility Id Number: Facility Type (Ust Facility): Tank Owner Name: Tankid: Tank Status: Date Ust Permanently Closed: Tank Use: Piping System Type: Last Updated: Tank Capacityin Gallons: Tank Contents: Type Of Tank:	DEH2002-HUPFP-104831 Permit Renewed Y 37-000-104831 Motor Vehicle Fueling County of San Diego 18590 Active Not reported Motor Vehicle Fueling Pressure 2020-02-25T02:34:27.000 12000 Regular Unleaded Double Wall
Waste and Materials: Record ID: Permit Status: Active Permit: Child Record Id:	DEH2002-HUPFP-104831 Permit Renewed Y DEH2019-HWAST-0183382

Database(s)

EDR ID Number EPA ID Number

#### SD CNTY FLEET SERVICE (Continued)

Trade Secret: Ν Not reported Hazardous Material Type: Last Updated: 2019-10-02T07:49:22.000 Chemical Name: WASTE OIL (MIXED) Common Name: WASTE OIL (MIXED) Case Number: Not reported DEH2002-HUPFP-104831 Record ID: Permit Status: Permit Renewed Active Permit: Y DEH2018-HCHEM-0181632 Child Record Id: Trade Secret: Ν Hazardous Material Type: Pure Last Updated: 2019-01-04T01:10:52.000 OILS, LUBRICATING Chemical Name: Common Name: OILS, LUBRICATING Case Number: 8002-05-9 DEH2002-HUPFP-104831 Record ID: Permit Renewed Permit Status: Active Permit: Y Child Record Id: DEH2018-HCHEM-0181633 Trade Secret: Ν Hazardous Material Type: Pure 2019-01-04T01:10:52.000 Last Updated: Chemical Name: UNLEADED GASOLINE Common Name: UNLEADED GASOLINE Case Number: 8006-61-9 DEH2002-HUPFP-104831 Record ID: Permit Status: Permit Renewed Active Permit: Child Record Id: DEH2018-HCHEM-0181634 Trade Secret: Ν Hazardous Material Type: Pure 2019-01-04T01:10:52.000 Last Updated: **DIESEL FUEL - EMERGENCY GENERATOR** Chemical Name: Common Name: **DIESEL FUEL - EMERGENCY GENERATOR** Case Number: 68476-34-6 DEH2002-HUPFP-104831 Record ID: Permit Status: Permit Renewed Active Permit: Υ DEH2018-HWAST-0156015 Child Record Id: Trade Secret: Ν Hazardous Material Type: Not reported Last Updated: 2019-01-04T01:10:53.000 WASTE OIL (MIXED) Chemical Name: WASTE OIL (MIXED) Common Name: Case Number: Not reported Record ID: DEH2002-HUPFP-104831 Permit Status: Permit Renewed Active Permit: Child Record Id: DEH2018-HWAST-0156016 Trade Secret: Ν Hazardous Material Type: Not reported

Database(s)

EDR ID Number **EPA ID Number** 

#### SD CNTY FLEET SERVICE (Continued)

Last Updated: 2019-01-04T01:10:53.000 ETHYLENE GLYCOL Chemical Name: WASTE ANTIFREEZE Common Name: Case Number: Not reported DEH2002-HUPFP-104831 Record ID: Permit Status: Permit Renewed Active Permit: Υ Child Record Id: DEH2018-HWAST-0156017 Trade Secret: Ν Hazardous Material Type: Not reported Last Updated: 2019-01-04T01:10:53.000 PARTS WASHER WASTE Chemical Name: Common Name: PARTS WASHER WASTE Case Number: Not reported Record ID: DEH2002-HUPFP-104831 Permit Status: Permit Renewed Active Permit: Υ DEH2018-HWAST-0156018 Child Record Id: Trade Secret: Ν Hazardous Material Type: Not reported Last Updated: 2019-01-04T01:10:53.000 Chemical Name: ABSORBENT Common Name: ABSORBENT Case Number: Not reported Record ID: DEH2002-HUPFP-104831 Permit Status: Permit Renewed Active Permit: Υ Child Record Id: DEH2018-HWAST-0156019 Trade Secret: Ν Hazardous Material Type: Not reported 2019-01-04T01:10:53.000 Last Updated: Chemical Name: Non Metal Oil Filters Common Name: Paper Oil Filters Case Number: Not reported Record ID: DEH2002-HUPFP-104831 Permit Status: Permit Renewed Active Permit: Υ Child Record Id: DEH2019-HCHEM-0211196 Trade Secret: Ν Hazardous Material Type: Pure 2019-10-02T07:49:22.000 Last Updated: OILS, LUBRICATING Chemical Name: Common Name: OILS, LUBRICATING Case Number: 8002-05-9 Record ID: DEH2002-HUPFP-104831 Permit Status: Permit Renewed Active Permit: DEH2019-HCHEM-0211197 Child Record Id: Trade Secret: Ν Hazardous Material Type: Pure 2019-10-02T07:49:22.000 Last Updated: Chemical Name: UNLEADED GASOLINE

Database(s)

EDR ID Number EPA ID Number

#### SD CNTY FLEET SERVICE (Continued)

Common Name: UNLEADED GASOLINE 8006-61-9 Case Number: Record ID: DEH2002-HUPFP-104831 Permit Status: Permit Renewed Active Permit: Y Child Record Id: DEH2019-HCHEM-0211198 Trade Secret: Ν Hazardous Material Type: Pure Last Updated: 2019-10-02T07:49:22.000 Chemical Name: **DIESEL FUEL - EMERGENCY GENERATOR** Common Name: **DIESEL FUEL - EMERGENCY GENERATOR** Case Number: 68476-34-6 DEH2002-HUPFP-104831 Record ID: Permit Status: Permit Renewed Active Permit: Y DEH2019-HWAST-0183383 Child Record Id: Trade Secret: Ν Hazardous Material Type: Not reported 2019-10-02T07:49:22.000 Last Updated: ETHYLENE GLYCOL Chemical Name: Common Name: WASTE ANTIFREEZE Case Number: Not reported Record ID: DEH2002-HUPFP-104831 Permit Status: Permit Renewed Active Permit: Υ DEH2019-HWAST-0183384 Child Record Id: Trade Secret: Ν Hazardous Material Type: Not reported Last Updated: 2019-10-02T07:49:22.000 Chemical Name: PARTS WASHER WASTE Common Name: PARTS WASHER WASTE Not reported Case Number: Record ID: DEH2002-HUPFP-104831 Permit Status: Permit Renewed Active Permit: Υ DEH2019-HWAST-0183385 Child Record Id: Trade Secret: Ν Hazardous Material Type: Not reported Last Updated: 2019-10-02T07:49:22.000 ABSORBENT Chemical Name: Common Name: ABSORBENT Case Number: Not reported DEH2002-HUPFP-104831 Record ID: Permit Status: Permit Renewed Active Permit: Υ Child Record Id: DEH2019-HWAST-0183386 Trade Secret: Ν Hazardous Material Type: Not reported Last Updated: 2019-10-02T07:49:22.000 Non Metal Oil Filters Chemical Name: Common Name: Paper Oil Filters Case Number: Not reported

Database(s)

EDR ID Number EPA ID Number

## SD CNTY FLEET SERVICE (Continued)

CNIY FLEET SERVICE (Continu	ued)
Record ID: Permit Status:	DEH2002-HUPFP-104831 Permit Renewed
Active Permit: Child Record Id:	Y DEH2019-HWAST-0208385
Trade Secret:	N
Hazardous Material Type:	Not reported
Last Updated:	2020-02-25T02:34:27.000
Chemical Name:	ABSORBENT
Common Name:	ABSORBENT
Case Number:	Not reported
Record ID:	DEH2002-HUPFP-104831
Permit Status:	Permit Renewed
Active Permit:	Y
Child Record Id:	DEH2019-HWAST-0208386 N
Trade Secret: Hazardous Material Type:	
Last Updated:	Not reported 2020-02-25T02:34:27.000
Chemical Name:	Non Metal Oil Filters
Common Name:	Paper Oil Filters
Case Number:	Not reported
Descende	
Record ID: Permit Status:	DEH2002-HUPFP-104831 Permit Renewed
Active Permit:	Y
Child Record Id:	DEH2017-HCHEM-0131868
Trade Secret:	N
Hazardous Material Type:	Pure
Last Updated:	2018-04-10T10:36:32.000
Chemical Name:	OILS, LUBRICATING
Common Name:	OILS, LUBRICATING
Case Number:	8002-05-9
Record ID:	DEH2002-HUPFP-104831
Permit Status:	Permit Renewed
Active Permit:	
Child Record Id: Trade Secret:	DEH2017-HCHEM-0131869 N
Hazardous Material Type:	Pure
Last Updated:	2018-04-10T10:36:32.000
Chemical Name:	UNLEADED GASOLINE
Common Name:	UNLEADED GASOLINE
Case Number:	8006-61-9
Record ID:	DEH2002-HUPFP-104831
Permit Status:	Permit Renewed
Active Permit:	Y
Child Record Id:	DEH2017-HCHEM-0131870
Trade Secret: Hazardous Material Type:	N Pure
Last Updated:	2018-04-10T10:36:32.000
Chemical Name:	DIESEL FUEL - EMERGENCY GENERATOR
Common Name:	DIESEL FUEL - EMERGENCY GENERATOR
Case Number:	68476-34-6
Record ID:	DEH2002-HUPFP-104831
Permit Status:	Permit Renewed

Database(s)

EDR ID Number EPA ID Number

#### SD CNTY FLEET SERVICE (Continued)

Active Permit: DEH2017-HWAST-0110348 Child Record Id: Trade Secret: Ν Hazardous Material Type: Not reported Last Updated: 2018-04-10T10:36:32.000 WASTE OIL (MIXED) Chemical Name: WASTE OIL (MIXED) Common Name: Case Number: Not reported Record ID: DEH2002-HUPFP-104831 Permit Status: Permit Renewed Active Permit: Y Child Record Id: DEH2017-HWAST-0110350 Trade Secret: Ν Hazardous Material Type: Not reported 2018-04-10T10:36:32.000 Last Updated: Chemical Name: PARTS WASHER WASTE PARTS WASHER WASTE Common Name: Case Number: Not reported Record ID: DEH2002-HUPFP-104831 Permit Status: Permit Renewed Active Permit: Υ Child Record Id: DEH2017-HWAST-0110351 Trade Secret: Ν Hazardous Material Type: Not reported 2018-04-10T10:36:32.000 Last Updated: Chemical Name: ABSORBENT Common Name: ABSORBENT Case Number: Not reported Record ID: DEH2002-HUPFP-104831 Permit Status: Permit Renewed Active Permit: DEH2017-HWAST-0110349 Child Record Id: Trade Secret: Ν Hazardous Material Type: Not reported Last Updated: 2018-04-10T10:36:32.000 ETHYLENE GLYCOL Chemical Name: Common Name: WASTE ANTIFREEZE Case Number: Not reported Record ID: DEH2002-HUPFP-104831 Permit Status: Permit Renewed Active Permit: Υ DEH2019-HCHEM-0236949 Child Record Id: Trade Secret: Ν Hazardous Material Type: Pure Last Updated: 2020-02-25T02:34:27.000 Chemical Name: **OILS. LUBRICATING** OILS, LUBRICATING Common Name: Case Number: 8002-05-9 Record ID: DEH2002-HUPFP-104831 Permit Status: Permit Renewed Active Permit: Υ Child Record Id: DEH2019-HCHEM-0236950

Database(s)

EDR ID Number EPA ID Number

#### SD CNTY FLEET SERVICE (Continued)

Trade Secret: Ν Hazardous Material Type: Pure Last Updated: 2020-02-25T02:34:27.000 Chemical Name: UNLEADED GASOLINE Common Name: UNLEADED GASOLINE Case Number: 8006-61-9 DEH2002-HUPFP-104831 Record ID: Permit Status: Permit Renewed Active Permit: Y DEH2019-HCHEM-0236951 Child Record Id: Trade Secret: Ν Hazardous Material Type: Pure Last Updated: 2020-02-25T02:34:27.000 Chemical Name: **DIESEL FUEL - EMERGENCY GENERATOR** Common Name: **DIESEL FUEL - EMERGENCY GENERATOR** Case Number: 68476-34-6 DEH2002-HUPFP-104831 Record ID: Permit Renewed Permit Status: Active Permit: Y Child Record Id: DEH2019-HWAST-0208382 Trade Secret: Ν Hazardous Material Type: Not reported 2020-02-25T02:34:27.000 Last Updated: Chemical Name: WASTE OIL (MIXED) Common Name: WASTE OIL (MIXED) Case Number: Not reported DEH2002-HUPFP-104831 Record ID: Permit Status: Permit Renewed Active Permit: Child Record Id: DEH2019-HWAST-0208383 Trade Secret: Ν Hazardous Material Type: Not reported 2020-02-25T02:34:27.000 Last Updated: Chemical Name: ETHYLENE GLYCOL Common Name: WASTE ANTIFREEZE Case Number: Not reported DEH2002-HUPFP-104831 Record ID: Permit Status: Permit Renewed Active Permit: Υ DEH2019-HWAST-0208384 Child Record Id: Trade Secret: Ν Hazardous Material Type: Not reported Last Updated: 2020-02-25T02:34:27.000 PARTS WASHER WASTE Chemical Name: Common Name: PARTS WASHER WASTE Case Number: Not reported

CERS HAZ WASTE:

Name: Address: City,State,Zip: Site ID: SD CNTY FLEET SERVICE 1875 WELD BLVD EL CAJON, CA 92020 151898

Database(s)

EDR ID Number EPA ID Number

#### SD CNTY FLEET SERVICE (Continued)

CERS ID: 10365367 **CERS** Description: Hazardous Waste Generator CERS TANKS: Name: SD CNTY FLEET SERVICE 1875 WELD BLVD Address: City,State,Zip: EL CAJON, CA 92020 151898 Site ID: CERS ID: 10365367 **CERS** Description: Aboveground Petroleum Storage SD CNTY FLEET SERVICE Name: 1875 WELD BLVD Address: City,State,Zip: EL CAJON, CA 92020 Site ID: 151898 CERS ID: 10365367 **CERS** Description: **Underground Storage Tank** CERS: Name: SD CNTY FLEET SERVICE Address: 1875 WELD BLVD City,State,Zip: EL CAJON. CA 92020 Site ID: 151898 CERS ID: 10365367 **CERS** Description: **Chemical Storage Facilities** Violations: Site ID: 151898 Site Name: SD CNTY FLEET SERVICE 03-08-2018 Violation Date: HSC 6.67 25270.6(a)(1), 25270.6(a)(2) - California Health and Safety Citation: Code, Chapter 6.67, Section(s) 25270.6(a)(1), 25270.6(a)(2) Violation Description: Failure to submit a tank facility statement on or before January 1 annually unless a current Business Plan has been submitted. Returned to compliance on 04/25/2018. Violation Notes: Violation Division: San Diego County Department of Env Health Violation Program: APSA CERS Violation Source: Site ID: 151898 Site Name: SD CNTY FLEET SERVICE Violation Date: 03-08-2018 Citation: HSC 6.95 25508.2 - California Health and Safety Code, Chapter 6.95, Section(s) 25508.2 Failure to annually review and electronically certify that the Violation Description: business plan is complete and accurate on or before the annual due date. Returned to compliance on 04/25/2018. Violation Notes: San Diego County Department of Env Health Violation Division: Violation Program: HMRRP Violation Source: CERS Site ID: 151898 SD CNTY FLEET SERVICE Site Name: Violation Date: 03-26-2019 Citation: HSC 6.7 25284.2 - California Health and Safety Code, Chapter 6.7, Section(s) 25284.2

EDR ID Number Database(s) EPA ID Number

## SD CNTY FLEET SERVICE (Continued)

Violation Description: Violation Notes:	"Failure to meet one or more of the following requirements: Install or maintain a liquid-tight spill container. Have a minimum capacity of five gallons. Have a functional drain valve or other method for the removal of liquid from the spill container. Be resistant to galvanic corrosion. Perform a tightness test at installation, every 12 months thereafter, or within 30 days after a repair to the spill container. Tested using applicable manufacturer guidelines, industry codes, engineering standards, or a method approved by a professional engineer. Tested by a certified UST service technician. Maintain records of spill containment testing for 36 months." Returned to compliance on 04/26/2019. Inspection Sequence ID:6107811;Tank ID:18590;Violation Description:(TCR 9a) Failure to meet one or more of the following requirements: Install or maintain a liquid-tight spill container. Have a minimum capacity of 5 gallons. Have a functional drain valve or other method for the removal of liquid from the spill container. Be resistant to galvanic corrosion. Perform a tightness test at installation, every 12 months thereafter, or within 30 days after a repair to the spill container, tested using applicable manufacturer guidelines, industry codes, engineering standards, or a method approved by a professional engineer. Tested by a certified UST service technician. Maintain records of spill containment testing for 36 months. 23 CCR 2635(b), 2637.1(a-c),
Violation Division: Violation Program: Violation Source:	2665(a-b), 2712(b)(1)(F); HSC 25284.2 San Diego County Department of Env Health UST CERS
Evaluation: Eval General Type: Eval Date: Violations Found: Eval Type: Eval Notes: Eval Division: Eval Program: Eval Source:	Compliance Evaluation Inspection 03-10-2016 No Routine done by local agency Inspector: Garcia Grissel Inspection ID:5399387 San Diego County Department of Env Health HMRRP CERS
Eval General Type:	Compliance Evaluation Inspection
Eval Date:	03-10-2016
Violations Found:	No
Eval Type:	Routine done by local agency
Eval Notes:	Inspector: Garcia Grissel Inspection ID:5399387
Eval Division:	San Diego County Department of Env Health
Eval Program:	HW
Eval Source:	CERS
Eval General Type:	Compliance Evaluation Inspection
Eval Date:	03-11-2014
Violations Found:	No
Eval Type:	Routine done by local agency
Eval Notes:	Inspector: Kasprovich Christina Inspection ID:4835540
Eval Division:	San Diego County Department of Env Health
Eval Program:	HMRRP
Eval Source:	CERS
Eval General Type:	Compliance Evaluation Inspection
Eval Date:	03-11-2014

Routine done by local agency

No

Database(s)

EDR ID Number EPA ID Number

#### SD CNTY FLEET SERVICE (Continued)

Violations Found:

Eval Type:

n ID:4835540 alth

Eval Notes: Inspector: Kasprovich Christina Inspection ID:4835540 Eval Division: San Diego County Department of Env Health Eval Program: HW CERS Eval Source: Eval General Type: **Compliance Evaluation Inspection** 03-08-2018 Eval Date: Violations Found: No Eval Type: Routine done by local agency Inspector: Delino Faith Inspection ID:5846889 **Eval Notes:** Eval Division: San Diego County Department of Env Health Eval Program: НW Eval Source: CERS Eval General Type: **Compliance Evaluation Inspection** Eval Date: 03-08-2018 Violations Found: No Routine done by local agency Eval Type: Eval Notes: Inspector: Delino Faith Inspection ID:5846889 Eval Division: San Diego County Department of Env Health Eval Program: UST Eval Source: CERS Eval General Type: **Compliance Evaluation Inspection** Eval Date: 03-08-2018 Violations Found: Yes Eval Type: Routine done by local agency **Eval Notes:** Inspector: Delino Faith Inspection ID:5846889 Eval Division: San Diego County Department of Env Health Eval Program: APSA **Eval Source:** CERS **Compliance Evaluation Inspection** Eval General Type: 03-10-2016 Eval Date: Violations Found: No Eval Type: Routine done by local agency Inspector: Garcia Grissel Inspection ID:5399387 **Eval Notes:** Eval Division: San Diego County Department of Env Health Eval Program: UST Eval Source: CERS Eval General Type: **Compliance Evaluation Inspection** 03-11-2015 Eval Date: Violations Found: No Eval Type: Routine done by local agency **Eval Notes:** Inspector: Archer Veronica Inspection ID:5071624 Eval Division: San Diego County Department of Env Health UST Eval Program: **Eval Source:** CERS Eval General Type: **Compliance Evaluation Inspection** Eval Date: 03-26-2019 Violations Found: Yes Routine done by local agency Eval Type: Eval Notes: Inspector: Delino Faith Inspection ID:6107811

Database(s)

EDR ID Number EPA ID Number

# SD CNTY FLEET SERVICE (Continued)

D CNTY FLEET SERVICE (Continued	
Eval Division:	San Diego County Department of Env Health
Eval Program:	UST
Eval Source:	CERS
Eval General Type:	Compliance Evaluation Inspection
Eval Date:	03-10-2016
Violations Found:	No
Eval Type:	Routine done by local agency
Eval Notes:	Inspector: Garcia Grissel Inspection ID:5399387
Eval Division:	San Diego County Department of Env Health
Eval Program:	APSA
Eval Source:	CERS
Eval General Type:	Compliance Evaluation Inspection
Eval Date:	03-10-2017
Violations Found:	No
Eval Type:	Routine done by local agency
Eval Notes:	Inspector: Herrera Zoraida Inspection ID:5605891
Eval Division:	San Diego County Department of Env Health
Eval Program:	UST
Eval Source:	CERS
Eval General Type:	Compliance Evaluation Inspection
Eval Date:	03-11-2014
Violations Found:	No
Eval Type:	Routine done by local agency
Eval Notes:	Inspector: Kasprovich Christina Inspection ID:4835540
Eval Division:	San Diego County Department of Env Health
Eval Program:	UST
Eval Source:	CERS
Eval General Type:	Compliance Evaluation Inspection
Eval Date:	03-17-2020
Violations Found:	No
Eval Type:	Routine done by local agency
Eval Notes:	Inspector: Delino Faith Inspection ID:6392346
Eval Division:	San Diego County Department of Env Health
Eval Program:	UST
Eval Source:	CERS
Eval General Type:	Compliance Evaluation Inspection
Eval Date:	03-08-2018
Violations Found:	Yes
Eval Type:	Routine done by local agency
Eval Notes:	Inspector: Delino Faith Inspection ID:5846889
Eval Division:	San Diego County Department of Env Health
Eval Program:	HMRRP
Eval Source:	CERS
Coordinates: Site ID: Facility Name: Env Int Type Code: Program ID: Coord Name: Ref Point Type Desc: Latitude:	151898 SD CNTY FLEET SERVICE HWG 10365367 Not reported Center of a facility or station. 32.826200

# MAP FINDINGS

Database(s)

EDR ID Number EPA ID Number

D CNTY FLEET SERVICE (Continu	ued)
Longitude:	-116.987660
Affiliation:	
Affiliation Type Desc:	Facility Mailing Address
Entity Name:	Mailing Address
Entity Title:	Not reported
Affiliation Address:	1875 Weld Boulevard
Affiliation City:	El Cajon
Affiliation State:	CA
Affiliation Country:	Not reported
Affiliation Zip:	92020
Affiliation Phone:	Not reported
Affiliation Type Desc:	Parent Corporation
Entity Name:	DGS FLEET/PARKS
Entity Title:	Not reported
Affiliation Address:	Not reported
Affiliation City:	Not reported
Affiliation State:	Not reported
Affiliation Country:	Not reported
Affiliation Zip:	Not reported
Affiliation Phone:	Not reported
Affiliation Type Desc:	Environmental Contact
Entity Name:	JAMES CLARK
Entity Title:	Not reported
Affiliation Address:	5560 Overland Ave. 4th Floor, Suite 410
Affiliation City:	San Diego
Affiliation State:	CA
Affiliation Country:	Not reported
Affiliation Zip:	92123
Affiliation Phone:	Not reported
Affiliation Type Desc:	UST Permit Applicant
Entity Name:	ATTN: GORDON MARTINEZ
Entity Title:	FUEL SPECIALIST
Affiliation Address:	Not reported
Affiliation City:	Not reported
Affiliation State:	Not reported
Affiliation Country:	Not reported
Affiliation Zip:	Not reported
Affiliation Phone:	(858) 495-5443
Affiliation Type Desc:	UST Property Owner Name
Entity Name:	COUNTY OF SAN DIEGO
Entity Title:	Not reported
Affiliation Address:	1875 Weld Blvd
Affiliation City:	El Cajon
Affiliation State:	CA
Affiliation Country:	United States
Affiliation Zip:	00000
Affiliation Phone:	(858) 694-2876
Affiliation Type Desc:	CUPA District
Entity Name:	San Diego County Env Health
Entity Title:	Not reported
Affiliation Address:	PO Box 129261

## SD CN

Database(s)

EDR ID Number EPA ID Number

#### SD CNTY FLEET SERVICE (Continued)

Affiliation City: San Diego Affiliation State: CA Affiliation Country: Not reported Affiliation Zip: 92112-9261 Affiliation Phone: (858) 505-6880 **Document Preparer** Affiliation Type Desc: MARK MIDDLESTEAD Entity Name: Entity Title: Not reported Affiliation Address: Not reported Affiliation City: Not reported Affiliation State: Not reported Affiliation Country: Not reported Affiliation Zip: Not reported Affiliation Phone: Not reported Affiliation Type Desc: Identification Signer Entity Name: **Robert Frank** Entity Title: Safety Coordinator Affiliation Address: Not reported Affiliation City: Not reported Affiliation State: Not reported Affiliation Country: Not reported Affiliation Zip: Not reported Affiliation Phone: Not reported Affiliation Type Desc: Operator Entity Name: county of san diego Entity Title: Not reported Affiliation Address: Not reported Affiliation City: Not reported Affiliation State: Not reported Affiliation Country: Not reported Affiliation Zip: Not reported (619) 956-4701 Affiliation Phone: Affiliation Type Desc: Legal Owner Entity Name: county of san diego Entity Title: Not reported Affiliation Address: 5560 Overland Ave. 4th Floor, Suite 410 Affiliation City: San Diego Affiliation State: CA Affiliation Country: **United States** Affiliation Zip: 92123 Affiliation Phone: (858) 694-3610 Affiliation Type Desc: **UST Tank Operator** Entity Name: county of san diego Entity Title: Not reported Affiliation Address: 5560 Overland Ave., 4th Floor, Suite 210 Affiliation City: SAN DIEGO Affiliation State: CA Affiliation Country: **United States** Affiliation Zip: 92123 Affiliation Phone: (858) 495-5443 Affiliation Type Desc: UST Tank Owner

MAP FINDINGS

Database(s)

	SD CNTY FLEET SERV	ICE (Continued)		S123406617
	Entity Name: Entity Title: Affiliation Address: Affiliation City: Affiliation State: Affiliation Country: Affiliation Zip: Affiliation Phone:	county of san diego Not reported 1875 Weld Blvd El Cajon CA United States 92020 (858) 694-2876		
B4 ESE < 1/8 0.107 mi. 567 ft.	SD CNTY FLEET SERV 1875 WELD BLVD EL CAJON, CA 92020 Site 2 of 8 in cluster B	ICE	UST	U004273997 N/A
Relative:	UST:			
Higher	Name:	SD CNTY FLEET SERVICE		
Actual:	Address:	1875 WELD BLVD EL CAJON, CA 92020		
426 ft.	City,State,Zip: Facility ID:	37-000-104831		
	Permitting Agency:			
	Latitude: Longitude:	32.8262 -116.98766		
B5	COUNTY OF SAN DIEG	O- PARKS AND REC OPERATIONS CTR	LUST	S103472078
B5 ESE 1/8-1/4 0.156 mi. 822 ft. Relative: Lower Actual: 412 ft.	COUNTY OF SAN DIEG 1840 WELD BLVD EL CAJON, CA 92020 Site 3 of 8 in cluster B LUST REG 9: Region: Status:	SAN DIEGO SWE		S103472078 N/A
ESE 1/8-1/4 0.156 mi. 822 ft. Relative: Lower Actual:	1840 WELD BLVD EL CAJON, CA 92020 Site 3 of 8 in cluster B LUST REG 9: Region: Status: Case Number:	9 Preliminary site assessment workplan submitted 9UT3732	CO. SAM EPS UST HIST UST Cortese HAZNET CERS	
ESE 1/8-1/4 0.156 mi. 822 ft. Relative: Lower Actual:	1840 WELD BLVD EL CAJON, CA 92020 Site 3 of 8 in cluster B LUST REG 9: Region: Status: Case Number: Local Case:	9 Preliminary site assessment workplan submitted	CO. SAM EPS UST HIST UST Cortese HAZNET CERS	
ESE 1/8-1/4 0.156 mi. 822 ft. Relative: Lower Actual:	1840 WELD BLVD EL CAJON, CA 92020 Site 3 of 8 in cluster B LUST REG 9: Region: Status: Case Number: Local Case: Substance: Qty Leaked:	9 Preliminary site assessment workplan submitted 9UT3732 H04831-001 Unleaded Gasoline 0	CO. SAM EPS UST HIST UST Cortese HAZNET CERS	
ESE 1/8-1/4 0.156 mi. 822 ft. Relative: Lower Actual:	1840 WELD BLVD EL CAJON, CA 92020 Site 3 of 8 in cluster B LUST REG 9: Region: Status: Case Number: Local Case: Substance: Qty Leaked: Abate Method:	9 Preliminary site assessment workplan submitted 9UT3732 H04831-001 Unleaded Gasoline 0 Not reported	CO. SAM EPS UST HIST UST Cortese HAZNET CERS	
ESE 1/8-1/4 0.156 mi. 822 ft. Relative: Lower Actual:	1840 WELD BLVD EL CAJON, CA 92020 Site 3 of 8 in cluster B LUST REG 9: Region: Status: Case Number: Local Case: Substance: Qty Leaked: Abate Method: Local Agency: How Found:	9 Preliminary site assessment workplan submitted 9UT3732 H04831-001 Unleaded Gasoline 0 Not reported San Diego Tank Closure	CO. SAM EPS UST HIST UST Cortese HAZNET CERS	
ESE 1/8-1/4 0.156 mi. 822 ft. Relative: Lower Actual:	1840 WELD BLVD EL CAJON, CA 92020 Site 3 of 8 in cluster B LUST REG 9: Region: Status: Case Number: Local Case: Substance: Qty Leaked: Abate Method: Local Agency: How Found: How Stopped:	9 Preliminary site assessment workplan submitted 9UT3732 H04831-001 Unleaded Gasoline 0 Not reported San Diego Tank Closure Close Tank	CO. SAM EPS UST HIST UST Cortese HAZNET CERS	
ESE 1/8-1/4 0.156 mi. 822 ft. Relative: Lower Actual:	1840 WELD BLVD EL CAJON, CA 92020 Site 3 of 8 in cluster B LUST REG 9: Region: Status: Case Number: Local Case: Substance: Qty Leaked: Abate Method: Local Agency: How Found:	9 Preliminary site assessment workplan submitted 9UT3732 H04831-001 Unleaded Gasoline 0 Not reported San Diego Tank Closure	CO. SAM EPS UST HIST UST Cortese HAZNET CERS	
ESE 1/8-1/4 0.156 mi. 822 ft. Relative: Lower Actual:	1840 WELD BLVD EL CAJON, CA 92020 Site 3 of 8 in cluster B LUST REG 9: Region: Status: Case Number: Local Case: Substance: Qty Leaked: Abate Method: Local Agency: How Found: How Stopped: Source: Cause: Lead Agency:	9 Preliminary site assessment workplan submitted 9UT3732 H04831-001 Unleaded Gasoline 0 Not reported San Diego Tank Closure Close Tank Unknown Unknown Local Agency	CO. SAM EPS UST HIST UST Cortese HAZNET CERS	
ESE 1/8-1/4 0.156 mi. 822 ft. Relative: Lower Actual:	1840 WELD BLVD EL CAJON, CA 92020 Site 3 of 8 in cluster B LUST REG 9: Region: Status: Case Number: Local Case: Substance: Qty Leaked: Abate Method: Local Agency: How Found: How Stopped: Source: Cause: Lead Agency: Case Type:	9 Preliminary site assessment workplan submitted 9UT3732 H04831-001 Unleaded Gasoline 0 Not reported San Diego Tank Closure Close Tank Unknown Unknown Local Agency Other ground water affected	CO. SAM EPS UST HIST UST Cortese HAZNET CERS	
ESE 1/8-1/4 0.156 mi. 822 ft. Relative: Lower Actual:	1840 WELD BLVD EL CAJON, CA 92020 Site 3 of 8 in cluster B LUST REG 9: Region: Status: Case Number: Local Case: Substance: Qty Leaked: Abate Method: Local Agency: How Found: How Stopped: Source: Cause: Lead Agency:	9 Preliminary site assessment workplan submitted 9UT3732 H04831-001 Unleaded Gasoline 0 Not reported San Diego Tank Closure Close Tank Unknown Unknown Local Agency	CO. SAM EPS UST HIST UST Cortese HAZNET CERS	
ESE 1/8-1/4 0.156 mi. 822 ft. Relative: Lower Actual:	1840 WELD BLVD EL CAJON, CA 92020 Site 3 of 8 in cluster B LUST REG 9: Region: Status: Case Number: Local Case: Substance: Qty Leaked: Abate Method: Local Agency: How Found: How Stopped: Source: Cause: Lead Agency: Case Type: Date Found: Date Stopped: Confirm Date:	9 Preliminary site assessment workplan submitted 9UT3732 H04831-001 Unleaded Gasoline 0 Not reported San Diego Tank Closure Close Tank Unknown Unknown Local Agency Other ground water affected 08/26/1998 08/26/1998	CO. SAM EPS UST HIST UST Cortese HAZNET CERS	
ESE 1/8-1/4 0.156 mi. 822 ft. Relative: Lower Actual:	1840 WELD BLVD EL CAJON, CA 92020 Site 3 of 8 in cluster B LUST REG 9: Region: Status: Case Number: Local Case: Substance: Qty Leaked: Abate Method: Local Agency: How Found: How Stopped: Source: Cause: Lead Agency: Case Type: Date Found: Date Stopped: Confirm Date: Submit Workplan:	9 Preliminary site assessment workplan submitted 9UT3732 H04831-001 Unleaded Gasoline 0 Not reported San Diego Tank Closure Close Tank Unknown Local Agency Other ground water affected 08/26/1998 08/26/1998	CO. SAM EPS UST HIST UST Cortese HAZNET CERS	
ESE 1/8-1/4 0.156 mi. 822 ft. Relative: Lower Actual:	1840 WELD BLVD EL CAJON, CA 92020 Site 3 of 8 in cluster B LUST REG 9: Region: Status: Case Number: Local Case: Substance: Qty Leaked: Abate Method: Local Agency: How Found: How Stopped: Source: Cause: Lead Agency: Case Type: Date Found: Date Stopped: Confirm Date: Submit Workplan: Prelim Assess:	9 Preliminary site assessment workplan submitted 9UT3732 H04831-001 Unleaded Gasoline 0 Not reported San Diego Tank Closure Close Tank Unknown Unknown Local Agency Other ground water affected 08/26/1998 08/26/1998 09/19/1998	CO. SAM EPS UST HIST UST Cortese HAZNET CERS	
ESE 1/8-1/4 0.156 mi. 822 ft. Relative: Lower Actual:	1840 WELD BLVD EL CAJON, CA 92020 Site 3 of 8 in cluster B LUST REG 9: Region: Status: Case Number: Local Case: Substance: Qty Leaked: Abate Method: Local Agency: How Found: How Stopped: Source: Cause: Lead Agency: Case Type: Date Found: Date Stopped: Confirm Date: Submit Workplan:	9 Preliminary site assessment workplan submitted 9UT3732 H04831-001 Unleaded Gasoline 0 Not reported San Diego Tank Closure Close Tank Unknown Unknown Local Agency Other ground water affected 08/26/1998 08/26/1998	CO. SAM EPS UST HIST UST Cortese HAZNET CERS	

Map ID Direction Distance Elevation Site

Database(s)

Remed Action: No	ot reported	
Began Monitor: No	ot reported	
Release Date: 09	9/02/1998	
Enforce Date: No	ot reported	
	ot reported	
	ot reported	
0	OP	
	07.13	
•	ot reported	
	UNBU	
	ot reported	
Priority: 34 File Dispn: Ad	dministratively opened on database, however no file physically exists	
Interim Remedial Actio		
Cleanup and Abateme	•	
•	uirement Number: Not reported	
Waste Discharge Req	unement number. Not reported	
SAN DIEGO CO. SAM: Name:	COUNTY OF SD- FLEET SERVICE	
Address:	1840 WELD BL	
City,State,Zip:	EL CAJON, CA 920201067	
Case Number:	H04831-001	
Agency:	DEH Site Assessment & Mitigation	
Funding:	LOP - State Fund	
Facility Type:	Drinking Water Aquifer Impacted	
Facility Status:	Remedial Investigation	
Date:	5/12/2005	
Date Began:	8/26/1998	
SWEEPS UST:		
Name:	COUNTY OF SD - FLEET SERVICE	
Address:	1840 WELD BLVD	
City:	EL CAJON	
Status:	Active	
Comp Number:	4831	
Number:	9	
Board Of Equalization	: 44-022109	
Referral Date:	Not reported	
Action Date:	06-26-92	
Created Date:	02-29-88	
Owner Tank Id:	Not reported	
SWRCB Tank Id:	37-000-004831-000001	
Tank Status:	A	
Capacity:	6000	
Active Date:	Not reported	
Tank Use:	M.V. FUEL	
STG:	Р	
Content:	REG UNLEADED	
Number Of Tanks:	3	
Name:	COUNTY OF SD - FLEET SERVICE	
Address:	1840 WELD BLVD	
City:	EL CAJON	
Status:	Active	
	4831	
Comp Number:	4031	

## Map ID Direction Distance Elevation Site

# MAP FINDINGS

Database(s)

Board Of Equalization:	44-022109	
Referral Date:	Not reported	
Action Date:	06-26-92	
Created Date:	02-29-88	
Owner Tank Id:	Not reported	
SWRCB Tank Id:	37-000-004831-000002	
Tank Status:	A	
Capacity:	6000	
Active Date:	Not reported	
Tank Use:	M.V. FUEL	
STG:	Р	
Content:	REG UNLEADED	
Number Of Tanks:	Not reported	
Name:	COUNTY OF SD - FLEET SERVICE	
Address:	1840 WELD BLVD	
City:	EL CAJON	
Status:	Active	
Comp Number:	4831	
Number:	9	
Board Of Equalization:		
Referral Date:	Not reported	
Action Date:	06-26-92	
Created Date:	02-29-88	
Owner Tank Id:	Not reported	
SWRCB Tank Id:	37-000-004831-000003	
Tank Status:	A	
Capacity:	300	
Active Date:	Not reported	
Tank Use:	PETROLEUM	
STG:	W	
Content:	Not reported	
Number Of Tanks:	Not reported	
IST UST:		
Name:	SANTEE COUNTY GARAGE	
Address:	1840 WELD BOULEVARD	
City,State,Zip:	EL CAJON, CA 92020	
File Number:	0001F1CA	
URL:	http://geotracker.waterboards.ca.gov/ustpdfs/pdf/0001F1CA.pdf	
Region:	Not reported	
Facility ID:	Not reported	
Facility Type:	Not reported	
Other Type:	Not reported	
Contact Name:	Not reported	
Telephone:	Not reported	
Owner Name:	Not reported	
Owner Address:	Not reported	
Owner City,St,Zip:	Not reported	
Total Tanks:	Not reported	
Tank Num:	Not reported	
Container Num:	Not reported	
Year Installed:	Not reported	
Tank Capacity:	Not reported	
Tank Used for:	Not reported	
Type of Fuel:	Not reported	

Database(s)

Container Construction Thickness: Leak Detection:	Not reported Not reported
Click here for Geo Tracker PDF:	
CORTESE:	
Name:	COUNTY OF SD- FLEET SERVICE
Address:	1840 WELD BL
City,State,Zip:	EL CAJON, CA 920201067
Region:	CORTESE
Envirostor Id:	Not reported
Global ID:	T0607302500
Site/Facility Type:	LUST CLEANUP SITE
Cleanup Status:	COMPLETED - CASE CLOSED
Status Date:	Not reported
Site Code:	Not reported
Latitude:	Not reported
Longitude:	Not reported
Owner:	Not reported
Enf Type:	Not reported
Swat R:	Not reported
Flag:	active
Order No:	Not reported
Waste Discharge System No:	Not reported
Effective Date:	Not reported
Region 2:	Not reported
WID Id:	Not reported
Solid Waste Id No:	Not reported
Waste Management Uit Name:	Not reported
File Name:	Active Open
HAZNET:	
Name:	COUNTY OF SAN DIEGO- PARKS AND REC OPERATIONS CTR
Address:	1840 WELD BLVD
Address 2:	Not reported
City,State,Zip:	EL CAJON, CA 92020
Contact:	MARY RAMSEY
Telephone:	8585653600
Mailing Name:	Not reported
Mailing Address:	1840 WELD BLVD
Year:	2016
Gepaid:	CAC002864914
TSD EPA ID:	CAD982444481
CA Waste Code:	331 - Off-specification, aged or surplus organics
Disposal Method:	H141 - Storage, Bulking, And/Or Transfer Off SiteNo
	Treatment/Reovery (H010-H129) Or (H131-H135)
Tons:	0.1725
Year:	2016
Gepaid:	CAC002864914
TSD EPA ID:	MOD981123391
CA Waste Code:	331 - Off-specification, aged or surplus organics
Disposal Method:	H141 - Storage, Bulking, And/Or Transfer Off SiteNo
	Treatment/Reovery (H010-H129) Or (H131-H135)
	0.12

EDR ID Number Database(s) **EPA ID Number** 

## COUNTY OF SAN DIEGO- PARKS AND REC OPERATIONS CTR (Continued)

Year: 2016 Gepaid: CAC002864914 TSD EPA ID: MOD981123391 CA Waste Code: 141 - Off-specification, aged or surplus inorganics H141 - Storage, Bulking, And/Or Transfer Off Site--No **Disposal Method:** Treatment/Reovery (H010-H129) Or (H131-H135) 0.02

Tons:

## CERS:

Name: Address: City,State,Zip: Site ID: CERS ID: **CERS** Description:

Affiliation:

Affiliation Type Desc: Entity Name: Entity Title: Affiliation Address: Affiliation Citv: Affiliation State: Affiliation Country: Affiliation Zip: Affiliation Phone:

## HWTS:

Name: Address: Address 2: City,State,Zip: EPA ID: Inactive Date: Create Date: Last Act Date: Mailing Name: Mailing Address: Mailing Address 2: Mailing City, State, Zip: **Owner Name: Owner Address:** Owner Address 2: Owner City,State,Zip: Contact Name: Contact Address: Contact Address 2: City,State,Zip:

COUNTY OF SD- FLEET SERVICE 1840 WELD BL EL CAJON, CA 920201067 188825 T0607302500 Leaking Underground Storage Tank Cleanup Site

Local Agency Caseworker COLLEEN HINES - SAN DIEGO COUNTY LOP Not reported P.O. Box 129261 SAN DIEGO CA Not reported Not reported 8585056874

> COUNTY OF SAN DIEGO- PARKS AND REC OPERATIONS CTR 1840 WELD BLVD Not reported EL CAJON, CA 92020 CAC002864914 09/14/2016 06/14/2016 09/14/2016 Not reported 1840 WELD BLVD Not reported EL CAJON, CA 92020 COUNTY OF SAN DIEGO 1840 WELD BLVD Not reported EL CAJON, CA 92020 MARY RAMSEY 1840 WELD BLVD Not reported EL CAJON, CA 92020

Database(s)

B6 ESE 1/8-1/4 0.156 mi. 822 ft.	SANTEE COUNTY GARAGE 1840 WELD BLVD EL CAJON, CA 92020 Site 4 of 8 in cluster B		HIST UST	U001571222 N/A
Relative: Lower Actual: 412 ft.	HIST UST: Name: Address: City,State,Zip: File Number: URL: Region: Facility ID: Facility Type: Other Type: Contact Name: Telephone: Owner Name: Owner Address: Owner City,St,Zip: Total Tanks: Tank Num: Container Num: Year Installed: Tank Capacity: Tank Used for: Type of Fuel: Container Construction Thickness: Leak Detection: Tank Num: Container Num: Year Installed: Tank Capacity: Tank Used for: Type of Fuel: Container Construction Thickness: Leak Detection: Tank Num: Container Construction Thickness: Leak Detection: Tank Num: Container Num: Year Installed: Tank Capacity: Tank Used for: Type of Fuel: Container Num: Year Installed: Tank Capacity: Tank Used for: Type of Fuel: Container Construction Thickness: Leak Detection:	SANTEE COUNTY GARAGE 1840 WELD BLVD EL CAJON, CA 92020 Not reported Not reported STATE 00000044147 Gas Station Not reported DON MADISON (565-5444) 6194482772 COUNTY OF SAN DIEGO 5555 OVERLAND AVE., SAN DIEGO, CA 92123 0003 001 GS 020 Not reported 00006000 PRODUCT UNLEADED Not reported None 002 GS 021 Not reported 00006000 PRODUCT UNLEADED Not reported 00006000 PRODUCT UNLEADED Not reported 00006000 PRODUCT UNLEADED Not reported 00006000 PRODUCT UNLEADED Not reported 00006000 PRODUCT UNLEADED Not reported 0000000 WASTE WASTE OIL Not reported None		

Database(s)

B7 ESE 1/8-1/4 0.156 mi.	SD CNTY - FLEET SERVICE 1840 WELD BL EL CAJON, CA		AST	S106060442 N/A
822 ft.	Site 5 of 8 in cluster B			
Relative: Lower Actual: 412 ft.	AST: Name: Address: City/Zip: Certified Unified Program Agend Owner: Total Gallons: CERSID: Facility ID: Business Name: Phone: Fax: Mailing Address: Mailing Address City: Mailing Address City: Mailing Address State: Mailing Address State: Mailing Address Zip Code: Operator Name: Operator Phone: Owner Phone: Owner Phone: Owner State: Owner State: Owner Zip Code: Owner Country: Property Owner Name: Property Owner Name: Property Owner Mailing Address Property Owner Mailing Address Property Owner Stat : Property Owner Zip Code: Property Owner Country: EPAID:	COUNTY OF SAN DIEGO 1425 Not reported Not reported		
B8 ESE 1/8-1/4 0.156 mi. 822 ft.	COUNTY OF SD- FLEET SERVICE 1840 WELD BLVD EL CAJON, CA 92020 Site 6 of 8 in cluster B		UST	U003789170 N/A
Relative: Lower Actual: 412 ft.	UST: Name: Address: City,State,Zip: Facility ID: Permitting Agency: Latitude:	COUNTY OF SD- FLEET SERVICE 1840 WELD BLVD EL CAJON, CA 92020 H04831 SAN DIEGO COUNTY 32.8263 -116.98709		

Database(s)

B9 ESE	SANTEE SERVICE STATION 1840 WELD BD	RCRA-SQG FINDS	1000698053 CAD981695034
1/8-1/4 0.156 mi.	EL CAJON, CA 92020		
822 ft.	Site 7 of 8 in cluster B		
Relative:	RCRA-SQG:		
Lower	Date form received by agency	/:1991-03-25 00:00:00.0 SANTEE SERVICE STATION	
Actual: 412 ft.	Facility name: Facility address:	1840 WELD BD	
41211.	r donky ddaroso.	EL CAJON, CA 92020	
	EPA ID:	CAD981695034	
	Mailing address:	5555 OVERLAND AVE MS 019	
	Operational	SAN DIEGO, CA 92123	
	Contact: Contact address:	ENVIRONMENTAL MANAGER 1840 WELD BD	
	Contact address.	EL CAJON, CA 92020	
	Contact country:	US	
	Contact telephone:	619-694-2890	
	Contact email:	Not reported	
	EPA Region:	09 Small Small Quantity Concretor	
	Classification: Description:	Small Small Quantity Generator Handler: generates more than 100 and less than 1000 kg of hazardous	
	Decomption	waste during any calendar month and accumulates less than 6000 kg of	
		hazardous waste at any time; or generates 100 kg or less of hazardous	
		waste during any calendar month, and accumulates more than 1000 kg of	
		hazardous waste at any time	
	Owner/Operator Summary:		
	Owner/operator name:	NOT REQUIRED	
	Owner/operator address:	NOT REQUIRED	
		NOT REQUIRED, ME 99999	
	Owner/operator country:	Not reported	
	Owner/operator telephone:	415-555-1212	
	Owner/operator email: Owner/operator fax:	Not reported Not reported	
	Owner/operator extension:	Not reported	
	Legal status:	County	
	Owner/Operator Type:	Operator	
	Owner/Op start date:	Not reported	
	Owner/Op end date:	Not reported	
	Owner/operator name:	COUNTY OF SAN DIEGO	
	Owner/operator address:	NOT REQUIRED	
	<b>o</b> ( ) , , , , , , , , , , , , , , , , , ,	NOT REQUIRED, ME 99999	
	Owner/operator country:	Not reported	
	Owner/operator telephone: Owner/operator email:	415-555-1212 Not reported	
	Owner/operator fax:	Not reported	
	Owner/operator extension:	Not reported	
	Legal status:	County	
	Owner/Operator Type:	Owner	
	Owner/Op start date:	Not reported	
	Owner/Op end date:	Not reported	
	Handler Activities Summary:		
	U.S. importer of hazardous wa	aste: No	
	Mixed waste (haz. and radioa		

Database(s)

EDR ID Number EPA ID Number

## SANTEE SERVICE STATION (Continued)

Recycler of hazardous waste: Transporter of hazardous waste: Treater, storer or disposer of HW: Underground injection activity: On-site burner exemption: Furnace exemption: Used oil fuel burner: Used oil fuel burner: Used oil processor: User oil refiner: Used oil fuel marketer to burner: Used oil Specification marketer: Used oil transfer facility:	No No No No No No No
Used oil Specification marketer:	No
Used oil transfer facility: Used oil transporter:	No No

Violation Status:

No violations found

FINDS: Registry ID:

110057060763

Click Here:

Environmental Interest/Information System: STATE MASTER

<u>Click this hyperlink</u> while viewing on your computer to access additional FINDS: detail in the EDR Site Report.

B10 ESE 1/8-1/4 0.156 mi. 822 ft.	COUNTY OF SD- FLEET SERVICE 1840 WELD BL EL CAJON, CA 92020 Site 8 of 8 in cluster B	LUST S104746033 HIST CORTESE N/A
Relative: Lower Actual: 412 ft.	LUST: Name: Address: City,State,Zip: Lead Agency: Case Type: Geo Track: Global Id: Latitude: Longitude: Status: Status Date: Case Worker: RB Case Number: Local Agency: File Location: Local Case Number: Potential Media Affect: Potential Contaminants of Concern: Site History:	COUNTY OF SD- FLEET SERVICE 1840 WELD BL EL CAJON, CA 920201067 SAN DIEGO COUNTY LOP LUST Cleanup Site http://geotracker.waterboards.ca.gov/profile_report.asp?global_id=T0607302500 32.827141045 -116.987524973 Completed - Case Closed 10/21/2015 CH 9UT3732 SAN DIEGO COUNTY LOP Local Agency H04831-001 Aquifer used for drinking water supply Gasoline On August 26, 1998, two underground storage tanks (USTs) containing gasoline, one UST containing waste oil, two dispensers, and associated piping were removed from the site. Soil samples collected from beneath the gasoline USTs did not contain detectable concentrations of total petroleum hydrocarbons (TPH), and a soil sample collected from beneath the waste oil UST did not contain detectable concentrations of total recoverable petroleum hydrocarbons. Soil samples collected from beneath the dispensers

EDR ID Number Database(s) EPA ID Number

## COUNTY OF SD- FLEET SERVICE (Continued)

## S104746033

contained TPH as gasoline (TPHg) at a maximum concentration of 17,000 milligrams per kilogram (mg/kg) and benzene at 3.21 mg/kg. TPH as diesel (TPHd) was detected in one soil sample at a concentration of 1,100 mg/kg. Based upon the analytical results, Unauthorized Release Case H04831-001 was opened. The dispenser area was over-excavated and approximately 115 cubic yards of petroleum-impacted soil was removed from the site. After completion of the excavation, a new gasoline UST, two fuel dispensers, and associated piping were installed in the vicinity of the former gasoline USTs and dispensers. Soil assessment continued with drilling of three borings in 2000 and 11 monitoring wells from 2000 to 2013. TPHd was the only petroleum constituent detected in soil samples at a maximum concentration of 43 mg/kg. Based upon the analytical data, the consultant estimates that approximately 1,500 cubic yards of petroleum-impacted soil with concentrations exceeding 100 mg/kg TPH remains at the site at depths of up to 40 feet below ground surface (bgs). Groundwater monitoring and sampling was performed at the site from 2000 to 2004 and in 2008, 2013, and 2014. Depth to groundwater at the site has ranged from 32.69 to 61.25 feet bgs. Free product has never been detected at the site. The dissolved-phase plume is centered in the vicinity of the dispensers and is limited to the site. The Site is located within the El Cajon Hydrologic Subarea (907.13), which is considered Beneficial for aroundwater use. During the last groundwater monitoring event. benzene was detected above the maximum contaminant level (MCL) and tert-butyl alcohol (TBA) was detected above the California Notification Level in two monitoring wells. The consultant estimates that benzene concentrations in groundwater will attenuate to the MCL in 30 years. Soil vapor samples collected from four soil vapor probes located adjacent to the Main Maintenance Building and the El Cajon Parks and Recreation Building in January and February 2013 did not contain detectable concentrations of volatile organic compounds. The Corrective Action Plan (CAP) prepared for the site recommends remediation of the site by natural attenuation. The CAP includes an evaluation of potential sensitive receptors. The consultant states that there are no probable current direct exposures to humans via contaminated soil, soil vapor, groundwater, or surface water, and there are no public supply wells within 2,000 feet of the site. The 60 day public review period for the CAP was completed on July 15, 2015, and neither DEH nor the consultant received any comments. Based upon these findings, the consultant recommends that the case be closed. DEH concurs with the consultants conclusions and recommendation to close the case. An application for destruction of the monitoring wells has been submitted and the permit number is DEH2015-LMWP-001892.

## LUST:

Global Id: Contact Type: Contact Name: Organization Name: Address: City: Email: Phone Number:

#### T0607302500

Local Agency Caseworker COLLEEN HINES SAN DIEGO COUNTY LOP P.O. Box 129261 SAN DIEGO colleen.hines@sdcounty.ca.gov 8585056874

LUST:

Global Id:

T0607302500

Database(s)

EDR ID Number EPA ID Number

## COUNTY OF SD- FLEET SERVICE (Continued)

ENFORCEMENT Action Type: 08/17/2010 Date: Action: Letter - Notice Global Id: T0607302500 Action Type: ENFORCEMENT Date: 10/21/2015 Closure/No Further Action Letter Action: Global Id: T0607302500 Action Type: RESPONSE Date: 08/04/2015 Other Report / Document Action: Global Id: T0607302500 Action Type: RESPONSE Date: 08/04/2015 Action: Other Report / Document Global Id: T0607302500 Action Type: RESPONSE Date: 08/10/2015 Action: Other Report / Document Global Id: T0607302500 Action Type: RESPONSE Date: 02/11/2005 Action: Monitoring Report - Semi-Annually Global Id: T0607302500 RESPONSE Action Type: Date: 08/04/2015 Action: Other Report / Document Global Id: T0607302500 RESPONSE Action Type: Date: 09/25/2008 Action: Well Installation Report Global Id: T0607302500 RESPONSE Action Type: Date: 08/04/2015 Action: Other Report / Document Global Id: T0607302500 RESPONSE Action Type: Date: 03/14/2013 Action: Well Installation Report Global Id: T0607302500 Action Type: ENFORCEMENT Date: 11/10/2011 Technical Correspondence / Assistance / Other Action: Global Id: T0607302500 Action Type: Other Date: 08/26/1998

## MAP FINDINGS

Database(s)

EDR ID Number EPA ID Number

## COUNTY OF SD- FLEET SERVICE (Continued)

	()
Action:	Leak Discovery
Global Id:	T0607302500
	RESPONSE
Action Type:	
Date:	10/13/2011
Action:	Other Workplan - Regulator Responded
Global Id:	T0607302500
Action Type:	RESPONSE
Date:	07/31/2013
Action:	Monitoring Report - Semi-Annually - Regulator Responded
Global Id:	T0607302500
Action Type:	RESPONSE
Date:	03/05/2015
Action:	CAP/RAP - Other Report - Regulator Responded
Global Id:	T0607302500
Action Type:	RESPONSE
Date:	03/31/2015
Action:	CAP/RAP - Other Report - Regulator Responded
Global Id:	T0607302500
Action Type:	RESPONSE
Date:	09/30/2014
Action:	Monitoring Report - Other - Regulator Responded
	Monitoring Report - Other - Regulator Responded
Global Id:	T0607302500
Action Type:	ENFORCEMENT
Date:	10/02/1998
Action:	Notice of Responsibility
<b>-</b>	
Global Id:	T0607302500
Action Type:	ENFORCEMENT
Date:	02/16/2012
Action:	Letter - Notice
Global Id:	T0607302500
Action Type:	Other
Date:	08/26/1998
Action:	Leak Stopped
Global Id:	T0607302500
Action Type:	REMEDIATION
Date:	08/26/1998
Action:	Excavation
Addon.	
Global Id:	T0607302500
Action Type:	ENFORCEMENT
Date:	05/22/2013
Action:	Technical Correspondence / Assistance / Other
	T0007000500
Global Id:	T0607302500
Action Type:	ENFORCEMENT
Date:	11/12/2008
Action:	Technical Correspondence / Assistance / Other

Database(s)

EDR ID Number EPA ID Number

S104746033

#### COUNTY OF SD- FLEET SERVICE (Continued)

Global Id: T0607302500 Action Type: Other 09/02/1998 Date: Action: Leak Reported Global Id: T0607302500 Action Type: ENFORCEMENT Date: 06/25/2013 Action: Letter - Notice Global Id: T0607302500 Action Type: ENFORCEMENT Date: 04/09/2015 Action: **Email Correspondence** Global Id: T0607302500 ENFORCEMENT Action Type: Date: 07/20/2015 Action: Technical Correspondence / Assistance / Other Global Id: T0607302500 Action Type: ENFORCEMENT Date: 07/14/2009 Action: Letter - Notice Global Id: T0607302500 Action Type: ENFORCEMENT Date: 07/28/2009 Action: Technical Correspondence / Assistance / Other Global Id: T0607302500 Action Type: ENFORCEMENT Date: 07/23/2015 Action: Technical Correspondence / Assistance / Other Global Id: T0607302500 Action Type: Other Date: 08/26/1998 Action: Leak Began T0607302500 Global Id: Action Type: RESPONSE Date: 08/04/2015 Other Report / Document Action: Global Id: T0607302500 Action Type: RESPONSE Date: 08/01/2003 Action: Other Report / Document T0607302500 Global Id: Action Type: RESPONSE Date: 07/17/2015 CAP/RAP - Other Report Action:

T0607302500

Open - Case Begin Date

**Open - Site Assessment** 

Open - Eligible for Closure

Open - Eligible for Closure

Completed - Case Closed

08/26/1998

10/28/1998

07/07/2009

09/09/2015

10/20/2015

10/21/2015

T0607302500 **Open - Remediation** 

T0607302500

T0607302500

T0607302500

T0607302500

Database(s)

EDR ID Number **EPA ID Number** 

S104746033

## COUNTY OF SD- FLEET SERVICE (Continued)

Status: Status Date:

Global Id: Status: Status Date:

HIST CORTESE:

edr\_fname: edr\_fadd1:

Region:

Reg By:

Reg Id:

City,State,Zip:

COUNTY OF SAN DIEGO 1840 WELD EL CAJON, CA 92020 CORTESE Facility County Code: 37 LTNKA 9UT3732

#### 11 GARY KLEIN

#### SW 2749 WINDMILL VIEW RD.

## EL CAJON, CA 92020

0.172 mi.

RCRA NonGen / NLR 1024755799 CAC002975624

1/8-1/4

909 ft.

Relative:	RCRA NonGen / NLR:	
Higher	Date form received by agency: 2018-08-14 00:00:00.0	
Actual:	Facility name:	GARY KLEIN
554 ft.	Facility address:	2749 WINDMILL VIEW RD.
		EL CAJON, CA 92020
	EPA ID:	CAC002975624
	Contact:	GARY KLEIN
	Contact address:	2749 WINDMILL VIEW RD.
		EL CAJON, CA 92020
	Contact country:	Not reported
	Contact telephone:	619-688-6723
	Contact email:	CINDYEDWARDS@ALLIANCE-ENVIRO.COM
	EPA Region:	09
	Classification:	Non-Generator
	Description:	Handler: Non-Generators do not presently generate hazardous waste
	Ouror/Operator Summary	

Owner/Operator Summary: Owner/operator name:

GARY KLEIN

Database(s)

EDR ID Number EPA ID Number

## GARY KLEIN (Continued)

1024755799

Owner/operator address:	2749 WINDMILL VIEW RD. EL CAJON, CA 92020	
Owner/operator country:	Not reported	
Owner/operator telephone:	619-688-6723	
Owner/operator email:	Not reported	
Owner/operator fax:	Not reported	
Owner/operator extension:	Not reported	
Legal status:	Other	
Owner/Operator Type:	Owner	
Owner/Op start date:	Not reported	
Owner/Op end date:	Not reported	
Owner/operator name:	GARY KLEIN	
Owner/operator address:	2749 WINDMILL VIEW RD.	
	EL CAJON, CA 92020	
Owner/operator country:	Not reported	
Owner/operator telephone:	619-688-6723	
Owner/operator email:	Not reported	
Owner/operator fax:	Not reported	
Owner/operator extension:	Not reported	
Legal status:	Other	
Owner/Operator Type:	Operator	
Owner/Op start date:	Not reported	
Owner/Op end date:	Not reported	
Handler Activities Summary:		
U.S. importer of hazardous wa	aste: No	
Mixed waste (haz. and radioa		
Recycler of hazardous waste:	No	
Transporter of hazardous was	ste: No	
Treater, storer or disposer of I	HW: No	
Underground injection activity	: No	
On-site burner exemption:	No	
Furnace exemption:	No	
Used oil fuel burner:	No	
Used oil processor:	No	
User oil refiner:	No	
Used oil fuel marketer to burn		
Used oil Specification markete		
Used oil transfer facility:	No	

Violation Status:

Used oil transporter:

No violations found

No

C12 SSE 1/4-1/2 0.448 mi. 2367 ft.	GILLESPIE LANDFILL/BURNSITE REUBEN FLEET DRIVE EL CAJON, CA Site 1 of 2 in cluster C	
Relative: Higher	SWF/LF (SWIS): Name:	GILLESPIE SLF / BURNSITE
Actual: 693 ft.	Address: City,State,Zip: Facility ID: Lat/Long: Owner Name: Owner Telephone:	RUBEN FLEET DRIVE OFF CUYAMACA STREET EL CAJON, CA 37-AA-0019 32.82 / -116.98833 County Of San Diego Solid Waste Division 6194494053

## SWF/LF S102362144 CERS N/A

Database(s)

EDR ID Number EPA ID Number

#### GILLESPIE LANDFILL/BURNSITE (Continued)

Owner Address: Not reported 5510 Overland Ave, Suite 210 Owner Address2: Owner City,St,Zip: San Diego, CA 92123 Operational Status: Closed Operator: Not reported Operator Phone: Not reported Operator Address: Not reported Operator Address2: Not reported Operator City,St,Zip: Not reported Permit Date: Not reported Permit Status: Not reported \$0.00 Permitted Acreage: Activity: Solid Waste Disposal Site **Regulation Status:** To Be Determined Not reported Landuse Name: GIS Source: Map Disposal Category: Unit Number: 01 Inspection Frequency: Quarterly Accepted Waste: Not reported Closure Date: Not reported Closure Type: Not reported Disposal Acreage: \$0.00 SWIS Num: 37-AA-0019 Waste Discharge Requirement Num: Not reported Program Type: 2136 Permitted Throughput with Units: 0 Actual Throughput with Units: Not reported Permitted Capacity with Units: 0 Remaining Capacity: 0 Remaining Capacity with Units: Not reported Lat/Long: 32.82 / -116.98833

## SAN DIEGO CO. LF:

Name:	GILLESPIE LANDFILL/BURNSITE
Address:	REUBEN FLEET DRIVE
City,State,Zip:	EL CAJON, CA
Facility Status:	CLOSED SITES
Operational Status:	CLOSED
Region:	SAN DIEGO
SWIS Number:	37-AA-0019
Owner Name:	COUNTY OF SAN DIEGO
Operator:	COUNTY OF SAN DIEGO-DEPARTMENT OF PUBLIC WORKS
Facility Type:	CLOSED LANDFILLS INSPECTED QUARTERLY
Facility Type2:	LANDFILL
PERMTIER:	POST-CLOSURE LANDUSE CHANGE
Inspection Frequency:	QUARTERLY

#### CERS:

Name:	GILLESPIE SLF / BURNSITE
Address:	RUBEN FLEET DRIVE OFF CUYAMACA STREET
City,State,Zip:	EL CAJON, CA
Site ID:	508905
CERS ID:	37-AA-0019
CERS Description:	Solid Waste and Recycle Sites

## S102362144

C13

### MAP FINDINGS

Database(s)

EDR ID Number **EPA ID Number** 

S102362144

#### GILLESPIE LANDFILL/BURNSITE (Continued)

Affiliation: Affiliation Type Desc: Entity Name: Entity Title: Affiliation Address: Affiliation City: Affiliation State: Affiliation Country: Affiliation Zip: Affiliation Phone:

Legal Owner County Of San Diego Solid Waste Division Not reported Not reported San Diego CA Not reported 92123 6194494053

SAN DIEGO CO. SAM	U001571247
CPS-SLIC	N/A
UST	
San Diego Co. HMMD	
SWEEPS UST	
HIST UST	
SAN DIEGO CO LOP	
CERS	

**UNDERGROUND E O C - SHERIFF** SSE 1801 HACIENDA DR 1/4-1/2 EL CAJON, CA 92020 0.456 mi. 2406 ft. Site 2 of 2 in cluster C Relative: Higher Actual: 746 ft. SAN DIEGO CO. SAM: **UNDERGROUND E O C - SHERIFF** Name: 1801 HACIENDA DR Address: City,State,Zip: EL CAJON, CA 920201057 Case Number: H20175-001 Agency: **DEH Site Assessment & Mitigation** Funding: Non Billable Facility Type: Failed Integrity Test Facility Status: Closed Case Date: 7/5/1994 Date Began: 6/12/1991 CPS-SLIC: Name: **UNDERGROUND E O C - SHERIFF** Address: 1801 HACIENDA DR EL CAJON, CA 920201057 City,State,Zip: Region: STATE Facility Status: **Completed - Case Closed** Status Date: 07/05/1994 Global Id: T0608139038 SAN DIEGO COUNTY LOP Lead Agency: Lead Agency Case Number: H20175-001 Latitude: 32.820195 Longitude: -116.988711 Case Type: **Cleanup Program Site** Case Worker: Not reported Not reported Local Agency: **RB** Case Number: Not reported File Location: Local Agency Potential Media Affected: Under Investigation Potential Contaminants of Concern: Diesel Site History: Not reported

Click here to access the California GeoTracker records for this facility:

Database(s)

EDR ID Number EPA ID Number

## UNDERGROUND E O C - SHERIFF (Continued)

UST: **UNDERGROUND E O C - SHERIFF** Name: Address: 1801 HACIENDA DR City,State,Zip: EL CAJON, CA 92020 Facility ID: H20175 Permitting Agency: SAN DIEGO COUNTY 32.8212169 Latitude: -116.9870505 Longitude: HMMD SAN DIEGO: **UNDERGROUND E O C - SHERIFF** Name: Address: 1801 HACIENDA DR City,State,Zip: EL CAJON, CA 92020 Permit Number: 120175 Business Type: 6HK70 EPA Id Number: Not reported APN: 387-200-19-00 Last HMMD Inspection: 08/25/1998 Facility Telephone: 619-441-4441 Permit Status: INAC Permit Expiration: 06/30/1999 Date Last Updated: 11/02/2012 Facility Owner: COUNTY OF SAN DIEGO Facility Mailing Address: 5555 OVERLAND AV MS0366 Facility Mailing City: SAN DIEGO Facility Mailing State: CA Facility Mailing Zip: 92123-1219 COUNTY OF SAN DIEGO/GEN SVCS UST Owner: Handle Regulated Hazmat: Not reported Own Or Operate UST: Not reported Subject To APSA: Not reported Generate Haz Waste: Not reported Treat Haz Waste: Not reported Generate Medical Waste: Not reported UST: UST Name: UNDERGROUND TANK 120175 T001 Last Update: 2012-11-02 14:17:38 Permit Number: 120175 Tank Type: SINGLE WALL Additional Id: AT4264/CLOSED 2/17/99 Capacity Gallons: 2500 UST Contents: DIESEL Other Content Info: DIESEL **Reg Status:** CLOSED Remove Close Date: Not reported Year Installed: Not reported Pipe Type: SINGLE WALL **Delivery System:** GRAVITY Monitor Code: 99 UST Monitor Method: **OTHER - BLIND REMARK REQUIRED** UST Name: UNDERGROUND TANK 120175 T002 Last Update: 2012-11-02 14:17:38 Permit Number: 120175 Tank Type: UNKNOWN Additional Id: At4264

#### U001571247

Database(s)

EDR ID Number EPA ID Number

## UNDERGROUND E O C - SHERIFF (Continued)

U001571247

Capacity Gallons: UST Contents: Other Content Info: Reg Status:	2000 DIESEL DIESEL CLOSED
Remove Close Date:	1999-02-17 00:00:00
Year Installed:	Not reported
Pipe Type:	Not reported
Delivery System:	Not reported
Monitor Code:	90
UST Monitor Method:	NO MONITORING ALTERNATIVE SELECTED. VERIFY AND ENTER MONITORING ALTERNATIVE DURING INSPECTION.
SWEEPS UST:	
Name:	UNDERGROUND E O C - SHERIFF
Address:	1801 HACIENDA DR
City:	EL CAJON
Status:	Active
Comp Number:	20175
Number: Board Of Equalization:	9 44-022185
Referral Date:	Not reported
Action Date:	06-26-92
Created Date:	02-29-88
Owner Tank Id:	Not reported
SWRCB Tank Id:	37-000-020175-000001
Tank Status: Capacity:	A 2000
Active Date:	Not reported
Tank Use:	M.V. FUEL
STG:	P
Content:	OTHER
Number Of Tanks:	1
HIST UST:	
Name:	UNDERGROUND EOC - SHERIFF 1801 HACIENDA DRIVE
Address: City,State,Zip:	EL CAJON, CA 92020
File Number:	0002B026
URL:	http://geotracker.waterboards.ca.gov/ustpdfs/pdf/0002B026.pdf
Region:	STATE
Facility ID:	00000044191
Facility Type:	Other
Other Type: Contact Name:	COMM. CONTROL CENTER C. WOOD (565-5078
Telephone:	9165655078
Owner Name:	COUNTY OF SAN DIEGO
Owner Address:	5555 OVERLAND AVE.
Owner City,St,Zip:	SAN DIEGO, CA 92123
Total Tanks:	0001
Tank Num:	001
Container Num:	SH001
Year Installed:	Not reported
Tank Capacity: Tank Used for:	00000500 PRODUCT

Database(s)

EDR ID Number EPA ID Number

Type of Fuel:	DIESEL
Container Construction Thickness:	Not reported
Leak Detection:	None

Click here for Geo Tracker PDF:

SAN DIEGO CO LOP:	
Name:	UNDERGROUND E O C - SHERIFF
Address:	1801 HACIENDA DR
City,State,Zip:	EL CAJON, CA 92020
Record ID:	DEH1991-LSAM-H20175-001
Record Status:	Completed
Opened Date:	06/12/1991
Parcel Number:	387-200-19-00
Case Type:	FIT - Failed Integrity Test
Historical Name:	COUNTY OF SD-UNDERGROUND EOC
SWRCB Global ID:	T0608139038
Funding:	N - Non-Billable
Lead Agency:	DEH/SAM
Lead Agency Date:	06/12/1991
Census Tract:	162.01
Community:	El Cajon
Jurisdiction:	EL CÁJON
Watershed Basin Number:	907.13
Water Purveyor:	EL CAJON
Fire Agency:	EL CAJON
Latitude:	32.8211464
Longitude:	-116.9863749
X MapCoord:	6335439.692
Y MapCoord:	1879350.374
CERS:	
Name:	UNDERGROUND E O C - SHERIFF

Name: Address: City,State,Zip: Site ID: CERS ID: CERS Description:

UNDERGROUND E O C - SHERIFF 1801 HACIENDA DR EL CAJON, CA 920201057 228987 T0608139038 **Cleanup Program Site** 

D14 NE 1/4-1/2 0.462 mi. 2438 ft.	7-ELEVEN #20611 9805 PROSPECT AVE SANTEE, CA 92071 Site 1 of 3 in cluster D		LUST CERS	S103723468 N/A
Relative:	LUST REG 9:	0		
Lower Actual: 350 ft.	Region: Status: Case Number: Local Case: Substance: Qty Leaked: Abate Method:	9 Preliminary site assessment underway 9UT3841 H20832-002 Unleaded Gasoline 0 Not reported San Diago		
	Local Agency: How Found: How Stopped: Source:	San Diego Other Means Other Means Unknown		

## U001571247

Database(s)

EDR ID Number EPA ID Number

Cause:	Unknown	
Lead Agency:	Local Agency	
Case Type:	Soil only	
Date Found:	10/22/1998	
Date Stopped:	10/22/1998	
Confirm Date:	//	
Submit Workplan:	Not reported	
Prelim Assess:	02/04/1999	
Desc Pollution:	Not reported	
Remed Plan:	//	
Remed Action:	Not reported	
Began Monitor:	Not reported	
-	10/22/1998	
Release Date:		
Enforce Date:	Not reported	
Closed Date:	Not reported	
Enforce Type:	Not reported	
Pilot Program:	LOP	
Basin Number:	907.13	
GW Depth:	Not reported	
	•	
Beneficial Use:	MUNBU	
NPDES Number:	96-41	
Priority:	2B	
File Dispn:	Administratively op	ened on database, however no file physically exists
Interim Remedial A	Actions:	Not reported
Cleanup and Abate	ement order Number:	Not reported
Waste Discharge F	Poquiromont Number	Not reported
CERS:		
CERS: Name:	7-	ELEVEN #20611
CERS: Name: Address:	7- 98	ELEVEN #20611 05 PROSPECT AVE
CERS: Name: Address: City,State,Zip:	7- 98 S/	ELEVEN #20611 05 PROSPECT AVE ANTEE, CA 92071
CERS: Name: Address: City,State,Zip: Site ID:	7- 98 S/ 88	ELEVEN #20611 05 PROSPECT AVE ANTEE, CA 92071 1145
CERS: Name: Address: City,State,Zip: Site ID: CERS ID:	7- 98 S/ 88 10	ELEVEN #20611 005 PROSPECT AVE ANTEE, CA 92071 1145 1465909
CERS: Name: Address: City,State,Zip: Site ID:	7- 98 S/ 88 10	ELEVEN #20611 05 PROSPECT AVE ANTEE, CA 92071 1145
CERS: Name: Address: City,State,Zip: Site ID: CERS ID: CERS ID:	7- 98 S/ 88 10	ELEVEN #20611 005 PROSPECT AVE ANTEE, CA 92071 1145 1465909
CERS: Name: Address: City,State,Zip: Site ID: CERS ID: CERS ID:	7- 98 S/ 88 10 Cl	ELEVEN #20611 005 PROSPECT AVE ANTEE, CA 92071 1145 1465909
CERS: Name: Address: City,State,Zip: Site ID: CERS ID: CERS ID: CERS Description: Violations:	7- 98 S/ 88 10 Cl	ELEVEN #20611 605 PROSPECT AVE ANTEE, CA 92071 6145 6465909 nemical Storage Facilities
CERS: Name: Address: City,State,Zip: Site ID: CERS ID: CERS Description: Violations: Site ID: Site Name:	7- 98 5/ 88 10 CI 88 7-	ELEVEN #20611 605 PROSPECT AVE ANTEE, CA 92071 6145 6465909 nemical Storage Facilities 6145 ELEVEN #20611
CERS: Name: Address: City,State,Zip: Site ID: CERS ID: CERS Description: Violations: Site ID: Site Name: Violation Date:	7- 98 5/ 88 10 Cl 88 7- 04	ELEVEN #20611 405 PROSPECT AVE ANTEE, CA 92071 4145 465909 nemical Storage Facilities 4145 ELEVEN #20611 -23-2019
CERS: Name: Address: City,State,Zip: Site ID: CERS ID: CERS Description: Violations: Site ID: Site Name:	7- 98 5/ 88 10 CI 88 7- 04 HS	ELEVEN #20611 105 PROSPECT AVE ANTEE, CA 92071 1145 1465909 nemical Storage Facilities 1145 ELEVEN #20611 -23-2019 SC 6.95 25505(a)(4) - California Health and Safety Code, Chapter
CERS: Name: Address: City,State,Zip: Site ID: CERS ID: CERS Description: Violations: Site ID: Site Name: Violation Date: Citation:	7- 98 5/ 88 10 Cl 88 7- 04 HS 6.	ELEVEN #20611 105 PROSPECT AVE ANTEE, CA 92071 1145 1465909 nemical Storage Facilities 1145 ELEVEN #20611 1-23-2019 SC 6.95 25505(a)(4) - California Health and Safety Code, Chapter 95, Section(s) 25505(a)(4)
CERS: Name: Address: City,State,Zip: Site ID: CERS ID: CERS Description: Violations: Site ID: Site Name: Violation Date:	7- 98 5/ 88 10 Cl 88 7- 04 HS 6. 20n: Fa	ELEVEN #20611 405 PROSPECT AVE ANTEE, CA 92071 4145 4465909 nemical Storage Facilities 4145 ELEVEN #20611 -23-2019 SC 6.95 25505(a)(4) - California Health and Safety Code, Chapter 95, Section(s) 25505(a)(4) 4145 415 41
CERS: Name: Address: City,State,Zip: Site ID: CERS ID: CERS Description: Violations: Site ID: Site Name: Violation Date: Citation:	7- 98 5/ 88 10 Cl 88 7- 04 HS 6. 50n: Fa 50	ELEVEN #20611 105 PROSPECT AVE ANTEE, CA 92071 1145 1145 1145 1145 1145 ELEVEN #20611 1-23-2019 SC 6.95 25505(a)(4) - California Health and Safety Code, Chapter 195, Section(s) 25505(a)(4) 101 102 103 104 105 105 105 105 105 105 105 105
CERS: Name: Address: City,State,Zip: Site ID: CERS ID: CERS Description: Violations: Site ID: Site Name: Violation Date: Citation:	7- 98 5/ 88 10 Cl 88 7- 04 HS 6. 5m: Fa sa ha	ELEVEN #20611 1005 PROSPECT AVE ANTEE, CA 92071 1145 1145 1145 1145 1145 1145 1145 ELEVEN #20611 1-23-2019 SC 6.95 25505(a)(4) - California Health and Safety Code, Chapter 195, Section(s) 25505(a)(4) 101 102 103 104 105 105 105 105 105 105 105 105
CERS: Name: Address: City,State,Zip: Site ID: CERS ID: CERS Description: Violations: Site ID: Site Name: Violation Date: Citation:	7- 98 5/ 88 10 Cl 88 7- 04 HS 6. 5m: Fa sa ha	ELEVEN #20611 105 PROSPECT AVE ANTEE, CA 92071 1145 1145 1145 1145 1145 ELEVEN #20611 1-23-2019 SC 6.95 25505(a)(4) - California Health and Safety Code, Chapter 195, Section(s) 25505(a)(4) 101 102 103 104 105 105 105 105 105 105 105 105
CERS: Name: Address: City,State,Zip: Site ID: CERS ID: CERS Description: Violations: Site ID: Site Name: Violation Date: Citation:	7- 98 5/ 88 10 Cl 88 7- 04 HS 6. 5m: Fa sa ha re	ELEVEN #20611 505 PROSPECT AVE ANTEE, CA 92071 5145 5465909 nemical Storage Facilities 5145 ELEVEN #20611 523-2019 5C 6.95 25505(a)(4) - California Health and Safety Code, Chapter 55, Section(s) 25505(a)(4) 51101111111111111111111111111111111111
CERS: Name: Address: City,State,Zip: Site ID: CERS ID: CERS Description: Violations: Site ID: Site Name: Violation Date: Citation: Violation Description	7- 98 5/ 88 10 Cl 88 7- 04 HS 6. 5m: Fa sa ha re Ra	ELEVEN #20611 1005 PROSPECT AVE ANTEE, CA 92071 1145 1145 1145 1145 1145 1145 1145 ELEVEN #20611 1-23-2019 SC 6.95 25505(a)(4) - California Health and Safety Code, Chapter 195, Section(s) 25505(a)(4) 1011 1022 1023 10
CERS: Name: Address: City,State,Zip: Site ID: CERS ID: CERS Description: Violations: Site ID: Site Name: Violation Date: Citation: Violation Description Violation Notes: Violation Division:	7- 98 5/ 88 10 Cl 88 7- 04 HS 6. 6. 50 cn: Fa sa re Ra Sa	ELEVEN #20611 1005 PROSPECT AVE ANTEE, CA 92071 1145 1145 1145 1145 1145 ELEVEN #20611 1-23-2019 SC 6.95 25505(a)(4) - California Health and Safety Code, Chapter 195, Section(s) 25505(a)(4) 1011 1027 1028 1029 10
CERS: Name: Address: City,State,Zip: Site ID: CERS ID: CERS Description: Violations: Site ID: Site Name: Violation Date: Citation: Violation Description Violation Notes: Violation Division: Violation Program:	7- 98 5/ 88 10 Cl 88 7- 04 HS 6. 6. 50 Cl 88 7- 04 HS 6. 51 6. 51 6. 51 51 51 51 51 51 51 51 51 51 51 51 51	ELEVEN #20611 505 PROSPECT AVE ANTEE, CA 92071 5145 5465909 nemical Storage Facilities 5145 ELEVEN #20611 5-23-2019 SC 6.95 25505(a)(4) - California Health and Safety Code, Chapter 55, Section(s) 25505(a)(4) 50 and annual training to all employees in 51 fety procedures in the event of a release or threatened release of a 52 and a minimum of three years. 54 bit of the event of a release or threatened release of a 55 for a minimum of three years. 54 bit of the event of Env Health 55 Antice of the event of
CERS: Name: Address: City,State,Zip: Site ID: CERS ID: CERS Description: Violations: Site ID: Site Name: Violation Date: Citation: Violation Description Violation Notes: Violation Division:	7- 98 5/ 88 10 Cl 88 7- 04 HS 6. 6. 50 Cl 88 7- 04 HS 6. 51 6. 51 6. 51 51 51 51 51 51 51 51 51 51 51 51 51	ELEVEN #20611 1005 PROSPECT AVE ANTEE, CA 92071 1145 1145 1145 1145 1145 ELEVEN #20611 1-23-2019 SC 6.95 25505(a)(4) - California Health and Safety Code, Chapter 195, Section(s) 25505(a)(4) 1011 1027 1028 1029 10
CERS: Name: Address: City,State,Zip: Site ID: CERS ID: CERS Description: Violations: Site ID: Site Name: Violation Date: Citation: Violation Description Violation Notes: Violation Division: Violation Program:	7- 98 5/ 88 10 Cl 88 7- 04 HS 6. 6. 04 HS 6. 87 6. 88 81 81 81 81 81 81 81 81 81 81 81 81	ELEVEN #20611 505 PROSPECT AVE ANTEE, CA 92071 5145 5465909 nemical Storage Facilities 5145 ELEVEN #20611 5-23-2019 SC 6.95 25505(a)(4) - California Health and Safety Code, Chapter 55, Section(s) 25505(a)(4) 50 and annual training to all employees in 51 fety procedures in the event of a release or threatened release of a 52 and a minimum of three years. 54 bit of the event of a release or threatened release of a 55 for a minimum of three years. 54 bit of the event of Env Health 55 Antice of the event of
CERS: Name: Address: City,State,Zip: Site ID: CERS ID: CERS Description: Violations: Site ID: Site Name: Violation Date: Citation: Violation Description Violation Description Violation Notes: Violation Division: Violation Program: Violation Source: Site ID:	7- 98 5/ 88 10 Cl 88 7- 04 HS 6. 6. 6. 6. 88 ha re Rd Sa HI Cl 88	ELEVEN #20611 1005 PROSPECT AVE ANTEE, CA 92071 1145 1145 1145 1145 1145 1145 1145 ELEVEN #20611 1-23-2019 SC 6.95 25505(a)(4) - California Health and Safety Code, Chapter 195, Section(s) 25505(a)(4) 101 102 103 103 103 104 104 105 105 105 105 105 105 105 105
CERS: Name: Address: City,State,Zip: Site ID: CERS ID: CERS Description: Violations: Site ID: Site Name: Violation Date: Citation: Violation Description Violation Description Violation Description Violation Program: Violation Source: Site ID: Site ID: Site Name:	7- 98 5/ 88 10 Cl 88 7- 04 HS 6. 6. 6. 6. 88 7- 88 7-	ELEVEN #20611 1005 PROSPECT AVE ANTEE, CA 92071 1145 1145 1145 1145 1145 1145 ELEVEN #20611 1-23-2019 SC 6.95 25505(a)(4) - California Health and Safety Code, Chapter 195, Section(s) 25505(a)(4) 101 101 102 103 103 103 104 105 105 105 105 105 105 105 105
CERS: Name: Address: City,State,Zip: Site ID: CERS ID: CERS Description: Violations: Site ID: Site Name: Violation Date: Citation: Violation Description Violation Description Violation Description Violation Program: Violation Source: Site ID: Site Name: Violation Date:	7- 98 5/ 86 10 Cl 88 7- 04 H! 6. 6. 6. 6. 6. 88 7- 88 88 7- 88 7- 04	ELEVEN #20611 105 PROSPECT AVE ANTEE, CA 92071 1145 1445 1445 1445 ELEVEN #20611 1-23-2019 SC 6.95 25505(a)(4) - California Health and Safety Code, Chapter 95, Section(s) 25505(a)(4) 10 uiure to provide initial and annual training to all employees in fety procedures in the event of a release or threatened release of a 12 ardous material or failure to document and maintain training cords for a minimum of three years. 14 between the event of Env Health 14 MRRP ERS 1445 ELEVEN #20611 1-23-2019
CERS: Name: Address: City,State,Zip: Site ID: CERS ID: CERS Description: Violations: Site ID: Site Name: Violation Date: Citation: Violation Description Violation Description Violation Description Violation Division: Violation Program: Violation Source: Site ID: Site Name:	7- 98 5/ 82 10 Cl 88 7- 04 HS 6. 6. 6. 6. 88 7- 84 84 84 7- 84 84 84 84 84 84 84 84 84 84 84 84 84	ELEVEN #20611 105 PROSPECT AVE ANTEE, CA 92071 1145 1445
CERS: Name: Address: City,State,Zip: Site ID: CERS ID: CERS Description: Violations: Site ID: Site Name: Violation Date: Citation: Violation Description Violation Description Violation Description Site ID: Site ID: Site ID: Site Name: Violation Source: Site ID: Site Name: Violation Date: Citation:	7- 98 5/ 88 10 Cl 88 7- 04 HS 6. 50 Sa Fa Sa ha re Ra Sa ha Cl Sa Sa A HI Cl Sa Sa Sa Sa Sa Sa Sa Sa Sa Sa Sa Sa Sa	ELEVEN #20611 105 PROSPECT AVE ANTEE, CA 92071 1145 1445
CERS: Name: Address: City,State,Zip: Site ID: CERS ID: CERS Description: Violations: Site ID: Site Name: Violation Date: Citation: Violation Description Violation Description Violation Description Violation Program: Violation Source: Site ID: Site Name: Violation Date:	7- 98 5/ 88 10 Cl 88 7- 04 HS 6. 50 Re 88 Re 84 Cl 88 7- 04 HS 6. Cl 88 Re 84 Cl 88 Cl 88 Re 84 Cl 88 Cl 90 Cl Cl 90 C Cl 90 Cl 90 Cl 90 C Cl 90 C C C C C C C C C C C C C C C C C C	ELEVEN #20611 105 PROSPECT AVE ANTEE, CA 92071 1145 1445

EDR ID Number Database(s) EPA ID Number

## 7-ELEVEN #20611 (Continued)

## S103723468

	010312
	quantities.
Violation Notes:	Returned to compliance on 04/30/2019. Inspection Sequence ID:6222015
Violation Division:	San Diego County Department of Env Health
Violation Program:	HMRRP
Violation Source:	CERS
Site ID:	88145
Site Name:	7-ELEVEN #20611
Violation Date:	06-19-2015
Citation:	HSC 6.95 25505(a)(4) - California Health and Safety Code, Chapter
Malatian Description	6.95, Section(s) 25505(a)(4)
Violation Description:	Failure to provide initial and annual training to all employees in
	safety procedures in the event of a release or threatened release of a hazardous material or failure to document and maintain training
	records for a minimum of three years.
Violation Notes:	Returned to compliance on 07/15/2015.
Violation Division:	San Diego County Department of Env Health
Violation Program:	HMRRP
Violation Source:	CERS
Violation Course.	oeno
Site ID:	88145
Site Name:	7-ELEVEN #20611
Violation Date:	04-20-2017
Citation:	HSC 6.95 25505(a)(4) - California Health and Safety Code, Chapter
	6.95, Section(s) 25505(a)(4)
Violation Description:	Failure to provide initial and annual training to all employees in
	safety procedures in the event of a release or threatened release of a
	hazardous material or failure to document and maintain training
	records for a minimum of three years.
Violation Notes:	Returned to compliance on 04/20/2017.
Violation Division:	San Diego County Department of Env Health
Violation Program:	HMRRP
Violation Source:	CERS
Evaluation:	
Eval General Type:	Compliance Evaluation Inspection
Eval Date:	04-20-2017
Violations Found:	Yes
Eval Type:	Routine done by local agency
Eval Notes:	Inspector: Kieu Bridget Inspection ID:5682521
Eval Division:	San Diego County Department of Env Health
Eval Program:	HMRRP
Eval Source:	CERS
Eval General Type:	Compliance Evaluation Inspection
Eval Date:	04-23-2019
Violations Found:	Yes
Eval Type: Eval Notes:	Routine done by local agency
Eval Notes. Eval Division:	Inspector: Denslow Vikki Inspection ID:6222015 San Diego County Department of Env Health
Eval Division. Eval Program:	HMRRP
Eval Program. Eval Source:	CERS
Eval General Type:	Compliance Evaluation Inspection
Eval Date:	06-19-2015
Violations Found:	Yes
Eval Type:	Routine done by local agency

EDR ID Number Database(s) EPA ID Number

S103723468

#### 7-ELEVEN #20611 (Continued)

**Eval Notes:** 

Eval Division: Eval Program:

Eval Source:

Facility Name:

Program ID:

Latitude:

Longitude:

Coord Name:

Env Int Type Code:

Ref Point Type Desc:

Coordinates: Site ID:

## Inspector: Kieu Bridget Inspection ID:5303754 San Diego County Department of Env Health HMRRP CERS

88145 7-ELEVEN #20611 HMBP 10465909 Not reported Center of a facility or station. 32.831010 -116.983320

Affiliation:

Affiliation Type Desc: Entity Name: Entity Title: Affiliation Address: Affiliation City: Affiliation State: Affiliation Country: Affiliation Zip: Affiliation Phone:

Affiliation Type Desc: Entity Name: Entity Title: Affiliation Address: Affiliation City: Affiliation State: Affiliation Country: Affiliation Zip: Affiliation Phone:

Affiliation Type Desc: Entity Name: Entity Title: Affiliation Address: Affiliation City: Affiliation State: Affiliation Country: Affiliation Zip: Affiliation Phone:

Affiliation Type Desc: Entity Name: Entity Title: Affiliation Address: Affiliation City: Affiliation State: Affiliation Country: Affiliation Zip: Affiliation Phone: CUPA District San Diego County Env Health Not reported PO Box 129261 San Diego CA Not reported 92112-9261 (858) 505-6880

Environmental Contact BRENT SMERCZYNSKI Not reported 3200 HACKBERRY ROAD IRVING TX Not reported 75063 Not reported

Operator FH STATE, INC. Not reported Not reported Not reported Not reported Not reported (619) 449-5376

Property Owner 7-ELEVEN INC. Not reported LICENSE RENEWAL DEPT.:3200 HACKBERRY ROAD IRVING TX United States 75063 (972) 828-7578

## Map ID Direction Distance Elevation Site

## MAP FINDINGS

Database(s)

EDR ID Number EPA ID Number

## 7-ELEVEN #20611 (Continued)

S103723468

_EVEN #20611 (Continued)	
Affiliation Type Desc:	Facility Mailing Address
Entity Name:	Mailing Address
Entity Title:	Not reported
Affiliation Address:	9805 PROSPECT AVE
Affiliation City:	SANTEE
Affiliation State:	CA
Affiliation Country:	Not reported
Affiliation Zip:	92071
Affiliation Phone:	Not reported
Affiliation Type Desc:	Document Preparer
Entity Name:	Stantec Consulting Services Inc.
Entity Title:	Not reported
Affiliation Address:	Not reported
Affiliation City:	Not reported
Affiliation State:	Not reported
Affiliation Country:	Not reported
Affiliation Zip:	Not reported
Affiliation Phone:	Not reported
Affiliation Type Desc: Entity Name: Entity Title: Affiliation Address: Affiliation City: Affiliation City: Affiliation Country: Affiliation Zip: Affiliation Phone:	Identification Signer BRENT SMERCZYNSKI CORPORATE ASSET PROTECTION MANAGER Not reported Not reported Not reported Not reported Not reported Not reported Not reported
Affiliation Type Desc:	Legal Owner
Entity Name:	FH STATE, INC.
Entity Title:	Not reported
Affiliation Address:	9805 PROSPECT AVE
Affiliation City:	SANTEE
Affiliation State:	CA
Affiliation Country:	United States
Affiliation Zip:	92071
Affiliation Phone:	(619) 449-5376
Affiliation Type Desc: Entity Name: Entity Title: Affiliation Address: Affiliation City: Affiliation State: Affiliation Country: Affiliation Zip: Affiliation Phone:	Parent Corporation 7-ELEVEN CONVENIENCE STORES Not reported Not reported Not reported Not reported Not reported Not reported Not reported Not reported

Database(s) E

EDR ID Number EPA ID Number

D15 NE 1/4-1/2 0.462 mi. 2438 ft. Relative: Lower Actual: 350 ft.	7-11 STORE 20611 9805 PROSPECT SANTEE, CA 92071 Site 2 of 3 in cluster D	LUST 1000281973 SAN DIEGO CO. SAM N/A San Diego Co. HMMD HIST UST Cortese EMI ENF HIST CORTESE SAN DIEGO CO LOP CIWQS CERS
	LUST: Name: Address: City,State,Zip: Lead Agency: Case Type: Geo Track: Global Id: Latitude: Longitude: Status: Status Date: Case Worker: RB Case Number: Local Agency: File Location: Local Case Number: Potential Media Affect: Potential Contaminants of Cor	7-ELEVEN FOOD STORE #20611 9805 PROSPECT AV SANTEE, CA 920714329 SAN DIEGO COUNTY LOP LUST Cleanup Site http://geotracker.waterboards.ca.gov/profile_report.asp?global_id=T0607302140 32.831014 -116.983324 Completed - Case Closed 11/12/1997 Not reported 9UT3379 Not reported Local Agency H20832-001 Aquifer used for drinking water supply Norem: Gasoline
	Site History: LUST: Global Id: Action Type:	Not reported T0607302140 ENFORCEMENT
	Date: Action:	10/15/1997 Closure/No Further Action Letter - #H20832-001
	Global Id: Action Type: Date: Action:	T0607302140 Other 10/04/1994 Leak Discovery
	Global Id: Action Type: Date: Action:	T0607302140 ENFORCEMENT 11/15/1994 Notice of Responsibility
	Global Id: Action Type: Date: Action:	T0607302140 Other 10/04/1994 Leak Stopped
	Global Id: Action Type: Date: Action:	T0607302140 ENFORCEMENT 11/12/1997 Closure/No Further Action Letter
	Global Id:	T0607302140

Database(s)

EDR ID Number EPA ID Number

Action Type: 0	Dther
	0/25/1994
	eak Reported
	ear reported
Global Id: T	0607302140
Action Type: 0	Dther
Date: 1	0/04/1994
Action: L	eak Began
JST:	
	0607302140
	Dpen - Case Begin Date
	0/04/1994
	0607302140
	Completed - Case Closed
Status Date: 1	1/12/1997
Name:	
	7-ELEVEN FOOD STORE #20611
Address:	9805 PROSPECT AV
City,State,Zip:	SANTEE, CA 920714329
Lead Agency:	SAN DIEGO COUNTY LOP
Case Type:	LUST Cleanup Site
Geo Track:	http://geotracker.waterboards.ca.gov/profile_report.asp?global_id=T0607302
Global Id:	T0607302599
Latitude:	32.8311665533502
Longitude:	-116.983403563499
Status:	Completed - Case Closed
Status Date:	10/22/2010
Case Worker:	CB
RB Case Number:	9UT3841
Local Agency:	SAN DIEGO COUNTY LOP
File Location:	Local Agency
Local Case Number:	H20832-002
Potential Media Affect:	Aquifer used for drinking water supply
Potential Contaminants of Concern	: Gasoline
Site History:	On October 22, 1998, product piping and dispensers were upgraded at
	the site. Soil samples collected during upgrades indicated elevated
	concentrations of petroleum hydrocarbons. Laboratory results
	indicated total petroleum hydrocarbons as gasoline (TPHg) ranging
	from below laboratory reporting limit (ND) to 4,800 milligrams per
	kilogram (mg/kg) and methyl tertiary butyl ether (MTBE)
	concentrations ranging from 0.007 to 0.16 mg/kg. As a result,
	Unauthorized Release Case H20832-002 was opened. Interim remedial
	action to remove free product from groundwater on a weekly basis
	occurred between February 1999 and May 1999, and on a quarterly basis
	between May 1999 and May 2000. During free product removal
	activities, a total of approximately 1,792 gallons of gasoline water
	mixture were removed. Site assessments to evaluate the extent of
	hydrocarbons in soil and groundwater occurred on and offsite between
	1998 and 2006. During these assessments, TPHg concentrations in soil
	ranged from ND to 4,800 mg/kg, Benzene concentrations ranged from ND
	to 4 mg/kg, and methyl tertiary butyl ether (MTBE) concentrations
	ranged from ND to 200 mg/kg. The site is located in a basin
	designated for beneficial uses for municipal, agricultural and
	assignated for beneficial uses for municipal, aynoutural anu

TC6133299.2s Page 70

7-11 STORE 20611 (Continued)

1000281973

flow direction is to the northwest at a gradient of approximately 0.01 ft/ft. Groundwater monitoring wells installed onsite and offsite have shown that groundwater has been impacted by the unauthorized release. Quarterly groundwater monitoring and sampling has been conducted at the site from March 1999 through March 2009. The maximum distance dissolved contaminants migrated from the site is approximately 1000 feet northwest of the site. Following remedial activities which were completed in 2006, the hydrocarbon impacts to groundwater have shown a decrease in dissolved phase concentrations to below MCLs in all wells. Feasibility testing was conducted onsite from December 1999 through January 2000, A Corrective Action Plan (CAP) that proposed air sparging with soil vapor extraction (SVE) and groundwater extraction was approved in June 2000. SVE began in September 2000 and continued intermittently until November 2004. A total of 3,843 pounds of hydrocarbons were estimated to be removed through SVE. Groundwater extraction began in August 2000 and continued until March 2006. A total of 1,517,870 gallons of groundwater was treated and discharged. To evaluate the effectiveness of remedial activities, soil verification sampling was conducted as part of the CAP. Total Xylene concentrations ranged from ND to 0.0081 mg/kg. All other fuel constituents were ND. Based on the confirmation sampling results, the consultant concludes that there does not appear to be any volume of soil impacted above 100 mg/kg at the site. A receptor search was conducted within \\% mile radius of the site as a part of the CAP. According to the consultant, no groundwater uses or production wells are in the vicinity of the site. The consultant concludes that the remedial alternative has been effective in removing hydrocarbon impacts in soil and groundwater. The consultant recommends no further action for this unauthorized release. DEH concurs with this recommendation.

LUST:

Global Id: Contact Type: Contact Name: Organization Name: Address: City: Email: Phone Number:

LUST:

Global Id: Action Type: Date: Action:

Global Id: Action Type: Date: Action:

Global Id: Action Type: Date: Action: T0607302599 Local Agency Caseworker CRAIG BURNETT

SAN DIEGO COUNTY LOP P.O. Box 129261 SAN DIEGO craig.burnett@sdcounty.ca.gov 8585056978

T0607302599 ENFORCEMENT 10/22/2010 Closure/No Further Action Letter

T0607302599 ENFORCEMENT 05/20/2010 Letter - Notice

T0607302599 Other 10/22/1998 Leak Discovery

Database(s)

EDR ID Number **EPA ID Number** 

#### 7-11 STORE 20611 (Continued)

Global Id: T0607302599 Action Type: Other 10/22/1998 Date: Action: Leak Stopped Global Id: T0607302599 REMEDIATION Action Type: Date: 07/01/2000 Action: Pump & Treat (P&T) Groundwater Global Id: T0607302599 Action Type: REMEDIATION 02/19/1999 Date: Action: Free Product Removal Global Id: T0607302599 REMEDIATION Action Type: Date: 08/24/2000 Action: Soil Vapor Extraction (SVE) Global Id: T0607302599 ENFORCEMENT Action Type: Date: 02/11/1999 Action: Notice of Responsibility Global Id: T0607302599 Action Type: ENFORCEMENT Date: 09/11/2008 Action: Technical Correspondence / Assistance / Other Global Id: T0607302599 Action Type: Other Date: 10/22/1998 Action: Leak Reported Global Id: T0607302599 Action Type: ENFORCEMENT Date: 07/09/2009 Action: Letter - Notice Global Id: T0607302599 Action Type: ENFORCEMENT Date: 03/05/2010 Action: Letter - Notice Global Id: T0607302599 Action Type: Other 10/22/1998 Date: Action: Leak Began LUST: T0607302599 Global Id: Open - Case Begin Date Status: Status Date: 10/22/1998 Global Id: T0607302599 Status: **Open - Remediation** 

## 1000281973

Database(s)

EDR ID Number EPA ID Number

1000281973

7-11 STORE 20611 (Continued)	
Status Date:	02/09/2000
Global Id: Status: Status Date:	T0607302599 Completed - Case Closed 10/22/2010
SAN DIEGO CO. SAM: Name:	7-ELEVEN FOOD STORE #20611
Address: City,State,Zip: Case Number: Agency: <b>Funding:</b> Facility Type: Facility Status: Date: Date Began:	9805 PROSPECT AV SANTEE, CA 920714329 H20832-001 DEH Site Assessment & Mitigation LOP - Federal Fund Drinking Water Aquifer Impacted Closed Case 11/12/1997 10/4/1994
Name: Address: City,State,Zip: Case Number: Agency: <b>Funding:</b> Facility Type: Facility Status: Date: Date Began:	7-ELEVEN FOOD STORE #20611 9805 PROSPECT AV SANTEE, CA 920714329 H20832-002 DEH Site Assessment & Mitigation <b>LOP - State Fund</b> Drinking Water Aquifer Impacted Remedial Action (Clean-Up) 8/11/2000 10/22/1998
HMMD SAN DIEGO: Name: Address: City,State,Zip: Permit Number: Business Type: EPA Id Number: APN: Last HMMD Inspection: Facility Telephone: Permit Status: Permit Expiration: Date Last Updated: Facility Mailing Address: Facility Mailing Address: Facility Mailing City: Facility Mailing State: Facility Mailing State: Facility Mailing Zip: UST Owner: Handle Regulated Hazmat: Own Or Operate UST: Subject To APSA: Generate Haz Waste: Treat Haz Waste:	7-ELEVEN FOOD STORE #20611 9805 PROSPECT AV SANTEE, CA 92071 120832 6HK28 CAD981407281 384-190-74-00 05/15/2003 619-449-5376 INAC 06/30/2004 11/02/2012 7-ELEVEN, INC. P O BOX 711 DALLAS TX 75221- 7-ELEVEN, INC Y Not reported Not reported Not reported Not reported Not reported Not reported Not reported

## 7-11 STORE 20611 (Continued)

Database(s)

EDR ID Number EPA ID Number

#### 7-11 STORE 20611 (Continued)

#### 1000281973

Violations Inactive Permits: Permit Number: 120832 Update Date: 11/02/2012 Inspection Date: 05/15/2003 Violation Code: 6HV3102 OPER. PERMIT NOT CURRENT/ONSITE Violation: Current Operating Permit not available at facility. 25284(a), Violation Citation: 25286(a); 2712(i); 68.1003 Activity: Inactive Permit Permit Number: 120832 Update Date: 11/02/2012 Inspection Date: 05/15/2003 Violation Code: 6HV3110 NO ANNUAL CERT OF ATG AND SENSORS Violation: Violation Citation: Annual certification for ATG and/or sensors not completed (existing tank systems only). 2641(j), 2638 Inactive Permit Activity: 120832 Permit Number: Update Date: 11/02/2012 Inspection Date: 05/15/2003 Violation Code: 6HV3112 2NDRY CONT TEST NOT DONE (6/36 MOS.) Violation: Violation Citation: Secondary containment testing not conducted at 6months/36 months. 25284.1; 2637(a) Inactive Permit Activity: UST: UST Name: UNDERGROUND TANK 120832 T001 Last Update: 2012-11-02 14:17:38 Permit Number: 120832 Tank Type: SINGLE WALL Additional Id: RT1120/AT4935 Capacity Gallons: 10000 UST Contents: **REGULAR UNLEADED** Other Content Info: **REGULAR UNLEADED Reg Status:** REMOVED Remove Close Date: 2003-11-13 00:00:00 Year Installed: 1979-01-01 00:00:00 Pipe Type: DOUBLE WALL **Delivery System:** PRESSURE Monitor Code: 15 SW TANK DW PRESSURE PIPE W/ SHUTOFF AND ALARM ON LLD AND CERTIFIED UST Monitor Method: ATG: IN-TANK TEST MONTHLY UST Name: UNDERGROUND TANK 120832 T002 Last Update: 2012-11-02 14:17:38 Permit Number: 120832 Tank Type: SINGLE WALL Additional Id: RT1120/AT4935 Capacity Gallons: 10000 UST Contents: MIDGRADE UNLEADED Other Content Info: MIDGRADE UNLEADED REMOVED Reg Status: Remove Close Date: 2003-11-13 00:00:00

Database(s)

EDR ID Number EPA ID Number

7-11 STORE 20611 (Continued)		1000281973
Year Installed:	1979-01-01 00:00:00	
Pipe Type:	DOUBLE WALL	
	PRESSURE	
	15	
	SW TANK DW PRESSURE PIPE W/ ATG: IN-TANK TEST MONTHLY	SHUTOFF AND ALARM ON LLD AND CERTIFIED
UST Name:	UNDERGROUND TANK 120832 T003	
Last Update:	2012-11-02 14:17:38	
	120832	
51	SINGLE WALL	
	RT1120/AT4935 10000	
	PREMIUM UNLEADED	
	PREMIUM UNLEADED	
	REMOVED	
5	2003-11-13 00:00:00	
Year Installed:	1979-01-01 00:00:00	
	DOUBLE WALL	
, ,	PRESSURE	
UST Monitor Method:		SHUTOFF AND ALARM ON LLD AND CERTIFIED
	ATG: IN-TANK TEST MONTHLY	
HIST UST:		
Name:	7-ELEVEN FOOD STORE #20611	
Address:	9805 PROSPECT AVE	
City,State,Zip:	SANTEE, CA 92071	
File Number: URL:	Not reported Not reported	
Region:	STATE	
Facility ID:	00000010228	
Facility Type:	Gas Station	
Other Type:	Not reported	
Contact Name:	FRANCHISEE/CONSIGNEE ROBE	RT SC
Telephone:	6195798711	
Owner Name:	THE SOUTHLAND CORPORATION	N
Owner Address: Owner City,St,Zip:	7839 UNIVERSITY AVENUE LA MESA, CA 92041	
Total Tanks:	0003	
Tank Num:	001	
Container Num:	20611-1	
Year Installed:	1979	
Tank Capacity:	00009528	
Tank Used for:	PRODUCT	
Type of Fuel:	UNLEADED	
Container Construction Thickness		
Leak Detection:	Stock Inventor	
Tank Num:	002	
Container Num:	20611-2	
Year Installed:	1979	
Tank Capacity:	00009528	
Tank Used for:	PRODUCT	
Type of Fuel:	REGULAR	

Database(s)

EDR ID Number EPA ID Number

# 7-11 STORE 20611 (Continued)

Site Code: Latitude:

Longitude:

Order No:

Effective Date:

Waste Discharge System No:

Owner: Enf Type: Swat R:

Flag:

11 STORE 20611 (Continued)			
Container Construction Thickness:	0.25		
Leak Detection:	Stock Inventor		
Tank Num:	003		
Container Num:	20611-3		
Year Installed:	1979		
Tank Capacity:	00009528		
Tank Used for:	PRODUCT		
Type of Fuel:	PREMIUM		
Container Construction Thickness:	0.25		
Leak Detection:	Stock Inventor		
CORTESE: Name: Address: City,State,Zip: Region: Envirostor Id: Global ID: Site/Facility Type: Cleanup Status: Status Date: Site Code: Latitude: Longitude: Owner: Enf Type: Swat R: Flag: Order No: Waste Discharge System No: Effective Date: Region 2: WID Id: Solid Waste Id No: Waste Management Uit Name:	7-ELEVEN FOOD STORE #20611 9805 PROSPECT AV SANTEE, CA 920714329 CORTESE Not reported T0607302140 LUST CLEANUP SITE COMPLETED - CASE CLOSED Not reported Not reported		
File Name:	Active Open		
Name:	7-ELEVEN FOOD STORE #20611		
Address:	9805 PROSPECT AV		
City,State,Zip:	SANTEE, CA 920714329		
Region:	CORTESE		
Envirostor Id:	Not reported		
Global ID:	T0607302599		
Site/Facility Type:	LUST CLEANUP SITE		
Cleanup Status:	COMPLETED - CASE CLOSED		
Status Date:	Not reported		
Site Code:	Not reported		
Latitude:	Not reported		

Not reported

Not reported Not reported

Not reported Not reported

Not reported

Not reported

Not reported

active

100	028	1973
-----	-----	------

Database(s) EPA

EDR ID Number EPA ID Number

7-11 STORE 20611 (Continued)	
Region 2: WID Id: Solid Waste Id No: Waste Management Uit Name: File Name:	Not reported Not reported Not reported Active Open
EMI: Name: Address: City,State,Zip: Year: County Code: Air Basin: Facility ID: Air District Name: SIC Code: Air District Name: Community Health Air Pollution Info Consolidated Emission Reporting Ru Total Organic Hydrocarbon Gases T Reactive Organic Gases Tons/Yr: Carbon Monoxide Emissions Tons/Yr: NOX - Oxides of Nitrogen Tons/Yr: SOX - Oxides of Sulphur Tons/Yr: Particulate Matter Tons/Yr: Part. Matter 10 Micrometers and Sm	ule: Not reported ons/Yr: 0 0 ir: 0 0 0 0
Name: Address: City,State,Zip: Year: County Code: Air Basin: Facility ID: Air District Name: SIC Code: Air District Name: Community Health Air Pollution Info Consolidated Emission Reporting Ru Total Organic Hydrocarbon Gases T Reactive Organic Gases Tons/Yr: Carbon Monoxide Emissions Tons/Yr NOX - Oxides of Nitrogen Tons/Yr: SOX - Oxides of Sulphur Tons/Yr: Particulate Matter Tons/Yr:	ule: Not reported ons/Yr: 0.4925074 0.4925074 'r: 0 0 0 0 0
Name: Address: City,State,Zip: Year: County Code: Air Basin: Facility ID: Air District Name: SIC Code: Air District Name:	SOUTHLAND PROSPECT AVE SANTE 9805 PROSPECT AV SANTEE, CA 2005 37 SD 2108 SD 5541 SAN DIEGO COUNTY APCD

Database(s)

EDR ID Number EPA ID Number

## 7-11 STORE 20611 (Continued)

Community Health Air Pollution Info System:	Not reported	
Consolidated Emission Reporting Rule:	Not reported	
Total Organic Hydrocarbon Gases Tons/Yr:	.4925074	
Reactive Organic Gases Tons/Yr:	.4925074	
Carbon Monoxide Emissions Tons/Yr:	0	
NOX - Oxides of Nitrogen Tons/Yr:	0	
SOX - Oxides of Sulphur Tons/Yr:	0	
Particulate Matter Tons/Yr:	0	
Part. Matter 10 Micrometers and Smllr Tons/Yr:0		

Name: Address: City,State,Zip: Year: County Code:	SOUTHLAND PROSPECT AVE SANTE 9805 PROSPECT AV SANTEE, CA 92071 2006 37		
Air Basin:	SD		
Facility ID:	2108		
Air District Name:	SD		
SIC Code:	5541		
Air District Name:	SAN DIEGO COUNTY APCD		
Community Health Air Pollution Info System:	Not reported		
Consolidated Emission Reporting Rule:	Not reported		
Total Organic Hydrocarbon Gases Tons/Yr:	.4925074		
Reactive Organic Gases Tons/Yr:	.4925074		
Carbon Monoxide Emissions Tons/Yr:	0		
NOX - Oxides of Nitrogen Tons/Yr:	0		
SOX - Oxides of Sulphur Tons/Yr:	0		
Particulate Matter Tons/Yr:	0		
Part. Matter 10 Micrometers and Smllr Tons/Yr:0			

#### ENF:

Name: Address: City,State,Zip: Region: Facility Id: Agency Name: Place Type: Place Subtype: Facility Type: Agency Type: # Of Agencies: Place Latitude: Place Longitude: SIC Code 1: SIC Desc 1: SIC Code 2: SIC Desc 2: SIC Code 3: SIC Desc 3: NAICS Code 1: NAICS Desc 1: NAICS Code 2: NAICS Desc 2: NAICS Code 3: NAICS Desc 3: # Of Places:

7-11 STORE 20611 9805 PROSPECT SANTEE, CA 92071 9 203548 Southland Corporation Portland Facility Not reported All other facilities Privately-Owned Business 1 32.831402 -116.983569 5541 **Gasoline Service Stations** Not reported 1

#### 1000281973

Database(s)

EDR ID Number EPA ID Number

1000281973

#### 7-11 STORE 20611 (Continued)

Source Of Facility: Design Flow: Threat To Water Quality: Complexity: Pretreatment: Facility Waste Type: Facility Waste Type 2: Facility Waste Type 3: Facility Waste Type 4: Program: Program Category1: Program Category2: # Of Programs: WDID: Reg Measure Id: Reg Measure Type: Region: Order #: Npdes# CA#: Major-Minor: Npdes Type: Reclamation: Dredge Fill Fee: 301H: Application Fee Amt Received: Status: Status Date: Effective Date: Expiration/Review Date: Termination Date: WDR Review - Amend: WDR Review - Revise/Renew: WDR Review - Rescind: WDR Review - No Action Required: WDR Review - Pending: WDR Review - Planned: Status Enrollee: Individual/General: Fee Code: Direction/Voice: Enforcement Id(EID): Region: Order / Resolution Number: Enforcement Action Type: Effective Date: Adoption/Issuance Date: Achieve Date: Termination Date: ACL Issuance Date: EPL Issuance Date: Status: Title: Description: Program: Latest Milestone Completion Date: # Of Programs1: **Total Assessment Amount:** 

**Reg Meas** 0.4 3 А N - POTW does not have EPA approved pretreatment prog. Miscellaneous Not reported Not reported Not reported NPDNONMUNIPRCS NPDESWW NPDESWW 9 00000904 214030 Enrollee 9 01-096 CAG919002 Not reported Not reported N - No Not reported Not reported Not reported Historical 04/21/2000 04/21/2000 Not reported 10/09/2001 Not reported Not reported Not reported Not reported Not reported Not reported Y Т Not reported Passive 238322 9 R9-2001-0295 Admin Civil Liability 10/24/2001 Not reported 10/24/2001 Not reported Not reported Not reported Historical Enforcement - 9 00000904 MMP for two chronic violations from January to May of 2001. NPDNONMUNIPRCS 1/21/2003 1 6000

0 6000 Database(s)

EDR ID Number EPA ID Number

#### 7-11 STORE 20611 (Continued)

Initial Assessed Amount: Liability \$ Amount: Project \$ Amount: Liability \$ Paid: Project \$ Completed: Total \$ Paid/Completed Amount:

Name: Address: City,State,Zip: Region: Facility Id: Agency Name: Place Type: Place Subtype: Facility Type: Agency Type: # Of Agencies: Place Latitude: Place Longitude: SIC Code 1: SIC Desc 1: SIC Code 2: SIC Desc 2: SIC Code 3: SIC Desc 3: NAICS Code 1: NAICS Desc 1: NAICS Code 2: NAICS Desc 2: NAICS Code 3: NAICS Desc 3: # Of Places: Source Of Facility: Design Flow: Threat To Water Quality: Complexity: Pretreatment: Facility Waste Type: Facility Waste Type 2: Facility Waste Type 3: Facility Waste Type 4: Program: Program Category1: Program Category2: # Of Programs: WDID: Reg Measure Id: Reg Measure Type: Region: Order #: Npdes# CA#: Major-Minor: Npdes Type: **Reclamation:** Dredge Fill Fee: 301H:

0 6000 0 6000 7-11 STORE 20611 9805 PROSPECT SANTEE, CA 92071 9 203548 Southland Corporation Portland Facility Not reported All other facilities Privately-Owned Business 32.831402 -116.983569 5541 **Gasoline Service Stations** Not reported Reg Meas 0.4 3 А N - POTW does not have EPA approved pretreatment prog. Miscellaneous Not reported Not reported Not reported NPDNONMUNIPRCS NPDESWW NPDESWW 9 00000904 214030 Enrollee 9 01-096 CAG919002 Not reported Not reported N - No Not reported Not reported

## 1000281973

Database(s)

EDR ID Number EPA ID Number

1000281973

#### 7-11 STORE 20611 (Continued)

Application Fee Amt Received: Not reported Historical Status: 04/21/2000 Status Date: Effective Date: 04/21/2000 Expiration/Review Date: Not reported 10/09/2001 Termination Date: Not reported WDR Review - Amend: Not reported WDR Review - Revise/Renew: WDR Review - Rescind: Not reported WDR Review - No Action Required: Not reported WDR Review - Pending: Not reported WDR Review - Planned: Not reported Status Enrollee: Y Individual/General: I Fee Code: Not reported Direction/Voice: Passive Enforcement Id(EID): 236288 Region: 9 Order / Resolution Number: R9-2001-0236 Admin Civil Liability Enforcement Action Type: Effective Date: 08/07/2001 Adoption/Issuance Date: Not reported Achieve Date: 10/12/2001 Termination Date: Not reported ACL Issuance Date: Not reported EPL Issuance Date: Not reported Status: Withdrawn Title: Enforcement - 9 00000904 Complaint 2001-236 issued for MMPs against Southland Corp Description: for \$6000, company plans to pay NPDNONMUNIPRCS Program: Latest Milestone Completion Date: 10/12/2001 # Of Programs1: 1 **Total Assessment Amount:** 0 Initial Assessed Amount: 0 Liability \$ Amount: 0 Project \$ Amount: 0 Liability \$ Paid: 0 Project \$ Completed: 0 Total \$ Paid/Completed Amount: 0 7-11 STORE 20611 Name: Address: 9805 PROSPECT City,State,Zip: SANTEE, CA 92071 Region: 9 Facility Id: 203548 Agency Name: Southland Corporation Portland Place Type: Facility Place Subtype: Not reported Facility Type: All other facilities Agency Type: **Privately-Owned Business** # Of Agencies: Place Latitude: 32.831402 Place Longitude: -116.983569 SIC Code 1: 5541 SIC Desc 1: Gasoline Service Stations SIC Code 2: Not reported

Not reported

Database(s)

EDR ID Number EPA ID Number

1000281973

#### 7-11 STORE 20611 (Continued)

SIC Desc 2: SIC Code 3: SIC Desc 3: NAICS Code 1: NAICS Desc 1: NAICS Code 2: NAICS Desc 2: NAICS Code 3: NAICS Desc 3: # Of Places: Source Of Facility: Design Flow: Threat To Water Quality: Complexity: Pretreatment: Facility Waste Type: Facility Waste Type 2: Facility Waste Type 3: Facility Waste Type 4: Program: Program Category1: Program Category2: # Of Programs: WDID: Reg Measure Id: Reg Measure Type: Region: Order #: Npdes# CA#: Major-Minor: Npdes Type: Reclamation: Dredge Fill Fee: 301H: Application Fee Amt Received: Status: Status Date: Effective Date: Expiration/Review Date: Termination Date: WDR Review - Amend: WDR Review - Revise/Renew: WDR Review - Rescind: WDR Review - No Action Required: WDR Review - Pending: WDR Review - Planned: Status Enrollee: Individual/General: Fee Code: Direction/Voice: Enforcement Id(EID): Region: Order / Resolution Number: Enforcement Action Type: Effective Date: Adoption/Issuance Date: Achieve Date:

Notrep	
Not rep	orted
Not rep	orted
Not rep	orted
Not rep	
Not rep	oned
1 D M	
Reg Me	eas
0.4	
3	
A	
N - PO	TW does not have EPA approved pretreatment prog.
Miscell	aneous
Not rep	orted
Not rep	orted
Not rep	
•	DNMUNIPRCS
NPDES	
NPDES	
1	
9 0000	10004
214030	
Enrolle	9
9	
01-096	
CAG91	
Not rep	
Not rep	orted
N - No	
Not rep	orted
Not rep	orted
Not rep	orted
Historic	
04/21/2	000
04/21/2	000
Not rep	
10/09/2	
Not rep	
Not rep	
Not rep	
Not rep	
Not rep	
Not rep	uneu
Y	
Not rep	
Passive	
235677	
9	
UNKNO	DWN
Staff Er	nforcement Letter
03/14/2	
Not rep	orted
Not rep	

Database(s) EPA ID Nu

EDR ID Number EPA ID Number

## 1000281973

#### 7-11 STORE 20611 (Continued) Termination Date: 03/14/2001 Not reported ACL Issuance Date: EPL Issuance Date: Not reported Status: Historical Enforcement - 9 00000904 Title: Description: Total Nitrogen and Phosphorus levels exceeded the discharge limits set forth by Order No. 96-41. NPDNONMUNIPRCS Program: Latest Milestone Completion Date: Not reported # Of Programs1: 1 **Total Assessment Amount:** 0 Initial Assessed Amount: 0 Liability \$ Amount: 0 Project \$ Amount: 0 Liability \$ Paid: 0 Project \$ Completed: 0 Total \$ Paid/Completed Amount: 0 HIST CORTESE: 7-ELEVEN #20611 edr\_fname: edr\_fadd1: 9805 PROSPECT City,State,Zip: SANTEE, CA 92071 Region: CORTESE Facility County Code: 37 Reg By: **LTNKA** Reg Id: 9UT3841 edr fname: SOUTHLAND 7-11 STORE NO.2 edr\_fadd1: 9805 PROSPECT City,State,Zip: SANTEE, CA 92071 CORTESE Region: Facility County Code: 37 Reg By: LTNKA Reg Id: 9UT3379 SAN DIEGO CO LOP: 7-ELEVEN FOOD STORE #20611 Name: 9805 PROSPECT AVE Address: City,State,Zip: SANTEE, CA 92071 Record ID: DEH1994-LSAM-H20832-001 **Record Status:** Completed Opened Date: 10/25/1994 Parcel Number: 384-190-74-00 Case Type: LOP - Local Oversight Program Historical Name: SOUTHLAND 7-11 STORE NO.20611 SWRCB Global ID: T0607302140 Funding: F - LOP Federal Fund Lead Agency: DEH/SAM Lead Agency Date: 10/25/1994 Census Tract: 162.02 Community: Santee SANTEE Jurisdiction: Watershed Basin Number: 907.13 Water Purveyor: PADRE DAM MUNICIPAL WATER DISTRICT Fire Agency: PADRE DAM MUNICIPAL WATER DISTRICT Latitude: 32.8310119

-116.9833145

-116.983569

Database(s)

EDR ID Number EPA ID Number

#### 7-11 STORE 20611 (Continued)

Longitude: X MapCoord: Y MapCoord: Name: Address: City,State,Zip: Record ID: **Record Status:** Opened Date: Parcel Number: Case Type: Historical Name: SWRCB Global ID: Funding: Lead Agency: Lead Agency Date: Census Tract: Community: Jurisdiction: Watershed Basin Number: Water Purveyor: Fire Agency: Latitude: Longitude: X MapCoord: Y MapCoord: CIWQS: Name: Address: City,State,Zip: Agency: Agency Address: Place/Project Type: SIC/NAICS: Region: Program: **Regulatory Measure Status:** Regulatory Measure Type: Order Number: WDID: NPDES Number: Adoption Date: Effective Date: Termination Date: Expiration/Review Date: Design Flow: Major/Minor: Complexity: TTWQ: Enforcement Actions within 5 years: Violations within 5 years: Latitude: Longitude:

6336405.388 1882945.235 7-ELEVEN FOOD STORE #20611 9805 PROSPECT AVE SANTEE, CA 92071 DEH1998-LSAM-H20832-002 Completed 10/22/1998 384-190-74-00 LOP - Local Oversight Program 7-ELEVEN 20611 T0607302599 S - LOP State Fund DEH/SAM 02/04/1999 162.02 Santee SANTEE 907.13 PADRE DAM MUNICIPAL WATER DISTRICT PADRE DAM MUNICIPAL WATER DISTRICT 32.8310119 -116.9833145 6336405.388 1882945.235

7-11 STORE 20611 9805 PROSPECT SANTEE, CA 92071 Southland Corporation Portland 10220 Southwest Greenburg Road 470, Portland, OR 97223 Other 5541 9 NPDNONMUNIPRCS Historical Enrollee 01-096 9 00000904 CAG919002 Not reported 04/21/2000 10/09/2001 Not reported 0.4 Not reported А 3 0 0 32.831402

Database(s)

EDR ID Number EPA ID Number

#### 7-11 STORE 20611 (Continued)

1000281973

CERS: 7-ELEVEN FOOD STORE #20611 Name: 9805 PROSPECT AV Address: City,State,Zip: SANTEE, CA 920714329 Site ID: 234320 CERS ID: T0607302140 CERS Description: Leaking Underground Storage Tank Cleanup Site Affiliation: Affiliation Type Desc: Local Agency Caseworker CRAIG BURNETT - SAN DIEGO COUNTY LOP Entity Name: Entity Title: Not reported Affiliation Address: P.O. Box 129261 Affiliation City: SAN DIEGO Affiliation State: CA Affiliation Country: Not reported Affiliation Zip: Not reported 8585056978 Affiliation Phone: Name: 7-ELEVEN FOOD STORE #20611 Address: 9805 PROSPECT AV City,State,Zip: SANTEE, CA 920714329 Site ID: 234320 CERS ID: T0607302599 CERS Description: Leaking Underground Storage Tank Cleanup Site Affiliation: Affiliation Type Desc: Local Agency Caseworker CRAIG BURNETT - SAN DIEGO COUNTY LOP Entity Name: Entity Title: Not reported Affiliation Address: P.O. Box 129261 Affiliation City: SAN DIEGO Affiliation State: CA Affiliation Country: Not reported Affiliation Zip: Not reported Affiliation Phone: 8585056978 7-11 STORE 20611 Name: 9805 PROSPECT Address: City,State,Zip: SANTEE, CA 92071 Site ID: 348462 CERS ID: 203548 NPDES Wastewater and Stormwater **CERS** Description: Violations: Site ID: 348462 Site Name: 7-11 Store 20611 Violation Date: 11-30-2000 Citation: California Water Code Violation Description: Not reported Violation Notes: In October 2000, copper exceeded the permit limit. Violation Division: Water Boards Violation Program: NPDNONMUNI Violation Source: CIWQS Site ID: 348462

Database(s) EPA ID N

EDR ID Number EPA ID Number

#### 7-11 STORE 20611 (Continued)

Violation Description:

Site Name:

Citation:

Site ID:

Site Name:

Violation Date: Citation:

Violation Notes:

Violation Division:

Violation Program:

Violation Source:

Site ID:

Citation:

Site ID:

Citation:

Site ID:

Site ID:

Citation:

Site Name:

Violation Date:

Site Name:

Violation Date: Citation:

Violation Notes:

Violation Division:

Violation Program:

Violation Source:

Violation Description:

Site Name:

Violation Date:

Violation Notes:

Violation Division:

Violation Program: Violation Source:

Violation Description:

Site Name:

Violation Date:

Violation Notes:

Violation Division:

Violation Program:

Violation Source:

Violation Description:

Violation Description:

Violation Date:

Violation Notes:

Violation Division:

Violation Program: Violation Source:

1000281973 7-11 Store 20611 03-14-2001 California Water Code Not reported Total Nitrogen values (12 mg/l) for sample collected on Jan. 8, 2001 exceeded the discharge limit. Water Boards NPDNONMUNI CIWQS 348462 7-11 Store 20611 08-09-2001 California Water Code Not reported The chronic toxicity of 2.0 TUc exceeded the daily max. limit of 1.0 TCu (Fathead Minnow Larval Survival and Growth Test). Water Boards NPDNONMUNI CIWQS 348462 7-11 Store 20611 05-30-2001 California Water Code Not reported PH levels of 8.6 for effluent collected April 30, 2001, exceeded discharge limits (pH range of 6.5 - 8.5 allowed). Water Boards NPDNONMUNI CIWQS 348462 7-11 Store 20611 10-30-2000 California Water Code Not reported In July-September 2000, the ceriodaphnia reproduction portion of the chronic toxicity test exceeded the permit limit. Water Boards NPDNONMUNI CIWQS 348462 7-11 Store 20611 11-30-2000 California Water Code Not reported In October 2000, total nitrogen exceeded the permit limit. Water Boards NPDNONMUNI CIWQS 348462 7-11 Store 20611 03-14-2001 California Water Code

EDR ID Number Database(s) **EPA ID Number** 

#### 7-11 STORE 20611 (Continued)

1000281973

Violation Description: Not reported Total phosphorus (1.6 mg/L) exceeded the discharge limit of 0.2 mg/L. Violation Notes: Water Boards Violation Division: NPDNONMUNI Violation Program: Violation Source: CIWQS 348462 Site ID: Site Name: 7-11 Store 20611 Violation Date: 05-08-2001 Citation: California Water Code Violation Description: Not reported THE REPORT DID NOT INCLUDE pH ANALYSES ON THE EFFLUENT SAMPLE. Violation Notes: Violation Division: Water Boards Violation Program: NPDNONMUNI Violation Source: CIWQS Site ID: 348462 7-11 Store 20611 Site Name: Violation Date: 07-18-2001 California Water Code Citation: Violation Description: Not reported Violation Notes: The pH of 8.9 for effluent samples # 1 and # 3, collected on May 2, 2001, exceeded the limit of 8.5 (Order No. 96-41). Violation Division: Water Boards NPDNONMUNI Violation Program: Violation Source: CIWQS Site ID: 348462 7-11 Store 20611 Site Name: Violation Date: 05-30-2001 California Water Code Citation: Violation Description: Not reported Violation Notes: Total Nitrogen levels of 13 mg/L for effluent collected April 2, 2001, exceeded discharge limit of 2.0 mg/L. Violation Division: Water Boards NPDNONMUNI Violation Program: Violation Source: CIWQS Enforcement Action: Site ID: 348462 7-11 Store 20611 Site Name: Site Address: 9805 PROSPECT Site City: SANTEE Site Zip: 92071 Enf Action Date: 03-14-2001 Enf Action Type: Staff Enforcement Letter (Informal) Enf Action Description: Staff Enforcement Letter (Informal) Enf Action Notes: Not reported Water Boards Enf Action Division: Enf Action Program: UNSPEC Enf Action Source: CIWQS Site ID: 348462 Site Name: 7-11 Store 20611 Site Address: 9805 PROSPECT Site City: SANTEE Site Zip: 92071

Database(s)

EDR ID Number EPA ID Number

#### 7-11 STORE 20611 (Continued)

#### 1000281973

Enf Action Date: Enf Action Type: Enf Action Description: Enf Action Notes: Enf Action Division: Enf Action Program: Enf Action Source:	08-07-2001 Administrative Enforcement with Penality Administrative Enforcement with Civil Liability (Penality) Not reported Water Boards UNSPEC CIWQS
Site ID:	348462
Site Name:	7-11 Store 20611
Site Address:	9805 PROSPECT
Site City:	SANTEE
Site Zip:	92071
Enf Action Date:	10-24-2001
Enf Action Type:	Administrative Enforcement with Penality
Enf Action Description:	Administrative Enforcement with Civil Liability (Penality)
Enf Action Notes:	Not reported
Enf Action Division:	Water Boards
Enf Action Program:	UNSPEC
Enf Action Source:	CIWQS

D16	SOUTHLAND 7-11 STORE NO.20611
NE	9805 PROSPECT AVE
1/4-1/2	SANTEE, CA 92071
0.462 mi.	

#### Site 3 of 3 in cluster D

Relative: Lower Actual:

350 ft.

2438 ft.

LUST REG 9: Region: 9 Status: Case Closed 9UT3379 Case Number: Local Case: H20832-001 Unleaded Gasoline Substance: Qty Leaked: 0 Abate Method: Not reported Local Agency: San Diego How Found: Other Means How Stopped: Other Means Source: Unknown Cause: Unknown Lead Agency: Local Agency Other ground water affected Case Type: 10/04/1994 Date Found: Date Stopped: 10/04/1994 Confirm Date: 11 Submit Workplan: Not reported Prelim Assess: 11/15/1994 Desc Pollution: Not reported Remed Plan: 11 Remed Action: Not reported Began Monitor: Not reported Release Date: 10/25/1994 Enforce Date: 11/15/94 Closed Date: 11/12/97 Enforce Type: SEL Pilot Program: LOP Basin Number: 907.14

LUST S100731756 N/A

Map ID	
Direction	
Distance	
Elevation	Site

Database(s)

EDR ID Number EPA ID Number

	SOUTHLAND 7-11 STORE N	O 20611 (Continued)		S100731756
	GW Depth: 7.3' Beneficial Use: MUI NPDES Number: Not Priority: 2A File Dispn: Adm Interim Remedial Actions Cleanup and Abatement	NBU reported ninistratively opened on database, however no f s: Not reported	file physically exists	
17 NE 1/2-1 0.512 mi. 2704 ft.	HOGAN'S HYDRAULICS 8656 CUYAMACA ST SANTEE, CA 92071		ENVIROSTOR LUST SAN DIEGO CO. SAM CPS-SLIC San Diego Co. HMMD	S105692662 N/A
Relative:			SAN DIEGO CO LOP	
Lower	ENVIROSTOR:			
Actual: 348 ft.	Name: Address: City,State,Zip: Facility ID: Status: Status Date: Site Code: Site Type: Site Type Detailed: Acres: NPL: Regulatory Agencies: Lead Agency: Program Manager: Supervisor: Division Branch: Assembly: Senate: Special Program: Restricted Use: Site Mgmt Req: Funding: Latitude: Longitude: APN: Past Use: Potential COC: Confirmed COC:	CONEEN PROPERTY 8656 CUYAMACA ST. SANTEE, CA 92071 37000066 Refer: 1248 Local Agency 06/14/2000 Not reported Evaluation 0 NO SAN DIEGO COUNTY SAN DIEGO COUNTY SAN DIEGO COUNTY Not reported Referred - Not Assigned Cleanup Cypress 71 38 Not reported NO NONE SPECIFIED Not Applicable 32.83258 -116.9838 38431136 NONE SPECIFIED NONE SPECIFIED NONE SPECIFIED NONE SPECIFIED NONE SPECIFIED NONE SPECIFIED NONE SPECIFIED NONE SPECIFIED		
	Potential Description:	NONE SPECIFIED		
	Alias Name:	38431136		
	Alias Type: Alias Name:	APN 27000066		
	Alias Name: Alias Type:	37000066 Envirostor ID Number		
	Completed Info: Completed Area Name:	PROJECT WIDE		

Completed Area Name:PROJECT WIDECompleted Sub Area Name:Not reportedCompleted Document Type:SB 1248 NotificationCompleted Date:06/17/2000Comments:SB 1248 SAN DIEGO COUNTY

Database(s)

EDR ID Number EPA ID Number

Future Area Name:	Not reported
Future Sub Area Name:	Not reported
Future Document Type:	Not reported
Future Due Date:	Not reported
Schedule Area Name:	Not reported
Schedule Sub Area Name:	Not reported
Schedule Document Type:	Not reported
Schedule Due Date:	Not reported
Schedule Revised Date:	Not reported
LUST:	
Name:	HOGAN'S HYDRAULICS
Address:	8656 CUYAMACA ST
City,State,Zip:	SANTEE, CA 920714292
Lead Agency:	SAN DIEGO COUNTY LOP
Case Type:	LUST Cleanup Site
Geo Track:	http://geotracker.waterboards.ca.gov/profile_report.asp?global_id=T06073
Global Id:	T0607300040
Latitude:	32.8333808
Longitude:	-116.9838898
Status:	Completed - Case Closed
Status Date:	10/05/2000
Case Worker:	SW
RB Case Number:	9UT1019
Local Agency:	SAN DIEGO COUNTY LOP
File Location:	Local Agency
Local Case Number:	H08416-001
Potential Media Affect:	
Potential Contaminants of Co	Aquifer used for drinking water supply
Site History:	Not reported
-	Not reported
LUST: Global Id:	T0607300040
Contact Type:	Local Agency Caseworker
Contact Name:	SCOTT WELDON
Organization Name:	SAN DIEGO COUNTY LOP
Address:	P.O. Box 129261
City:	San Diego
Email:	scott.weldon@sdcounty.ca.gov
Phone Number:	Not reported
LUST:	
Global Id:	T0607300040
Action Type:	ENFORCEMENT
Date:	07/18/1988
Action:	Notice of Responsibility
Global Id:	T0607300040
Action Type:	Other
Date:	06/15/1988
Action:	Leak Discovery
Global Id:	T0607300040
Action Type:	Other
Date:	07/26/1988
Action:	Leak Stopped

Database(s)

EDR ID Number EPA ID Number

## HOGAN'S HYDRAULICS (Continued)

OGAN'S HYDRAULICS (Contin	ued)
Global Id:	T0607300040
Action Type:	Other
Date:	07/14/1988
Action:	Leak Reported
Global Id:	T0607300040
Action Type:	ENFORCEMENT
Date:	09/22/2000
Action:	Closure/No Further Action Letter
Global Id:	T0607300040
Action Type:	Other
Date:	06/15/1988
Action:	Leak Began
LUST: Global Id:	T0607300040
Status:	Open - Case Begin Date
Status Date:	06/15/1988
Global Id:	T0607300040
Status:	Completed - Case Closed
Status Date:	10/05/2000
SAN DIEGO CO. SAM: Name:	HOGAN'S HYDRAULICS
Address:	8656 CUYAMACA ST
City,State,Zip:	SANTEE, CA 920714292
Case Number:	H08416-001
Agency:	DEH Site Assessment & Mitigation
Funding:	LOP - Federal Fund
Facility Type:	Drinking Water Aquifer Impacted
Facility Status:	Closed Case
Date:	10/5/2000
Date Began:	6/15/1988
Name:	HOGAN'S HYDRAULICS
Address:	8656 CUYAMACA ST
City,State,Zip:	SANTEE, CA 920714292
Case Number:	H08416-002
Agency: Funding:	DEH Site Assessment & Mitigation Private - VAP Driveling Water Aquifer Imported
Facility Type:	Drinking Water Aquifer Impacted
Facility Status:	Closed Case
Date:	10/5/2000
Date Began:	4/13/2000
CPS-SLIC: Name:	HOGAN'S HYDRAULICS
Address:	8656 CUYAMACA ST
City,State,Zip:	SANTEE, CA 920714292
Region:	STATE
Facility Status:	Completed - Case Closed
Status Date:	10/05/2000
Global Id:	T0608160690

## S105692662

Database(s)

EDR ID Number **EPA ID Number** 

S105692662

#### HOGAN'S HYDRAULICS (Continued)

Lead Agency: Lead Agency Case Number: Latitude: Longitude: Case Type: Case Worker: Local Agency: RB Case Number: File Location: Potential Media Affected: Potential Contaminants of Concern:	•
Site History:	Not reported

Click here to access the California GeoTracker records for this facility:

HMMD SAN DIEGO: HOGAN'S HYDRAULICS Name: Address: 8656 CUYAMACA ST City,State,Zip: SANTEE, CA 92071 Permit Number: 108416 Business Type: 6HK26 EPA Id Number: CAL000160331 APN: 384-311-34-00 Last HMMD Inspection: 01/14/2003 Facility Telephone: 619-562-0497 Permit Status: CHNG Permit Expiration: 12/31/2002 Date Last Updated: 11/02/2012 Facility Owner: DERRELL CARRIGER Facility Mailing Address: 8656 W CUYAMACA ST Facility Mailing City: SANTEE Facility Mailing State: CA Facility Mailing Zip: 92071-4292 UST Owner: CONEEN FAMILY TRUST Handle Regulated Hazmat: Y Own Or Operate UST: Not reported Subject To APSA: Not reported Generate Haz Waste: Υ Treat Haz Waste: Not reported Generate Medical Waste: Not reported UST: UST Name: UNDERGROUND TANK 108416 T001 Last Update: 2012-11-02 14:17:38 Permit Number: 108416 SINGLE WALL Tank Type: Additional Id: 1 Capacity Gallons: 550 UST Contents: Not reported Other Content Info: WASTE OIL REMOVED **Reg Status:** Remove Close Date: 1988-07-29 00:00:00 Not reported Year Installed: Pipe Type: Not reported **Delivery System:** Not reported Monitor Code: 90 UST Monitor Method: NO MONITORING ALTERNATIVE SELECTED. VERIFY AND ENTER MONITORING

Database(s)

EDR ID Number EPA ID Number

## HOGAN'S HYDRAULICS (Continued)

Funding:

## ALTERNATIVE DURING INSPECTION.

S105692662

S110494449

N/A

	SAN DIEGO CO LOP: Name: Address: City,State,Zip: Record ID: Record Status: Opened Date: Parcel Number: Case Type: Historical Name: SWRCB Global ID: Funding: Lead Agency:	HOGAN'S HYDRAULICS 8656 CUYAMACA ST SANTEE, CA 92071 DEH1988-LSAM-H08416-001 Completed 07/14/1988 384-311-34-00 LOP - Local Oversight Program COMMUNITY TRANSIT SERVICES T0607300040 F - LOP Federal Fund DEH/SAM	
	Lead Agency Date:	07/18/1988	
	Census Tract: Community:	Not reported Not reported	
	Jurisdiction:	Not reported	
	Watershed Basin Numbe	r: Not reported	
	Water Purveyor:	Not reported	
	Fire Agency:	Not reported	
	Latitude: Longitude:	Not reported Not reported	
	X MapCoord:	Not reported	
	Y MapCoord:	Not reported	
18	VISION SYSTEMS INC		ENVIROSTOR
SE 1/2-1 0.576 mi. 3040 ft.	1895 GILLESPIE WY EL CAJON, CA 92020		NPDES
SE 1/2-1 0.576 mi. 3040 ft. Relative:	EL CAJON, CA 92020 ENVIROSTOR:		NPDES
SE 1/2-1 0.576 mi. 3040 ft. Relative: Higher	EL CAJON, CA 92020 ENVIROSTOR: Name:	VISION SYSTEMS, INC.	NPDES
SE 1/2-1 0.576 mi. 3040 ft. Relative: Higher Actual:	EL CAJON, CA 92020 ENVIROSTOR: Name: Address:	1895 GILLESPIE WAY	NPDES
SE 1/2-1 0.576 mi. 3040 ft. Relative: Higher	EL CAJON, CA 92020 ENVIROSTOR: Name: Address: City,State,Zip:		NPDES
SE 1/2-1 0.576 mi. 3040 ft. Relative: Higher Actual:	EL CAJON, CA 92020 ENVIROSTOR: Name: Address: City,State,Zip: Facility ID: Status:	1895 GILLESPIE WAY EL CAJON, CA 92020	NPDES
SE 1/2-1 0.576 mi. 3040 ft. Relative: Higher Actual:	EL CAJON, CA 92020 ENVIROSTOR: Name: Address: City,State,Zip: Facility ID: Status: Status Date:	1895 GILLESPIE WAY EL CAJON, CA 92020 71003812 Inactive - Needs Evaluation Not reported	NPDES
SE 1/2-1 0.576 mi. 3040 ft. Relative: Higher Actual:	EL CAJON, CA 92020 ENVIROSTOR: Name: Address: City,State,Zip: Facility ID: Status: Status Date: Site Code:	1895 GILLESPIE WAY EL CAJON, CA 92020 71003812 Inactive - Needs Evaluation Not reported Not reported	NPDES
SE 1/2-1 0.576 mi. 3040 ft. Relative: Higher Actual:	EL CAJON, CA 92020 ENVIROSTOR: Name: Address: City,State,Zip: Facility ID: Status: Status Date: Site Code: Site Type:	1895 GILLESPIE WAY EL CAJON, CA 92020 71003812 Inactive - Needs Evaluation Not reported Not reported Tiered Permit	NPDES
SE 1/2-1 0.576 mi. 3040 ft. Relative: Higher Actual:	EL CAJON, CA 92020 ENVIROSTOR: Name: Address: City,State,Zip: Facility ID: Status: Status Date: Site Code:	1895 GILLESPIE WAY EL CAJON, CA 92020 71003812 Inactive - Needs Evaluation Not reported Not reported	NPDES
SE 1/2-1 0.576 mi. 3040 ft. Relative: Higher Actual:	EL CAJON, CA 92020 ENVIROSTOR: Name: Address: City,State,Zip: Facility ID: Status: Status Date: Site Code: Site Code: Site Type: Site Type Detailed: Acres: NPL:	1895 GILLESPIE WAY EL CAJON, CA 92020 71003812 Inactive - Needs Evaluation Not reported Not reported Tiered Permit Tiered Permit Not reported NO	NPDES
SE 1/2-1 0.576 mi. 3040 ft. Relative: Higher Actual:	EL CAJON, CA 92020 ENVIROSTOR: Name: Address: City,State,Zip: Facility ID: Status: Status Date: Site Code: Site Type: Site Type Detailed: Acres: NPL: Regulatory Agencies:	1895 GILLESPIE WAY EL CAJON, CA 92020 71003812 Inactive - Needs Evaluation Not reported Not reported Tiered Permit Tiered Permit Not reported NO NONE SPECIFIED	NPDES
SE 1/2-1 0.576 mi. 3040 ft. Relative: Higher Actual:	EL CAJON, CA 92020 ENVIROSTOR: Name: Address: City,State,Zip: Facility ID: Status: Status Date: Site Code: Site Type: Site Type Detailed: Acres: NPL: Regulatory Agencies: Lead Agency:	1895 GILLESPIE WAY EL CAJON, CA 92020 71003812 Inactive - Needs Evaluation Not reported Not reported Tiered Permit Tiered Permit Not reported NO NONE SPECIFIED NONE SPECIFIED	NPDES
SE 1/2-1 0.576 mi. 3040 ft. Relative: Higher Actual:	EL CAJON, CA 92020 ENVIROSTOR: Name: Address: City,State,Zip: Facility ID: Status: Status Date: Site Code: Site Type: Site Type Detailed: Acres: NPL: Regulatory Agencies: Lead Agency: Program Manager:	1895 GILLESPIE WAY EL CAJON, CA 92020 71003812 Inactive - Needs Evaluation Not reported Not reported Tiered Permit Tiered Permit Not reported NO NONE SPECIFIED NONE SPECIFIED Not reported	NPDES
SE 1/2-1 0.576 mi. 3040 ft. Relative: Higher Actual:	EL CAJON, CA 92020 ENVIROSTOR: Name: Address: City,State,Zip: Facility ID: Status: Status Date: Site Code: Site Type: Site Type Detailed: Acres: NPL: Regulatory Agencies: Lead Agency:	1895 GILLESPIE WAY EL CAJON, CA 92020 71003812 Inactive - Needs Evaluation Not reported Not reported Tiered Permit Tiered Permit Not reported NO NONE SPECIFIED NONE SPECIFIED	NPDES
SE 1/2-1 0.576 mi. 3040 ft. Relative: Higher Actual:	EL CAJON, CA 92020 ENVIROSTOR: Name: Address: City,State,Zip: Facility ID: Status: Status Date: Status Date: Site Code: Site Type: Site Type Detailed: Acres: NPL: Regulatory Agencies: Lead Agency: Program Manager: Supervisor: Division Branch: Assembly:	1895 GILLESPIE WAY EL CAJON, CA 92020 71003812 Inactive - Needs Evaluation Not reported Not reported Tiered Permit Tiered Permit Not reported NO NONE SPECIFIED NONE SPECIFIED Not reported Not reported	NPDES
SE 1/2-1 0.576 mi. 3040 ft. Relative: Higher Actual:	EL CAJON, CA 92020 ENVIROSTOR: Name: Address: City,State,Zip: Facility ID: Status: Status: Status Date: Site Code: Site Type: Site Type Detailed: Acres: NPL: Regulatory Agencies: Lead Agency: Program Manager: Supervisor: Division Branch: Assembly: Senate:	1895 GILLESPIE WAY EL CAJON, CA 92020 71003812 Inactive - Needs Evaluation Not reported Not reported Tiered Permit Tiered Permit Not reported NO NONE SPECIFIED NONE SPECIFIED Not reported Not reported Not reported Cleanup Cypress 71 38	NPDES
SE 1/2-1 0.576 mi. 3040 ft. Relative: Higher Actual:	EL CAJON, CA 92020 ENVIROSTOR: Name: Address: City,State,Zip: Facility ID: Status: Status: Status Date: Site Code: Site Type: Site Type Detailed: Acres: NPL: Regulatory Agencies: Lead Agency: Program Manager: Supervisor: Division Branch: Assembly: Senate: Special Program:	1895 GILLESPIE WAY EL CAJON, CA 92020 71003812 Inactive - Needs Evaluation Not reported Not reported Tiered Permit Tiered Permit Not reported NO NONE SPECIFIED NONE SPECIFIED Not spectfIED Not reported Cleanup Cypress 71 38 Not reported	NPDES
SE 1/2-1 0.576 mi. 3040 ft. Relative: Higher Actual:	EL CAJON, CA 92020 ENVIROSTOR: Name: Address: City,State,Zip: Facility ID: Status: Status: Status Date: Site Code: Site Type: Site Type Detailed: Acres: NPL: Regulatory Agencies: Lead Agency: Program Manager: Supervisor: Division Branch: Assembly: Senate:	1895 GILLESPIE WAY EL CAJON, CA 92020 71003812 Inactive - Needs Evaluation Not reported Not reported Tiered Permit Tiered Permit Not reported NO NONE SPECIFIED NONE SPECIFIED Not reported Not reported Not reported Cleanup Cypress 71 38	NPDES

Not reported

Database(s)

EDR ID Number EPA ID Number

## VISION SYSTEMS INC (Continued)

Latitude: Longitude: APN: Past Use: Potential COC: Confirmed COC: Potential Description: Alias Name: Alias Type: Alias Type: Completed Info: Completed Info: Completed Area Name: Completed Document Type Completed Date: Comments: Future Area Name: Future Area Name: Future Sub Area Name: Future Document Type: Future Due Date: Schedule Area Name: Schedule Sub Area Name:	32.8 -116 NON NON NON NON NON	2311 2311 23828 JE SPECIFIE JE SPECIFIE JE SPECIFIE JE SPECIFIE CAD983645 EPA Identifi 71003812 Envirostor II Not reported Not reported	ED ED ED 5037 cation Number D Number					
Schedule Document Type	): )	Not reported						
Schedule Due Date:		Not reported	b					
Schedule Revised Date:		Not reported	t					
NPDES: Name: Address: City,State,Zip: Facility Status: NPDES Number: Region: Agency Number: Regulatory Measure ID: Place ID: Order Number: WDID: Regulatory Measure Type Program Type: Adoption Date Of Regulat Effective Date Of Regulat Effective Date Of Regulat Termination Date Of Regulat Discharge Address: Discharge City: Discharge City: Discharge Zip: Status: Status Date: Operator Name: Operator Address: Operator City:	tory N ory N ulato	/leasure: ry Measure:	VISION SYSTEMS INC 1895 GILLESPIE WY EL CAJON, CA 92020 Terminated CAS000001 9 0 343507 Not reported 97-03-DWQ 9 371021522 Enrollee Industrial Not reported 04/09/2008 07/17/2017 Not reported 1895 Gillespie Wy Vision Systems Inc El Cajon California 92020 Not reported Not reported					

## S110494449

Database(s)

EDR ID Number EPA ID Number

#### VISION SYSTEMS INC (Continued)

**Operator State:** Operator Zip: NPDES as of 03/2018: NPDES Number: Status: Agency Number: 0 Region: 9 Regulatory Measure ID: 343507 Order Number: Regulatory Measure Type: Place ID: WDID: Program Type: Adoption Date Of Regulatory Measure: Effective Date Of Regulatory Measure: Expiration Date Of Regulatory Measure: Termination Date Of Regulatory Measure: Discharge Name: **Discharge Address: Discharge City:** Discharge State: Discharge Zip: 92020 Received Date: Processed Date: Status: Status Date: Place Size: Place Size Unit: Contact: Contact Title: Contact Phone: Contact Phone Ext: Contact Email: **Operator Name:** Operator Address: **Operator City: Operator State:** Operator Zip: **Operator Contact: Operator Contact Title: Operator Contact Phone: Operator Contact Phone Ext: Operator Contact Email:** Operator Type: Developer: Developer Address: **Developer City:** Developer State: Developer Zip: **Developer Contact: Developer Contact Title:** Constype Linear Utility Ind: Emergency Phone: **Emergency Phone Ext:** Constype Above Ground Ind: Constype Below Ground Ind: Constype Cable Line Ind:

Not reported Not reported CAS000001 Terminated 97-03-DWQ Enrollee Not reported 9 37 102 1522 Industrial Not reported 04/09/2008 Not reported 07/17/2017 Vision Systems Inc 1895 Gillespie Wy El Cajon California Not reported Not reported

#### S110494449

Database(s)

EDR ID Number EPA ID Number

#### VISION SYSTEMS INC (Continued)

Constype Comm Line Ind: Not reported Constype Commertial Ind: Not reported Constype Electrical Line Ind: Constype Gas Line Ind: Constype Industrial Ind: Constype Other Description: Constype Other Ind: Constype Recons Ind: Constype Residential Ind: Constype Transport Ind: Constype Utility Description: Constype Utility Ind: Constype Water Sewer Ind: Dir Discharge Uswater Ind: **Receiving Water Name:** Certifier: Certifier Title: Certification Date: Primary Sic: Secondary Sic: **Tertiary Sic:** NPDES Number: Status: Agency Number: Region: q **Regulatory Measure ID:** 343507 Order Number: Regulatory Measure Type: Place ID: WDID: Program Type: Adoption Date Of Regulatory Measure: Effective Date Of Regulatory Measure: Expiration Date Of Regulatory Measure: Termination Date Of Regulatory Measure: Discharge Name: **Discharge Address: Discharge City: Discharge State:** Discharge Zip: Received Date: Processed Date: Status: Status Date: 30000 Place Size: Place Size Unit: SqFt Contact: Contact Title: Contact Phone: Contact Phone Ext: Contact Email: **Operator Name: Operator Address: Operator City: Operator State:** 

Operator Zip:

Not reported Industrial Not reported 9 371021522 Not reported Not reported Not reported Not reported 07/17/2017 Not reported Not reported Not reported Not reported Not reported 05/09/2008 04/09/2008 Terminated 07/17/2017 Kent Holliday Not reported 619-258-7300 Not reported jslack@visonsystems.com Vision Systems Inc 1895 Gillespie Wy El Cajon California 92020

Steven Lehman

Database(s)

EDR ID Number EPA ID Number

S110494449

#### VISION SYSTEMS INC (Continued)

**Operator Contact: Operator Contact Title: Operator Contact Phone: Operator Contact Phone Ext: Operator Contact Email:** Operator Type: Developer: **Developer Address:** Developer City: **Developer State:** Developer Zip: Developer Contact: **Developer Contact Title:** Constype Linear Utility Ind: **Emergency Phone: Emergency Phone Ext:** Constype Above Ground Ind: Constype Below Ground Ind: Constype Cable Line Ind: Constype Comm Line Ind: Constype Commertial Ind: Constype Electrical Line Ind: Constype Gas Line Ind: Constype Industrial Ind: Constype Other Description: Constype Other Ind: Constype Recons Ind: Constype Residential Ind: Constype Transport Ind: Constype Utility Description: Constype Utility Ind: Constype Water Sewer Ind: Dir Discharge Uswater Ind: **Receiving Water Name:** Certifier: Certifier Title: Certification Date: Primary Sic: Secondary Sic: **Tertiary Sic:** 

Name: Address: City,State,Zip: Facility Status: NPDES Number: Region: Agency Number: Regulatory Measure ID: Place ID: Order Number: WDID: Regulatory Measure Type: Program Type: Adoption Date Of Regulatory Measure: Effective Date Of Regulatory Measure:

Vice President Operations Manager 619-258-7300 238 slehman@visionsystems.com Private Business Not reported Not reported Not reported California Not reported N San Diego River Steven Lehman Vice President Operations Manager 14-APR-15 3479-Coating, Engraving, and Allied Services, NEC 3442-Metal Doors, Sash, Frames, Molding, and Trim Manufacturing 3399-Primary Metal Products, NEC

VISION SYSTEMS INC 1895 GILLESPIE WY EL CAJON, CA 92020 Not reported Not reported Not reported Not reported Not reported Not reported 9 371021522 Industrial Not reported Not reported Not reported Not reported Not reported Not reported

#### TC6133299.2s Page 97

Database(s)

EDR ID Number EPA ID Number

#### VISION SYSTEMS INC (Continued)

Termination Date Of Regulatory Measure: Not reported Not reported Expiration Date Of Regulatory Measure: Discharge Address: Not reported Discharge Name: Not reported **Discharge City:** Not reported **Discharge State:** Not reported Discharge Zip: Not reported Status: Terminated Status Date: 07/17/2017 **Operator Name:** Vision Systems Inc 1895 Gillespie Wy **Operator Address: Operator City:** El Cajon **Operator State:** California Operator Zip: 92020 NPDES as of 03/2018: NPDES Number: CAS000001 Status: Terminated Agency Number: 0 Region: 9 343507 **Regulatory Measure ID:** 97-03-DWQ Order Number: Regulatory Measure Type: Enrollee Place ID: Not reported WDID: 9 371021522 Program Type: Industrial Adoption Date Of Regulatory Measure: Not reported Effective Date Of Regulatory Measure: 04/09/2008 Expiration Date Of Regulatory Measure: Not reported Termination Date Of Regulatory Measure: 07/17/2017 Discharge Name: Vision Systems Inc Discharge Address: 1895 Gillespie Wy **Discharge City:** El Cajon **Discharge State:** California Discharge Zip: 92020 Received Date: Not reported Processed Date: Not reported Status: Not reported Status Date: Not reported Place Size: Not reported Not reported Place Size Unit: Not reported Contact: Contact Title: Not reported Contact Phone: Not reported Contact Phone Ext: Not reported Contact Email: Not reported **Operator Name:** Not reported **Operator Address:** Not reported **Operator City:** Not reported **Operator State:** Not reported Operator Zip: Not reported **Operator Contact:** Not reported **Operator Contact Title:** Not reported Not reported **Operator Contact Phone:** Operator Contact Phone Ext: Not reported **Operator Contact Email:** Not reported Operator Type: Not reported Developer: Not reported

Not reported

Database(s)

EDR ID Number EPA ID Number

#### VISION SYSTEMS INC (Continued)

**Developer Address: Developer City:** Developer State: Developer Zip: **Developer Contact: Developer Contact Title:** Constype Linear Utility Ind: **Emergency Phone:** Emergency Phone Ext: Constype Above Ground Ind: Constype Below Ground Ind: Constype Cable Line Ind: Constype Comm Line Ind: Constype Commertial Ind: Constype Electrical Line Ind: Constype Gas Line Ind: Constype Industrial Ind: Constype Other Description: Constype Other Ind: Constype Recons Ind: Constype Residential Ind: Constype Transport Ind: Constype Utility Description: Constype Utility Ind: Constype Water Sewer Ind: Dir Discharge Uswater Ind: **Receiving Water Name:** Certifier: Certifier Title: Certification Date: Primary Sic: Secondary Sic: Tertiary Sic: NPDES Number: Status: Agency Number: Region: **Regulatory Measure ID:** Order Number: Regulatory Measure Type: Place ID: WDID: Program Type: Adoption Date Of Regulatory Measure: Effective Date Of Regulatory Measure: Expiration Date Of Regulatory Measure: Termination Date Of Regulatory Measure: **Discharge Name:** Discharge Address: **Discharge City: Discharge State:** Discharge Zip: Received Date: Processed Date: Status: Status Date:

Not reported 9 343507 Not reported Industrial Not reported 9 37 102 1522 Not reported

Not reported 9 343507 Not reported Industrial Not reported 9 371021522 Not reported Not reported

07/17/2017

Database(s)

EDR ID Number EPA ID Number

#### VISION SYSTEMS INC (Continued)

Place Size: Place Size Unit: Contact: Contact Title: Contact Phone: Contact Phone Ext: Contact Email: **Operator Name:** Operator Address: **Operator City:** Operator State: Operator Zip: **Operator Contact: Operator Contact Title: Operator Contact Phone: Operator Contact Phone Ext: Operator Contact Email:** Operator Type: Developer: Developer Address: Developer City: Developer State: Developer Zip: **Developer Contact:** Developer Contact Title: Constype Linear Utility Ind: **Emergency Phone: Emergency Phone Ext:** Constype Above Ground Ind: Constype Below Ground Ind: Constype Cable Line Ind: Constype Comm Line Ind: Constype Commertial Ind: Constype Electrical Line Ind: Constype Gas Line Ind: Constype Industrial Ind: Constype Other Description: Constype Other Ind: Constype Recons Ind: Constype Residential Ind: Constype Transport Ind: Constype Utility Description: Constype Utility Ind: Constype Water Sewer Ind: Dir Discharge Uswater Ind: **Receiving Water Name:** Certifier: Certifier Title: Certification Date: Primary Sic: Secondary Sic: Tertiary Sic:

30000 SqFt Kent Holliday Not reported 619-258-7300 Not reported jslack@visonsystems.com Vision Systems Inc 1895 Gillespie Wy El Cajon California 92020 Steven Lehman Vice President Operations Manager 619-258-7300 238 slehman@visionsystems.com **Private Business** Not reported Not reported Not reported California Not reported Ν San Diego River Steven Lehman Vice President Operations Manager 14-APR-15 3479-Coating, Engraving, and Allied Services, NEC 3442-Metal Doors, Sash, Frames, Molding, and Trim Manufacturing 3399-Primary Metal Products, NEC

Database(s)

EDR ID Number EPA ID Number

19 ENE	MONTES METAL FINISHING 10039 PROSPECT AVENUE, K		ENVIROSTOR	S110494079 N/A
0.734 mi.	SANTEE, CA 92071			
ENE 1/2-1	10039 PROSPECT AVENUE, K         SANTEE, CA 92071         ENVIROSTOR:         Name:       N         Address:       1         City,State,Zip:       5         Facility ID:       7         Status:       N         Status Date:       1         Site Code:       5         Site Type:       1         Site Type Detailed:       1         Acres:       1         NPL:       N         Regulatory Agencies:       N         Lead Agency:       N         Program Manager:       II         Supervisor:       F         Division Branch:       C         Assembly:       7         Senate:       3         Special Program:       N         Restricted Use:       N         Site Mgmt Req:       N         Restricted Use:       N         Site Mgmt Req:       N         Past Use:       N         Potential COC:       3         Potential COC:       3         Potential Description:       5         Alias Name:       Alias Type:         Alias Name:       Alias Type:     <	MONTES METAL FINISHING 10039 PROSPECT AVENUE, K SANTEE, CA 92071 11003667 Vo Further Action 10/20/2010 550205 Tiered Permit Tiered Permit NO NONE SPECIFIED NONE SPECIFIED NONE SPECIFIED NONE SPECIFIED NONE SPECIFIED NOT reported NO NONE SPECIFIED Not reported NO NONE SPECIFIED Not specified NO NONE SPECIFIED Not specified NO NONE SPECIFIED Not reported NO SOIL CAL000034530 EPA Identification Number 400930 Project Code (Site Code) 550205 Project Code (Site Code) 550205 Project Code (Site Code) 71003667 Envirostor ID Number PROJECT WIDE e: Not reported 2. No Further Action Letter	ENVIROSTOR	
	Completed Date:	05/23/2007		
	Comments:	Not reported		
	Completed Area Name: Completed Sub Area Name Completed Document Type Completed Date: Comments:			
	Completed Area Name: Completed Sub Area Name	PROJECT WIDE e: Not reported		

Database(s)

EDR ID Number EPA ID Number

# MONTES METAL FINISHING (Continued)

Completed Document Type:	Consent Agreement
Completed Date:	02/01/2007
Comments:	Not reported
Completed Area Name:	PROJECT WIDE
Completed Sub Area Name:	Not reported
Completed Document Type:	Preliminary Endangerment Assessment Workplan
Completed Date:	02/15/2007
Comments:	Not reported
Completed Area Name:	PROJECT WIDE
Completed Sub Area Name:	Not reported
Completed Document Type:	Preliminary Endangerment Assessment Report
Completed Date:	05/23/2007
Comments:	Not reported
Completed Area Name:	PROJECT WIDE
Completed Sub Area Name:	Not reported
Completed Document Type:	Phase 1
Completed Date:	01/02/2000
Comments:	Not reported
Future Area Name: Future Sub Area Name: Future Document Type: Future Due Date: Schedule Area Name: Schedule Sub Area Name: Schedule Document Type: Schedule Due Date: Schedule Revised Date:	Not reported Not reported Not reported Not reported Not reported Not reported Not reported Not reported

# E20GROSSMONT UNION H.S. DIST - CHAPARRAL HSESE1600 N CUYAMACA ST

1/2-1 0.759 mi.	EL CAJON, CA 92020	
4006 ft.	Site 1 of 2 in cluster E	
Relative: Lower Actual: 374 ft.	ENVIROSTOR: Name: Address: City,State,Zip: Facility ID: Status: Status Date: Site Code: Site Type: Site Type Detailed: Acres: NPL: Regulatory Agencies: Lead Agency: Program Manager: Supervisor: Division Branch: Assembly: Senate: Special Program:	CHAPARRAL HIGH SCHOOL 1600 N. CUYAMACA STREET EL CAJON, CA 92020 60001910 No Further Action 11/07/2013 404888 School Investigation School 0.11 NO SMBRP SMBRP Not reported Shahir Haddad Southern California Schools & Brownfields Outreach 71 38 Not reported

#### S110494079

ENVIROSTOR S113008389 SCH N/A HAZNET HWTS

Database(s)

EDR ID Number EPA ID Number

S113008389

Restricted Use:	NO
Site Mgmt Req:	NONE SPECIFIED
Funding:	School District
Latitude:	32.81773
Longitude:	-116.9805
APN:	387-190-04
Past Use:	SCHOOL - HIGH SCHOOL
Potential COC:	Under Investigation
Confirmed COC:	Under Investigation
Potential Description:	UE
Alias Name:	387-190-04
Alias Type:	APN
Alias Name:	404888 Decise 4 Decise (Dite Decise)
Alias Type:	Project Code (Site Code)
Alias Name:	60001910
Alias Type:	Envirostor ID Number
Completed Info:	
Completed Area Name	
Completed Sub Area N	•
Completed Document	
Completed Date:	08/20/2013
Comments:	Fully executed EOA sent (FedEx) to District.
Completed Area Name	PROJECT WIDE
Completed Sub Area N	
Completed Document	ype: Cost Recovery Closeout Memo
Completed Date:	11/07/2013
Comments:	DTSC prepared a project closeout Cost Recovery Unit memorand
Completed Area Name	PROJECT WIDE
Completed Sub Area N	
Completed Document	•
Completed Date:	10/31/2013
Comments:	DTSC approved the Site with a NFA determination
Future Area Name:	Not reported
Future Sub Area Name	
Future Document Type	•
Future Due Date:	Not reported
Schedule Area Name:	Not reported
Schedule Sub Area Na	
Schedule Document Ty	
Schedule Due Date:	Not reported
Schedule Revised Date	: Not reported
SCH:	
Name:	CHAPARRAL HIGH SCHOOL
Address:	1600 N. CUYAMACA STREET
City,State,Zip:	EL CAJON, CA 92020
Facility ID:	60001910
Site Type:	School Investigation
Site Type Detail:	School
Site Mgmt. Req.:	NONE SPECIFIED
Acres:	0.11
Acres	

TC6133299.2s Page 103

Database(s)

EDR ID Number EPA ID Number

# GROSSMONT UNION H.S. DIST - CHAPARRAL HS (Continued)

Cleanup Oversight Agencies:	SMBRP
Lead Agency:	SMBRP
Lead Agency Description:	DTSC - Site Cleanup Program
Project Manager:	Not reported
Supervisor:	Shahir Haddad
Division Branch:	Southern California Schools & Brownfields Outreach
Site Code:	404888
Assembly:	71
Senate:	38
Special Program Status:	Not reported
Status:	No Further Action
Status Date:	11/07/2013
Restricted Use:	NO
Funding:	School District
Latitude:	32.81773
Longitude:	-116.9805
APN:	387-190-04
Past Use:	SCHOOL - HIGH SCHOOL
Potential COC:	Under Investigation
Confirmed COC:	Under Investigation
Potential Description:	UE
Alias Name:	387-190-04
Alias Type:	APN
Alias Name:	404888 Droject Code (Site Code)
Alias Type:	Project Code (Site Code)
Alias Name:	60001910 Envirostor ID Number
Alias Type:	Envirosion id Number
Completed Info:	
Completed Area Name:	PROJECT WIDE
Completed Sub Area Name:	Not reported
Completed Document Type:	Environmental Oversight Agreement
Completed Date:	08/20/2013
Comments:	Fully executed EOA sent (FedEx) to District.
Completed Area Name:	PROJECT WIDE
Completed Sub Area Name:	Not reported
Completed Document Type:	Cost Recovery Closeout Memo
Completed Date:	11/07/2013
Comments:	DTSC prepared a project closeout Cost Recovery Unit memorandum
Completed Area Name:	PROJECT WIDE
Completed Sub Area Name:	Not reported
Completed Document Type:	Preliminary Endangerment Assessment Report
Completed Date:	10/31/2013
Comments:	DTSC approved the Site with a NFA determination
Commonito.	
Future Area Name:	Not reported
Future Sub Area Name:	Not reported
Future Document Type:	Not reported
Future Due Date:	Not reported
Schedule Area Name:	Not reported
Schedule Sub Area Name:	Not reported
Schedule Document Type:	Not reported
Schedule Due Date:	Not reported
Schedule Revised Date:	Not reported

Year:

Tons:

Year:

Tons:

Year:

Tons:

Year:

Tons:

Year:

Tons:

Year:

Tons:

Year:

#### MAP FINDINGS

EDR ID Number Database(s) **EPA ID Number** 

#### **GROSSMONT UNION H.S. DIST - CHAPARRAL HS (Continued)**

#### S113008389

HAZNET: **GROSSMONT UNION H.S. DIST - CHAPARRAL HS** Name: Address: 1600 N CUYAMACA ST Address 2: Not reported City,State,Zip: EL CAJON, CA 920201109 DIANNE HENDRICKS Contact: Telephone: 6196448182 Mailing Name: Not reported Mailing Address: PO BOX 1043 2016 Gepaid: CAD981632714 TSD EPA ID: CAD008252405 CA Waste Code: 331 - Off-specification, aged or surplus organics **Disposal Method:** H061 - Fuel Blending Prior To Energy Recovery At Another Site 0.105 2015 Gepaid: CAD981632714 TSD EPA ID: CAD009007626 CA Waste Code: 151 - Asbestos containing waste **Disposal Method:** H132 - Landfill Or Surface Impoundment That Will Be Closed As Landfill( To Include On-Site Treatment And/Or Stabilization) 1.61 2015 CAD981632714 Gepaid: TSD EPA ID: CAD009007626 CA Waste Code: 151 - Asbestos containing waste **Disposal Method:** 18.4 2015 Gepaid: CAD981632714 TSD EPA ID: AZR000506980 CA Waste Code: 151 - Asbestos containing waste **Disposal Method:** 8.05 2014 CAD981632714 Gepaid: TSD EPA ID: CAD028409019 CA Waste Code: 181 - Other inorganic solid waste **Disposal Method:** H141 - Storage, Bulking, And/Or Transfer Off Site--No Treatment/Reovery (H010-H129) Or (H131-H135) 0.15 2011 Gepaid: CAD981632714 TSD EPA ID: CAD008252405 CA Waste Code: 331 - Off-specification, aged or surplus organics **Disposal Method:** H061 - Fuel Blending Prior To Energy Recovery At Another Site 0.0125 2008 Gepaid: CAD981632714 TSD EPA ID: TXD982560294

# MAP FINDINGS

Database(s)

EDR ID Number EPA ID Number

CA Waste Code:	551 - Laboratory waste chemicals
Disposal Method:	-
Tons:	0.0255
Year:	2008
Gepaid:	CAD981632714
TSD EPA ID:	TXD982560294
CA Waste Code:	791 - Liquids with pH <= 2
Disposal Method:	-
Tons:	0.005
Year:	2008
Gepaid:	CAD981632714
TSD EPA ID:	CAD982444481
CA Waste Code:	331 - Off-specification, aged or surplus organics
Disposal Method:	H141 - Storage, Bulking, And/Or Transfer Off SiteNo
	Treatment/Reovery (H010-H129) Or (H131-H135)
Tons:	0.025
Year:	2007
Gepaid:	CAD981632714
TSD EPA ID:	CAD008252405
CA Waste Code:	331 - Off-specification, aged or surplus organics
Disposal Method:	H061 - Fuel Blending Prior To Energy Recovery At Another S
Tons:	0.02
	<u>rlink</u> while viewing on your computer to access CA HAZNET: record(s) in the EDR Site Report.
12 additional C	A HAZNET: record(s) in the EDR Site Report.
12 additional C dditional Info: Year:	A HAZNET: record(s) in the EDR Site Report.
12 additional C	A HAZNET: record(s) in the EDR Site Report.
12 additional C dditional Info: Year:	A HAZNET: record(s) in the EDR Site Report.
12 additional C dditional Info: Year: Gen EPA ID:	2008 CAD981632714
12 additional C dditional Info: Year: Gen EPA ID: Shipment Date: Creation Date: Receipt Date:	A HAZNET: record(s) in the EDR Site Report. 2008 CAD981632714 20080227
12 additional C dditional Info: Year: Gen EPA ID: Shipment Date: Creation Date: Receipt Date: Manifest ID:	A HAZNET: record(s) in the EDR Site Report. 2008 CAD981632714 20080227 8/21/2012 22:15:08
12 additional C dditional Info: Year: Gen EPA ID: Shipment Date: Creation Date: Receipt Date: Manifest ID: Trans EPA ID:	A HAZNET: record(s) in the EDR Site Report. 2008 CAD981632714 20080227 8/21/2012 22:15:08 Not reported 002680716JJK CAR000159459
12 additional C dditional Info: Year: Gen EPA ID: Shipment Date: Creation Date: Receipt Date: Manifest ID: Trans EPA ID: Trans Name:	A HAZNET: record(s) in the EDR Site Report. 2008 CAD981632714 20080227 8/21/2012 22:15:08 Not reported 002680716JJK CAR000159459 NORTH STATE ENVIRONMENTAL
12 additional C dditional Info: Year: Gen EPA ID: Shipment Date: Creation Date: Receipt Date: Manifest ID: Trans EPA ID: Trans Name: Trans 2 EPA ID:	A HAZNET: record(s) in the EDR Site Report. 2008 CAD981632714 20080227 8/21/2012 22:15:08 Not reported 002680716JJK CAR000159459 NORTH STATE ENVIRONMENTAL Not reported
12 additional C dditional Info: Year: Gen EPA ID: Shipment Date: Creation Date: Receipt Date: Manifest ID: Trans EPA ID: Trans PA ID: Trans Name: Trans 2 EPA ID: Trans 2 Name:	A HAZNET: record(s) in the EDR Site Report. 2008 CAD981632714 20080227 8/21/2012 22:15:08 Not reported 002680716JJK CAR000159459 NORTH STATE ENVIRONMENTAL Not reported Not reported Not reported
12 additional C Year: Gen EPA ID: Shipment Date: Creation Date: Receipt Date: Manifest ID: Trans EPA ID: Trans PA ID: Trans Name: Trans 2 EPA ID: Trans 2 Name: TSDF EPA ID:	2008 CAD981632714 20080227 8/21/2012 22:15:08 Not reported 002680716JJK CAR000159459 NORTH STATE ENVIRONMENTAL Not reported Not reported Not reported TXD982560294
12 additional C dditional Info: Year: Gen EPA ID: Shipment Date: Creation Date: Receipt Date: Manifest ID: Trans EPA ID: Trans Name: Trans 2 EPA ID: Trans 2 Name: TSDF EPA ID: Trans Name:	2008 CAD981632714 20080227 8/21/2012 22:15:08 Not reported 002680716JJK CAR000159459 NORTH STATE ENVIRONMENTAL Not reported Not reported Not reported TXD982560294 NSSI/SOURCES & SERVICES INC
12 additional C dditional Info: Year: Gen EPA ID: Shipment Date: Creation Date: Receipt Date: Manifest ID: Trans EPA ID: Trans Name: Trans 2 EPA ID: Trans 2 Name: TSDF EPA ID: Trans Name: TSDF EPA ID: Trans Name: TSDF Alt EPA ID:	2008 CAD981632714 20080227 8/21/2012 22:15:08 Not reported 002680716JJK CAR000159459 NORTH STATE ENVIRONMENTAL Not reported Not reported Not reported TXD982560294 NSSI/SOURCES & SERVICES INC Not reported
12 additional C Year: Gen EPA ID: Shipment Date: Creation Date: Receipt Date: Manifest ID: Trans EPA ID: Trans 2 EPA ID: Trans 2 EPA ID: Trans 2 Name: TSDF EPA ID: Trans Name: TSDF EPA ID: Trans Name: TSDF Alt EPA ID: TSDF Alt Name:	2008 CAD981632714 20080227 8/21/2012 22:15:08 Not reported 002680716JJK CAR000159459 NORTH STATE ENVIRONMENTAL Not reported Not reported Not reported TXD982560294 NSSI/SOURCES & SERVICES INC Not reported Not reported Not reported Not reported Not reported Not reported Not reported Not reported Not reported
12 additional C Year: Gen EPA ID: Shipment Date: Creation Date: Receipt Date: Manifest ID: Trans EPA ID: Trans PA ID: Trans 2 EPA ID: Trans 2 Name: TSDF EPA ID: Trans Name: TSDF EPA ID: Trans Name: TSDF Alt EPA ID: TSDF Alt Name: Waste Code Description:	2008 CAD981632714 20080227 8/21/2012 22:15:08 Not reported 002680716JJK CAR000159459 NORTH STATE ENVIRONMENTAL Not reported Not reported TXD982560294 NSSI/SOURCES & SERVICES INC Not reported TXD982560294 NSSI/SOURCES & SERVICES INC Not reported Not reported TAD982560294 NSSI/SOURCES & SERVICES INC Not reported TAD982560294 NSSI/SOURCES & SERVICES INC Not reported TAD982560294 Not reported TAD982560294 NOR
12 additional C dditional Info: Year: Gen EPA ID: Shipment Date: Creation Date: Receipt Date: Manifest ID: Trans EPA ID: Trans 2 EPA ID: Trans 2 EPA ID: Trans 2 Name: TSDF EPA ID: Trans Name: TSDF EPA ID: Trans Name: TSDF Alt EPA ID: TSDF Alt EPA ID: TSDF Alt Name: Waste Code Description: RCRA Code:	2008 CAD981632714 20080227 8/21/2012 22:15:08 Not reported 002680716JJK CAR000159459 NORTH STATE ENVIRONMENTAL Not reported Not reported Not reported TXD982560294 NSSI/SOURCES & SERVICES INC Not reported Not reported 791 - Liquids with pH < 2 792 Liquids with pH < 2 with metals D002
12 additional C Year: Gen EPA ID: Shipment Date: Creation Date: Receipt Date: Manifest ID: Trans EPA ID: Trans Name: Trans 2 EPA ID: Trans Name: TSDF EPA ID: Trans Name: TSDF EPA ID: Trans Name: TSDF Alt EPA ID: Trans Name: TSDF Alt EPA ID: TRAN SAME: TSDF Alt EPA ID: TSDF Alt EPA ID: TSDF Alt Code: Weth Code:	2008 CAD981632714 20080227 8/21/2012 22:15:08 Not reported 002680716JJK CAR000159459 NORTH STATE ENVIRONMENTAL Not reported Not reported Not reported TXD982560294 NSSI/SOURCES & SERVICES INC Not reported 791 - Liquids with pH < 2 792 Liquids with pH < 2 with metals D002 - Not reported
12 additional C dditional Info: Year: Gen EPA ID: Shipment Date: Creation Date: Receipt Date: Manifest ID: Trans EPA ID: Trans Name: Trans 2 EPA ID: Trans Name: TSDF EPA ID: Trans Name: TSDF Alt EPA ID: Trans Name: TSDF Alt EPA ID: TSDF Alt PA ID: TSDF Alt Name: Waste Code Description: RCRA Code: Meth Code: Quantity Tons:	2008 CAD981632714 20080227 8/21/2012 22:15:08 Not reported 002680716JJK CAR000159459 NORTH STATE ENVIRONMENTAL Not reported Not reported TXD982560294 NSSI/SOURCES & SERVICES INC Not reported 791 - Liquids with pH < 2 792 Liquids with pH < 2 with metals D002 - Not reported 0.005
12 additional C dditional Info: Year: Gen EPA ID: Shipment Date: Creation Date: Receipt Date: Manifest ID: Trans EPA ID: Trans Name: Trans 2 EPA ID: Trans Name: TSDF EPA ID: Trans Name: TSDF EPA ID: Trans Name: TSDF Alt EPA ID: TSDF Alt EPA ID: TSDF Alt EPA ID: TSDF Alt Name: Waste Code Description: RCRA Code: Meth Code: Quantity Tons: Waste Quantity:	2008 CAD981632714 20080227 8/21/2012 22:15:08 Not reported 002680716JJK CAR000159459 NORTH STATE ENVIRONMENTAL Not reported Not reported Not reported TXD982560294 NSSI/SOURCES & SERVICES INC Not reported 791 - Liquids with pH < 2 792 Liquids with pH < 2 with metals D002 - Not reported
12 additional C dditional Info: Year: Gen EPA ID: Shipment Date: Creation Date: Receipt Date: Manifest ID: Trans EPA ID: Trans Name: Trans 2 EPA ID: Trans Name: TSDF EPA ID: Trans Name: TSDF Alt EPA ID: Trans Name: TSDF Alt EPA ID: TSDF Alt EPA ID: TSDF Alt PA ID: TSDF Alt Name: Waste Code Description: RCRA Code: Meth Code: Quantity Tons:	2008 CAD981632714 20080227 8/21/2012 22:15:08 Not reported 002680716JJK CAR000159459 NORTH STATE ENVIRONMENTAL Not reported Not reported Not reported TXD982560294 NSSI/SOURCES & SERVICES INC Not reported Not reported 791 - Liquids with pH < 2 792 Liquids with pH < 2 with metals D002 - Not reported 0.005 10 P
12 additional C dditional Info: Year: Gen EPA ID: Shipment Date: Creation Date: Receipt Date: Manifest ID: Trans EPA ID: Trans Name: Trans 2 EPA ID: Trans Name: TSDF EPA ID: Trans Name: TSDF Alt EPA ID: Trans Name: TSDF Alt EPA ID: TSDF Alt PA ID: TS	2008 CAD981632714 20080227 8/21/2012 22:15:08 Not reported 002680716JJK CAR000159459 NORTH STATE ENVIRONMENTAL Not reported Not reported 0.005 10 P Not reported
12 additional C Year: Gen EPA ID: Shipment Date: Creation Date: Receipt Date: Manifest ID: Trans EPA ID: Trans Vame: Trans 2 EPA ID: Trans 2 EPA ID: Trans 2 EPA ID: Trans Name: TSDF EPA ID: Trans Name: TSDF Alt EPA ID: TSDF Alt PA ID:	2008 CAD981632714 20080227 8/21/2012 22:15:08 Not reported 002680716JJK CAR000159459 NORTH STATE ENVIRONMENTAL Not reported Not reported Not reported TXD982560294 NSSI/SOURCES & SERVICES INC Not reported Not reported 791 - Liquids with pH < 2 792 Liquids with pH < 2 with metals D002 - Not reported 0.005 10 P
12 additional C dditional Info: Year: Gen EPA ID: Shipment Date: Creation Date: Receipt Date: Manifest ID: Trans EPA ID: Trans Name: TSDF EPA ID: Trans Name: TSDF Alt EPA ID: Trans Name: TSDF Alt EPA ID: TSDF A	2008 CAD981632714 20080227 8/21/2012 22:15:08 Not reported 002680716JJK CAR000159459 NORTH STATE ENVIRONMENTAL Not reported Not reported

EDR ID Number Database(s) EPA ID Number

**GROSSMONT UNION H.S. DIST - CHAPARRAL HS (Continued)** 

Shipment Date: Creation Date: Receipt Date: Manifest ID: Trans EPA ID: Trans Name: Trans 2 EPA ID: Trans 2 Name: TSDF EPA ID: Trans Name: TSDF Alt EPA ID: TSDF Alt Name: Waste Code Description: RCRA Code: Meth Code: Quantity Tons: Waste Quantity: Quantity Unit: Additional Code 1: Additional Code 2: Additional Code 3: Additional Code 4: Additional Code 5: Shipment Date: Creation Date: Receipt Date: Manifest ID: Trans EPA ID: Trans Name: Trans 2 EPA ID: Trans 2 Name: TSDF EPA ID: Trans Name: TSDF Alt EPA ID: TSDF Alt Name: Waste Code Description: RCRA Code: Meth Code: Quantity Tons: Waste Quantity: Quantity Unit: Additional Code 1: Additional Code 2: Additional Code 3: Additional Code 4: Additional Code 5:

Shipment Date: Creation Date: Receipt Date: Manifest ID: Trans EPA ID: Trans Name: Trans 2 EPA ID: Trans 2 Name: 20080227 8/21/2012 22:15:08 Not reported 002680716JJK CAR000159459 NORTH STATE ENVIRONMENTAL Not reported Not reported TXD982560294 **NSSI/SOURCES & SERVICES INC** Not reported Not reported 551 - Laboratory waste chemicals 561 Detergent and soap D002 - Not reported 0.006 12 Р Not reported Not reported Not reported Not reported Not reported 20080227 6/4/2008 18:30:08 20080306 002680699JJK CAR000159459 NORTH STATE ENVIRONMENTAL Not reported Not reported CAD982444481 FILTER RECYCLING SERVICES INC Not reported Not reported 331 - Off-specification, aged, or surplus organics Not reported H141 - Storage, Bulking, And/Or Transfer Off Site--No Treatment/Reovery (H010-H129) Or (H131-H135) 0.025 50 Ρ Not reported Not reported Not reported Not reported Not reported 20080227 8/21/2012 22:15:08 Not reported 002680716JJK CAR000159459 NORTH STATE ENVIRONMENTAL Not reported Not reported

EDR ID Number Database(s) EPA ID Number

### GROSSMONT UNION H.S. DIST - CHAPARRAL HS (Continued)

TSDF EPA ID: Trans Name: TSDF Alt EPA ID: TSDF Alt Name: Waste Code Description: RCRA Code: Meth Code: Quantity Tons: Waste Quantity: Quantity Unit: Additional Code 1: Additional Code 2: Additional Code 3: Additional Code 4: Additional Code 5: Shipment Date: Creation Date: Receipt Date: Manifest ID: Trans EPA ID: Trans Name: Trans 2 EPA ID: Trans 2 Name: TSDF EPA ID: Trans Name: TSDF Alt EPA ID: TSDF Alt Name: Waste Code Description: RCRA Code: Meth Code: Quantity Tons: Waste Quantity: Quantity Unit: Additional Code 1: Additional Code 2: Additional Code 3: Additional Code 4: Additional Code 5: Additional Info: Year: Gen EPA ID: Shipment Date: Creation Date: Receipt Date: Manifest ID: Trans EPA ID: Trans Name: Trans 2 EPA ID: Trans 2 Name: TSDF EPA ID: Trans Name:

TSDF Alt EPA ID:

TSDF Alt Name:

Waste Code Description:

TXD982560294 **NSSI/SOURCES & SERVICES INC** Not reported Not reported 551 - Laboratory waste chemicals 561 Detergent and soap U154 - Not reported 0.0145 29 Р U112 D001 Not reported Not reported Not reported 20080227 8/21/2012 22:15:08 Not reported 002680716JJK CAR000159459 NORTH STATE ENVIRONMENTAL Not reported Not reported TXD982560294 **NSSI/SOURCES & SERVICES INC** Not reported Not reported 551 - Laboratory waste chemicals 561 Detergent and soap Not reported - Not reported 0.005 10 Р Not reported Not reported Not reported Not reported Not reported 2014 CAD981632714 20140506 7/10/2014 22:15:07 20140507 001341242GBF CAR000049064 ECTI Not reported Not reported CAD028409019 **CROSBY & OVERTON** Not reported Not reported

181 - Other inorganic solid waste Organics

EDR ID Number Database(s) EPA ID Number

RCRA Code:	D008
Meth Code:	H141 - Storage, Bulking, And/Or Transfer Off SiteNo
Oursetite Tanas	Treatment/Reovery (H010-H129) Or (H131-H135)
Quantity Tons:	0.15
Waste Quantity:	300
Quantity Unit:	P
Additional Code 1:	Not reported
Additional Code 2:	Not reported
Additional Code 3:	Not reported
Additional Code 4:	Not reported
Additional Code 5:	Not reported
dditional Info:	
Year:	2015
Gen EPA ID:	CAD981632714
Shipment Date:	20150924
Creation Date:	1/11/2016 22:15:53
Receipt Date:	20150924
Manifest ID:	005896250JJK
Trans EPA ID:	Not reported
Trans Name:	RESTORATION MANAGEMENT COMPANY
Trans 2 EPA ID:	Not reported
Trans 2 Name:	Not reported
TSDF EPA ID:	CAD009007626
Trans Name:	AZUSA LAND RECLAMATION
TSDF Alt EPA ID:	Not reported
TSDF Alt Name:	Not reported
Waste Code Description:	151 - Asbestos-containing waste
RCRA Code:	Not reported
Meth Code:	H132 - Landfill Or Surface Impoundment That Will Be Closed As
	Landfill( To Include On-Site Treatment And/Or Stabilization)
Quantity Tons:	1.61
Waste Quantity:	7
Quantity Unit:	Y
Additional Code 1:	Not reported
Additional Code 2:	Not reported
Additional Code 3:	Not reported
Additional Code 4:	Not reported
Additional Code 5:	Not reported
Shipment Date:	20150829
Creation Date:	2/9/2016 22:15:26
Receipt Date:	20150901
Manifest ID:	005896252JJK
Trans EPA ID:	CAL000367448
Trans Name:	STAR RESOURCES CORP
Trans 2 EPA ID:	CAR000183160
Trans 2 Name:	GIOSAND ENV TRANSPORTATION
TSDF EPA ID:	AZR000506980
Trans Name:	SOUTH YUMA COUNTY LANDFILL
TSDF Alt EPA ID:	Not reported
TSDF Alt Name:	Not reported
Waste Code Description:	151 - Asbestos-containing waste
RCRA Code:	Not reported
Meth Code:	- Not reported
Quantity Tons:	8.05

35

Υ

Database(s)

EDR ID Number EPA ID Number

#### **GROSSMONT UNION H.S. DIST - CHAPARRAL HS (Continued)**

Quantity Unit: Additional Code 1: Additional Code 2: Additional Code 3: Additional Code 4: Additional Code 5: Shipment Date: Creation Date: Receipt Date: Manifest ID: Trans EPA ID: Trans Name: Trans 2 EPA ID: Trans 2 Name: TSDF EPA ID: Trans Name: TSDF Alt EPA ID: TSDF Alt Name: Waste Code Description: RCRA Code: Meth Code: Quantity Tons: Waste Quantity: Quantity Unit: Additional Code 1: Additional Code 2: Additional Code 3: Additional Code 4: Additional Code 5: Shipment Date: Creation Date: Receipt Date: Manifest ID: Trans EPA ID: Trans Name: Trans 2 EPA ID: Trans 2 Name: TSDF EPA ID: Trans Name: TSDF Alt EPA ID: **TSDF Alt Name:** Waste Code Description: RCRA Code: Meth Code: Quantity Tons: Waste Quantity: Quantity Unit: Additional Code 1: Additional Code 2: Additional Code 3: Additional Code 4: Additional Code 5:

Waste Quantity:

Not reported Not reported Not reported Not reported Not reported 20150825 2/10/2016 22:15:22 20150828 005896251JJK CAL000367448 STAR RESOURCES CORPORATION CAR000183160 GIOSAND ENV TRANSPORTATION CAD009007626 AZUSA LAND RECLAMATION AZR000506980 SOUTH YUMA COUNTY LANDFILL 151 - Asbestos-containing waste Not reported - Not reported 9.2 40 Y Not reported Not reported Not reported Not reported Not reported 20150821 2/9/2016 22:15:26 20150901 005896248JJK CAL000367448 STAR RESOURCES CORP CAR000183160 GIOSAND ENV TRANSPORTATION CAD009007626 AZUSA LAND RECLAMATION AZR000506980 SOUTH YUMA COUNTY LANDFILL 151 - Asbestos-containing waste Not reported - Not reported 9.2 40 Υ Not reported Not reported Not reported Not reported Not reported

Database(s)

EDR ID Number EPA ID Number

#### GROSSMONT UNION H.S. DIST - CHAPARRAL HS (Continued)

S113008389

Additional Info: Year: 2007 Gen EPA ID: CAD981632714 Shipment Date: 20070727 1/25/2008 18:31:13 Creation Date: Receipt Date: 20070808 Manifest ID: 002741671JJK Trans EPA ID: CAR000159459 Trans Name: NORTH STATE ENVIRONMENTAL Trans 2 EPA ID: CAL000203444 Trans 2 Name: RUST AND SONS TRUCKING TSDF EPA ID: AZ0000337360 Trans Name: VEOLIA ES TECHNICAL SOLUTIONS LLC TSDF Alt EPA ID: Not reported TSDF Alt Name: Not reported 731 - Liquids with polychlorinated biphenyls > 50 mg/l Waste Code Description: RCRA Code: Not reported Meth Code: H010 - Metals Recovery Including Retoring, Smelting, Chemicals, Ect Quantity Tons: 0.00551 Waste Quantity: 5 Quantity Unit: Κ Additional Code 1: Not reported Additional Code 2: Not reported Additional Code 3: Not reported Additional Code 4: Not reported Additional Code 5: Not reported Shipment Date: 20070724 Creation Date: 3/4/2008 18:30:07 Receipt Date: 20070730 Manifest ID: 002741662JJK Trans EPA ID: CAR000159459 Trans Name: NORTH STATE ENVIRONMENTAL Trans 2 EPA ID: Not reported Not reported Trans 2 Name: TSDF EPA ID: CAD008252405 Trans Name: PACIFIC RESOURCE RECOVERY TSDF Alt EPA ID: Not reported Not reported TSDF Alt Name: Waste Code Description: 331 - Off-specification, aged, or surplus organics RCRA Code: D001 Meth Code: H061 - Fuel Blending Prior To Energy Recovery At Another Site Quantity Tons: 0.02 Waste Quantity: 40 Quantity Unit: Р Additional Code 1: Not reported Additional Code 2: Not reported Additional Code 3: Not reported Additional Code 4: Not reported Additional Code 5: Not reported 20070724 Shipment Date: Creation Date: 3/4/2008 18:30:07 Receipt Date: 20070730 Manifest ID: 002741662JJK Trans EPA ID: CAR000159459

EDR ID Number Database(s) EPA ID Number

S113008389

#### **GROSSMONT UNION H.S. DIST - CHAPARRAL HS (Continued)** Trans Name: NORTH STATE ENVIRONMENTAL Trans 2 EPA ID: Not reported Trans 2 Name: Not reported TSDF EPA ID: CAD008252405 Trans Name: PACIFIC RESOURCE RECOVERY TSDF Alt EPA ID: Not reported TSDF Alt Name: Not reported 331 - Off-specification, aged, or surplus organics Waste Code Description: RCRA Code: D001 Meth Code: H141 - Storage, Bulking, And/Or Transfer Off Site--No Treatment/Reovery (H010-H129) Or (H131-H135) Quantity Tons: 0.002 Waste Quantity: 4 Quantity Unit: Ρ Additional Code 1: Not reported Additional Code 2: Not reported Additional Code 3: Not reported Additional Code 4: Not reported Additional Code 5: Not reported Additional Info: Year: 2016 Gen EPA ID: CAD981632714 Shipment Date: 20150924 1/11/2016 22:15:53 Creation Date: 20150924 Receipt Date: Manifest ID: 005896250JJK Trans EPA ID: Not reported **RESTORATION MANAGEMENT COMPANY** Trans Name: Trans 2 EPA ID: Not reported Trans 2 Name: Not reported CAD009007626 TSDF EPA ID: Trans Name: AZUSA LAND RECLAMATION TSDF Alt EPA ID: Not reported TSDF Alt Name: Not reported Waste Code Description: 151 - Asbestos-containing waste RCRA Code: Not reported Meth Code: H132 - Landfill Or Surface Impoundment That Will Be Closed As Landfill( To Include On-Site Treatment And/Or Stabilization) Quantity Tons: 1.61 Waste Quantity: 7 Quantity Unit: Υ Additional Code 1: Not reported Additional Code 2: Not reported Additional Code 3: Not reported Additional Code 4: Not reported Additional Code 5: Not reported Shipment Date: 20150829 Creation Date: 2/9/2016 22:15:26 Receipt Date: 20150901 Manifest ID: 005896252JJK CAL000367448 Trans EPA ID: Trans Name: STAR RESOURCES CORP Trans 2 EPA ID: CAR000183160 GIOSAND ENV TRANSPORTATION Trans 2 Name:

Database(s) EPA

EDR ID Number EPA ID Number

S113008389

#### GROSSMONT UNION H.S. DIST - CHAPARRAL HS (Continued)

TSDF EPA ID: Trans Name: TSDF Alt EPA ID: TSDF Alt Name: Waste Code Description: RCRA Code: Meth Code: Quantity Tons: Waste Quantity: Quantity Unit: Additional Code 1: Additional Code 2: Additional Code 3: Additional Code 4: Additional Code 5: Shipment Date: Creation Date: Receipt Date: Manifest ID: Trans EPA ID: Trans Name: Trans 2 EPA ID: Trans 2 Name: TSDF EPA ID: Trans Name: TSDF Alt EPA ID: TSDF Alt Name: Waste Code Description: RCRA Code: Meth Code: Quantity Tons: Waste Quantity: Quantity Unit: Additional Code 1: Additional Code 2: Additional Code 3: Additional Code 4: Additional Code 5: Shipment Date: Creation Date: Receipt Date: Manifest ID: Trans EPA ID: Trans Name: Trans 2 EPA ID: Trans 2 Name: TSDF EPA ID: Trans Name: TSDF Alt EPA ID: **TSDF Alt Name:** Waste Code Description: RCRA Code: Meth Code: Quantity Tons:

Waste Quantity:

AZR000506980 SOUTH YUMA COUNTY LANDFILL Not reported Not reported 151 - Asbestos-containing waste Not reported - Not reported 8.05 35 Υ Not reported Not reported Not reported Not reported Not reported 20150825 2/10/2016 22:15:22 20150828 005896251JJK CAL000367448 STAR RESOURCES CORPORATION CAR000183160 GIOSAND ENV TRANSPORTATION CAD009007626 AZUSA LAND RECLAMATION AZR000506980 SOUTH YUMA COUNTY LANDFILL 151 - Asbestos-containing waste Not reported - Not reported 9.2 40 Y Not reported Not reported Not reported Not reported Not reported 20150821 2/9/2016 22:15:26 20150901 005896248JJK CAL000367448 STAR RESOURCES CORP CAR000183160 GIOSAND ENV TRANSPORTATION CAD009007626 AZUSA LAND RECLAMATION AZR000506980 SOUTH YUMA COUNTY LANDFILL 151 - Asbestos-containing waste Not reported - Not reported 9.2 40

Database(s)

EDR ID Number EPA ID Number

S113008389

ROSSMONT UNION H.S. DIST - CHAPARRAL HS (Continued)		
Quantity Unit:	Y	
Additional Code 1:	Not reported	
Additional Code 2:	Not reported	
Additional Code 3:	Not reported	
Additional Code 4:	Not reported	
Additional Code 5:	Not reported	
Additional Obde 5.	Notreported	
Additional Info:		
Year:	1994	
Gen EPA ID:	CAD981632714	
Shipment Date:	19941212	
Creation Date:	3/28/1996 0:00:00	
Receipt Date:	19941213	
Manifest ID:	93481914	
Trans EPA ID:	CAT080011059	
Trans Name:	Not reported	
Trans 2 EPA ID:	•	
	Not reported	
Trans 2 Name: TSDF EPA ID:	Not reported	
	CAT080011059	
Trans Name:	Not reported	
TSDF Alt EPA ID:	CAT080011059	
TSDF Alt Name:	Not reported	
Waste Code Description:	221 - Waste oil and mixed oil	
RCRA Code:	Not reported	
Meth Code:	R01 - Recycler	
Quantity Tons:	4.94	
Waste Quantity:	1300	
Quantity Unit:	G	
Additional Code 1:	Not reported	
Additional Code 2:	Not reported	
Additional Code 3:	Not reported	
Additional Code 4:	Not reported	
Additional Code 5:	Not reported	
Shipment Date:	19940329	
Creation Date:	3/25/1996 0:00:00	
Receipt Date:	19940330	
Manifest ID:	92529353	
Trans EPA ID:	CAD983641101	
Trans Name:	Not reported	
Trans 2 EPA ID:	•	
Trans 2 Name:	Not reported	
	Not reported	
	CAT008010101	
	Not reported	
TSDF Alt EPA ID:	CAT080010101	
TSDF Alt Name:	Not reported	
Waste Code Description:	331 - Off-specification, aged, or surplus organics	
RCRA Code:	D001	
Meth Code:	H01 - Transfer Station	
Quantity Tons:	0.075	
Waste Quantity:	150	
Quantity Unit:	P	
Additional Code 1:	Not reported	
Additional Code 2:	Not reported	
Additional Code 3:	Not reported	
Additional Code 4:	Not reported	

#### .... ٦ GR

Database(s) EP

EDR ID Number EPA ID Number

#### **GROSSMONT UNION H.S. DIST - CHAPARRAL HS (Continued)**

Additional Code 5: Shipment Date: Creation Date: Receipt Date: Manifest ID: Trans EPA ID: Trans Name: Trans 2 EPA ID: Trans 2 Name: TSDF EPA ID: Trans Name: TSDF Alt EPA ID:

**TSDF Alt Name:** 

RCRA Code:

Quantity Tons:

Quantity Unit:

Waste Quantity:

Additional Code 1:

Additional Code 2:

Additional Code 3:

Additional Code 4:

Additional Code 5:

Shipment Date:

Creation Date:

Receipt Date:

Trans EPA ID:

Trans 2 EPA ID:

Trans 2 Name:

TSDF EPA ID:

TSDF Alt Name:

Waste Code Description:

Trans Name: TSDF Alt EPA ID:

RCRA Code:

Quantity Tons:

Quantity Unit:

Waste Quantity:

Additional Code 1:

Additional Code 2:

Additional Code 3:

Additional Code 4:

Additional Code 5:

Shipment Date:

Creation Date:

Receipt Date: Manifest ID:

Trans EPA ID:

Trans 2 EPA ID:

Trans Name:

Meth Code:

Trans Name:

Manifest ID:

Meth Code:

Waste Code Description:

Not reported 19940329 3/25/1996 0:00:00 19940330 92529353 CAD983641101 Not reported Not reported Not reported CAT008010101 Not reported CAT080010101 Not reported 122 - Alkaline solution without metals (pH > 12.5 D002 T01 - Treatment, Tank 0.0041 1 G Not reported Not reported Not reported Not reported Not reported 19940329 3/25/1996 0:00:00 19940330 92529353 CAD983641101 Not reported Not reported Not reported CAT008010101 Not reported CAT080010101 Not reported 291 - Latex waste Not reported H01 - Transfer Station 0.075 150 Ρ Not reported Not reported Not reported Not reported Not reported 19940329 3/25/1996 0:00:00 19940330 92529353 CAD983641101 Not reported Not reported

Not reported

PO BOX 1043

Database(s)

EDR ID Number EPA ID Number

S113008389

#### **GROSSMONT UNION H.S. DIST - CHAPARRAL HS (Continued)**

Trans 2 Name: TSDF EPA ID: Trans Name: TSDF Alt EPA ID: **TSDF Alt Name:** Waste Code Description: RCRA Code: Meth Code: Quantity Tons: Waste Quantity: Quantity Unit: Additional Code 1: Additional Code 2: Additional Code 3: Additional Code 4: Additional Code 5: Additional Info: Year: Gen EPA ID: Shipment Date: Creation Date: Receipt Date: Manifest ID: Trans EPA ID: Trans Name: Trans 2 EPA ID: Trans 2 Name: TSDF EPA ID: Trans Name: TSDF Alt EPA ID: **TSDF Alt Name:** Waste Code Description: RCRA Code: Meth Code: Quantity Tons: Waste Quantity: Quantity Unit: Additional Code 1: Additional Code 2: Additional Code 3: Additional Code 4: Additional Code 5: HWTS:

Name: Address: Address 2: City,State,Zip: EPA ID: Inactive Date: Create Date: Last Act Date: Mailing Name: Mailing Address: Not reported CAT008010101 Not reported CAT080010101 Not reported - Not reported D001 H01 - Transfer Station 0.0041 1 G Not reported Not reported Not reported Not reported Not reported 2011 CAD981632714 20110203 7/14/2011 18:30:34 20110210 006791006JJK CAR000206086 NORTH STATE ENVIRONMENTAL Not reported Not reported CAD008252405 PACIFIC RESOURCE RECOVERY Not reported Not reported 331 - Off-specification, aged, or surplus organics D001 H061 - Fuel Blending Prior To Energy Recovery At Another Site 0.0125 25 Ρ Not reported Not reported Not reported Not reported Not reported **GROSSMONT UNION H.S. DIST - CHAPARRAL HS** 1600 N CUYAMACA ST Not reported EL CAJON, CA 920201109 CAD981632714 Not reported 04/10/1987 08/05/2019

Database(s) EPA ID I

EDR ID Number EPA ID Number

#### GROSSMONT UNION H.S. DIST - CHAPARRAL HS (Continued)

Mailing Address 2: Mailing City,State,Zip: Owner Name: Owner Address: Owner Address 2: Owner City,State,Zip: Contact Name: Contact Address: Contact Address 2: Contact Address 2: City,State,Zip:

NAICS: EPA ID:

Create Date:

NAICS Code:

Inactive Date:

Facility Name: Facility Address:

Facility City:

Facility County:

Facility State:

Facility Zip:

Facility Address 2:

NAICS Description:

Issued EPA ID Date:

Not reported LA MESA, CA 919441043 GROSSMONT UNION HIGH SCH DIST PO BOX 1043 Not reported LA MESA, CA 919441043 DIANNE HENDRICKS 1100 MURRAY DRIVE Not reported EL CAJON, CA 92020

#### CAD981632714 2009-03-04 10:42:15 61111 Elementary and Secondary Schools 1987-04-10 00:00:00 Not reported GROSSMONT UNION H.S. DIST - CHAPARRAL HS 1600 N CUYAMACA ST Not reported EL CAJON 37 CA 920201109

21 ESE 1/2-1 0.768 mi. 4055 ft.	MONTES METAL FINISHING INC 1903 FRIENDSHIP DR EL CAJON, CA 92020	RCRA-SQG ENVIROSTOR San Diego Co. HMMD HAZNET CERS	1004677570 CAR000099002
Relative:		HWTS	
Lower	RCRA-SQG:		
Actual:	Date form received by agency	/: 2004-02-18 00:00:00.0	
366 ft.	Facility name:	MONTES METAL FINISHING INC	
	Facility address:	1903 FRIENDSHIP DR	
		EL CAJON, CA 92020	
	EPA ID:	CAR000099002	
	Contact:	VICTORIA OGANESYAN	
	Contact address:	Not reported	
		Not reported	
	Contact country:	US	
	Contact telephone:	619-449-8260	
	Contact email:	Not reported 09	
	EPA Region: Classification:	Small Small Quantity Generator	
	Description:	Handler: generates more than 100 and less than 1000 kg of hazardous	
	Description.	waste during any calendar month and accumulates less than 6000 kg of	
		hazardous waste at any time; or generates 100 kg or less of hazardous	
		waste during any calendar month, and accumulates more than 1000 kg of	
		hazardous waste at any time	
		······	
	Owner/Onereter Summer :		
	Owner/Operator Summary: Owner/operator name:	OSCAR A MONTES	
	Owner/operator address:	1903 FRIENDSHIP DR	
	Owner/operator address.	EL CAJON, CA 92020	

Database(s)

EDR ID Number EPA ID Number

1004677570

### MONTES METAL FINISHING INC (Continued)

Ov Ov Ov	vner/operator country: vner/operator telephone: vner/operator email: vner/operator fax:	Not reported 619-449-8260 Not reported Not reported
	vner/operator extension:	Not reported
	gal status:	Private
	vner/Operator Type:	Owner
	vner/Op start date:	Not reported
00	vner/Op end date:	Not reported
Ov	vner/operator name:	OSCAR A MONTES
Ov	vner/operator address:	Not reported
_		Not reported
	vner/operator country:	US
	vner/operator telephone:	Not reported
	vner/operator email:	Not reported
	vner/operator fax:	Not reported
	vner/operator extension:	Not reported
	gal status:	Private
	vner/Operator Type:	Operator
	vner/Op start date:	1988-01-01 00:00:00.
00	vner/Op end date:	Not reported
Ov	vner/operator name:	OSCAR A MONTES
Ov	vner/operator address:	1903 FRIENDSHIP DR
		EL CAJON, CA 92020
	vner/operator country:	US
	vner/operator telephone:	Not reported
	vner/operator email:	Not reported
	vner/operator fax:	Not reported
	vner/operator extension:	Not reported
	gal status:	Private
Ov	vner/Operator Type:	Owner
	vner/Op start date:	1988-01-01 00:00:00.
Öv	vner/Op end date:	Not reported
Hand	ler Activities Summary:	
	S. importer of hazardous wa	aste: No
	xed waste (haz. and radioa	
	ecycler of hazardous waste:	No
	ansporter of hazardous was	
	eater, storer or disposer of I	
	derground injection activity	
	n-site burner exemption:	No
	rnace exemption:	No
	ed oil fuel burner:	No
	ed oil processor:	No
	er oil refiner:	No
	and all first as a distant of a brown	an Nia

Historical Generators:

Used oil fuel marketer to burner:

Used oil Specification marketer:

Used oil transfer facility:

Used oil transporter:

Date form received by agency: 2004-02-18 00:00:00.0 Site name: MONTES METAL FINISHING INC

No

No

No

No

APN:

NONE SPECIFIED

MAP FINDINGS

Database(s) **EPA ID Number** MONTES METAL FINISHING INC (Continued) 1004677570 Classification: Large Quantity Generator Date form received by agency: 2001-06-25 00:00:00.0 MONTES METAL FINISHING INC Site name: Classification: Small Quantity Generator Hazardous Waste Summary: Waste code: F003 Waste name: THE FOLLOWING SPENT NONHALOGENATED SOLVENTS: XYLENE, ACETONE, ETHYL ACETATE, ETHYL BENZENE, ETHYL ETHER, METHYL ISOBUTYL KETONE, N-BUTYL ALCOHOL, CYCLOHEXANONE, AND METHANOL; ALL SPENT SOLVENT MIXTURES/BLENDS CONTAINING, BEFORE USE, ONLY THE ABOVE SPENT NONHALOGENATED SOLVENTS; AND ALL SPENT SOLVENT MIXTURES/BLENDS CONTAINING, BEFORE USE, ONE OR MORE OF THE ABOVE NONHALOGENATED SOLVENTS, AND A TOTAL OF TEN PERCENT OR MORE (BY VOLUME) OF ONE OR MORE OF THOSE SOLVENTS LISTED IN F001, F002, F004, AND F005; AND STILL BOTTOMS FROM THE RECOVERY OF THESE SPENT SOLVENTS AND SPENT SOLVENT MIXTURES. Waste code: F006 WASTEWATER TREATMENT SLUDGES FROM ELECTROPLATING OPERATIONS, EXCEPT Waste name: FROM THE FOLLOWING PROCESSES: (1) SULFURIC ACID ANODIZING OF ALUMINUM; (2) TIN PLATING ON CARBON STEEL; (3) ZINC PLATING (SEGREGATED BASIS) ON CARBON STEEL; (4) ALUMINUM OR ZINC-ALUMINUM PLATING ON CARBON STEEL; (5) CLEANING/STRIPPING ASSOCIATED WITH TIN, ZINC, AND ALUMINUM PLATING ON CARBON STEEL; AND (6) CHEMICAL ETCHING AND MILLING OF ALUMINUM. Violation Status: No violations found ENVIROSTOR: MONTES METAL FINISHING Name: Address: 1903 FRIENDSHIP DRIVE EL CAJON, CA 92020 City,State,Zip: 71003759 Facility ID: Status: Inactive - Needs Evaluation Status Date: Not reported Not reported Site Code: Site Type: Tiered Permit Site Type Detailed: **Tiered Permit** Acres: Not reported NPL: NO NONE SPECIFIED **Regulatory Agencies:** NONE SPECIFIED Lead Agency: Program Manager: Not reported Supervisor: Robert Senga **Division Branch: Cleanup Cypress** Assembly: 71 Senate: 38 Not reported Special Program: **Restricted Use:** NO Site Mgmt Req: NONE SPECIFIED Funding: Not reported Latitude: 32.79477 -116.9625 Lonaitude:

EDR ID Number

Database(s)

EDR ID Number EPA ID Number

# MONTES METAL FINISHING INC (Continued)

Potential COC: Confirmed COC:	NONE SPECIFIED NONE SPECIFIED NONE SPECIFIED CAR000099002 EPA Identification Number 110002413558 EPA (FRS #) 71003759 Envirostor ID Number
Complete d lafe.	
Completed Info: Completed Area Name: Completed Sub Area Nam Completed Document Typ Completed Date: Comments:	•
Future Area Name: Future Sub Area Name: Future Document Type: Future Due Date: Schedule Area Name: Schedule Sub Area Name Schedule Document Type Schedule Due Date: Schedule Revised Date:	
HMMD SAN DIEGO:	
Name: Address: City,State,Zip: Permit Number: Business Type: EPA Id Number: APN: Last HMMD Inspection: Facility Telephone: Permit Status: Permit Expiration: Date Last Updated: Facility Owner: Facility Mailing Address: Facility Mailing Address: Facility Mailing City: Facility Mailing State: Facility Mailing State: Facility Mailing State: Facility Mailing Zip: UST Owner: Handle Regulated Hazmar Own Or Operate UST: Subject To APSA: Generate Haz Waste: Treat Haz Waste:	SUPERIOR POOL PRODUCTS LLC 1903 FRIENDSHIP DR EL CAJON, CA 92020 208823 6HK73 Not reported 387-190-07-00 03/15/2010 619-447-2466 OPEN 03/31/2013 11/02/2012 SCP POOLCORP 1903 FRIEDNSHIP DR #102 EL CAJON CA 92020 Not reported Not reported
Inventory Active Permits (not	SQG Medical):
Permit Number: Update Date: Case Number:	208823 11/02/2012 Not reported

EDR ID Number Database(s) EPA ID Number

# MONTES METAL FINISHING INC (Continued)

Name:	ALGAECIDE 50
Other Information:	POLY(OXYETHILENE (DIMETHYLIMNIO) ETHYLENE (DIMETILIMNIO)
Material Waste:	Material
Hazardous Categories 1:	ACUTE
Hazardous Categories 2:	Not reported
Permit Number:	208823
Update Date:	11/02/2012
Case Number:	MIXTURE
Name:	BIO-DEX PROTECT ALL SUPREME
Other Information:	Not reported
Material Waste:	Material
Hazardous Categories 1:	ACUTE
Hazardous Categories 2:	Not reported
Permit Number:	208823
Update Date:	11/02/2012
•	
Case Number:	68855-54-9
Name:	CALCIUM HYPOCHLORITE (HYDRATED)
Other Information:	DRI SHOCK
Material Waste:	Material
Hazardous Categories 1:	ACUTE
•	
Hazardous Categories 2:	CHRONIC
Permit Number:	208823
Update Date:	11/02/2012
•	
Case Number:	7758-98-7
Name:	COPPER TRIETHANOLAMINE COMPLEX ALGAE PLUS
Other Information:	AQUATRINE
Material Waste:	Material
Hazardous Categories 1:	REACTIVE
Hazardous Categories 2:	ACUTE
ů.	
Permit Number:	208823
Update Date:	11/02/2012
Case Number:	14808-60-7
Name:	CRYSTALLINE SILICA
Other Information:	EL PASO WALL TILE
Material Waste:	Material
Hazardous Categories 1:	CHRONIC
Hazardous Categories 2:	Not reported
Permit Number:	208823
	11/02/2012
Update Date:	
Case Number:	108-80-5
Name:	CYANURIC ACID-POOL CONDITIONER STABILIZER 100%
Other Information:	Not reported
Material Waste:	Material
Hazardous Categories 1:	ACUTE
Hazardous Categories 2:	CHRONIC
Permit Number:	208823
Update Date:	11/02/2012
Case Number:	85-68-7
Name:	DECK O SEAL BUTYL BENZYL PHTHELATE
Other Information:	Not reported
Material Waste:	Material

Database(s)

EDR ID Number EPA ID Number

#### MONTES METAL FINISHING INC (Continued)

Hazardous Categories 1: FIRE ACUTE Hazardous Categories 2: Permit Number: 208823 Update Date: 11/02/2012 Case Number: 13840-33-0 DIATOMACCOUS EARTH Name: Other Information: Not reported Material Waste: Material Hazardous Categories 1: ACUTE Hazardous Categories 2: CHRONIC 208823 Permit Number: Update Date: 11/02/2012 Case Number: 2893-78-9 Name: DISCHLOROISOCYANURIC ACID, DRY DI-CLOR Other Information: Not reported Material Waste: Material Hazardous Categories 1: FIRE ACUTE Hazardous Categories 2: Permit Number: 208823 Update Date: 11/02/2012 Case Number: 7758-94-3 Name: FLORIC ACID STAIN Other Information: Not reported Material Waste: Material Hazardous Categories 1: FIRE Hazardous Categories 2: Not reported Permit Number: 208823 Update Date: 11/02/2012 Case Number: 7647-01-0 Name: HYDROCHLORIC ACID; SULFURIC ACID Other Information: TILE CLEANER Material Waste: Material Hazardous Categories 1: ACUTE Hazardous Categories 2: EXTREMELY HAZARDOUS 208823 Permit Number: Update Date: 11/02/2012 Case Number: 10294-56-1 Name: METAL GONE, METAL OUT, METAL MAGNET Other Information: Not reported Material Waste: Material Hazardous Categories 1: ACUTE Hazardous Categories 2: Not reported Permit Number: 208823 Update Date: 11/02/2012 Case Number: 109-99-9 Name: METHYL ETHYL KETONE, TETRAHYDROFORAN PVC CEMENT Other Information: Not reported Material Waste: Material Hazardous Categories 1: FIRE Hazardous Categories 2: REACTIVE

Database(s)

EDR ID Number EPA ID Number

#### MONTES METAL FINISHING INC (Continued)

Permit Number: 208823 11/02/2012 Update Date: Case Number: 7647-01-0 Name: MURIATIC ACID Other Information: Not reported Material Waste: Material Hazardous Categories 1: ACUTE Hazardous Categories 2: CHRONIC Permit Number: 208823 Update Date: 11/02/2012 65977-15-1 Case Number: PORTLAND CEMENT Name: Other Information: Not reported Material Waste: Material Hazardous Categories 1: ACUTE Hazardous Categories 2: CHRONIC Permit Number: 208823 11/02/2012 Update Date: Case Number: 10058-23-8 POTASIUM PEROXYMONOPERSULFATE Name: Other Information: NON-CHLORINE SHOCK Material Waste: Material CHRONIC Hazardous Categories 1: Hazardous Categories 2: Not reported Permit Number: 208823 Update Date: 11/02/2012 Case Number: Not reported POTASSIUM MONOSULFATE Name: Other Information: Not reported Material Waste: Material Hazardous Categories 1: ACUTE Hazardous Categories 2: Not reported Permit Number: 208823 Update Date: 11/02/2012 68476-85-7 Case Number: PROPANE Name: Other Information: Not reported Material Waste: Material Hazardous Categories 1: Not reported Hazardous Categories 2: Not reported Permit Number: 208823 Update Date: 11/02/2012 Case Number: MIXTURE RAPID SET CEMENT Name: Other Information: Not reported Material Waste: Material Hazardous Categories 1: ACUTE Hazardous Categories 2: Not reported Permit Number: 208823 Update Date: 11/02/2012 Case Number: 14808-66-7

Database(s)

EDR ID Number EPA ID Number

#### MONTES METAL FINISHING INC (Continued)

SAND TOPPING MIX Name: Other Information: Not reported Material Waste: Material Hazardous Categories 1: ACUTE Hazardous Categories 2: Not reported 208823 Permit Number: Update Date: 11/02/2012 Case Number: 14808-60-7 Name: SILICA SAND Other Information: Not reported Material Waste: Material Hazardous Categories 1: ACUTE Hazardous Categories 2: CHRONIC Permit Number: 208823 Update Date: 11/02/2012 Case Number: 7681-38-1 Name: SODIUM BISULFATE Other Information: Not reported Material Waste: Material Hazardous Categories 1: ACUTE Hazardous Categories 2: Not reported Permit Number: 208823 Update Date: 11/02/2012 Case Number: 7647-15-6 Name: SODIUM BROMIDE Other Information: Not reported Material Waste: Material Hazardous Categories 1: REACTIVE Hazardous Categories 2: ACUTE Permit Number: 208823 Update Date: 11/02/2012 Case Number: 497-19-6 SODIUM CARBONATE Name: Other Information: PH UP, SODA ASH, ALKALINITY PLUS Material Waste: Material Hazardous Categories 1: ACUTE Hazardous Categories 2: Not reported Permit Number: 208823 Update Date: 11/02/2012 Case Number: 15630-89-4 SODIUM CARBONATE PEROXYHYDRATE Name: Other Information: ATTACK Material Waste: Material Hazardous Categories 1: ACUTE Hazardous Categories 2: Not reported Permit Number: 208823 Update Date: 11/02/2012 Case Number: 51580-86-0 Name: SODIUM DICHLOR 5-TRIAZINCTRIONE DIHYDRATE, 100% Other Information: Not reported Material Waste: Material

Database(s)

EDR ID Number EPA ID Number

# MONTES METAL FINISHING INC (Continued)

Hazardous Categories 1:	ACUTE
Hazardous Categories 2:	CHRONIC
Permit Number:	208823
Update Date:	11/02/2012
Case Number:	7661-52-9
Name:	SODIUM HYPOCHLORITE
Other Information:	Not reported
Material Waste:	Material
Hazardous Categories 1:	ACUTE
Hazardous Categories 2:	CHRONIC
Permit Number:	208823
Update Date:	11/02/2012
Case Number:	MIXTURE
Name:	STAIN & SCALE PREVENTION
Other Information:	Not reported
Material Waste:	Material
Hazardous Categories 1:	ACUTE
Hazardous Categories 2:	Not reported
Permit Number:	208823
Update Date:	11/02/2012
Case Number:	87-90-1
Name:	THRICHLOROISOCYANURIC ACID
Other Information:	Not reported
Material Waste:	Material
Hazardous Categories 1:	FIRE
Hazardous Categories 2:	ACUTE
Permit Number:	208823
Update Date:	11/02/2012
Case Number:	87-90-1
Name:	TRICHLORO-S-TRIAZINE TRIONE 100%
Other Information:	Not reported
Material Waste:	Material
Hazardous Categories 1:	ACUTE
Hazardous Categories 2:	CHRONIC
Permit Number:	208823
Update Date:	11/02/2012
Case Number:	14808-60-7
Name:	WETCOTE TILE GROUT
Other Information:	Not reported
Material Waste:	Material
Hazardous Categories 1:	ACUTE
Hazardous Categories 2:	Not reported
Name:	ATWATER SUPPLY INC (DBA JOHNSTONE SUPPLY)
Address:	1903 FRIENDSHIP DR 102
City,State,Zip:	EL CAJON, CA 92020
Permit Number:	Not reported
Business Type:	Not reported
EPA Id Number:	Not reported
APN:	Not reported
Last HMMD Inspection:	Not reported

Database(s)

EDR ID Number EPA ID Number

#### MONTES METAL FINISHING INC (Continued)

Facility Telephone: 619-579-9575 Permit Status: Permit Renewed Permit Expiration: Not reported Date Last Updated: 01/09/2020 Facility Owner: Not reported Facility Mailing Address: 4320 Pacific Hwy, San Diego, CA 92110 Not reported Facility Mailing City: Facility Mailing State: Not reported Facility Mailing Zip: Not reported UST Owner: Ν Handle Regulated Hazmat: Not reported Own Or Operate UST: Not reported Subject To APSA: Not reported Generate Haz Waste: Ν Treat Haz Waste: Ν Generate Medical Waste: Not reported Inspection Violation: Record ID: DEH2007-HUPFP-208823 Permit Status: Permit Renewed Active Permit: v Facility Id Number: 37-000-208823 Program Element: Hazardous Materials Release Response Plans Inspection Type: Routine 5490009 Inspection Number: 2016-05-24T00:00:00.000 Return To Compliance Date: Nov. Yes Violation Classification: Class I Underground Storage Tank Id: Not reported Container/Tank Id: Not reported 2020-01-09T01:27:22.000 Last Update: Inspection Date: 2015-09-29T15:39:00.000 Violation Code: HMD1001 Unified Program Facility permit not obtained for hazardous materials. SDCC 68.905 Record ID: DEH2007-HUPFP-208823 Permit Status: Permit Renewed Active Permit: Υ Facility Id Number: 37-000-208823 Program Element: Hazardous Materials Release Response Plans Inspection Type: Routine Inspection Number: 5750928 Return To Compliance Date: 2017-09-29T00:00:00.000 Nov: No Violation Classification: Class II Underground Storage Tank Id: Not reported Container/Tank Id: Not reported Last Update: 2020-01-09T01:27:22.000 Inspection Date: 2017-09-08T08:56:00.000 1010017 HMBP not readily available to facility personnel or the CUPA. Violation Code: HSC 25505(c) DEH2007-HUPFP-208823 Record ID: Permit Status: Permit Renewed Active Permit: Y Facility Id Number: 37-000-208823 Program Element: Hazardous Materials Release Response Plans Inspection Type: Routine

Database(s)

EDR ID Number EPA ID Number

# MONTES METAL FINISHING INC (Continued)

Inspection Number: Return To Compliance Date: Nov: Violation Classification: Underground Storage Tank Id: Container/Tank Id: Last Update: Inspection Date: Violation Code:	5490009 2016-05-24T00:00:00.000 No Class II Not reported Not reported 2020-01-09T01:27:22.000 2015-09-29T15:39:00.000 1010002 HMBP not submitted to the CUPA in CERS. HSC 25508(a)(1)(A); HSC 25404(e)(4); 27 CCR 15188(a), (d)
Record ID: Permit Status: Active Permit: Facility Id Number: Program Element: Inspection Type: Inspection Number: Return To Compliance Date: Nov: Violation Classification: Underground Storage Tank Id: Container/Tank Id: Last Update: Inspection Date: Violation Code:	DEH2007-HUPFP-208823 Permit Renewed Y 37-000-208823 Hazardous Materials Release Response Plans Routine 5490009 2016-05-24T00:00:00.000 No Class II Not reported Not reported 2020-01-09T01:27:22.000 2015-09-29T15:39:00.000 1010001 HMBP not established/implemented HSC 25505(a) and 25507(a)
Violation Code: Record ID: Permit Status: Active Permit: Facility Id Number: Program Element: Inspection Type: Inspection Number: Return To Compliance Date: Nov: Violation Classification: Underground Storage Tank Id: Container/Tank Id: Last Update: Inspection Date: Violation Code:	1010001 HMBP not established/ implemented. HSC 25505(a) and 25507(a) DEH2007-HUPFP-208823 Permit Renewed Y 37-000-208823 Hazardous Materials Release Response Plans Routine 5750928 2017-09-29T00:00:00.000 No Class II Not reported Not reported 2020-01-09T01:27:22.000 2017-09-08T08:56:00.000 1010008 HMBP not certified annually as complete and accurate in CERS. HSC 25508(a)(1)(A), 25508.2, 19 CCR 2654(b)
Record ID: Permit Status: Active Permit: Facility Id Number: Program Element: Inspection Type: Inspection Type: Inspection Number: Return To Compliance Date: Nov: Violation Classification: Underground Storage Tank Id: Container/Tank Id: Last Update:	DEH2007-HUPFP-208823 Permit Renewed Y 37-000-208823 Hazardous Materials Release Response Plans Routine 5750928 2017-09-29T00:00:00.000 No Class II Not reported Not reported 2020-01-09T01:27:22.000

EDR ID Number Database(s) EPA ID Number

#### **MONTES METAL FINISHING INC (Continued)**

Inspection Date: 2017-09-08T08:56:00.000 1010004 Chemical inventory incomplete or not submitted in CERS. HSC Violation Code: 25505(a)(1); 25507(a); 25508(a)(1)(A); 25508.1(a-b); 19 CCR 2654 (a) or (d) Record ID: DEH2007-HUPFP-208823 Permit Renewed Permit Status: Active Permit: Y Facility Id Number: 37-000-208823 Program Element: Hazardous Materials Release Response Plans Inspection Type: Routine Inspection Number: 5750928 Return To Compliance Date: 2017-12-01T00:00:00.000 Nov: No Violation Classification: Class II Underground Storage Tank Id: Not reported Not reported Container/Tank Id: 2020-01-09T01:27:22.000 Last Update: Inspection Date: 2017-09-08T08:56:00.000 1020002 Initial &/or annual employee training not conducted for Violation Code: hazardous materials management &/or employee training records not available or not maintained for 3 years. HSC 25505(a)(4); 19 CCR 2659(b) Waste and Materials: DEH2007-HUPFP-208823 Record ID: Permit Renewed Permit Status: Active Permit: Υ DEH2016-HCHEM-0102931 Child Record Id: Trade Secret: Ν Hazardous Material Type: Mixture Last Updated: 2017-07-28T02:32:47.000 Chemical Name: Not reported **R-410A REFRIGERANT GAS** Common Name: Case Number: Not reported Record ID: DEH2007-HUPFP-208823 Permit Status: Permit Renewed Active Permit: Y DEH2016-HCHEM-0102932 Child Record Id: Trade Secret: Ν Hazardous Material Type: Pure Last Updated: 2017-07-28T02:32:47.000 CHLORODIFLUOROMETHANE Chemical Name: Common Name: **R-22 REFRIGERANT GAS (FREON)** Case Number: 75-45-6 Record ID: DEH2007-HUPFP-208823 Permit Status: Permit Renewed Active Permit: Υ Child Record Id: DEH2016-HCHEM-0102933 Trade Secret: Ν Hazardous Material Type: Mixture Last Updated: 2017-07-28T02:32:47.000 Chemical Name: Not reported Common Name: **R407A REFRIGERANT GAS** Case Number: Not reported

Database(s)

EDR ID Number **EPA ID Number** 

#### MONTES METAL FINISHING INC (Continued)

Record ID:

Record ID:

DEH2007-HUPFP-208823 Permit Renewed Permit Status: Active Permit: Υ Child Record Id: Trade Secret: Ν Hazardous Material Type: Mixture Last Updated: Chemical Name: Common Name: Case Number:

Permit Status: Active Permit: Child Record Id: Trade Secret: Hazardous Material Type: Last Updated: Chemical Name: Common Name: Case Number:

Record ID: Permit Status: Active Permit: Child Record Id: Trade Secret: Hazardous Material Type: Last Updated: Chemical Name: Common Name: Case Number:

Record ID: Permit Status: Active Permit: Child Record Id: Trade Secret: Hazardous Material Type: Last Updated: Chemical Name: Common Name: Case Number:

Record ID: Permit Status: Active Permit: Child Record Id: Trade Secret: Hazardous Material Type: Last Updated: Chemical Name: Common Name: Case Number:

Record ID: Permit Status: DEH2016-HCHEM-0102934 2017-07-28T02:32:47.000 Not reported 422D REFRIGERANT GAS Not reported DEH2007-HUPFP-208823 Permit Renewed

DEH2016-HCHEM-0102935 N Mixture 2017-07-28T02:32:47.000 Not reported 409A REFRIGERANT GAS Not reported

DEH2007-HUPFP-208823 Permit Renewed Y DEH2016-HCHEM-0102936 Ν Mixture 2017-07-28T02:32:47.000 Not reported **R404A REFRIGERANT GAS** Not reported

DEH2007-HUPFP-208823 Permit Renewed Y DEH2016-HCHEM-0102937 Ν Mixture 2017-07-28T02:32:47.000 Not reported NU-22B-R422B Not reported

DEH2007-HUPFP-208823 Permit Renewed Υ DEH2016-HCHEM-0102938 Ν Mixture 2017-07-28T02:32:47.000 Not reported 407C REFRIGERANT GAS Not reported

DEH2007-HUPFP-208823 Permit Renewed

Database(s)

EDR ID Number EPA ID Number

#### MONTES METAL FINISHING INC (Continued)

Active Permit: Υ Child Record Id: DEH2016-HCHEM-0102939 Trade Secret: Ν Hazardous Material Type: Mixture 2017-07-28T02:32:47.000 Last Updated: Chemical Name: PROPANE PROPANE Common Name: Case Number: Not reported Record ID: DEH2007-HUPFP-208823 Permit Status: Permit Renewed Active Permit: Y Child Record Id: DEH2020-HCHEM-0242261 Trade Secret: Ν Hazardous Material Type: Mixture 2020-01-09T01:27:26.000 Last Updated: Chemical Name: Not reported **R-410A REFRIGERANT GAS** Common Name: Case Number: Not reported Record ID: DEH2007-HUPFP-208823 Permit Status: Permit Renewed Active Permit: Υ Child Record Id: DEH2020-HCHEM-0242262 Trade Secret: Ν Hazardous Material Type: Pure Last Updated: 2020-01-09T01:27:26.000 Chemical Name: CHLORODIFLUOROMETHANE Common Name: **R-22 REFRIGERANT GAS (FREON)** Case Number: 75-45-6 Record ID: DEH2007-HUPFP-208823 Permit Status: Permit Renewed Active Permit: DEH2020-HCHEM-0242263 Child Record Id: Trade Secret: Ν Hazardous Material Type: Mixture Last Updated: 2020-01-09T01:27:26.000 Chemical Name: Not reported R404A REFRIGERANT GAS Common Name: Case Number: Not reported Record ID: DEH2007-HUPFP-208823 Permit Status: Permit Renewed Active Permit: Υ DEH2020-HCHEM-0242264 Child Record Id: Trade Secret: Ν Hazardous Material Type: Mixture Last Updated: 2020-01-09T01:27:26.000 Chemical Name: Not reported NU-22B-R422B Common Name: Case Number: Not reported Record ID: DEH2007-HUPFP-208823 Permit Status: Permit Renewed Active Permit: Υ Child Record Id: DEH2020-HCHEM-0242267

Database(s)

EDR ID Number **EPA ID Number** 

#### MONTES METAL FINISHING INC (Continued)

Trade Secret: Ν Hazardous Material Type: Pure Last Updated: 2020-01-09T01:27:26.000 Chemical Name: Carbon Dioxide Common Name: Carbon Dioxide Case Number: 124-38-9 DEH2007-HUPFP-208823 Record ID: Permit Status: Permit Renewed Active Permit: Y DEH2020-HCHEM-0242268 Child Record Id: Trade Secret: Ν Hazardous Material Type: Pure Last Updated: 2020-01-09T01:27:26.000 Chemical Name: Propyne Mixed With Propadiene Common Name: Propyne Mixed With Propadiene Case Number: 59355-75-8 DEH2007-HUPFP-208823 Record ID: Permit Renewed Permit Status: Active Permit: Y Child Record Id: DEH2019-HCHEM-0229672 Trade Secret: Ν Hazardous Material Type: Mixture 2019-09-04T01:28:32.000 Last Updated: Chemical Name: Not reported Common Name: **R-410A REFRIGERANT GAS** Case Number: Not reported DEH2007-HUPFP-208823 Record ID: Permit Status: Permit Renewed Active Permit: Child Record Id: DEH2019-HCHEM-0229673 Trade Secret: Ν Hazardous Material Type: Pure 2019-09-04T01:28:32.000 Last Updated: Chemical Name: CHLORODIFLUOROMETHANE Common Name: **R-22 REFRIGERANT GAS (FREON)** Case Number: 75-45-6 DEH2007-HUPFP-208823 Record ID: Permit Status: Permit Renewed Active Permit: Υ DEH2019-HCHEM-0229674 Child Record Id: Trade Secret: Ν Hazardous Material Type: Mixture Last Updated: 2019-09-04T01:28:32.000 Chemical Name: Not reported Common Name: **R404A REFRIGERANT GAS** Case Number: Not reported DEH2007-HUPFP-208823 Record ID: Permit Status: Permit Renewed Active Permit: Child Record Id: DEH2019-HCHEM-0229675 Trade Secret: Ν Hazardous Material Type: Mixture

Database(s)

EDR ID Number **EPA ID Number** 

### **MONTES METAL FINISHING INC (Continued)**

Last Updated: 2019-09-04T01:28:32.000 Chemical Name: Not reported NU-22B-R422B Common Name: Case Number: Not reported DEH2007-HUPFP-208823 Record ID: Permit Status: Permit Renewed Active Permit: Υ Child Record Id: DEH2019-HCHEM-0229676 Trade Secret: Ν Hazardous Material Type: Mixture 2019-09-04T01:28:32.000 Last Updated: Chemical Name: Not reported Common Name: 407C REFRIGERANT GAS Case Number: Not reported Record ID: DEH2007-HUPFP-208823 Permit Status: Permit Renewed Active Permit: Υ DEH2019-HCHEM-0229677 Child Record Id: Trade Secret: Ν Hazardous Material Type: Mixture Last Updated: 2019-09-04T01:28:32.000 Chemical Name: PROPANE PROPANE Common Name: Case Number: Not reported Record ID: DEH2007-HUPFP-208823 Permit Status: Permit Renewed Active Permit: Υ Child Record Id: DEH2019-HCHEM-0229678 Trade Secret: Ν Hazardous Material Type: Pure Last Updated: 2019-09-04T01:28:32.000 Chemical Name: Carbon Dioxide Common Name: Carbon Dioxide Case Number: 124-38-9 Record ID: DEH2007-HUPFP-208823 Permit Status: Permit Renewed Active Permit: Υ Child Record Id: DEH2019-HCHEM-0229679 Trade Secret: Ν Hazardous Material Type: Pure 2019-09-04T01:28:32.000 Last Updated: Chemical Name: Propyne Mixed With Propadiene Common Name: Propyne Mixed With Propadiene Case Number: 59355-75-8 Record ID: DEH2007-HUPFP-208823 Permit Status: Permit Renewed Active Permit: DEH2017-HCHEM-0160961 Child Record Id: Trade Secret: Ν Hazardous Material Type: Pure 2019-03-20T00:53:17.000 Last Updated: Chemical Name: CHLORODIFLUOROMETHANE

Database(s)

EDR ID Number EPA ID Number

#### **MONTES METAL FINISHING INC (Continued)**

Common Name: **R-22 REFRIGERANT GAS (FREON)** Case Number: 75-45-6 Record ID: DEH2007-HUPFP-208823 Permit Status: Permit Renewed Active Permit: Y DEH2017-HCHEM-0160962 Child Record Id: Trade Secret: Ν Hazardous Material Type: Mixture Last Updated: 2019-03-20T00:53:17.000 Chemical Name: Not reported **R407A REFRIGERANT GAS** Common Name: Case Number: Not reported DEH2007-HUPFP-208823 Record ID: Permit Status: Permit Renewed Active Permit: Y DEH2017-HCHEM-0160963 Child Record Id: Trade Secret: Ν Hazardous Material Type: Mixture Last Updated: 2019-03-20T00:53:17.000 Chemical Name: Not reported Common Name: 422D REFRIGERANT GAS Case Number: Not reported Record ID: DEH2007-HUPFP-208823 Permit Status: Permit Renewed Active Permit: Υ DEH2017-HCHEM-0160964 Child Record Id: Trade Secret: Ν Hazardous Material Type: Mixture Last Updated: 2019-03-20T00:53:17.000 Chemical Name: Not reported Common Name: 409A REFRIGERANT GAS Not reported Case Number: Record ID: DEH2007-HUPFP-208823 Permit Status: Permit Renewed Active Permit: Υ DEH2017-HCHEM-0160965 Child Record Id: Trade Secret: Ν Hazardous Material Type: Mixture Last Updated: 2019-03-20T00:53:17.000 Chemical Name: Not reported **R404A REFRIGERANT GAS** Common Name: Case Number: Not reported DEH2007-HUPFP-208823 Record ID: Permit Status: Permit Renewed Active Permit: Υ Child Record Id: DEH2017-HCHEM-0160966 Trade Secret: Ν Hazardous Material Type: Mixture 2019-03-20T00:53:17.000 Last Updated: Chemical Name: Not reported Common Name: NU-22B-R422B Case Number: Not reported

Database(s)

EDR ID Number **EPA ID Number** 

#### MONTES METAL FINISHING INC (Continued)

Record ID: Permit Status: Active Permit: Child Record Id: Trade Secret: Hazardous Material Type: Last Updated: Chemical Name: Common Name: Case Number: Record ID: Permit Status: Active Permit: Child Record Id: Trade Secret: Hazardous Material Type: Last Updated: Chemical Name: Common Name: Case Number: Record ID: Permit Status: Active Permit:

Child Record Id: Trade Secret: Hazardous Material Type: Last Updated: Chemical Name: Common Name: Case Number:

Record ID: Permit Status: Active Permit: Child Record Id: Trade Secret: Hazardous Material Type: Last Updated: Chemical Name: Common Name: Case Number:

Record ID: Permit Status: Active Permit: Child Record Id: Trade Secret: Hazardous Material Type: Last Updated: Chemical Name: Common Name: Case Number:

Record ID: Permit Status: DEH2007-HUPFP-208823 Permit Renewed Υ DEH2017-HCHEM-0160967 Ν Mixture 2019-03-20T00:53:17.000 Not reported 407C REFRIGERANT GAS Not reported

DEH2007-HUPFP-208823 Permit Renewed DEH2017-HCHEM-0160968 N Mixture 2019-03-20T00:53:17.000 PROPANE PROPANE Not reported

DEH2007-HUPFP-208823 Permit Renewed Y DEH2017-HCHEM-0160969 Ν Pure 2019-03-20T00:53:17.000 Carbon Dioxide Carbon Dioxide 124-38-9

DEH2007-HUPFP-208823 Permit Renewed Y DEH2017-HCHEM-0160960 Ν Mixture 2019-03-20T00:53:17.000 Not reported **R-410A REFRIGERANT GAS** Not reported

DEH2007-HUPFP-208823 Permit Renewed Υ DEH2017-HCHEM-0160970 Ν Pure 2019-03-20T00:53:17.000 Propyne Mixed With Propadiene Propyne Mixed With Propadiene 59355-75-8

DEH2007-HUPFP-208823 Permit Renewed

Database(s)

EDR ID Number EPA ID Number

#### **MONTES METAL FINISHING INC (Continued)**

Active Permit: Child Record Id: Trade Secret: Hazardous Material Type: Last Updated: Chemical Name: Common Name: Case Number:

Record ID: Permit Status: Active Permit: Child Record Id: Trade Secret: Hazardous Material Type: Last Updated: Chemical Name: Common Name: Case Number:

## HAZNET:

Name: Address: Address 2: City,State,Zip: Contact: Telephone: Mailing Name: Mailing Address:

Year: Gepaid: TSD EPA ID: CA Waste Code: Disposal Method: Tons:

Year: Gepaid: TSD EPA ID: CA Waste Code: Disposal Method: Tons:

Year: Gepaid: TSD EPA ID: CA Waste Code: Disposal Method: Tons:

Year: Gepaid: TSD EPA ID: CA Waste Code: Disposal Method: Y DEH2020-HCHEM-0242265 N Mixture 2020-01-09T01:27:26.000 Not reported 407C REFRIGERANT GAS Not reported

DEH2007-HUPFP-208823 Permit Renewed Y DEH2020-HCHEM-0242266 N Mixture 2020-01-09T01:27:26.000 PROPANE PROPANE Not reported

> MONTES METAL FINISHING INC 1903 FRIENDSHIP DR Not reported EL CAJON, CA 92020 Victoria Oganesyan 6194498260 Not reported 1903 Friendship Dr

2006 CAR000099002 NVT330010000 181 - Other inorganic solid waste D80 - Disposal, Land Fill 0.25

2006 CAR000099002 NVT330010000 135 - Unspecified aqueous solution D80 - Disposal, Land Fill 2.5

2005 CAR000099002 CAD097030993 792 - Liquids with pH <= 2 with metals R01 - Recycler 5.60865

2005 CAR000099002 AZD009015389 791 - Liquids with pH <= 2

EDR ID Number Database(s) **EPA ID Number** 

#### MONTES METAL FINISHING INC (Continued)

Tons:

Year:

Tons:

Year:

Tons:

Year:

Tons:

Year:

Tons:

Year:

Tons:

Year:

Tons:

1004677570 0.68805 2005 Gepaid: CAR000099002 TSD EPA ID: AZD081705402 CA Waste Code: 171 - Metal sludge (Alkaline solution (pH >= 12.5) with metals) **Disposal Method:** T01 - Treatment, Tank 2.25 2005 CAR000099002 Gepaid: TSD EPA ID: AZD009015389 CA Waste Code: 352 - Other organic solids **Disposal Method:** 2.5 2005 Gepaid: CAR000099002 TSD EPA ID: AZD009015389 CA Waste Code: 551 - Laboratory waste chemicals **Disposal Method:** 0.2 2005 CAR000099002 Gepaid: TSD EPA ID: AZD009015389 CA Waste Code: 331 - Off-specification, aged or surplus organics **Disposal Method:** 0.05 2005 Gepaid: CAR000099002 TSD EPA ID: AZD009015389 CA Waste Code: 792 - Liquids with pH <= 2 with metals **Disposal Method:** 1.93905 2005 CAR000099002 Gepaid: TSD EPA ID: AZD009015389 CA Waste Code: 212 - Oxygenated solvents (acetone, butanol, ethyl acetate, etc.) **Disposal Method:** 10.5 Click this hyperlink while viewing on your computer to access

33 additional CA HAZNET: record(s) in the EDR Site Report.

Additional Info: Year: Gen EPA ID:

> Shipment Date: Creation Date: Receipt Date: Manifest ID: Trans EPA ID:

2002 CAR000099002

20021220 4/2/2003 18:31:15 20021230 20662577 CAD059240713

Database(s)

EDR ID Number EPA ID Number

#### MONTES METAL FINISHING INC (Continued)

Trans Name: Trans 2 EPA ID: Trans 2 Name: TSDF EPA ID: Trans Name: TSDF Alt EPA ID: TSDF Alt Name: Waste Code Description: RCRA Code: Meth Code: Quantity Tons: Waste Quantity: Quantity Unit: Additional Code 1: Additional Code 2: Additional Code 3: Additional Code 4: Additional Code 5: Shipment Date: Creation Date: Receipt Date: Manifest ID: Trans EPA ID: Trans Name: Trans 2 EPA ID: Trans 2 Name: TSDF EPA ID: Trans Name: TSDF Alt EPA ID: TSDF Alt Name: Waste Code Description: RCRA Code: Meth Code: Quantity Tons: Waste Quantity: Quantity Unit: Additional Code 1: Additional Code 2: Additional Code 3: Additional Code 4: Additional Code 5: Additional Info: Year: Gen EPA ID: Shipment Date: Creation Date: Receipt Date: Manifest ID: Trans EPA ID: Trans Name: Trans 2 EPA ID: Trans 2 Name: TSDF EPA ID: Trans Name:

Not reported Not reported Not reported AZD980735500 Not reported Not reported Not reported 171 - Metal sludge (see 121 F006 R01 - Recycler 1.6856 2 Υ Not reported Not reported Not reported Not reported Not reported 20020327 7/29/2002 18:35:10 20020329 20662578 CAD059240713 Not reported Not reported Not reported AZD980735500 Not reported Not reported Not reported 171 - Metal sludge (see 121 F006 R01 - Recycler 2.5284 3 Υ Not reported Not reported Not reported Not reported Not reported 2001 CAR000099002 20011029 1/29/2002 0:00:00 20011106 20662569 CAD059240713 Not reported Not reported Not reported

AZD980735500

Not reported

Database(s)

EDR ID Number EPA ID Number

#### MONTES METAL FINISHING INC (Continued)

TSDF Alt EPA ID: TSDF Alt Name: Waste Code Description: RCRA Code: Meth Code: Quantity Tons: Waste Quantity: Quantity Unit: Additional Code 1: Additional Code 2: Additional Code 3: Additional Code 4: Additional Code 5: Additional Info: Year: Gen EPA ID: Shipment Date:

Creation Date: Receipt Date: Manifest ID: Trans EPA ID: Trans Name: Trans 2 EPA ID: Trans 2 Name: TSDF EPA ID: Trans Name: TSDF Alt EPA ID: TSDF Alt Name: Waste Code Description: RCRA Code: Meth Code: Quantity Tons: Waste Quantity: Quantity Unit: Additional Code 1: Additional Code 2: Additional Code 3: Additional Code 4: Additional Code 5: Shipment Date: Creation Date: Receipt Date: Manifest ID: Trans EPA ID: Trans Name: Trans 2 EPA ID: Trans 2 Name: TSDF EPA ID: Trans Name: TSDF Alt EPA ID: **TSDF** Alt Name: Waste Code Description: RCRA Code: Meth Code:

AZD980735500 Not reported 171 - Metal sludge (see 121 F006 R01 - Recycler 3.3712 4 Υ Not reported Not reported Not reported Not reported Not reported 2005 CAR000099002 Not reported Not reported Not reported 24389357 CAD047782560 UNIVAR USA INC CAR000047696 UNIVAR USA IND000646943 POLLUTION CONTROL INDUSTRIES Not reported Not reported 135 - Unspecified aqueous solution NONE D80 - Disposal, Land Fill 3.927 935 G Not reported 23563729 CAD981634116 RUST AND SONS TRUCKING INC Not reported Not reported AZD009015389 ROMIC ENVIRONMENTAL TECHNOLOGIES Not reported Not reported 331 - Off-specification, aged, or surplus organics D001 - Not reported

0.0015

3

Р

Database(s)

EDR ID Number EPA ID Number

1004677570

#### MONTES METAL FINISHING INC (Continued)

Quantity Tons:

Waste Quantity:

Quantity Unit: Additional Code 1: Additional Code 2: Additional Code 3: Additional Code 4: Additional Code 5: Shipment Date: Creation Date: Receipt Date: Manifest ID: Trans EPA ID: Trans Name: Trans 2 EPA ID: Trans 2 Name: TSDF EPA ID: Trans Name: TSDF Alt EPA ID: TSDF Alt Name: Waste Code Description: RCRA Code: Meth Code: Quantity Tons: Waste Quantity: Quantity Unit: Additional Code 1: Additional Code 2: Additional Code 3: Additional Code 4: Additional Code 5: Shipment Date: Creation Date: Receipt Date: Manifest ID: Trans EPA ID: Trans Name: Trans 2 EPA ID: Trans 2 Name: TSDF EPA ID: Trans Name: TSDF Alt EPA ID: TSDF Alt Name: Waste Code Description: RCRA Code: Meth Code: Quantity Tons: Waste Quantity: Quantity Unit: Additional Code 1: Additional Code 2: Additional Code 3: Additional Code 4: Additional Code 5:

Not reported 24389359 CAD982030173 ECOLOGY CONTROL IND Not reported Not reported CAD097030993 US FILTER RECOVERY SERVICES CA INC Not reported Not reported 122 - Alkaline solution without metals (pH > 12.5 D002 - Not reported 4.587 1100 G Not reported 24389359 CAD982030173 ECOLOGY CONTROL IND Not reported Not reported CAD097030993 US FILTER RECOVERY SERVICES CA INC Not reported Not reported 132 - Aqueous solution w/metals (< restricted levels and see waste code 121 for a list of metals NONE - Not reported 4.587 1100 G Not reported Not reported Not reported Not reported Not reported

EDR ID Number Database(s) EPA ID Number

1004677570

#### MONTES METAL FINISHING INC (Continued)

Shipment Date: Creation Date: Receipt Date: Manifest ID: Trans EPA ID: Trans Name: Trans 2 EPA ID: Trans 2 Name: TSDF EPA ID: Trans Name: TSDF Alt EPA ID: TSDF Alt Name: Waste Code Description: RCRA Code: Meth Code: Quantity Tons: Waste Quantity: Quantity Unit: Additional Code 1: Additional Code 2: Additional Code 3: Additional Code 4: Additional Code 5: Shipment Date: Creation Date: Receipt Date: Manifest ID: Trans EPA ID: Trans Name: Trans 2 EPA ID: Trans 2 Name: TSDF EPA ID: Trans Name: TSDF Alt EPA ID: TSDF Alt Name: Waste Code Description: RCRA Code: Meth Code: Quantity Tons: Waste Quantity: Quantity Unit: Additional Code 1: Additional Code 2: Additional Code 3: Additional Code 4: Additional Code 5: Shipment Date: Creation Date: Receipt Date: Manifest ID: Trans EPA ID: Trans Name:

Trans 2 EPA ID:

Trans 2 Name: TSDF EPA ID: Not reported Not reported Not reported 20052312 CAD981634116 RUST AND SONS TRUCKING INC Not reported Not reported AZD009015389 ROMIC ENVIRONMENTAL TECHNOLOGIES Not reported Not reported 791 - Liquids with pH < 2 792 Liquids with pH < 2 with metals D002 - Not reported 0.52125 125 G Not reported 20052312 CAD981634116 RUST AND SONS TRUCKING INC Not reported Not reported AZD009015389 ROMIC ENVIRONMENTAL TECHNOLOGIES Not reported Not reported 212 - Oxygenated solvents (acetone, butanol, ethyl acetate, etc. D001 - Not reported 0.132 40 G Not reported 20052312 CAD981634116 RUST AND SONS TRUCKING INC Not reported Not reported AZD009015389

EDR ID Number Database(s) **EPA ID Number** 

#### MONTES METAL FINISHING INC (Continued)

1004677570

Trans Name: ROMIC ENVIRONMENTAL TECHNOLOGIES TSDF Alt EPA ID: Not reported Not reported TSDF Alt Name: Waste Code Description: 212 - Oxygenated solvents (acetone, butanol, ethyl acetate, etc. RCRA Code: D001 Meth Code: - Not reported Quantity Tons: 0.1155 Waste Quantity: 35 Quantity Unit: G Additional Code 1: Not reported Additional Code 2: Not reported Additional Code 3: Not reported Additional Code 4: Not reported Additional Code 5: Not reported Shipment Date: Not reported Creation Date: Not reported Not reported Receipt Date: Manifest ID: 20052312 CAD981634116 Trans EPA ID: RUST AND SONS TRUCKING INC Trans Name: Trans 2 EPA ID: Not reported Trans 2 Name: Not reported TSDF EPA ID: AZD009015389 ROMIC ENVIRONMENTAL TECHNOLOGIES Trans Name: TSDF Alt EPA ID: Not reported TSDF Alt Name: Not reported Waste Code Description: 181 - Other inorganic solid waste Organics RCRA Code: NONE Meth Code: - Not reported Quantity Tons: 0.4 Waste Quantity: 800 Quantity Unit: Additional Code 1: Not reported Additional Code 2: Not reported Additional Code 3: Not reported Additional Code 4: Not reported Additional Code 5: Not reported Shipment Date: Not reported Creation Date: Not reported Receipt Date: Not reported Manifest ID: 20052312 Trans EPA ID: CAD981634116 RUST AND SONS TRUCKING INC Trans Name: Trans 2 EPA ID: Not reported Trans 2 Name: Not reported AZD009015389 TSDF EPA ID: Trans Name: ROMIC ENVIRONMENTAL TECHNOLOGIES TSDF Alt EPA ID: Not reported **TSDF Alt Name:** Not reported Waste Code Description: 181 - Other inorganic solid waste Organics NONE RCRA Code: Meth Code: - Not reported Quantity Tons: 0.2 400 Waste Quantity: Quantity Unit: Ρ

Not reported

Not reported

Database(s)

EDR ID Number EPA ID Number

### MONTES METAL FINISHING INC (Continued)

Additional Code 1:

Additional Code 2: Additional Code 3: Additional Code 4: Additional Code 5: Shipment Date: Creation Date: Receipt Date: Manifest ID: Trans EPA ID: Trans Name: Trans 2 EPA ID: Trans 2 Name: TSDF EPA ID: Trans Name: TSDF Alt EPA ID: TSDF Alt Name: Waste Code Description: RCRA Code: Meth Code: Quantity Tons: Waste Quantity: Quantity Unit: Additional Code 1: Additional Code 2: Additional Code 3: Additional Code 4: Additional Code 5: Additional Info: Year: Gen EPA ID: Shipment Date: Creation Date: Receipt Date: Manifest ID: Trans EPA ID: Trans Name: Trans 2 EPA ID: Trans 2 Name: TSDF EPA ID: Trans Name: TSDF Alt EPA ID: TSDF Alt Name: Waste Code Description: RCRA Code: Meth Code: Quantity Tons: Waste Quantity: Quantity Unit: Additional Code 1: Additional Code 2: Additional Code 3: Additional Code 4: Additional Code 5:

Not reported Not reported Not reported Not reported Not reported Not reported 20052312 CAD981634116 RUST AND SONS TRUCKING INC Not reported Not reported AZD009015389 ROMIC ENVIRONMENTAL TECHNOLOGIES Not reported Not reported 181 - Other inorganic solid waste Organics P121 - Not reported 0.1 200 Ρ Not reported Not reported Not reported Not reported Not reported 2003 CAR000099002 20031212 8/20/2004 9:41:48 20031222 22859428 CAD047782560 UNIVAR USA PACKAGED CAR000047696 UNIVAR USA INC AZD081705402 HERITAGE ENV LLC Not reported Not reported 171 - Metal sludge (see 121 F006 R01 - Recycler 1 2000 Р Not reported Not reported Not reported Not reported Not reported

Database(s)

EDR ID Number EPA ID Number

## MONTES METAL FINISHING INC (Continued)

Shipment Date: Creation Date: Receipt Date: Manifest ID: Trans EPA ID: Trans Name: Trans 2 EPA ID: Trans 2 Name: TSDF EPA ID: Trans Name: TSDF Alt EPA ID: TSDF Alt Name: Waste Code Description: RCRA Code: Meth Code: Quantity Tons: Waste Quantity: Quantity Unit: Additional Code 1: Additional Code 2: Additional Code 3: Additional Code 4: Additional Code 5: Shipment Date: Creation Date: Receipt Date: Manifest ID: Trans EPA ID: Trans Name: Trans 2 EPA ID: Trans 2 Name: TSDF EPA ID: Trans Name: TSDF Alt EPA ID: TSDF Alt Name: Waste Code Description: RCRA Code: Meth Code: Quantity Tons: Waste Quantity: Quantity Unit: Additional Code 1: Additional Code 2: Additional Code 3: Additional Code 4: Additional Code 5: Shipment Date: Creation Date: Receipt Date: Manifest ID: Trans EPA ID: Trans Name: Trans 2 EPA ID:

Trans 2 Name: TSDF EPA ID: 20031015 8/9/2004 8:46:09 20031106 22750879 CAD047782560 UNIVAR USA PACKAGED CAR000047696 UNIVAR USA INC AZD081705402 HERITAGE ENV LLC Not reported Not reported 171 - Metal sludge (see 121 F006 T01 - Treatment, Tank 0.5 1000 Ρ Not reported Not reported Not reported Not reported Not reported 20030711 7/23/2004 13:23:35 20030717 22899135 CAD047782560 Not reported CAR000047696 Not reported AZD081705402 Not reported Not reported Not reported 171 - Metal sludge (see 121 F006 R01 - Recycler 3.3712 4 Υ Not reported Not reported Not reported Not reported Not reported 20030507 6/23/2004 9:59:25 20030509 20662576 CAD059240713 Not reported Not reported Not reported AZD980735500

Database(s)

EDR ID Number EPA ID Number

#### MONTES METAL FINISHING INC (Continued)

Trans Name: TSDF Alt EPA ID: TSDF Alt Name: Waste Code Description: RCRA Code: Meth Code: Quantity Tons: Waste Quantity: Quantity Unit: Additional Code 1: Additional Code 2: Additional Code 3: Additional Code 4: Additional Code 5: Additional Info: Year: Gen EPA ID: Shipment Date: Creation Date: Receipt Date: Manifest ID: Trans EPA ID: Trans Name: Trans 2 EPA ID: Trans 2 Name: TSDF EPA ID: Trans Name: TSDF Alt EPA ID: TSDF Alt Name: Waste Code Description: RCRA Code: Meth Code: Quantity Tons: Waste Quantity: Quantity Unit: Additional Code 1: Additional Code 2: Additional Code 3: Additional Code 4: Additional Code 5: Shipment Date: Creation Date: Receipt Date: Manifest ID: Trans EPA ID: Trans Name: Trans 2 EPA ID: Trans 2 Name: TSDF EPA ID: Trans Name: TSDF Alt EPA ID: TSDF Alt Name: Waste Code Description: RCRA Code:

Not reported AZD980735500 Not reported 171 - Metal sludge (see 121 F006 R01 - Recycler 1.6856 2 Υ Not reported Not reported Not reported Not reported Not reported 2006 CAR000099002 20060522 12/20/2006 18:30:06 20060531 24999289 CAD981412356 PACIFIC TRANS ENV SERVICES INC Not reported Not reported NVT330010000 **US ECOLOGY** Not reported Not reported 181 - Other inorganic solid waste Organics D005 D80 - Disposal, Land Fill 0.25 500 Р Not reported Not reported Not reported Not reported Not reported 20060522 12/20/2006 18:30:06 20060531 24999289 CAD981412356 PACIFIC TRANS ENV SERVICES INC Not reported Not reported NVT330010000 US ECOLOGY Not reported Not reported 135 - Unspecified aqueous solution D005

D80 - Disposal, Land Fill

Database(s)

EDR ID Number EPA ID Number

#### MONTES METAL FINISHING INC (Continued)

Meth Code:

Quantity Tons:

Waste Quantity: Quantity Unit: Additional Code 1: Additional Code 2: Additional Code 3: Additional Code 4: Additional Code 5: Additional Info: Year: Gen EPA ID: Shipment Date: Creation Date: Receipt Date: Manifest ID: Trans EPA ID: Trans Name: Trans 2 EPA ID: Trans 2 Name: TSDF EPA ID: Trans Name: TSDF Alt EPA ID: **TSDF** Alt Name: Waste Code Description: RCRA Code: Meth Code: Quantity Tons: Waste Quantity: Quantity Unit: Additional Code 1: Additional Code 2: Additional Code 3: Additional Code 4: Additional Code 5: Shipment Date: Creation Date: Receipt Date: Manifest ID: Trans EPA ID: Trans Name: Trans 2 EPA ID: Trans 2 Name: TSDF EPA ID: Trans Name: TSDF Alt EPA ID: TSDF Alt Name: Waste Code Description: RCRA Code: Meth Code: Quantity Tons: Waste Quantity: Quantity Unit: Additional Code 1:

2.5 5000 Р Not reported Not reported Not reported Not reported Not reported 2004 CAR000099002 20041124 2/17/2005 18:32:51 20041217 24182192 CAD047782560 UNIVAR USA PACKAGED CAR000047696 UNIVAR USA INC IND000646943 POLLUTION CONTROL INDUSTRIES Not reported Not reported 214 - Unspecified solvent mixture D001 R01 - Recycler 0.5 1000 Р Not reported Not reported Not reported Not reported Not reported 20041006 1/11/2005 18:31:27 20041019 24076102 CAD047782560 UNIVAR USA PACKAGED CAR000047696 UNIVAR USA INC AZD081705402 HERITAGE ENV LLC Not reported Not reported 171 - Metal sludge (see 121 F006 T01 - Treatment, Tank 0.5 1000 Ρ Not reported

Database(s) E

EDR ID Number EPA ID Number

1004677570

### MONTES METAL FINISHING INC (Continued)

Additional Code 2:

Additional Code 3: Additional Code 4: Additional Code 5: Shipment Date: Creation Date: Receipt Date: Manifest ID: Trans EPA ID: Trans Name: Trans 2 EPA ID: Trans 2 Name: TSDF EPA ID: Trans Name: TSDF Alt EPA ID: TSDF Alt Name: Waste Code Description: RCRA Code: Meth Code: Quantity Tons: Waste Quantity: Quantity Unit: Additional Code 1: Additional Code 2: Additional Code 3: Additional Code 4: Additional Code 5: Shipment Date: Creation Date: Receipt Date: Manifest ID: Trans EPA ID: Trans Name: Trans 2 EPA ID: Trans 2 Name: TSDF EPA ID: Trans Name: TSDF Alt EPA ID: TSDF Alt Name: Waste Code Description: RCRA Code: Meth Code: Quantity Tons: Waste Quantity: Quantity Unit: Additional Code 1: Additional Code 2: Additional Code 3: Additional Code 4: Additional Code 5:

Shipment Date: Creation Date: Receipt Date: Manifest ID: Not reported Not reported Not reported Not reported 20040811 1/4/2005 18:33:27 20040820 23563123 CAD047782560 UNIVAR USA PACKAGED CAR000047696 UNIVAR USA INC CAD097030993 US FILTER RECOVERY SERVICES CA INC Not reported Not reported 141 - Off-specification, aged, or surplus inorganics NONE R01 - Recycler 1.251 300 G Not reported Not reported Not reported Not reported Not reported 20040719 1/10/2005 18:31:35 20040727 23827005 CAD047782560 UNIVAR USA PACKAGED CAR000047696 UNIVAR USA INC AZD081705402 HERITAGE ENV LLC Not reported Not reported 171 - Metal sludge (see 121 F006 T01 - Treatment, Tank 1 2000 Ρ Not reported Not reported Not reported Not reported Not reported 20040514 10/29/2004 7:40:51 20040521

23815474

TC6133299.2s Page 146

EDR ID Number Database(s) EPA ID Number

#### **MONTES METAL FINISHING INC (Continued)**

Trans EPA ID: Trans Name: Trans 2 EPA ID: Trans 2 Name: TSDF EPA ID: Trans Name: TSDF Alt EPA ID: TSDF Alt Name: Waste Code Description: RCRA Code: Meth Code: Quantity Tons: Waste Quantity: Quantity Unit: Additional Code 1: Additional Code 2: Additional Code 3: Additional Code 4: Additional Code 5: Shipment Date: Creation Date: Receipt Date: Manifest ID: Trans EPA ID: Trans Name: Trans 2 EPA ID: Trans 2 Name: TSDF EPA ID: Trans Name: TSDF Alt EPA ID: TSDF Alt Name: Waste Code Description: RCRA Code: Meth Code: Quantity Tons: Waste Quantity: Quantity Unit: Additional Code 1: Additional Code 2: Additional Code 3: Additional Code 4: Additional Code 5: Shipment Date: Creation Date: Receipt Date: Manifest ID: Trans EPA ID: Trans Name: Trans 2 EPA ID: Trans 2 Name: TSDF EPA ID: Trans Name: TSDF Alt EPA ID: TSDF Alt Name: Waste Code Description: CAD047782560 UNIVAR USA PACKAGED CAR000047696 UNIVAR USA INC CAD097030993 US FILTER RECOVERY SERVICES CA INC Not reported Not reported 141 - Off-specification, aged, or surplus inorganics Not reported R01 - Recycler 1.1259 270 G Not reported Not reported Not reported Not reported Not reported 20040506 10/8/2004 11:21:14 Not reported 23815583 CAD047782560 UNIVAR USA PACKAGED CAR000047696 UNIVAR USA INC AZD081705402 HERITAGE ENV LLC Not reported Not reported 171 - Metal sludge (see 121 F006 - Not reported 1 2000 Ρ Not reported Not reported Not reported Not reported Not reported 20040407 11/13/2004 18:30:21 20040504 23815926 CAD047782560 UNIVAR USA PACKAGED CAR000047696 UNIVAR USA INC IND000646943 POLLUTION CONTROL INDUSTRIES Not reported Not reported 291 - Latex waste

Database(s) EPA

EDR ID Number EPA ID Number

## MONTES METAL FINISHING INC (Continued)

RCRA Code:

Meth Code:

Quantity Tons: Waste Quantity: Quantity Unit: Additional Code 1: Additional Code 2: Additional Code 3: Additional Code 4: Additional Code 5: Shipment Date: Creation Date: Receipt Date: Manifest ID: Trans EPA ID: Trans Name: Trans 2 EPA ID: Trans 2 Name: TSDF EPA ID: Trans Name: TSDF Alt EPA ID: TSDF Alt Name: Waste Code Description: RCRA Code: Meth Code: Quantity Tons: Waste Quantity: Quantity Unit: Additional Code 1: Additional Code 2: Additional Code 3: Additional Code 4: Additional Code 5: Shipment Date: Creation Date: Receipt Date: Manifest ID: Trans EPA ID: Trans Name: Trans 2 EPA ID: Trans 2 Name: TSDF EPA ID: Trans Name: TSDF Alt EPA ID: TSDF Alt Name: Waste Code Description: RCRA Code: Meth Code: Quantity Tons: Waste Quantity: Quantity Unit: Additional Code 1: Additional Code 2: Additional Code 3: Additional Code 4:

Not reported D80 - Disposal, Land Fill Not reported 600 Ρ Not reported Not reported Not reported Not reported Not reported 20040329 11/13/2004 18:30:21 20040426 23545705 CAD047782560 UNIVAR USA PACKAGED CAR000047696 UNIVAR USA INC IND000646943 POLLUTION CONTROL INDUSTRIES Not reported Not reported 214 - Unspecified solvent mixture D001 R01 - Recycler Not reported 900 Ρ Not reported Not reported Not reported Not reported Not reported 20040323 10/15/2004 8:40:26 20040401 23545763 CAD047782560 UNIVAR USA PACKAGED CAR000047696 UNIVAR USA INC AZD081705402 HERITAGE ENV LLC Not reported Not reported 171 - Metal sludge (see 121 F006 T01 - Treatment, Tank 2 4000 D Not reported Not reported Not reported Not reported

EDR ID Number Database(s) EPA ID Number

#### **MONTES METAL FINISHING INC (Continued)**

Additional Code 5:

Not reported

20040225

20040227

23544915

9/10/2004 9:51:11

CAD047782560

CAR000047696

CAD097030993

Not reported

MONTES METAL FINISHING

1903 FRIENDSHIP DRIVE

EL CAJON, CA 92020-1152

**Environmental Contact** 

VICTORIA OGANESYAN

US EPA Air Emission Inventory System (EIS)

0.834

200

G

479392

110002413558

Not reported

Not reported

Not reported Not reported

Not reported

Not reported

Not reported Public Contact

**RICH HARTIG** 

Not reported

Not reported

Not reported

Not reported

Not reported Not reported

Not reported

D99 - Disposal, Other

UNIVAR USA INC

UNIVAR USA PACKAGED

US FILTER RECOVERY SERVICES CA INC

141 - Off-specification, aged, or surplus inorganics

Shipment Date: Creation Date: Receipt Date: Manifest ID: Trans EPA ID: Trans Name: Trans 2 EPA ID: Trans 2 Name: TSDF EPA ID: Trans Name: TSDF Alt EPA ID: **TSDF Alt Name:** Waste Code Description: RCRA Code: Meth Code: Quantity Tons: Waste Quantity: Quantity Unit: Additional Code 1: Additional Code 2: Additional Code 3: Additional Code 4: Additional Code 5: CERS: Name: Address:

Address: City,State,Zip: Site ID: CERS ID: CERS Description:

Affiliation:

Affiliation Type Desc: Entity Name: Entity Title: Affiliation Address: Affiliation City: Affiliation State: Affiliation Country: Affiliation Zip: Affiliation Phone:

Affiliation Type Desc: Entity Name: Entity Title: Affiliation Address: Affiliation City: Affiliation State: Affiliation Country: Affiliation Zip: Affiliation Phone:

Name:

ATWATER SUPPLY INC (DBA JOHNSTONE SUPPLY)

Database(s)

EDR ID Number EPA ID Number

# MONTES METAL FINISHING INC (Continued)

		100+0
	Address:	1903 FRIENDSHIP DR
	City,State,Zip:	EL CAJON, CA 92020
	Site ID:	369931
	CERS ID:	10366000
	CERS Description:	Chemical Storage Facilities
V	/iolations:	
	Site ID:	369931
	Site Name:	Atwater Supply Inc (DBA Johnstone Supply)
	Violation Date:	09-29-2015
	Citation:	HSC 6.95 25508(d) - California Health and Safety Code, Chapter 6.95, Section(s) 25508(d)
	Violation Description:	Failure to complete and/or electronically submit a business plan when storing/handling a hazardous material at or above reportable quantities.
	Violation Notes:	Returned to compliance on 05/24/2016. Inspection Sequence ID:5490009
	Violation Division:	San Diego County Department of Env Health
	Violation Program:	HMRRP
	Violation Source:	CERS
	Site ID:	369931
	Site Name:	Atwater Supply Inc (DBA Johnstone Supply)
	Violation Date:	09-08-2017
	Citation:	HSC 6.95 25505(a)(4) - California Health and Safety Code, Chapter 6.95, Section(s) 25505(a)(4)
	Violation Description:	Failure to provide initial and annual training to all employees in
		safety procedures in the event of a release or threatened release of a
		hazardous material or failure to document and maintain training
		records for a minimum of three years.
	Violation Notes:	Returned to compliance on 12/01/2017.
	Violation Division:	San Diego County Department of Env Health
	Violation Program:	HMRRP
	Violation Source:	CERS
	Site ID:	369931
	Site Name:	Atwater Supply Inc (DBA Johnstone Supply)
	Violation Date:	09-08-2017
	Citation:	HSC 6.95 25508.2 - California Health and Safety Code, Chapter 6.95, Section(s) 25508.2
	Violation Description:	Failure to annually review and electronically certify that the
		business plan is complete and accurate on or before the annual due date.
	Violation Notes:	Returned to compliance on 09/29/2017.
	Violation Division:	San Diego County Department of Env Health
	Violation Program:	HMRRP
	Violation Source:	CERS
	Site ID:	369931
	Site Name:	Atwater Supply Inc (DBA Johnstone Supply)
	Violation Date:	09-29-2015
	Citation:	HSC 6.95 Multiple - California Health and Safety Code, Chapter 6.95,
	Violation Description:	Section(s) Multiple Business Plan Program - Administration/Documentation - General
	Violation Description: Violation Notes:	Returned to compliance on 05/24/2016. Inspection Sequence
		ID:5490009;Violation:HMD1001 Unified Program Facility permit not
		obtained for hazardous materials. SDCC 68.905
	Violation Division:	San Diego County Department of Env Health
	Violation Division. Violation Program:	HMRRP
	violation i rogrant.	

Database(s)

EDR ID Number EPA ID Number

# MONTES METAL FINISHING INC (Continued)

NONTES METAL FINISHING II	NC (Continued) 100467
Violation Source:	CERS
Site ID:	369931
Site Name:	Atwater Supply Inc (DBA Johnstone Supply)
Violation Date:	09-08-2017
Citation:	HSC 6.95 25508(a)(1) - California Health and Safety Code, Chapter
	6.95, Section(s) 25508(a)(1)
Violation Description:	Failure to complete and electronically submit hazardous material
•	inventory information for all reportable hazardous materials on site
	at or above reportable quantities.
Violation Notes:	Returned to compliance on 09/29/2017.
Violation Division:	San Diego County Department of Env Health
Violation Program:	HMRRP
Violation Source:	CERS
Site ID:	369931
Site Name:	Atwater Supply Inc (DBA Johnstone Supply)
Violation Date:	09-08-2017
Citation:	HSC 6.95 25505(c) - California Health and Safety Code, Chapter 6.95,
	Section(s) 25505(c)
Violation Description:	Failure to have a business plan readily available to personnel of the
	business or the unified program facility with responsibilities for
	emergency response or training.
Violation Notes:	Returned to compliance on 09/29/2017.
Violation Division:	San Diego County Department of Env Health
Violation Program:	HMRRP
Violation Source:	CERS
Site ID:	369931
Site Name:	Atwater Supply Inc (DBA Johnstone Supply)
Violation Date:	09-29-2015
Citation:	HSC 6.95 25507 - California Health and Safety Code, Chapter 6.95,
	Section(s) 25507
Violation Description:	Failure to adequately establish and implement a business plan when
	storing/handling a hazardous material at or above reportable
	quantities.
Violation Notes:	Returned to compliance on 05/24/2016. Inspection Sequence ID:5490009
Violation Division:	San Diego County Department of Env Health
Violation Program: Violation Source:	HMRRP CERS
violation Source.	<u>CENO</u>
Evaluation:	
Eval General Type:	Compliance Evaluation Inspection
Eval Date:	04-16-2015
Violations Found:	No
Eval Type:	Routine done by local agency
Eval Notes:	Inspector: Preece Sharon Inspection ID:4915180
Eval Division:	San Diego County Department of Env Health
Eval Program:	UST
Eval Source:	CERS
Eval General Type:	Compliance Evaluation Inspection
Eval Date:	09-08-2017
Violations Found:	Yes
Eval Type:	Routine done by local agency
Eval Notes:	Inspector: Zahra Alaaeddine Inspection ID:5750928
Eval Division:	San Diego County Department of Env Health

Database(s)

EDR ID Number EPA ID Number

#### MONTES METAL FINISHING INC (Continued)

Eval Program: HMRRP Eval Source: CERS Eval General Type: **Compliance Evaluation Inspection** Eval Date: 09-29-2015 Violations Found: Yes Eval Type: Routine done by local agency Eval Notes: Inspector: Zahra Alaaeddine Inspection ID:5490009 Eval Division: San Diego County Department of Env Health Eval Program: HMRRP CERS Eval Source: Eval General Type: **Compliance Evaluation Inspection** Eval Date: 01-07-2020 Violations Found: No Eval Type: Routine done by local agency Eval Notes: Inspector: Yousif Teaba Inspection ID:6256108 Eval Division: San Diego County Department of Env Health Eval Program: HMRRP CERS Eval Source: Eval General Type: **Compliance Evaluation Inspection** Eval Date: 04-16-2015 Violations Found: No Eval Type: Routine done by local agency Eval Notes: Inspector: Preece Sharon Inspection ID:4915180 Eval Division: San Diego County Department of Env Health Eval Program: HMRRP CERS Eval Source: **Compliance Evaluation Inspection** Eval General Type: Eval Date: 09-29-2015 Violations Found: No Eval Type: Routine done by local agency Eval Notes: Inspector: Zahra Alaaeddine Inspection ID:5490009 Eval Division: San Diego County Department of Env Health Eval Program: HMRRP Eval Source: CERS Eval General Type: **Compliance Evaluation Inspection** Eval Date: 03-05-2013 Violations Found: No Eval Type: Routine done by local agency **Eval Notes:** Inspector: Fitzmaurice Mark Inspection ID:4097983 Eval Division: San Diego County Department of Env Health HMRRP Eval Program: Eval Source: CERS Coordinates: Site ID: 369931 Facility Name: Atwater Supply Inc (DBA Johnstone Supply) Env Int Type Code: HMBP Program ID: 10366000 Coord Name: Not reported Ref Point Type Desc: Center of a facility or station. Latitude: 32.823080 Longitude: -116.978100

#### 1004677570

TC6133299.2s Page 152

Database(s)

EDR ID Number EPA ID Number

#### MONTES METAL FINISHING INC (Continued)

Affiliation: Affiliation Type Desc: **Environmental Contact** Entity Name: **BILL FLYNN** Entity Title: Not reported Affiliation Address: 4320 Pacific Hwy Affiliation City: San Diego Affiliation State: CA Affiliation Country: Not reported Affiliation Zip: 92110 Affiliation Phone: Not reported Affiliation Type Desc: **CUPA** District Entity Name: San Diego County Env Health Entity Title: Not reported Affiliation Address: PO Box 129261 Affiliation City: San Diego Affiliation State: CA Affiliation Country: Not reported Affiliation Zip: 92112-9261 (858) 505-6880 Affiliation Phone: Affiliation Type Desc: Facility Mailing Address Entity Name: Mailing Address Entity Title: Not reported Affiliation Address: 1903 FRIENDSHIP DR Affiliation City: EL CAJON Affiliation State: CA Affiliation Country: Not reported Affiliation Zip: 92020 Affiliation Phone: Not reported Affiliation Type Desc: Parent Corporation Entity Name: Atwater Supply Inc DBA Johnstone Supply Entity Title: Not reported Affiliation Address: Not reported Affiliation City: Not reported Affiliation State: Not reported Affiliation Country: Not reported Not reported Affiliation Zip: Affiliation Phone: Not reported Affiliation Type Desc: Identification Signer Entity Name: Bill Flynn Entity Title: CFO Affiliation Address: Not reported Affiliation City: Not reported Affiliation State: Not reported Affiliation Country: Not reported Not reported Affiliation Zip: Affiliation Phone: Not reported Affiliation Type Desc: Legal Owner Atwater Supply Inc (DBA Johnstone Supply) Entity Name: Entity Title: Not reported Affiliation Address: 4320 Pacific Hwy Affiliation City: San Diego Affiliation State: CA

Database(s)

EDR ID Number EPA ID Number

#### MONTES METAL FINISHING INC (Continued)

Owner City, State, Zip:

Contact Name:

City,State,Zip:

Contact Address:

Contact Address 2:

Affiliation Country: United States Affiliation Zip: 92110 Affiliation Phone: (619) 298-7168 Affiliation Type Desc: Property Owner Atwater Supply Inc (DBA Johnstone Supply) Entity Name: Entity Title: Not reported Affiliation Address: 4320 Pacific Hwy Affiliation City: San Diego Affiliation State: CA Affiliation Country: **United States** Affiliation Zip: 92110 Affiliation Phone: (619) 298-7168 Affiliation Type Desc: **Document Preparer** Entity Name: Bill Flynn Entity Title: Not reported Affiliation Address: Not reported Affiliation City: Not reported Not reported Affiliation State: Affiliation Country: Not reported Affiliation Zip: Not reported Affiliation Phone: Not reported Affiliation Type Desc: Operator Atwater Supply Inc (DBA Johnstone Supply) Entity Name: Entity Title: Not reported Affiliation Address: Not reported Affiliation City: Not reported Affiliation State: Not reported Affiliation Country: Not reported Affiliation Zip: Not reported Affiliation Phone: (619) 298-7168 HWTS: Name: MONTES METAL FINISHING INC Address: 1903 FRIENDSHIP DR Address 2: Not reported EL CAJON, CA 92020 City,State,Zip: CAR000099002 EPA ID: Inactive Date: 06/30/2006 Create Date: 03/04/2003 Last Act Date: 10/25/2007 Mailing Name: Not reported Mailing Address: 1903 Friendship Dr Mailing Address 2: Not reported Mailing City, State, Zip: El Cajon, CA 92020 Owner Name: Oscar A Montes Owner Address: 1903 Friendship Dr Owner Address 2: Not reported

El Cajon, CA 92020

Victoria Oganesyan

1903 Friendship Dr

El Cajon, CA 92020

Not reported

#### 1004677570

TC6133299.2s Page 154

Database(s)

EDR ID Number **EPA ID Number** 

# MONTES METAL FINISHING INC (Continued)

IAICS:	
EPA ID:	CAR000099002
Create Date:	2003-10-23 13:13:52
NAICS Code:	332813
NAICS Description:	Electroplating, Plating, Polishing, Anodizing, and Coloring
Issued EPA ID Date:	2003-03-04 14:25:35
Inactive Date:	2006-06-30 10:14:52
Facility Name:	Montes Metal Finishing Inc
Facility Address:	1903 Friendship Dr
Facility Address 2:	Not reported
Facility City:	El Cajon
Facility County:	37
Facility State:	CA
Facility Zip:	92020

#### 22 **GILLESPIE FIELD**

NPL:

APN:

SAN CLEMENTE ISL, CA

NA E

East 1/2-1

0.804 mi. 4246 ft.

**Relative:** Lower

Actual: 365 ft.

ENVIROSTOR: GILLESPIE FIELD Name: Address: Not reported City,State,Zip: SAN CLEMENTE ISL, CA Facility ID: 80001010 Status: Inactive - Needs Evaluation Status Date: 07/01/2005 Site Code: Not reported Site Type: Military Evaluation Site Type Detailed: FUDS 0 Acres: NO **Regulatory Agencies:** SMBRP SMBRP Lead Agency: Not reported Program Manager: Supervisor: Douglas Bautista Division Branch: **Cleanup Cypress** Assembly: 71 Senate: 38 Special Program: Not reported Restricted Use: NO Site Mgmt Req: NONE SPECIFIED Funding: DERA Latitude: 32.825 Longitude: -116.9763 NONE SPECIFIED Past Use: NONE SPECIFIED Potential COC: NONE SPECIFIED Confirmed COC: NONE SPECIFIED Potential Description: NONE SPECIFIED Alias Name: CA99799FA39800 Alias Type: Federal Facility ID Alias Name: J09CA7371 Alias Type: INPR 80001010 Alias Name:

# 1004677570

ENVIROSTOR S107736383

N/A

Database(s)

EDR ID Number EPA ID Number

# GILLESPIE FIELD (Continued)

#### - (-----,

Alias Type:	Envirostor ID Number
Completed Info: Completed Area Name: Completed Sub Area Name: Completed Document Type: Completed Date: Comments:	PROJECT WIDE Not reported Inventory Project Report (INPR) 06/15/1999 Not reported
Future Area Name: Future Sub Area Name: Future Document Type: Future Due Date: Schedule Area Name: Schedule Sub Area Name: Schedule Document Type: Schedule Due Date: Schedule Revised Date:	Not reported Not reported Not reported Not reported Not reported Not reported Not reported Not reported Not reported Not reported

# E23 CHEM-TRONICS INC (3)

ESE 1/2-1 0.807 mi.	FRIENDSHIP & BILLY MITC EL CAJON, CA 92020	HELL DRIVES N/A	
4260 ft.	Site 2 of 2 in cluster E		
4260 ft. Relative: Lower Actual: 370 ft.	Site 2 of 2 in cluster E ENVIROSTOR: Name: Address: City,State,Zip: Facility ID: Status: Status Date: Site Code: Site Code: Site Type: Site Type Detailed: Acres: NPL: Regulatory Agencies: Lead Agency: Program Manager: Supervisor: Division Branch: Assembly: Senate: Special Program: Restricted Use: Site Mgmt Req: Funding: Latitude: Longitude: APN: Past Use: Potential COC: Potential Description:	CHEM-TRONICS INC (3) FRIENDSHIP & BILLY MITCHELL DRIVES EL CAJON, CA 92020 37370117 Refer: Other Agency 08/21/1995 Not reported Historical * Historical * Historical Not reported NO NONE SPECIFIED Not reported * Mmonroy Cleanup Cypress 71 38 * RCRA 3012 - Past Haz Waste Disp Inven Site NO NONE SPECIFIED Not reported 32.81726 -116.9790 NONE SPECIFIED * HALOGENATED SOLVENTS * HYDROCARBON SOLVENTS * ORGANIC LIQUIDS WITH METALS * OXYGENATED SOLVENTS * CONTAMINATED SOL * ACID SOLUTION 2>PH WITH METALS * UNSPECIFIED ACID SOLUTION Chromium VI Nickel NONE SPECIFIED	
	Alias Name:	CAD990845513	

S107736383

ENVIROSTOR S100203687 N/A

24 SE 1/2-1 0.817 mi. 4316 ft. Relative: Lower Actual: 404 ft.

Site Type:

**Tiered Permit** 

MAP FINDINGS

Database(s)

EDR ID Number EPA ID Number

Alias Type:	EPA Identification Number		
Alias Name:	110000478536		
Alias Type:	EPA (FRS #)		
Alias Name:	37370117		
Alias Type:	Envirostor ID Number		
Completed Info:			
Completed Area Name:	PROJECT WIDE		
Completed Sub Area Name	•		
Completed Document Type			
Completed Date:	11/17/1994		
Comments:	CALSITES VALIDATION PROGRAM CONFIRMS NF	A FOR DISC.	
Completed Area Name:	PROJECT WIDE		
Completed Sub Area Name	•		
Completed Document Type			
Completed Date:			
Comments:	SOURCE ACT: CHEM MILLING & ETCHING PLANT		
	TOTAL REMOVAL, EXCAVATION BY IT CORP. SUB RCRA 3012	INTEL TO EPA PRELI	W ASSESS D
Completed Area Name:	PROJECT WIDE		
Completed Sub Area Name			
Completed Document Type	•		
Completed Date:	10/12/1983		
Comments:	FACILITY IDENTIFIED ID FROM ERRIS		
Completed Area Name:	PROJECT WIDE		
Completed Sub Area Name	Not reported		
Completed Document Type	* Discovery		
Completed Date:	03/22/1983		
Comments:	FACILITY IDENTIFIED ID VIA EPA PRINTOUT		
Future Area Name:	Not reported		
Future Sub Area Name:	Not reported		
Future Document Type:	Not reported		
Future Due Date:	Not reported		
Schedule Area Name:	Not reported		
Schedule Sub Area Name:	Not reported		
Schedule Document Type:	Not reported		
Schedule Due Date:	Not reported		
Schedule Revised Date:	Not reported		
RPENTER SPECIAL PRODU	CTS CORP.	ENVIROSTOR	S111842254
7 CUYAMACA STREET			N/A
CAJON, CA 92020			
ENVIROSTOR:			
Name: C	ARPENTER SPECIAL PRODUCTS CORP.		
Address: 17	17 CUYAMACA STREET		
	- CAJON, CA 92020		
,	003659		
	Further Action		
	/29/2010		
Site Code: 40	1126		

Database(s)

EDR ID Number EPA ID Number

# CARPENTER SPECIAL PRODUCTS CORP. (Continued)

Site Type Detailed: **Tiered Permit** Acres: 7.2 NPL: NO NONE SPECIFIED **Regulatory Agencies:** Lead Agency: NONE SPECIFIED Program Manager: Not reported Supervisor: \* John Geroch **Division Branch: Cleanup Cypress** Assembly: 71 Senate: 38 Special Program: Not reported Restricted Use: NO Site Mgmt Req: NONE SPECIFIED Funding: Not reported Latitude: 32.81450 Longitude: -116.9796 APN: NONE SPECIFIED DEGREASING FACILITY, MANUFACTURING - METAL Past Use: Potential COC: Tetrachloroethylene (PCE Trichloroethylene (TCE Tetrachloroethylene (PCE Trichloroethylene (TCE Confirmed COC: Potential Description: OTH, SOIL, SV Alias Name: CAD047791421 Alias Type: EPA Identification Number Alias Name: 110000478545 Alias Type: EPA (FRS #) Alias Name: 401126 Alias Type: Project Code (Site Code) Alias Name: 71003659 Envirostor ID Number Alias Type: Completed Info: Completed Area Name: PROJECT WIDE Completed Sub Area Name: Not reported Supplemental Site Investigation Workplan Completed Document Type: Completed Date: 11/18/2005 Comments: Not reported Completed Area Name: PROJECT WIDE Completed Sub Area Name: Not reported Completed Document Type: Phase 1 Completed Date: 04/28/2003 Comments: Not reported Completed Area Name: PROJECT WIDE Completed Sub Area Name: Not reported Completed Document Type: Corrective Measure Implementation Workplan Completed Date: 09/14/2009 Comments: Project Manager: Nora Completed Area Name: PROJECT WIDE Completed Sub Area Name: Not reported Completed Document Type: Supplemental Site Investigation Report Completed Date: 11/18/2004 Comments: Not reported PROJECT WIDE Completed Area Name: Completed Sub Area Name: Not reported Health & Safety Plan Completed Document Type:

# S111842254

Database(s)

EDR ID Number EPA ID Number

CARPENTER SPECIAL PRODUCTS CORP. (Continued)			
Completed Date:	07/20/2004		
Comments:	Not reported		
Completed Area Name:	PROJECT WIDE		
Completed Sub Area Name:	Not reported		
Completed Document Type:	Supplemental Site Investigation Report		
Completed Date:	06/29/2006		
Comments:	Not reported		
Completed Area Name:	PROJECT WIDE		
Completed Sub Area Name:	Not reported		
Completed Document Type:	Preliminary Endangerment Assessment Report		
Completed Date:	06/28/2005		
Comments:	Not reported		
Completed Area Name:	PROJECT WIDE		
Completed Sub Area Name:	Not reported		
Completed Document Type:	Monitoring Report		
Completed Date:	04/26/2007		
Comments:	Not reported		
Completed Area Name:	PROJECT WIDE		
Completed Sub Area Name:	Not reported		
Completed Document Type:	Monitoring Report		
Completed Date:	07/27/2007		
Comments:	Not reported		
Completed Area Name:	PROJECT WIDE		
Completed Sub Area Name:	Not reported		
Completed Document Type:	Acknowledgement of Satisfaction		
Completed Date:	04/29/2010		
Comments:	Not reported		
Completed Area Name:	PROJECT WIDE		
Completed Sub Area Name:	Not reported		
Completed Document Type:	No Further Action Letter		
Completed Date:	04/29/2010		
Comments:	Not reported		
Completed Area Name:	PROJECT WIDE		
Completed Sub Area Name:	Not reported		
Completed Document Type:	Phase I Verification		
Completed Date:	04/28/2003		
Comments:	Not reported		
Completed Area Name:	PROJECT WIDE		
Completed Sub Area Name:	Not reported		
Completed Document Type:	Site Inspections/Visit (Non LUR)		
Completed Date:	03/21/2006		
Comments:	Not reported		
Completed Area Name:	PROJECT WIDE		
Completed Sub Area Name:	Not reported		
Completed Document Type:	Corrective Action Completion Determination		
Completed Date:	04/29/2010		
Comments:	Not reported		

# S111842254

Map ID	
Direction	
Distance	
Elevation	Site

Database(s)

EDR ID Number **EPA ID Number** 

S111842254

# **CARPENTER SPECIAL PRODUCTS CORP. (Continued)**

Completed Area Name:	PROJECT WIDE
Completed Sub Area Name:	Not reported
Completed Document Type:	Consent Agreement
Completed Date:	03/08/2004
Comments:	Not reported
Future Area Name:	Not reported
Future Sub Area Name:	Not reported
Future Document Type:	Not reported
Future Due Date:	Not reported
Schedule Area Name:	Not reported
Schedule Sub Area Name:	Not reported
Schedule Document Type:	Not reported
Schedule Due Date:	Not reported
Schedule Revised Date:	Not reported

#### F25 MARINE PARACHUTE SCHOOL LA MESA

East 1/2-1

# EL CAJON, CA

#### Site 1 of 3 in cluster F

**Relative:** Lower Actual:

369 ft.

0.880 mi. 4644 ft.

FUDS: EPA Region: 09 Installation ID: CA99799FA06700 Congressional District Number: 53 Facility Name: MARINE PARACHUTE SCHOOL LA MESA FUDS Number: J09CA7244 EL CAJON City: State: CA County: SAN DIEGO Object ID: 4697 **USACE** District: Los Angeles District (SPL) Properties with all projects at site closeout Status: Current Owner: Not reported EMS Map Link: https://fudsportal.usace.army.mil/ems/ems/inventory/map/map?id=54020 Eligibility: Eligible Has Projects: Yes NPL Status: Not Listed 32.825000000000000 Latitude: Longitude: -116.974999999999000 FUDS Detail as of Jan 2015: Fiscal Year: 2013 CA9799FA067 Federal Facility ID: RAB: Not reported NPL Status: Not Listed Description: The U.S. Navy acquired 612.656 acres of land in Santee, California, on

31 March 1942 for the Marine Parachute School. This land was acquired from private land owners via condemnation proceedings and a Declaration of Taking. Another 75.2 acres of land were acquired by the Navy on 4 September 1942 for the Marine Parachute School via a Declaration of Taking, making a combined total of 687.856 acres. The Marine Parachute School is located between the city centers of Santee and El Caion, about 15 miles northeast of downtown San Diego in San Diego County, California. Site improvements consisted of two aircraft runways, aircraft parking aprons, a flight control tower, three parachute jump towers, a parachute loft, parachute training building,

FUDS 1007212406 N/A

EDR ID Number EPA ID Number Database(s)

MARINE PARACHUTE SCHOOL LA MES	A (Continued)	1007212406
History: CTC: Current Program: Euture Program: Institutional ID:	barracks, storehouses, garage, mess hall, squadron shops, house, swimming pool, rifle range, water and sewage treatm and other facilities. The County of San Diego began leasing property from the Navy for use as a public airport on 18 Dec on a yearly lease basis. The Navy declared the site as excer- needs on 26 January 1953. Subsequently, the Navy deeded acres of property to the County of San Diego on 1 June 195 County still owns the property and operates the airport, altho- property was incorporated into the City of El Cajon. Many of original buildings and structures were beneficially used by th County, City of El Cajon, or by leaseholders with the County the Navy improvements except for a former storehouse, sm and water reservoir have been demolished and removed fro This property is known or suspected to contain military muni explosives of concern (e.g., unexploded ordnance) and then present an explosive hazard The U.S. Navy acquired the site on 31 March 1942, and 75. acres acquired on 4 September 1942. The site was originall Marine parachute school. The Marine Parachute School an facilities became an auxiliary airfield for the U.S. Marine Cor Station, El Toro, California. Site was named Camp Gillespie time. Aircraft and Air Warning Squadron operated the airfield 1947. Acres deeded to the County of San Diego. Additional prope been annexed to the original acreage by the County. The Co operates the Gillespie Field public airport. This airport serve private single-engine aircraft, a few larger aircraft, and helicopters. With the exception of the aircraft runways, the s looks drastically different today than during use and occupat the Marine Corps. Almost all of the original Marine Corps st are gone or have been replaced, and there has been a signi amount of business development. The County leases prope businesses near the airport, including flying services, aircraft hangars, aircraft maintenance and repair, aircraft restoratior light manufacturing. Recreational sites such as a skeet rang club, golf driving range,	nent plants, the sember 1946 ss to Navy all 687.856 3. The bugh the the ne r. All of all hanger, in the site. itions and efore may 2 additional y used as a erated from ad all of its rps Air at this d until nese 690 acres ery has bunty s ite tion by ructures ificant rty to numerous it n, and he and gun operty t is y of San e County had The site the Navy
	20 CA7244 RINE PARACHUTE SCHOOL LA MESA	
**PHASE**: 2 **ARC**: Y	NINE FANAURUTE SURUUL LA MESA	
**DIST**: SPI	-	

Υ

\*\*MMRP\*\*:

Map ID		MAP FINDINGS		
Direction Distance Elevation	Site		Database(s)	EDR ID Number EPA ID Number
	**MRA ID**: Inst ID:	OOL LA MESA (Continued) 1 54020		1007212406
	FUDS Number: Facility Name: **PHASE**: **ARC**: **DIST**: **MMRP**: **MRA ID**:	J09CA7244 MARINE PARACHUTE SCHOOL LA MESA 2 Y SPL Y 3		
F26 East 1/2-1 0.880 mi.	SANTEE, CA 92020	OOL LA MESA SCHOOL LA MESA SITE IS LOCATED IN EL CA	ENVIROSTOR	S109548229 N/A
4644 ft. Relative:	Site 2 of 3 in cluster F ENVIROSTOR:			
Lower Actual:	Name: Address:	MARINE PARACHUTE SCHOOL LA MESA THE MARINE PARACHUTE SCHOOL LA MESA SITE I	S LOCATED IN EL CA	JON
369 ft.	City,State,Zip: Facility ID: Status: Status Date: Site Code: Site Type: Site Type Detailed: Acres: NPL: Regulatory Agencies: Lead Agency: Program Manager: Supervisor: Division Branch: Assembly: Senate: Special Program: Restricted Use: Site Mgmt Req: Funding: Latitude: Longitude: APN: Past Use: Potential COC: Confirmed COC: Potential Description: Alias Name: Alias Type: Alias	CALIFORNIA, ABOUT 12 MILES NORTHEAST (INLAN SANTEE, CA 92020 80001087 No Further Action 11/30/2010 401439 Military Evaluation FUDS 613 NO SMBRP Daniel Cordero Manny Alonzo Cleanup Cypress 71 38 Not reported NO NONE SPECIFIED DERA 32.825 -116.975 NONE SPECIFIED FIRING RANGE - SMALL ARMS ETC Explosives (UXO, MEC 30011-NO No Contaminants found SOIL MARINE PARACHUTE SCHOOL Alternate Name CA99799FA06700 Federal Facility ID J09CA7244 INPR 401439 Project Code (Site Code) 80001087		

Database(s)

EDR ID Number EPA ID Number

#### Alias Type: Envirostor ID Number Completed Info: PROJECT WIDE Completed Area Name: Completed Sub Area Name: Not reported Completed Document Type: Inventory Project Report (INPR) Completed Date: 09/30/1999 Comments: Not reported Completed Area Name: PROJECT WIDE Completed Sub Area Name: Not reported Completed Document Type: Preliminary Endangerment Assessment Report Completed Date: 12/08/2008 Comments: Final document received. Completed Area Name: PROJECT WIDE Completed Sub Area Name: Not reported Completed Document Type: Preliminary Assessment/Site Inspection Report (PA/SI) Completed Date: 03/02/2009 Comments: Not reported PROJECT WIDE Completed Area Name: Not reported Completed Sub Area Name: Completed Document Type: Preliminary Endangerment Assessment Workplan Completed Date: 12/18/2008 Comments: DTSC comments incorporated into Final Work Plan. Future Area Name: Not reported Future Sub Area Name: Not reported Future Document Type: Not reported Not reported Future Due Date: Schedule Area Name: Not reported Schedule Sub Area Name: Not reported Schedule Document Type: Not reported Not reported Schedule Due Date: Schedule Revised Date: Not reported SMALL ARMS RANGE EL CAJON, CA Site 3 of 3 in cluster F

MARINE PARACHUTE SCHOOL LA MESA (Continued)

4644 ft. Relative:

UXO:

Site ID:

Site Type:

Longitude:

Latitude:

DoD Component:

Installation Name:

Facility Address 2:

F27

East

1/2-1 0.880 mi.

Lower Actual: 369 ft. FUDS MARINE PARACHUTE SCHOOL LA MESA Not reported 010EW Small Arms Range 32.82500000000003 -116.97499999999999 UXO 1024714420 N/A

# S109548229

Map ID Direction Distance Elevation Site MAP FINDINGS

Database(s)

EDR ID Number EPA ID Number

28 7-11 STORE #19006 NW 9111 MISSION GORGE RD 1/2-1 SANTEE, CA 92071 0.935 mi. 4939 ft. Relative: Lower		RD		LUST San Diego Co. HMMD CERS HAZ WASTE HIST UST CERS TANKS Cortese EMI HIST CORTESE	1000281967 N/A
Actual: 328 ft.				Notify 65 SAN DIEGO CO LOP CIWQS	
				CERS	
	LUST REG 9:				
	Region:	9			
	Status:	Remediation Plan			
	Case Number:	9UT1429			
	Local Case:	H20828-001			
	Substance:	Unleaded Gasoline	9		
	Qty Leaked:	0	had a second to a first second set for a second		
	Abate Method:		duct - remove floating product from water	rtable	
	Local Agency: How Found:	San Diego Other Means			
	How Stopped:	Not reported			
	Source:	Unknown			
	Cause:	Unknown			
	Lead Agency:	Local Agency			
	Case Type:	Aquifer affected			
	Date Found:	05/03/1989			
	Date Stopped:	05/03/1989			
	Confirm Date:	05/03/1989			
	Submit Workplan:	Not reported			
	Prelim Assess:	06/08/1989			
	Desc Pollution:	5/1/90			
	Remed Plan:	02/08/1994			
	Remed Action:	Not reported			
	Began Monitor: Release Date:	Not reported 06/08/1989			
	Enforce Date:	Not reported			
	Closed Date:	Not reported			
	Enforce Type:	Not reported			
	Pilot Program:	LOP			
	Basin Number:	907.12			
	GW Depth:	12'			
	Beneficial Use:	Municipal groundw	vater use		
	NPDES Number:	96-41			
	Priority:	1B			
	File Dispn:	Not reported			
	Interim Remedial A		Yes		
		ement order Number Requirement Numbe			
	waste Discharge R	requirement Numbe	r. Not reported		
	LUST:				
	Name:		-ELEVEN FOOD STORE #19006		
	Address:		111 MISSION GORGE RD		
	City,State,Zip:		ANTEE, CA 920713723		
	Lead Agency:		AN DIEGO COUNTY LOP		
	Case Type: Geo Track:		UST Cleanup Site ttp://geotracker.waterboards.ca.gov/profi	ile report sep?alabal id_T	0607300260
	OCU HAUK.	11	up.//geoiracker.waterboarus.ca.gov/pron	ic_report.asp (global_lu=1	0007000200

Database(s)

EDR ID Number **EPA ID Number** 

#### 1000281967

#### 7-11 STORE #19006 (Continued)

Global Id:

Latitude:

Status: Status Date:

Longitude:

Case Worker:

Local Agency: File Location:

Site History:

**RB** Case Number:

Local Case Number:

Potential Media Affect:

T0607300260 32.8385572 -117.0003289 Completed - Case Closed 06/08/2010 CB 9UT1429 SAN DIEGO COUNTY LOP Local Agency H20828-001 Aquifer used for drinking water supply Potential Contaminants of Concern: Gasoline On April 4, 1989, a product line was punctured during a property transaction investigation. Subsequently, an unknown amount of product was released from the supply line. Unauthorized Release case H20828-001 was opened. Laboratory results from an initial investigation indicated total petroleum hydrocarbons as gasoline (TPHg) ranging from below laboratory reporting limit (ND) to 1,300 milligrams per kilogram (mg/kg). Interim remedial action to remove free product from groundwater occurred periodically between April 2, 1990 and July 11, 2003. During free product skimming activities, a total of approximately 348 gallons of gasoline were removed. Site assessments to evaluate the extent of hydrocarbons in soil and groundwater occurred on and offsite between 1989 and 1998. During these assessments, TPHg concentrations in soil ranged from ND to 12,000 mg/kg, Benzene concentrations ranged from ND to 19,000 mg/kg, and methyl tertiary butyl ether (MTBE) concentrations ranged from ND to 510 mg/kg. In 1998, two 10,000 gallon and one 6,000 gallon Underground Storage Tanks (USTs) were removed from the site. To mitigate hydrocarbons in soil observed following tank removal activities, approximately 453 yds% of hydrocarbon impacted soil was excavated and treated offsite. As a part of the removal process, soil samples were collected beneath the USTs. Laboratory results indicated TPHg ranging from 2.6 mg/kg to 11,000 mg/kg. A Corrective Action Plan (CAP) that proposed air sparging and soil vapor extraction (SVE) was approved in September 1997 and implemented in July 1999. Remedial activities began in 1999 and continued until 2006. The SVE removed an estimated 23,066 pounds of hydrocarbons. Soil verification sampling was conducted as part of the CAP. TPHg concentrations ranged from ND to 2.2 mg/kg, benzene concentrations from ND to 0.022 mg/kg, and MTBE concentrations from ND to 0.056 mg/kg. The site is located in a basin designated for beneficial uses for municipal, agricultural, industrial service and industrial process supply. Groundwater flow direction has ranged between the northwest and northeast. Groundwater monitoring wells installed onsite and offsite have shown that groundwater has been impacted by the unauthorized release. Quarterly groundwater monitoring and sampling has been conducted at the site from March 1990 through October 2009. TPHg, benzene, and tert-butyl alcohol (TBA) concentrations have decreased to below laboratory limits in wells. In May 2007, the consultant estimated MTBE concentrations to reach Maximum Contaminant Levels (MCLs) within one to two years. Based on the most recent data submitted, MTBE concentrations are decreasing to slightly above the MCLs and are predicted to reach below the MCL within 5 years. A receptor search was conducted within 1% mile radius of the site as a part of the CAP. One domestic well was located approximately 300 feet south of the site. According to the consultant, due to the distance and location

EDR ID Number Database(s) **EPA ID Number** 

7-11 STORE #19006 (Continued)

#### 1000281967

of the well, there is no pathway for impact. The consultant concludes that the remedial alternative has been effective in removing hydrocarbon impacts in soil and groundwater. The consultant estimates less than 50 cubic yards of residual hydrocarbon impacted soil remain onsite and that any remaining soil impacts will not pose a threat to human health or groundwater. The consultant recommends no further action for this unauthorized release. DEH concurs with this recommendation.

# LUST:

Global Id: T0607300260 Local Agency Caseworker Contact Type: Contact Name: CRAIG BURNETT Organization Name: SAN DIEGO COUNTY LOP Address: P.O. Box 129261 City: SAN DIEGO Email: craig.burnett@sdcounty.ca.gov 8585056978 Phone Number: LUST: Global Id: T0607300260 Action Type: ENFORCEMENT Date: 05/05/2010 Action: LOP Case Closure Summary to RB Global Id: T0607300260 Action Type: Other Date: 05/03/1989 Action: Leak Discovery Global Id: T0607300260 Action Type: ENFORCEMENT Date: 05/04/1989 Action: Notice of Responsibility Global Id: T0607300260 Action Type: Other Date: 05/03/1989 Action: Leak Stopped Global Id: T0607300260 Action Type: REMEDIATION Date: 04/20/1990 Action: Free Product Removal Global Id: T0607300260 Action Type: REMEDIATION Date: 05/04/2010 Action: Free Product Removal T0607300260 Global Id: Action Type: REMEDIATION Date: 07/07/1999 Action: Soil Vapor Extraction (SVE) Global Id: T0607300260 Action Type: REMEDIATION

Database(s)

EDR ID Number EPA ID Number

# 7-11 STORE #19006 (Continued)

LUST:

Date:	10/05/1998
Action:	Excavation
Global Id:	T0607300260
Action Type:	Other
Date:	05/03/1989
Action:	Leak Reported
	Eeak Reported
Global Id:	T0607300260
Action Type:	ENFORCEMENT
Date:	07/09/2009
Action:	Letter - Notice
	_
Global Id:	T0607300260
Action Type:	RESPONSE
Date:	07/30/2009
Action:	Monitoring Report - Quarterly
Global Id:	T0607300260
Action Type:	RESPONSE
Date:	01/30/2010
Action:	Monitoring Report - Quarterly
/ toton.	Monitoring Report Quarterly
Global Id:	T0607300260
Action Type:	ENFORCEMENT
Date:	02/16/2010
Action:	Notification - Fee Title Owners Notice
Global Id:	T0607300260
Action Type:	ENFORCEMENT
Date:	02/16/2010
Action:	Notice of Responsibility
	<b>T</b> 000 <b>T</b> 000000
Global Id:	T0607300260
Action Type:	ENFORCEMENT
Date:	02/16/2010
Action:	Notice of Responsibility
Global Id:	T0607300260
Action Type:	ENFORCEMENT
Date:	06/06/2010
Action:	Closure/No Further Action Letter
Global Id:	T0607300260
Action Type:	RESPONSE
Date:	04/17/2010
Action:	Other Report / Document
Global Id:	T0607300260
Action Type:	Other
Date:	05/03/1989
Action:	Leak Began
	5
UST:	
Global Id:	T0607300260
Status:	
	Open - Case Begin Date
Status Date:	05/03/1989

Database(s)

EDR ID Number EPA ID Number

## 7-11

-11 STORE #19006 (Continued)	
Global ld:	T0607300260
Status:	Open - Remediation
Status Date:	04/29/1997
Global Id:	T0607300260
Status:	Open - Verification Monitoring
Status Date:	05/28/2009
Global Id:	T0607300260
Status:	Completed - Case Closed
Status Date:	06/08/2010
HMMD SAN DIEGO: Name: Address: City,State,Zip: Permit Number: Business Type: EPA Id Number: APN: Last HMMD Inspection: Facility Telephone: Permit Status: Permit Expiration: Date Last Updated: Facility Owner: Facility Mailing Address: Facility Mailing City: Facility Mailing City: Facility Mailing State: Facility Maili	7-ELEVEN #19006 9111 MISSION GORGE RD SANTEE, CA 92071 120828 6HK28 CAD981407166 383-124-10-00 08/21/2012 619-449-8121 OPEN 06/30/2013 11/02/2012 7-ELEVEN, INC. P O BOX 711 DALLAS TX 75221- 7-ELEVEN, INC Y Y Not reported Y Not reported Not reported Not reported Not reported
Inventory Active Permits (not SQG	Medical):
Permit Number:	120828
Update Date:	11/02/2012
Case Number:	8006-61-9
Name:	PREMIUM UNLEADED - T005
Other Information:	UNDERGROUND TANK 120828 T005
Material Waste:	Material
Hazardous Categories 1:	FIRE
Hazardous Categories 2:	Not reported
Permit Number:	120828
Update Date:	11/02/2012
Case Number:	8006-61-9
Name:	REGULAR UNLEADED - T004
Other Information:	UNDERGROUND TANK 120828 T004
Material Waste:	Material
Hazardous Categories 1:	FIRE
Hazardous Categories 2:	Not reported

Database(s)

EDR ID Number EPA ID Number

## 7-11 STORE #19006 (Continued)

Permit Number:	120828
Update Date:	11/02/2012
•	
Case Number:	Not reported
Name:	WASTE 134 AQUEOUS SOL'N W/LESS 10% ORG
Other Information:	WATER & FUEL
Material Waste:	Waste
Hazardous Categories 1:	Not reported
Hazardous Categories 2:	Not reported
3	
Permit Number:	120828
Update Date:	11/02/2012
Case Number:	
	Not reported
Name:	WASTE 352 ORGANIC SOLIDS (OTHER)
Other Information:	GASOLINE FILTERS
Material Waste:	Waste
Hazardous Categories 1:	Not reported
Hazardous Categories 2:	Not reported
Violations Active Permits:	
Permit Number:	120828
Update Date:	11/02/2012
Inspection Date:	08/05/2010
Violation Code:	6HV3263
Violation:	MONITOR SYSTEM NOT ALL FUNCTIONAL
Violation Citation:	Monitoring system components &/or devices are not all functional.
	2630, 2641(j), 2632
Activity:	ACTIVE
Permit Number:	120828
Update Date:	11/02/2012
Inspection Date:	01/21/2003
Violation Code:	6HV0210
Violation:	DID NOT CLEAN SPILL TO FLOOR
Violation Citation:	Failure to clean up hazardous waste off of floor surface. 66262.10b
Activity:	ACTIVE
Permit Number:	120828
Update Date:	11/02/2012
Inspection Date:	01/21/2003
Violation Code:	6HV0402
Violation:	TRAINING PROGRAM NOT ADEQUATE
Violation Citation:	Personnel training is not adequate to ensure compliance with hazardous
	waste regulations. CCR 66265.16(a)&(b)
Activity:	ACTIVE
/ ouvry.	
Permit Number:	120828
Update Date:	11/02/2012
Inspection Date:	01/21/2003
Violation Code:	6HV3105
Violation:	NO CURRENT FINANCIAL RESPONSIBILITY
Violation Citation:	Current evidence of financial responsibility not available.
	25292.2(a), 25299.33; 2809
Activity:	ACTIVE
Permit Number:	120828
Update Date:	11/02/2012
Inspection Date:	01/21/2003
-	

Database(s)

EDR ID Number EPA ID Number

## 7-11 STORE #19006 (Continued)

	-	_			
1	0	DI	02	281	967

STORE #19000 (Continued)		1000
Violation Code:	6HV3255	
Violation:	SPILL CONTAIN. NOT DRY/IN GOOD CONDITION	
Violation Citation:	Spill container is not in good condition and/or liquid free.	
	2635(b)(1), 2636(a)(1)	
Activity:	ACTIVE	
Permit Number:	120828	
Update Date:	11/02/2012	
Inspection Date:	01/21/2003	
Violation Code:	6HV3255	
Violation:	SPILL CONTAIN. NOT DRY/IN GOOD CONDITION	
Violation Citation:	Spill container is not in good condition and/or liquid free.	
	2635(b)(1), 2636(a)(1)	
Activity:	ACTIVE	
Permit Number:	120828	
Update Date:	11/02/2012	
Inspection Date:	07/17/2003	
Violation Code:	6HV3152	
Violation:	ALL MAINT/MONITOR RECORDS NOT AVAILABLE	
Violation Citation:	All maintenance/monitoring/calibration/ repair records not available.	
	25293; 2712 (b)	
Activity:	ACTIVE	
Permit Number:	120828	
Update Date:	11/02/2012	
Inspection Date:	08/18/2011	
Violation Code:	6HV0135	
Violation:	MANIFESTS/RECEIPTS FOR 3 YEARS NOT ONSIT	
Violation Citation:	Hazardous waste manifests/receipts for 3 years are not maintained	
	onsite to document proper disposal of hazardous waste. CCR 66262.40	(a)
	& 25160.2(b)(3)	
Activity:	ACTIVE	
Permit Number:	120828	
Update Date:	11/02/2012	
Inspection Date:	08/18/2011	
Violation Code:	6HV3193	
Violation:	NO TRAINING/RECORD INCOMPLETE-NOT ONSITE	
Violation Citation:	Facility employee(s) are not trained, training records are incomplete,	
	and/or not onsite. 2715(f)	
Activity:	ACTIVE	
Permit Number:	120828	
Update Date:	11/02/2012	
Inspection Date:	07/08/2004	
Violation Code:	6HV3101	
Violation:	UPF PERMIT NOT CURRENT/ONSITE	
Violation Citation:	Current UPF permit not obtained/not available. 25284; 68.905, 68.1003,	
	68.1005	
Activity:	ACTIVE	
Permit Number:	120828	
Update Date:	11/02/2012	
Inspection Date:	07/08/2004	
Violation Code:	6HV3152	
Violation:	ALL MAINT/MONITOR RECORDS NOT AVAILABLE	
violation.		

EDR ID Number Database(s) EPA ID Number

#### 7-11 STORE #19006 (Continued) 1000281967 Violation Citation: All maintenance/monitoring/calibration/ repair records not available. 25293; 2712 (b) ACTIVE Activity: Permit Number: 120828 Update Date: 11/02/2012 Inspection Date: 08/16/2005 Violation Code: 6HV3107 MONITORING PROCEDURES NOT AVAIL/TO HMD Violation: Violation Citation: Monitoring procedures not available/complete/submitted to HMD 2632(b)& (d), 2634(d), 2641(h), 2711(a)(9) Activity: ACTIVE Permit Number: 120828 Update Date: 11/02/2012 Inspection Date: 08/21/2012 Violation Code: 6HV3263 MONITOR SYSTEM NOT ALL FUNCTIONAL Violation: Violation Citation: Monitoring system components &/or devices are not all functional. 2630, 2641(j), 2632 Activity: ACTIVE UST: UNDERGROUND TANK 120828 T001 UST Name: Last Update: 2012-11-02 14:17:38 Permit Number: 120828 SINGLE WALL Tank Type: Additional Id: 19006-1 Capacity Gallons: 10000 **REGULAR UNLEADED** UST Contents: Other Content Info: **REGULAR UNLEADED Reg Status:** REMOVED Remove Close Date: 1998-06-10 00:00:00 Year Installed: 1976-01-01 00:00:00 SINGLE WALL Pipe Type: Delivery System: PRESSURE Monitor Code: 02 UST Monitor Method: SW TANK SW PRESSURE PIPE W/ RESTRICTIVE LLD W/ SIRS: SIR DATA ANALYSIS MONTHLY, TANK TEST BIENNIALLY, PIPE TEST ANNUALLY UST Name: UNDERGROUND TANK 120828 T002 Last Update: 2012-11-02 14:17:38 Permit Number: 120828 Tank Type: SINGLE WALL Additional Id: 19006-2 REGULAR LEADED Capacity Gallons: 10000 UST Contents: **REGULAR UNLEADED** Other Content Info: **REGULAR UNLEADED Reg Status:** REMOVED Remove Close Date: 1998-06-10 00:00:00 Year Installed: 1976-01-01 00:00:00 Pipe Type: SINGLE WALL Delivery System: PRESSURE Monitor Code: 02 SW TANK SW PRESSURE PIPE W/ RESTRICTIVE LLD W/ SIRS: SIR DATA UST Monitor Method: ANALYSIS MONTHLY, TANK TEST BIENNIALLY, PIPE TEST ANNUALLY

Database(s)

EDR ID Number EPA ID Number

## 7-11 STORE #19006 (Continued)

UST Name:	UNDERGROUND TANK 120828 T003
Last Update:	2012-11-02 14:17:38
Permit Number:	120828
Tank Type:	SINGLE WALL
Additional Id:	19003-3 PREMIUM LEADED
Capacity Gallons:	6000
UST Contents:	REGULAR UNLEADED
Other Content Info:	REGULAR UNLEADED
Reg Status:	REMOVED
Remove Close Date:	1998-06-10 00:00:00
Year Installed:	Not reported
Pipe Type:	SINGLE WALL
Delivery System:	PRESSURE
Monitor Code:	
UST Monitor Method:	SW TANK SW PRESSURE PIPE W/ RESTRICTIVE LLD W/ SIRS: SIR DATA ANALYSIS MONTHLY, TANK TEST BIENNIALLY, PIPE TEST ANNUALLY
UST Name:	UNDERGROUND TANK 120828 T004
Last Update:	2012-11-02 14:17:38
Permit Number:	120828
Tank Type:	DOUBLE WALL
Additional Id:	
	RT2345; RT2682, RT4251
Capacity Gallons:	
UST Contents:	REGULAR UNLEADED
Other Content Info:	REGULAR UNLEADED
Reg Status:	ACTIVE
Remove Close Date:	Not reported
Year Installed:	1998-01-01 00:00:00
Pipe Type:	DOUBLE WALL
Delivery System:	PRESSURE
Monitor Code:	31A
UST Monitor Method:	DW TANK, DW PRESSURIZED PIPE W/ DRY TANK ANNULAR; POSITIVE SHUT-OFF &
	FAILSAFE, 3.0LLD; UDC W/ POSITIVE SHUT-OFF
UST Name:	UNDERGROUND TANK 120828 T005
Last Update:	2012-11-02 14:17:38
Permit Number:	120828
Tank Type:	DOUBLE WALL
Additional Id:	RT2345; RT2682, RT4251
Capacity Gallons:	10000
UST Contents:	
Other Content Info:	PREMIUM UNLEADED
Reg Status:	ACTIVE
Remove Close Date:	Not reported
Year Installed:	1998-01-01 00:00:00
Pipe Type:	DOUBLE WALL
Delivery System:	PRESSURE
Monitor Code:	31A
UST Monitor Method:	DW TANK, DW PRESSURIZED PIPE W/ DRY TANK ANNULAR; POSITIVE SHUT-OFF &
	FAILSAFE, 3.0LLD; UDC W/ POSITIVE SHUT-OFF
Name:	7-ELEVEN INC #19006
Address:	9111 MISSION GORGE RD
City,State,Zip:	SANTEE, CA 92071
Permit Number:	Not reported
Business Type:	Not reported
	······

Database(s)

EDR ID Number EPA ID Number

7-11 STORE #19006 (Continued)		100028
EPA Id Number:	CAD981407166	
APN:	Not reported	
Last HMMD Inspection:	Not reported	
Facility Telephone:	619-449-8121	
Permit Status:	Permit Renewed	
Permit Expiration:	Not reported	
Date Last Updated:	01/30/2020	
Facility Owner:	Not reported	
Facility Mailing Address:	P O BOX 711 ATTN: ENVIRONMENTAL DEPARTMENT, DALLAS, TX	75221
Facility Mailing City:	Not reported	
Facility Mailing State:	Not reported	
Facility Mailing Zip:	Not reported	
UST Owner:	Y	
Handle Regulated Hazmat:	Not reported	
Own Or Operate UST:	Not reported	
Subject To APSA:	Not reported	
Generate Haz Waste:	Y	
Treat Haz Waste:	N	
Generate Medical Waste:	Not reported	
Inspection Violation:		
Record ID:	DEH2002-HUPFP-120828	
Permit Status:	Permit Renewed	
Active Permit:	Y	
Facility Id Number:	37-000-120828	
Program Element:	Underground Storage Tank	
Inspection Type:	Routine	
Inspection Number:	4096726	
Return To Compliance Date:	2014-07-22T00:00:00.000	
Nov:	No	
Violation Classification:	Not reported	
Underground Storage Tank Id: Container/Tank Id:	26102 Not reported	
Last Update:	Not reported 2020-01-30T03:25:55.000	
Inspection Date:	2013-07-31T09:11:00.000	
Violation Code:	2030001 Failure to maintain leak detection alarm logs and/or maintain	
Violation Code.	records of appropriate follow-up actions. 23 CCR 16 2632, 2634,	
	2712(b).	
Record ID:	DEH2002-HUPFP-120828	
Permit Status:	Permit Renewed	
Active Permit:	Υ	
Facility Id Number:	37-000-120828	
Program Element:	Underground Storage Tank	
Inspection Type:	Routine	
Inspection Number:	5161227	
Return To Compliance Date:	2015-07-31T00:00:00.000	
Nov:	No	
Violation Classification:	Not reported	
Underground Storage Tank Id:	26102	
Container/Tank Id:	Not reported	
Last Update:	2020-01-30T03:25:55.000	
Inspection Date:	2015-07-15T00:00:00.000	
Violation Code:	2030054 Failure to comply with one or more of the following: maintain	
	the spill bucket in good condition, containment free of debris/liquid,	
	and/or to remove the contents of the spill bucket when a release/leak/spill was observed. 23 CCR 16 2635(b), 2715(c)(2).	
	1000000000000000000000000000000000000	

TC6133299.2s Page 173

Database(s)

EDR ID Number EPA ID Number

## 7-11 STORE #19006 (Continued)

Record ID: Permit Status: Active Permit: Facility Id Number: Program Element: Inspection Type: Inspection Number: Return To Compliance Date: Nov: Violation Classification: Underground Storage Tank Id: Container/Tank Id: Last Update: Inspection Date: Violation Code:	DEH2002-HUPFP-120828 Permit Renewed Y 37-000-120828 Underground Storage Tank Routine 5679001 Not reported Not reported Not reported Not reported Not reported Not reported 2020-01-30T03:25:55.000 2017-07-13T13:32:00.000 2010013 Failure to have an approved UST Monitoring Plan. 23 CCR 2632(d)(1), 2634(d), 2641(h)
Record ID: Permit Status: Active Permit: Facility Id Number: Program Element: Inspection Type: Inspection Number: Return To Compliance Date: Nov: Violation Classification: Underground Storage Tank Id: Container/Tank Id: Last Update: Inspection Date: Violation Code:	DEH2002-HUPFP-120828 Permit Renewed Y 37-000-120828 Underground Storage Tank Routine 4096726 2013-07-31T00:00:00.000 No No Not reported 26102 Not reported 2020-01-30T03:25:55.000 2013-07-31T09:11:00.000 2030043 Failure of the leak detection equipment to be properly programmed or properly operated. 23 CCR 16 2632, 2634, 2636, 2666
Record ID: Permit Status: Active Permit: Facility Id Number: Program Element: Inspection Type: Inspection Number: Return To Compliance Date: Nov: Violation Classification: Underground Storage Tank Id: Container/Tank Id: Last Update: Inspection Date: Violation Code:	DEH2002-HUPFP-120828 Permit Renewed Y 37-000-120828 Underground Storage Tank Routine 5926376 2018-07-12T00:00:00.000 No Not reported 26102 Not reported 2020-01-30T03:25:55.000 2018-07-12T16:39:00.000 2030025 (RD) Failure of the line leak detector (LLD) monitoring pressurized piping to meet one or more of the following requirements: Monitored at least hourly. with the capability of detecting a release of 3.0 gallons per hour leak at 10 p.s.i.g. and restrict or shut off the flow of product through the piping when a leak is detected. 23 CCR 2636(f)(2)
Record ID: Permit Status:	DEH2002-HUPFP-120828 Permit Renewed

Database(s)

EDR ID Number **EPA ID Number** 

#### 1000281967

7-11 STORE #19006 (Continued) Active Permit: Y 37-000-120828 Facility Id Number: Program Element: Underground Storage Tank Inspection Type: Routine Inspection Number: 6191610 2019-07-10T00:00:00.000 Return To Compliance Date: Nov: No Violation Classification: Class II Underground Storage Tank Id: 26102 Container/Tank Id: Not reported Last Update: 2020-01-30T03:25:55.000 Inspection Date: 2019-07-10T15:30:27.000 Violation Code: 2030036 (TCR 9b) Failure to comply with one or more of the following overfill prevention equipment requirements: 1. Alert the transfer operator when the tank is 90% full by restricting the flow into the tank or triggering an audible and visual alarm; or 2. Restrict delivery of flow to the tank at least 30m before the tank overfills, provided the restriction occurs when the tank is filled to no more than 95% of capacity and activate an audible alarm at least 5m before the tank overfills; or 3. Provide positive shut-off of flow to the tank when the tank is filled to no more than 95% of capacity; or 4. Provide positive shut-off of flow to the tank so that none of the fittings located on the top of the tank are exposed to product due to overfilling. 5. Install/retrofit overfill prevention equipment that does not use flow restrictors on vent piping to meet overfill prevention equipment requirements when the overfill prevention equipment is installed, repaired, or replaced on and after October 1, 2018. 6. For USTs installed before October 1, 2018, perform an inspection by October 13, 2018 and every 36 months thereafter. 7. For USTs installed on and after October 1, 2018, perform an inspection at installation and every 36 months thereafter. 8. Inspected within 30 days after a repair to the overfill prevention equipment. 9. Inspected using an applicable manufacturer guidelines, industry codes, engineering standards, or a method approved by a professional engineer. 10. Inspected by a certified UST service technician. 11. Maintain records of overfill prevention equipment inspection for 36 months. 23 CCR 2635(c)(1), 2635(d), 2637.2(a-c), 2665, 2712(b)(1)(G) DEH2002-HUPFP-120828 Record ID: Permit Status: Permit Renewed Active Permit: Facility Id Number: 37-000-120828 Facility Type (Ust Facility): Motor Vehicle Fueling Tank Owner Name: Sam Asmar Tankid: 26102

## UST DTL:

Tank Status: Date Ust Permanently Closed: Tank Use: Piping System Type: Last Updated: Tank Capacityin Gallons: Tank Contents: Type Of Tank:

Active Not reported Motor Vehicle Fueling Pressure 2020-01-30T03:26:05.000 10000 **Regular Unleaded** Double Wall

Record ID: Permit Status: DEH2002-HUPFP-120828 Permit Renewed

Database(s)

EDR ID Number EPA ID Number

#### 7-11 STORE #19006 (Continued)

Active Permit: Υ 37-000-120828 Facility Id Number: Facility Type (Ust Facility): Motor Vehicle Fueling Tank Owner Name: Sam Asmar Tankid: 26103 Tank Status: Active Date Ust Permanently Closed: Not reported Tank Use: Motor Vehicle Fueling Piping System Type: Pressure Last Updated: 2020-01-30T03:26:05.000 10000 Tank Capacityin Gallons: Tank Contents: **Premium Unleaded** Type Of Tank: Double Wall Waste and Materials: Record ID: DEH2002-HUPFP-120828 Permit Status: Permit Renewed Active Permit: Υ Child Record Id: DEH2018-HCHEM-0178489 Trade Secret: Ν Mixture Hazardous Material Type: 2018-10-26T19:14:04.000 Last Updated: Chemical Name: GASOLINE GASOLINE (GRADES: REGULAR AND PREMIUM) Common Name: Case Number: 8006-61-9 Record ID: DEH2002-HUPFP-120828 Permit Status: Permit Renewed Active Permit: Υ DEH2018-HCHEM-0178490 Child Record Id: Trade Secret: Ν Hazardous Material Type: Pure Last Updated: 2018-10-26T19:14:04.000 Chemical Name: CARBON DIOXIDE Common Name: CARBON DIOXIDE, REFRIGERATED LIQUID Case Number: 124-38-9 Record ID: DEH2002-HUPFP-120828 Permit Status: Permit Renewed Active Permit: Y Child Record Id: DEH2017-HCHEM-0132114 Trade Secret: Ν Hazardous Material Type: Mixture 2017-10-23T23:57:58.000 Last Updated: Chemical Name: GASOLINE GASOLINE (GRADES: REGULAR AND PREMIUM) Common Name: Case Number: 8006-61-9 Record ID: DEH2002-HUPFP-120828 Permit Status: Permit Renewed Active Permit: Υ Child Record Id: DEH2017-HCHEM-0132115 Trade Secret: Ν Hazardous Material Type: Pure Last Updated: 2017-10-23T23:57:58.000 Chemical Name: CARBON DIOXIDE CARBON DIOXIDE, REFRIGERATED LIQUID Common Name:

Database(s)

EDR ID Number EPA ID Number

1000281967

#### 7-11 STORE #19006 (Continued)

Case Number: 124-38-9 DEH2002-HUPFP-120828 Record ID: Permit Status: Permit Renewed Active Permit: Υ Child Record Id: DEH2017-HWAST-0110586 Trade Secret: Ν Hazardous Material Type: Not reported Last Updated: 2017-10-23T23:57:58.000 Chemical Name: SUMP WASTE CLEAN-UP, TEST WATER Common Name: SUMP WASTE CLEAN-UP, TEST WATER Case Number: Not reported Record ID: DEH2002-HUPFP-120828 Permit Status: Permit Renewed Active Permit: Child Record Id: DEH2017-HWAST-0110585 Trade Secret: Ν Hazardous Material Type: Not reported 2017-10-23T23:57:58.000 Last Updated: Chemical Name: WASTE ABSORBENT & SPENT DISPENSER FUEL FILTERS Common Name: WASTE ABSORBENT & SPENT DISPENSER FUEL FILTERS Case Number: Not reported DEH2002-HUPFP-120828 Record ID: Permit Status: Permit Renewed Active Permit: Y Child Record Id: DEH2018-HWAST-0152987 Trade Secret: Ν Hazardous Material Type: Not reported Last Updated: 2018-10-26T19:14:04.000 Chemical Name: WASTE ABSORBENT & SPENT DISPENSER FUEL FILTERS Common Name: WASTE ABSORBENT & SPENT DISPENSER FUEL FILTERS Case Number: Not reported Record ID: DEH2002-HUPFP-120828 Permit Status: Permit Renewed Active Permit: Υ DEH2018-HWAST-0152988 Child Record Id: Trade Secret: Ν Hazardous Material Type: Not reported Last Updated: 2018-10-26T19:14:04.000 Chemical Name: SUMP WASTE CLEAN-UP, TEST WATER SUMP WASTE CLEAN-UP, TEST WATER Common Name: Case Number: Not reported Record ID: DEH2002-HUPFP-120828 Permit Status: Permit Renewed Active Permit: Υ Child Record Id: DEH2019-HCHEM-0215892 Trade Secret: Ν Hazardous Material Type: Mixture 2020-01-30T03:26:03.000 Last Updated: Chemical Name: GASOLINE Common Name: GASOLINE (GRADES: REGULAR AND PREMIUM) Case Number: 8006-61-9

Database(s)

EDR ID Number EPA ID Number

1000281967

#### 7-11 STORE #19006 (Continued)

Record ID: DEH2002-HUPFP-120828 Permit Renewed Permit Status: Active Permit: Y Child Record Id: DEH2019-HCHEM-0215893 Trade Secret: Ν Hazardous Material Type: Pure 2020-01-30T03:26:03.000 Last Updated: Chemical Name: CARBON DIOXIDE Common Name: CARBON DIOXIDE, REFRIGERATED LIQUID Case Number: 124-38-9 DEH2002-HUPFP-120828 Record ID: Permit Status: Permit Renewed Active Permit: Child Record Id: DEH2019-HWAST-0186148 Trade Secret: N Hazardous Material Type: Not reported 2020-01-30T03:26:04.000 Last Updated: Chemical Name: WASTE ABSORBENT & SPENT DISPENSER FUEL FILTERS WASTE ABSORBENT & SPENT DISPENSER FUEL FILTERS Common Name: Case Number: Not reported Record ID: DEH2002-HUPFP-120828 Permit Status: Permit Renewed Active Permit: Y Child Record Id: DEH2019-HWAST-0186149 Trade Secret: Ν Hazardous Material Type: Not reported Last Updated: 2020-01-30T03:26:04.000 Chemical Name: SUMP WASTE CLEAN-UP, TEST WATER SUMP WASTE CLEAN-UP, TEST WATER Common Name: Case Number: Not reported 7-ELEVEN #19006 Name: 9111 MISSION GORGE RD Address: City,State,Zip: SANTEE, CA 92071 Permit Number: 120828 6HK28 Business Type: EPA Id Number: CAD981407166 APN: 383-124-10-00 Last HMMD Inspection: 08/21/2012 Facility Telephone: 619-449-8121 Permit Status: OPEN Permit Expiration: 06/30/2013 Date Last Updated: 11/02/2012 Facility Owner: 7-ELEVEN, INC. Facility Mailing Address: P O BOX 711 Facility Mailing City: DALLAS Facility Mailing State: TΧ Facility Mailing Zip: 75221-UST Owner: 7-ELEVEN, INC Handle Regulated Hazmat: Own Or Operate UST: Not reported Subject To APSA: Not reported Generate Haz Waste: Υ Treat Haz Waste: Not reported

Database(s)

EDR ID Number EPA ID Number

## 7-11 STORE #19006 (Continued)

Generate Medical Waste:	Not reported
Inventory Active Permits (not SQG I	Medical):
Permit Number:	120828
Update Date:	11/02/2012
Case Number:	8006-61-9
Name:	PREMIUM UNLEADED - T005
Other Information:	UNDERGROUND TANK 120828 T005
Material Waste:	Material
Hazardous Categories 1:	FIRE
Hazardous Categories 2:	Not reported
Permit Number:	120828
Update Date:	11/02/2012
Case Number:	8006-61-9
Name:	REGULAR UNLEADED - T004
Other Information:	UNDERGROUND TANK 120828 T004
Material Waste:	Material
Hazardous Categories 1:	FIRE
Hazardous Categories 2:	Not reported
Permit Number:	120828
Update Date:	11/02/2012
Case Number:	Not reported
Name:	WASTE 134 AQUEOUS SOL'N W/LESS 10% ORG
Other Information:	WATER & FUEL
Material Waste:	Waste
Hazardous Categories 1:	Not reported
Hazardous Categories 2:	Not reported
Permit Number:	120828
Update Date:	11/02/2012
Case Number:	Not reported
Name:	WASTE 352 ORGANIC SOLIDS (OTHER)
Other Information:	GASOLINE FILTERS
Material Waste:	Waste
Hazardous Categories 1:	Not reported
Hazardous Categories 2:	Not reported
Violations Active Permits: Permit Number: Update Date: Inspection Date: Violation Code: Violation: Violation: Violation Citation: Activity:	120828 11/02/2012 08/05/2010 6HV3263 MONITOR SYSTEM NOT ALL FUNCTIONAL Monitoring system components &/or devices are not all functional. 2630, 2641(j), 2632 ACTIVE
Permit Number:	120828
Update Date:	11/02/2012
Inspection Date:	01/21/2003
Violation Code:	6HV0210
Violation:	DID NOT CLEAN SPILL TO FLOOR
Violation Citation:	Failure to clean up hazardous waste off of floor surface. 66262.10b
Activity:	ACTIVE

Database(s)

EDR ID Number EPA ID Number

## 7-11 STORE #19006 (Continued)

STORE #19006 (Continued)	100
Permit Number:	120828
Update Date:	11/02/2012
Inspection Date:	01/21/2003
Violation Code:	6HV0402
Violation:	TRAINING PROGRAM NOT ADEQUATE
Violation Citation:	Personnel training is not adequate to ensure compliance with hazardous
	waste regulations. CCR 66265.16(a)&(b)
Activity:	ACTIVE
-	
Permit Number:	120828
Update Date:	11/02/2012
Inspection Date:	01/21/2003
Violation Code:	6HV3105
Violation:	NO CURRENT FINANCIAL RESPONSIBILITY
Violation Citation:	Current evidence of financial responsibility not available.
	25292.2(a), 25299.33; 2809
Activity:	ACTIVE
Permit Number:	100000
	120828
Update Date:	11/02/2012
Inspection Date:	01/21/2003
Violation Code:	6HV3255
Violation:	SPILL CONTAIN. NOT DRY/IN GOOD CONDITION
Violation Citation:	Spill container is not in good condition and/or liquid free.
	2635(b)(1), 2636(a)(1)
Activity:	ACTIVE
Permit Number:	120828
Update Date:	11/02/2012
Inspection Date:	01/21/2003
Violation Code:	6HV3255
Violation:	SPILL CONTAIN, NOT DRY/IN GOOD CONDITION
Violation Citation:	Spill container is not in good condition and/or liquid free.
	2635(b)(1), 2636(a)(1)
Activity:	ACTIVE
/ ouvry.	
Permit Number:	120828
Update Date:	11/02/2012
Inspection Date:	07/17/2003
Violation Code:	6HV3152
Violation:	ALL MAINT/MONITOR RECORDS NOT AVAILABLE
Violation Citation:	All maintenance/monitoring/calibration/ repair records not available.
	25293; 2712 (b)
Activity:	ACTIVE
Permit Number:	120828
Update Date:	11/02/2012
Inspection Date:	08/18/2011
Violation Code:	6HV0135
Violation:	MANIFESTS/RECEIPTS FOR 3 YEARS NOT ONSIT
Violation Citation:	Hazardous waste manifests/receipts for 3 years are not maintained
	onsite to document proper disposal of hazardous waste. CCR 66262.40(a)
	& 25160.2(b)(3)
Activity:	ACTIVE
Pormit Numbor:	120828
Permit Number:	120828 11/02/2012
Update Date:	

EDR ID Number Database(s) EPA ID Number

## 7-11 STORE #19006 (Continued)

-11 STORE #19006 (Continued)	100
Inspection Date:	08/18/2011
Violation Code:	6HV3193
Violation:	NO TRAINING/RECORD INCOMPLETE-NOT ONSITE
Violation Citation:	Facility employee(s) are not trained, training records are incomplete,
	and/or not onsite. 2715(f)
Activity:	ACTIVE
Permit Number:	120828
Update Date:	11/02/2012
Inspection Date:	07/08/2004
Violation Code:	6HV3101
Violation:	UPF PERMIT NOT CURRENT/ONSITE
Violation Citation:	Current UPF permit not obtained/not available. 25284; 68.905, 68.1003, 68.1005
Activity:	ACTIVE
Permit Number:	120828
Update Date:	11/02/2012
Inspection Date:	07/08/2004
Violation Code:	6HV3152
Violation:	ALL MAINT/MONITOR RECORDS NOT AVAILABLE
Violation Citation:	All maintenance/monitoring/calibration/ repair records not available.
	25293; 2712 (b)
Activity:	ACTIVE
Permit Number:	120828
Update Date:	11/02/2012
Inspection Date:	08/16/2005
Violation Code:	6HV3107
Violation:	MONITORING PROCEDURES NOT AVAIL/TO HMD
Violation Citation:	Monitoring procedures not available/complete/submitted to HMD 2632(b)&
Activity:	(d), 2634(d), 2641(h), 2711(a)(9) ACTIVE
Activity.	Adme
Permit Number:	120828
Update Date:	11/02/2012
Inspection Date:	08/21/2012
Violation Code:	6HV3263
Violation:	MONITOR SYSTEM NOT ALL FUNCTIONAL
Violation Citation:	Monitoring system components &/or devices are not all functional.
Activity:	2630, 2641(j), 2632 ACTIVE
Activity.	ACTIVE
UST:	
UST Name:	UNDERGROUND TANK 120828 T001
Last Update:	2012-11-02 14:17:38
Permit Number:	120828
Tank Type:	SINGLE WALL
Additional Id:	19006-1
Capacity Gallons: UST Contents:	
Other Content Info:	REGULAR UNLEADED REGULAR UNLEADED
Reg Status:	REGOLAR UNLEADED
Remove Close Date:	1998-06-10 00:00:00
Year Installed:	1996-06-10 00:00
Pipe Type:	SINGLE WALL
Delivery System:	PRESSURE
, - ,	

EDR ID Number Database(s) **EPA ID Number** 

#### 7-11 STORE #19006 (Continued)

1000281967 Monitor Code: 02 UST Monitor Method: SW TANK SW PRESSURE PIPE W/ RESTRICTIVE LLD W/ SIRS: SIR DATA ANALYSIS MONTHLY, TANK TEST BIENNIALLY, PIPE TEST ANNUALLY UNDERGROUND TANK 120828 T002 UST Name: Last Update: 2012-11-02 14:17:38 Permit Number: 120828 Tank Type: SINGLE WALL Additional Id: 19006-2 REGULAR LEADED Capacity Gallons: 10000 **UST Contents: REGULAR UNLEADED** Other Content Info: **REGULAR UNLEADED** REMOVED **Reg Status:** Remove Close Date: 1998-06-10 00:00:00 1976-01-01 00:00:00 Year Installed: Pipe Type: SINGLE WALL **Delivery System:** PRESSURE Monitor Code: 02 UST Monitor Method: SW TANK SW PRESSURE PIPE W/ RESTRICTIVE LLD W/ SIRS: SIR DATA ANALYSIS MONTHLY, TANK TEST BIENNIALLY, PIPE TEST ANNUALLY UNDERGROUND TANK 120828 T003 UST Name: Last Update: 2012-11-02 14:17:38 Permit Number: 120828 Tank Type: SINGLE WALL Additional Id: 19003-3 PREMIUM LEADED Capacity Gallons: 6000 **UST Contents: REGULAR UNLEADED** Other Content Info: **REGULAR UNLEADED Reg Status:** REMOVED Remove Close Date: 1998-06-10 00:00:00 Year Installed: Not reported Pipe Type: SINGLE WALL **Delivery System:** PRESSURE Monitor Code: 02 UST Monitor Method: SW TANK SW PRESSURE PIPE W/ RESTRICTIVE LLD W/ SIRS: SIR DATA ANALYSIS MONTHLY, TANK TEST BIENNIALLY, PIPE TEST ANNUALLY UST Name: UNDERGROUND TANK 120828 T004 Last Update: 2012-11-02 14:17:38 Permit Number: 120828 Tank Type: DOUBLE WALL Additional Id: RT2345; RT2682, RT4251 Capacity Gallons: 10000 UST Contents: **REGULAR UNLEADED** Other Content Info: **REGULAR UNLEADED Reg Status:** ACTIVE Remove Close Date: Not reported Year Installed: 1998-01-01 00:00:00 Pipe Type: DOUBLE WALL Delivery System: PRESSURE Monitor Code: 31A DW TANK, DW PRESSURIZED PIPE W/ DRY TANK ANNULAR; POSITIVE SHUT-OFF & UST Monitor Method: FAILSAFE, 3.0LLD; UDC W/ POSITIVE SHUT-OFF UST Name: UNDERGROUND TANK 120828 T005 Last Update: 2012-11-02 14:17:38

Database(s)

EDR ID Number **EPA ID Number** 

### 1000281967

7-11 STORE #19006 (Continued) Permit Number: 120828 DOUBLE WALL Tank Type: Additional Id: RT2345; RT2682, RT4251 Capacity Gallons: 10000 **UST Contents:** PREMIUM UNLEADED Other Content Info: PREMIUM UNLEADED **Reg Status:** ACTIVE Remove Close Date: Not reported Year Installed: 1998-01-01 00:00:00 Pipe Type: DOUBLE WALL **Delivery System:** PRESSURE Monitor Code: 31A UST Monitor Method: DW TANK, DW PRESSURIZED PIPE W/ DRY TANK ANNULAR; POSITIVE SHUT-OFF & FAILSAFE, 3.0LLD; UDC W/ POSITIVE SHUT-OFF CERS HAZ WASTE: Name: 7-ELEVEN INC #19006 Address: 9111 MISSION GORGE RD City,State,Zip: SANTEE, CA 92071 Site ID: 1200 CERS ID: 10165839 **CERS** Description: Hazardous Waste Generator HIST UST: 7-ELEVEN FOOD STORE #19006 Name: Address: 9111 MISSION GORGE RD City,State,Zip: SANTEE, CA 92071 File Number: Not reported URL: Not reported Region: STATE Facility ID: 00000010229 Facility Type: Gas Station Other Type: Not reported Contact Name: FRANCHISEE/CONSIGNEE ERVIN W. Telephone: 6195798711 **Owner Name:** THE SOUTHLAND CORPORATION 7839 UIVERSITY AVENUE Owner Address: Owner City, St, Zip: LA MESA, CA 92041 Total Tanks: 0003 Tank Num: 001 Container Num: 19006-1 Year Installed: 1976 00009940 Tank Capacity: Tank Used for: PRODUCT Type of Fuel: UNLEADED **Container Construction Thickness:** 0.25 Leak Detection: Stock Inventor Tank Num: 002 19006-2 Container Num: Year Installed: 1976 00009940 Tank Capacity: Tank Used for: PRODUCT Type of Fuel: REGULAR

Database(s)

EDR ID Number **EPA ID Number** 

(********	
Container Construction Thickness: Leak Detection:	0.25 Stock Inventor
Tank Num: Container Num: Year Installed: Tank Capacity: Tank Used for: Type of Fuel: Container Construction Thickness: Leak Detection:	003 19003-3 Not reported 00006000 PRODUCT PREMIUM 0.25 Stock Inventor
CERS TANKS: Name: Address: City,State,Zip: Site ID: CERS ID: CERS Description:	7-ELEVEN INC #19006 9111 MISSION GORGE RD SANTEE, CA 92071 1200 10165839 Underground Storage Tank
CORTESE: Name: Address: City,State,Zip: Region: Envirostor Id:	7-ELEVEN FOOD STORE #1 9111 MISSION GORGE RD SANTEE, CA 920713723 CORTESE Not reported

ORE #19006 GE RD 3723 Not reported T0607300260 LUST CLEANUP SITE COMPLETED - CASE CLOSED Not reported active Not reported Not reported Not reported Not reported Not reported Not reported Waste Management Uit Name: Not reported Active Open

## EMI:

Global ID:

Status Date: Site Code:

Latitude:

Longitude: Owner:

Enf Type:

Order No:

Region 2: WID Id:

File Name:

Effective Date:

Solid Waste Id No:

Waste Discharge System No:

Swat R:

Flag:

Site/Facility Type: Cleanup Status:

vii.	
Name:	7 ELEVEN FOOD STORES
Address:	9111 MISSION GORGE RD
City,State,Zip:	SANTEE, CA 92071
Year:	2006
County Code:	37
Air Basin:	SD
Facility ID:	2724
Air District Name:	SD
SIC Code:	5541

Map ID Direction	M	MAP FINDINGS		
Distance Elevation	Site		Database(s)	EDR ID Numbe EPA ID Numbe
	7-11 STORE #19006 (Continued)			1000281967
	Air District Name:	SAN DIEGO COUNTY APCD		
	Community Health Air Pollution Info System:	Not reported		
	Consolidated Emission Reporting Rule:	Not reported		
	Total Organic Hydrocarbon Gases Tons/Yr:	1.11 1.11		
	Reactive Organic Gases Tons/Yr: Carbon Monoxide Emissions Tons/Yr:	0		
	NOX - Oxides of Nitrogen Tons/Yr:	0		
	SOX - Oxides of Sulphur Tons/Yr:	0		
	Particulate Matter Tons/Yr:	0		
	Part. Matter 10 Micrometers and Smllr Tons/Y	′r:0		
	Name:	7 ELEVEN FOOD STORES		
	Address:	9111 MISSION GORGE RD		
	City,State,Zip:	SANTEE, CA 92071		
	Year: County Code:	2007 37		
	Air Basin:	SD		
	Facility ID:	2724		
	Air District Name:	SD		
	SIC Code:	5541		
	Air District Name:	SAN DIEGO COUNTY APCD		
	Community Health Air Pollution Info System:	Not reported		
	Consolidated Emission Reporting Rule:	Not reported 1.11		
	Total Organic Hydrocarbon Gases Tons/Yr: Reactive Organic Gases Tons/Yr:	1.11		
	Carbon Monoxide Emissions Tons/Yr:	0		
	NOX - Oxides of Nitrogen Tons/Yr:	0		
	SOX - Oxides of Sulphur Tons/Yr:	0		
	Particulate Matter Tons/Yr:	0		
	Part. Matter 10 Micrometers and Smllr Tons/Y	ſr:0		
	Name:	7 ELEVEN FOOD STORES		
	Address:	9111 MISSION GORGE RD		
	City,State,Zip:	SANTEE, CA 92071		
	Year: County Code:	2008 37		
	Air Basin:	SD		
	Facility ID:	2724		
	Air District Name:	SD		
	SIC Code:	5541		
	Air District Name:	SAN DIEGO COUNTY APCD		
	Community Health Air Pollution Info System:	Not reported		
	Consolidated Emission Reporting Rule: Total Organic Hydrocarbon Gases Tons/Yr:	Not reported 1.11		
	Reactive Organic Gases Tons/Yr:	1.11		
	Carbon Monoxide Emissions Tons/Yr:	0		
	NOX - Oxides of Nitrogen Tons/Yr:	0		
	SOX - Oxides of Sulphur Tons/Yr:	0		
	Particulate Matter Tons/Yr: Part. Matter 10 Micrometers and Smllr Tons/Y	0 ⁄r:0		
	Name: Address:	7 ELEVEN FOOD STORES 9111 MISSION GORGE RD		
	City,State,Zip:	SANTEE, CA 92071		
	Year:	2009		
	County Code:	37		
	Air Basin:	SD		

nber nber

Database(s) EPA

EDR ID Number EPA ID Number

7-11 STORE #19006 (Continued)	
Facility ID: Air District Name: SIC Code: Air District Name: Community Health Air Pollution Info System: Consolidated Emission Reporting Rule: Total Organic Hydrocarbon Gases Tons/Yr: Reactive Organic Gases Tons/Yr: Reactive Organic Gases Tons/Yr: Carbon Monoxide Emissions Tons/Yr: NOX - Oxides of Nitrogen Tons/Yr: SOX - Oxides of Sulphur Tons/Yr: Particulate Matter Tons/Yr: Part. Matter 10 Micrometers and Smllr Tons/Yr	2724 SD 5541 SAN DIEGO COUNTY APCD Not reported 1.110000000000001 1.110000000000001 0 0 0 0
Name: Address: City,State,Zip: Year: County Code: Air Basin: Facility ID: Air District Name: SIC Code: Air District Name: Community Health Air Pollution Info System: Consolidated Emission Reporting Rule: Total Organic Hydrocarbon Gases Tons/Yr: Reactive Organic Gases Tons/Yr: Reactive Organic Gases Tons/Yr: Carbon Monoxide Emissions Tons/Yr: NOX - Oxides of Nitrogen Tons/Yr: SOX - Oxides of Sulphur Tons/Yr: Particulate Matter Tons/Yr:	7 ELEVEN FOOD STORES 9111 MISSION GORGE RD SANTEE, CA 92071 2010 37 SD 2724 SD 5541 SAN DIEGO COUNTY APCD Not reported 1.110000000000001 1.11000000000001 0 0 0 0
Name: Address: City,State,Zip: Year: County Code: Air Basin: Facility ID: Air District Name: SIC Code: Air District Name: Community Health Air Pollution Info System: Consolidated Emission Reporting Rule: Total Organic Hydrocarbon Gases Tons/Yr: Reactive Organic Gases Tons/Yr: Reactive Organic Gases Tons/Yr: Carbon Monoxide Emissions Tons/Yr: NOX - Oxides of Nitrogen Tons/Yr: SOX - Oxides of Sulphur Tons/Yr: Particulate Matter Tons/Yr:	7 ELEVEN FOOD STORES 9111 MISSION GORGE RD SANTEE, CA 92071 2011 37 SD 2724 SD 5541 SAN DIEGO COUNTY APCD Not reported Not reported 1.11 1.11 0 0 0 0 0 0 0 0 0
Name: Address: City,State,Zip:	7 ELEVEN FOOD STORES 9111 MISSION GORGE RD SANTEE, CA 92071

Database(s)

EDR ID Number EPA ID Number

## 7-11 STORE #19006 (Continued)

Year: County Code: Air Basin: Facility ID: Air District Name: SIC Code: Air District Name: Community Health Air Pollution Info System: Consolidated Emission Reporting Rule: Total Organic Hydrocarbon Gases Tons/Yr: Reactive Organic Gases Tons/Yr: Reactive Organic Gases Tons/Yr: Carbon Monoxide Emissions Tons/Yr: NOX - Oxides of Nitrogen Tons/Yr: SOX - Oxides of Sulphur Tons/Yr: Particulate Matter Tons/Yr: Part. Matter 10 Micrometers and Smllr Tons/Y	2012 37 SD 2724 SD 5541 SAN DIEGO COUNTY APCD Not reported Not reported 1.11 1.11 0 0 0 0 0 0 0 0 0
Name: Address: City,State,Zip: Year: County Code: Air Basin: Facility ID: Air District Name: SIC Code: Air District Name: Community Health Air Pollution Info System: Consolidated Emission Reporting Rule: Total Organic Hydrocarbon Gases Tons/Yr: Reactive Organic Gases Tons/Yr: Reactive Organic Gases Tons/Yr: Carbon Monoxide Emissions Tons/Yr: NOX - Oxides of Nitrogen Tons/Yr: SOX - Oxides of Sulphur Tons/Yr: Particulate Matter Tons/Yr: Part. Matter 10 Micrometers and Smllr Tons/Y	7 ELEVEN FOOD STORES 9111 MISSION GORGE RD SANTEE, CA 92071 2013 37 SD 2724 SD 5541 SAN DIEGO COUNTY APCD Not reported Not reported 1.11 1.11 0 0 0 0 0 0
Name: Address: City,State,Zip: Year: County Code: Air Basin: Facility ID: Air District Name: SIC Code: Air District Name: Community Health Air Pollution Info System: Consolidated Emission Reporting Rule: Total Organic Hydrocarbon Gases Tons/Yr: Reactive Organic Gases Tons/Yr: Reactive Organic Gases Tons/Yr: Carbon Monoxide Emissions Tons/Yr: NOX - Oxides of Nitrogen Tons/Yr: SOX - Oxides of Sulphur Tons/Yr: Particulate Matter Tons/Yr: Part. Matter 10 Micrometers and Smllr Tons/Y	7 ELEVEN FOOD STORES 9111 MISSION GORGE RD SANTEE, CA 92071 2014 37 SD 2724 SD 5541 SAN DIEGO COUNTY APCD Not reported Not reported 1.11 1.11 0 0 0 0 0

Database(s)

EDR ID Number EPA ID Number

1000281967

## 7-11 STORE #19006 (Continued)

<b>, ,</b>	
Name:	7 ELEVEN FOOD STORES
Address:	9111 MISSION GORGE RD
City,State,Zip:	SANTEE, CA 92071
Year:	2015
County Code:	37
Air Basin:	SD
Facility ID:	2724
Air District Name:	SD
SIC Code:	5541
Air District Name:	SAN DIEGO COUNTY APCD
Community Health Air Pollution Info System:	Not reported
Consolidated Emission Reporting Rule:	Not reported
Total Organic Hydrocarbon Gases Tons/Yr:	1.11
Reactive Organic Gases Tons/Yr:	1.11
Carbon Monoxide Emissions Tons/Yr:	0
NOX - Oxides of Nitrogen Tons/Yr:	0
0	-
SOX - Oxides of Sulphur Tons/Yr:	0
Particulate Matter Tons/Yr:	0
Part. Matter 10 Micrometers and Smllr Tons/Y	r:0
News	
Name:	7 ELEVEN FOOD STORES
Address:	9111 MISSION GORGE RD
City,State,Zip:	SANTEE, CA 92071
Year:	2016
County Code:	37
Air Basin:	SD
Facility ID:	2724
Air District Name:	SD
SIC Code:	5541
Air District Name:	SAN DIEGO COUNTY APCD
Community Health Air Pollution Info System:	Not reported
Consolidated Emission Reporting Rule:	Not reported
Total Organic Hydrocarbon Gases Tons/Yr:	1.11
Reactive Organic Gases Tons/Yr:	1.11
Carbon Monoxide Emissions Tons/Yr:	Not reported
NOX - Oxides of Nitrogen Tons/Yr:	Not reported
SOX - Oxides of Sulphur Tons/Yr:	Not reported
	-
Particulate Matter Tons/Yr:	Not reported
Part. Matter 10 Micrometers and Smllr Tons/Y	r:Not reported
Name:	7 ELEVEN FOOD STORES
Address:	9111 MISSION GORGE RD
City,State,Zip:	SANTEE, CA 92071
Year:	2017
County Code:	37
Air Basin:	SD
Facility ID:	2724
Air District Name:	SD
SIC Code:	5541
Air District Name:	SAN DIEGO COUNTY APCD
Community Health Air Pollution Info System:	Not reported
Consolidated Emission Reporting Rule:	Not reported
Total Organic Hydrocarbon Gases Tons/Yr:	1.11
Reactive Organic Gases Tons/Yr:	1.11
5	
Carbon Monoxide Emissions Tons/Yr:	Not reported
NOX - Oxides of Nitrogen Tons/Yr:	Not reported

Not reported

Not reported

NOX - Oxides of Nitrogen Tons/Yr:

SOX - Oxides of Sulphur Tons/Yr:

Database(s)

EDR ID Number EPA ID Number

### 7-11 STORE #19006 (Continued)

Particulate Matter Tons/Yr: Not reported Part. Matter 10 Micrometers and Smllr Tons/Yr:Not reported

#### HIST CORTESE:

edr_fname:	7-11 STORE #19006
edr_fadd1:	9111 MISSION GORGE
City,State,Zip:	SANTEE, CA 92071
Region:	CORTESE
Facility County Code:	37
Reg By:	LTNKA
Reg Id:	9UT1429

### NOTIFY 65:

-	2111 1 000.	
	Name:	7-ELEVEN STORE # 19006
	Address:	9111 MISSION GORGE ROAD
	City,State,Zip:	SANTEE, CA 92071-3723
	Date Reported:	Not reported
	Staff Initials:	Not reported
	Board File Number:	Not reported
	Facility Type:	Not reported
	Discharge Date:	Not reported
	Issue Date:	Not reported
	Incident Description:	Not reported

#### SAN DIEGO CO LOP:

Name: Address: City,State,Zip: Record ID: Record Status: **Opened Date:** Parcel Number: Case Type: Historical Name: SWRCB Global ID: Funding: Lead Agency: Lead Agency Date: Census Tract: Community: Jurisdiction: Watershed Basin Number: Water Purveyor: Fire Agency: Latitude: Longitude: X MapCoord: Y MapCoord:

### CIWQS:

Name: Address: City,State,Zip: Agency: Agency Address: 7-ELEVEN FOOD STORE #19006 9111 MISSION GORGE RD SANTEE, CA 92071 DEH1989-LSAM-H20828-001 Completed 05/03/1989 383-124-10-00 LOP - Local Oversight Program 7-ELEVEN 19006 T0607300260 S - LOP State Fund DEH/SAM 06/27/1989 166.16 Santee SANTEE 907.12 PADRE DAM MUNICIPAL WATER DISTRICT PADRE DAM MUNICIPAL WATER DISTRICT 32.8382822 -117.0003582 6331187.057 1885629.979

7-11 STORE #19006 9111 MISSION GORGE RD SANTEE, CA 92071 Southland Corporation Portland 10220 Southwest Greenburg Road 470, Portland, OR 97223

Other

5541

Database(s)

EDR ID Number EPA ID Number

#### 1000281967

#### 7-11 STORE #19006 (Continued)

Place/Project Type: SIC/NAICS: Region: Program: **Regulatory Measure Status:** Regulatory Measure Type: Order Number: WDID: NPDES Number: Adoption Date: Effective Date: Termination Date: Expiration/Review Date: Design Flow: Major/Minor: Complexity: TTWQ: Enforcement Actions within 5 years: Violations within 5 years: Latitude: Longitude:

#### CERS:

Name: Address: City,State,Zip: Site ID: CERS ID: CERS Description: Affiliation: Affiliation Type Desc: Entity Name:

Entity Title: Affiliation Address: Affiliation City: Affiliation State: Affiliation Country: Affiliation Zip: Affiliation Phone:

Name: Address: City,State,Zip: Site ID: CERS ID: CERS Description:

Violations:

Site ID: Site Name: Violation Date: Citation:

Violation Description:

9 NPDNONMUNIPRCS Historical Enrollee 96-041 9 00000728 CAG919002 Not reported 06/13/1996 06/12/2001 Not reported 0.72 Not reported А 3 0 0 32.838589 -117.000354

7-ELEVEN FOOD STORE #19006 9111 MISSION GORGE RD SANTEE, CA 920713723 249167 T0607300260 Leaking Underground Storage Tank Cleanup Site

Local Agency Caseworker CRAIG BURNETT - SAN DIEGO COUNTY LOP Not reported P.O. Box 129261 SAN DIEGO CA Not reported Not reported 8585056978

7-ELEVEN INC #19006 9111 MISSION GORGE RD SANTEE, CA 92071 1200 10165839 Chemical Storage Facilities

1200
7-ELEVEN INC #19006
07-12-2018
23 CCR 16 2636(f)(2) - California Code of Regulations, Title 23, Chapter 16, Section(s) 2636(f)(2)
Failure of the functional line leak detector (LLD) monitoring pressurized piping to meet one or more of the following requirements: Monitored at least hourly with the capability of detecting a release

EDR ID Number Database(s) EPA ID Number

#### 7-11 STORE #19006 (Continued) 1000281967 of 3.0 gallons per hour leak at 10 p.s.i.g. and restrict or shut off the flow of product through the piping when a leak is detected. Returned to compliance on 07/12/2018. Inspection Sequence Violation Notes: ID:5926376;Tank ID:26102;Violation Description:(RD) Failure of the line leak detector (LLD) monitoring pressurized piping to meet one or more of the following requirements: Monitored at least hourly. with the capability of detecting a release of 3.0 gallons per hour leak at 10 p.s.i.g. and restrict or shut off the flow of product through the piping when a leak is detected. 23 CCR 2636(f)(2) Violation Division: San Diego County Department of Env Health Violation Program: UST CERS Violation Source: Site ID: 1200 Site Name: 7-ELEVEN INC #19006 Violation Date: 07-13-2017 Citation: 23 CCR 16 2641(h) - California Code of Regulations, Title 23, Chapter 16, Section(s) 2641(h) Violation Description: Failure to have an approved UST Monitoring Plan. Violation Notes: Returned to compliance on 08/11/2017. Inspection Sequence ID:5679001;Tank ID:26102,26103;Violation Description:Failure to have an approved UST Monitoring Plan. 23 CCR 2632(d)(1), 2634(d), 2641(h) San Diego County Department of Env Health Violation Division: Violation Program: UST Violation Source: CERS Site ID: 1200 Site Name: 7-ELEVEN INC #19006 Violation Date: 07-15-2015 23 CCR 16 2715(c)(2) - California Code of Regulations, Title 23, Citation: Chapter 16, Section(s) 2715(c)(2) Violation Description: Failure to comply with one or more of the following: maintain the spill bucket in good condition, containment free of debris/liquid, and/or to remove the contents of the spill bucket when a release/leak/spill was observed. Returned to compliance on 07/31/2015. Inspection Sequence Violation Notes: ID:5161227;Tank ID:26102,26103;Violation Description:Failure to comply with one or more of the following: maintain the spill bucket in good condition, containment free of debris/liquid, and/or to remove the contents of the spill bucket when a release/leak/spill was observed. 23 CCR 16 2635(b), 2715(c)(2). Violation Division: San Diego County Department of Env Health Violation Program: UST Violation Source: CERS Site ID: 1200 7-ELEVEN INC #19006 Site Name: Violation Date: 07-31-2013 Citation: 23 CCR 16 2666 - California Code of Regulations, Title 23, Chapter 16, Section(s) 2666 Violation Description: Failure of the leak detection equipment to be properly programmed or properly operated. Returned to compliance on 07/31/2013. Inspection Sequence Violation Notes: ID:4096726;Tank ID:26102;Violation Description:Failure of the leak detection equipment to be properly programmed or properly operated. 23 CCR 16 2632, 2634, 2636, 2666 Violation Division: San Diego County Department of Env Health

Database(s)

EDR ID Number EPA ID Number

7-11 STORE #19006 (Continued) 1			
Violation Program: UST Violation Source: CERS			
Site ID:1200Site Name:7-ELEVEN INC #19006Violation Date:07-10-2019Citation:23 CCR 16 2712(b)(1)(G) - California Code of Regulations, Title 23,			
Chapter 16, Section(s) 2712(b)(1)(G) Failure to comply with one or more of the following overfill prevention equipment requirements: Alert the transfer operator when the tank is 90 percent full by restricting the flow into the tank or triggering an audible and visual alarm; or Restrict delivery of flow to the tank at least 30 minutes before the tank overfills, provided the restriction occurs when the tank is filled to no more than 95 percent of capacity; and activate an audible alarm at least five minutes before the tank overfills, or Provide positive shut-off of flow to the tank when the tank is filled to no more than 95 percent of capacity; or Provide positive shut-off of flow to the tank so that none of the fittings located on the top of the tank are exposed to product due to overfilling. Install/retrofit overfill prevention equipment that does not use flow restrictors on vent piping to meet overfill prevention equipment is installed, repaired, or replaced on and after October 1,- 2018. For USTs installed before October 1, 2018, perform an inspection by October 13, 2018 and every 36 months thereafter. USTs installed on and after October - 1,- 2018, perform an inspection at installation and every 36 months thereafter. Inspected within 30 days after a repair to the overfill prevention equipment. Inspected using an applicable manufacturer guidelines, industry codes, engineering standards, or a method approved by a professional engineer. Inspected by a certified UST service technician. Maintain records of overfill prevention equipment inspection for 36 months.	m For		
Violation Notes:Returned to compliance on 07/10/2019. Inspection Sequence ID:6191610;Tank ID:26102,26103;Violation Description:(TCR 9b) Fa to comply with one or more of the following overfill prevention equipment requirements: 1. Alert the transfer operator when the tank is 90% full by restricting the flow into the tank or triggering an audible and visual alarm; or 2. Restrict delivery of flow to the tank at least 30m before the tank overfills, provided the restriction occurs when the tank is filled to no more than 95% of capacity and activate an audible alarm at least 5m before the tank overfills; or 3. Provide positive shut-off of flow to the tank when the tank is filled to no more than 95% of capacity; or 4. Provide positive shut-off of flow to the tank are exposed to product due to overfilling. 5. Install/retrofit overfill prevention equipment that does not use flow restrictors on vent piping to meet overfill prevention equipment			
Violation Division:requirements when the overfill preventionViolation Division:San Diego County Department of Env HealthViolation Program:USTViolation Source:CERS			
Evaluation:Compliance Evaluation InspectionEval General Type:07-10-2019Eval Date:07-10-2019Violations Found:NoEval Type:Routine done by local agency			

Database(s)

EDR ID Number **EPA ID Number** 

## 7-11 STORE #19006 (Continued)

Eval Notes:	Inspector: Archer Veronica Inspection ID:6191610
Eval Division: Eval Program:	San Diego County Department of Env Health HMRRP
Eval Source:	CERS
Eval General Type:	Compliance Evaluation Inspection
Eval Date:	07-12-2018
Violations Found:	No
Eval Type:	Routine done by local agency
Eval Notes: Eval Division:	Inspector: Archer Veronica Inspection ID:5926376 San Diego County Department of Env Health
Eval Program:	HMRRP
Eval Source:	CERS
Eval General Type:	Compliance Evaluation Inspection
Eval Date:	07-12-2018
Violations Found:	No
Eval Type:	Routine done by local agency
Eval Notes: Eval Division:	Inspector: Archer Veronica Inspection ID:5926376 San Diego County Department of Env Health
Eval Program:	HW
Eval Source:	CERS
Eval General Type:	Compliance Evaluation Inspection
Eval Date:	07-13-2016
Violations Found:	No
Eval Type:	Routine done by local agency
Eval Notes:	Inspector: Garchitorena Bobby Inspection ID:5456279
Eval Division:	San Diego County Department of Env Health HW
Eval Program: Eval Source:	CERS
Eval General Type: Eval Date:	Compliance Evaluation Inspection 07-13-2017
Violations Found:	Yes
Eval Type:	Routine done by local agency
Eval Notes:	Inspector: Fernandez Juan Inspection ID:5679001
Eval Division:	San Diego County Department of Env Health
Eval Program: Eval Source:	UST CERS
Eval Source.	CERS
Eval General Type:	Compliance Evaluation Inspection
Eval Date: Violations Found:	07-22-2014 No
Eval Type:	Routine done by local agency
Eval Notes:	Inspector: Garchitorena Bobby Inspection ID:4992376
Eval Division:	San Diego County Department of Env Health
Eval Program:	UST
Eval Source:	CERS
Eval General Type:	Compliance Evaluation Inspection
Eval Date:	07-31-2013
Violations Found:	No Routino dono by local agoncy
Eval Type: Eval Notes:	Routine done by local agency Inspector: Garchitorena Bobby Inspection ID:4096726
Eval Division:	San Diego County Department of Env Health
Eval Program:	HMRRP

Database(s)

EDR ID Number EPA ID Number

#### 7-11 STORE #19006 (Continued)

**Eval Source:** CERS Eval General Type: **Compliance Evaluation Inspection** Eval Date: 07-31-2013 Violations Found: No Eval Type: Routine done by local agency Eval Notes: Inspector: Garchitorena Bobby Inspection ID:4096726 San Diego County Department of Env Health Eval Division: Eval Program: HW Eval Source: CERS Eval General Type: **Compliance Evaluation Inspection** 07-10-2019 Eval Date: Violations Found: No Eval Type: Routine done by local agency **Eval Notes:** Inspector: Archer Veronica Inspection ID:6191610 Eval Division: San Diego County Department of Env Health Eval Program: HW Eval Source: CERS Eval General Type: **Compliance Evaluation Inspection** Eval Date: 07-13-2016 Violations Found: No Eval Type: Routine done by local agency Inspector: Garchitorena Bobby Inspection ID:5456279 Eval Notes: Eval Division: San Diego County Department of Env Health Eval Program: HMRRP **Eval Source:** CERS **Compliance Evaluation Inspection** Eval General Type: 07-13-2016 Eval Date: Violations Found: No Eval Type: Routine done by local agency **Eval Notes:** Inspector: Garchitorena Bobby Inspection ID:5456279 San Diego County Department of Env Health Eval Division: UST Eval Program: CERS Eval Source: Eval General Type: **Compliance Evaluation Inspection** 07-15-2015 Eval Date: Violations Found: No Eval Type: Routine done by local agency Eval Notes: Inspector: Garchitorena Bobby Inspection ID:5161227 Eval Division: San Diego County Department of Env Health HMRRP Eval Program: Eval Source: CERS Eval General Type: **Compliance Evaluation Inspection** Eval Date: 07-15-2015 Violations Found: Yes Eval Type: Routine done by local agency Eval Notes: Inspector: Garchitorena Bobby Inspection ID:5161227 Eval Division: San Diego County Department of Env Health Eval Program: UST **Eval Source:** CERS Eval General Type: **Compliance Evaluation Inspection** 

Database(s)

EDR ID Number EPA ID Number

# 7-11 STORE #19006 (Continued)

STORE #19006 (Continued)			
Eval Date:	07-10-2019		
Violations Found:	Yes		
Eval Type:	Routine done by local agency		
Eval Notes:	Inspector: Archer Veronica Inspection ID:6191610		
Eval Division:	San Diego County Department of Env Health		
Eval Program:	UST		
Eval Source:	CERS		
Eval General Type:	Compliance Evaluation Inspection		
Eval Date:	07-15-2015		
Violations Found:	No		
Eval Type:	Routine done by local agency		
Eval Notes:	Inspector: Garchitorena Bobby Inspection ID:5161227		
Eval Division:	San Diego County Department of Env Health		
Eval Program:	HW		
Eval Source:	CERS		
Eval General Type:	Compliance Evaluation Inspection		
Eval Date:	07-31-2013		
Violations Found:	Yes		
Eval Type:	Routine done by local agency		
Eval Notes:	Inspector: Garchitorena Bobby Inspection ID:4096726		
Eval Division:	San Diego County Department of Env Health		
Eval Program:	UST		
Eval Source:	CERS		
Eval General Type:	Compliance Evaluation Inspection		
Eval Date:	07-12-2018		
Violations Found:	Yes		
Eval Type:	Routine done by local agency		
Eval Notes:	Inspector: Archer Veronica Inspection ID:5926376		
Eval Division:	San Diego County Department of Env Health		
Eval Program:	UST		
Eval Source:	CERS		
Eval General Type:	Compliance Evaluation Inspection		
Eval Date:	07-13-2017		
Violations Found:	No		
Eval Type:	Routine done by local agency		
Eval Notes:	Inspector: Fernandez Juan Inspection ID:5679001		
Eval Division:	San Diego County Department of Env Health		
Eval Program:	HMRRP		
Eval Source:	CERS		
Eval General Type:	Compliance Evaluation Inspection		
Eval Date:	07-13-2017		
Violations Found:	No		
Eval Type:	Routine done by local agency		
Eval Notes:	Inspector: Fernandez Juan Inspection ID:5679001		
Eval Division:	San Diego County Department of Env Health		
Eval Program:	HW		
Eval Source:	CERS		
Eval General Type:	Compliance Evaluation Inspection		
Eval Date:	07-22-2014		
Violations Found:	No		
Eval Type:	Routine done by local agency		

EDR ID Number Database(s)

1000281967

**EPA ID Number** 

#### 7-11 STORE #19006 (Continued)

**Eval Notes:** 

Eval Division: Eval Program:

Eval Source:

### Inspector: Garchitorena Bobby Inspection ID:4992376 San Diego County Department of Env Health НW CERS

Coordinates: Site ID: Facility Name: Env Int Type Code: Program ID: Coord Name: Ref Point Type Desc: Latitude: Longitude:

### Affiliation:

Affiliation Type Desc: Entity Name: Entity Title: Affiliation Address: Affiliation City: Affiliation State: Affiliation Country: Affiliation Zip: Affiliation Phone:

Affiliation Type Desc: Entity Name: Entity Title: Affiliation Address: Affiliation City: Affiliation State: Affiliation Country: Affiliation Zip: Affiliation Phone:

Affiliation Type Desc: Entity Name: Entity Title: Affiliation Address: Affiliation City: Affiliation State: Affiliation Country: Affiliation Zip: Affiliation Phone:

Affiliation Type Desc: Entity Name: Entity Title: Affiliation Address: Affiliation City: Affiliation State: Affiliation Country: Affiliation Zip: Affiliation Phone:

1200 7-ELEVEN INC #19006 HWG 10165839 Not reported Center of a facility or station. 32.838280 -117.000360

Document Preparer Steve Skanderson, Stantec Not reported Not reported Not reported Not reported Not reported Not reported Not reported

Facility Mailing Address Mailing Address Not reported P O BOX 711 ATTN: ENVIRONMENTAL DEPARTMENT DALLAS ТΧ Not reported 75221 Not reported

UST Property Owner Name CHARLES B. KOPP Not reported 15801 CAMINITO CANTARAS DEL MAR CA **United States** 92014 (800) 828-0711

Identification Signer STEPHEN BOYD REGIONAL GASOLINE ENVIRONMENTAL COMPLIANCE MANAGER Not reported Not reported Not reported Not reported Not reported Not reported

Parent Corporation 7-ELEVEN INC. Database(s)

EDR ID Number EPA ID Number

#### 7-11 STORE #19006 (Continued)

Affiliation Type Desc:

Affiliation Address:

Affiliation Country:

Affiliation Phone:

Affiliation Type Desc:

Affiliation Address: Affiliation City:

Affiliation Country:

Affiliation Phone:

Affiliation Type Desc:

Affiliation Address:

Affiliation Country:

Affiliation Phone:

Affiliation Type Desc:

Affiliation Address:

Affiliation Country:

Affiliation Phone:

Affiliation Type Desc:

Affiliation Address:

Affiliation Country:

Affiliation Phone:

Affiliation Type Desc: Entity Name:

Affiliation Address:

Affiliation Country:

Affiliation State:

Affiliation Zip:

Entity Name: Entity Title:

Affiliation City:

Affiliation Zip:

Entity Name:

Affiliation City: Affiliation State:

Affiliation Zip:

Entity Name:

Affiliation City:

Affiliation Zip:

Entity Title:

Affiliation City: Affiliation State:

Affiliation State:

Entity Title:

Entity Title:

Affiliation State:

Entity Name: Entity Title:

Affiliation City:

Affiliation State:

Affiliation Zip:

Entity Name:

Entity Title:

Not reported **UST Tank Owner** 7-ELEVEN INC Not reported PO BOX 711, ATTN: ENVIRONMENTAL DEPARTMENT DALLAS ТΧ United States 75221 (800) 828-0711 Legal Owner 7-ELEVEN INC Not reported P.O. BOX 711, ATTN: ENVIRONMENTAL DEPARTMENT DALLAS CA United States 75221 (800) 828-0711 Property Owner CHARLES B KOPP Not reported 15801 CAMINITO CANTARAS DEL MAR CA United States 92014 (800) 828-0711 **CUPA** District San Diego County Env Health Not reported PO Box 129261 San Diego CA Not reported 92112-9261 (858) 505-6880 **Environmental Contact** JAMIL HERSHEWE Not reported P O BOX 711 ATTN: ENVIRONMENTAL DEPARTMENT DALLAS TΧ Not reported

Database(s)

EDR ID Number **EPA ID Number** 

#### 7-11 STORE #19006 (Continued)

1000281967 Affiliation Zip: 75221 Affiliation Phone: Not reported Affiliation Type Desc: Operator SAM ASMAR Entity Name: Entity Title: Not reported Affiliation Address: Not reported Not reported Affiliation City: Affiliation State: Not reported Affiliation Country: Not reported Affiliation Zip: Not reported Affiliation Phone: (619) 258-2598 **UST Permit Applicant** Affiliation Type Desc: STEPHEN BOYD Entity Name: Entity Title: REGIONAL GASOLINE ENVIRONMENTAL COMPLIANCE MANAGER Affiliation Address: Not reported Affiliation City: Not reported Affiliation State: Not reported Affiliation Country: Not reported Affiliation Zip: Not reported Affiliation Phone: (714) 771-5484 Affiliation Type Desc: **UST Tank Operator** Entity Name: SAM ASMAR Entity Title: Not reported Affiliation Address: 9111 MISSION GORGE RD Affiliation City: SANTEE Affiliation State: CA Affiliation Country: United States Affiliation Zip: 92071 Affiliation Phone: (619) 258-2598 7-11 STORE #19006 Name: Address: 9111 MISSION GORGE RD City,State,Zip: SANTEE, CA 92071 Site ID: 348459 203545 CERS ID: CERS Description: NPDES Wastewater and Stormwater **7 ELEVEN FOOD STORES** Name: Address: 9111 MISSION GORGE RD SANTEE, CA 92071 City,State,Zip: Site ID: 448682 CERS ID: 110013825851 **CERS** Description: US EPA Air Emission Inventory System (EIS)

Database(s)

EDR ID Number EPA ID Number

29 East 1/2-1 0.970 mi. 5122 ft.	GILLESPIE FIELD BILLY MITCHEL EL CAJON, CA 92020		LUST HIST CORTESE Notify 65	S100179010 N/A
5122 ft. Relative: Lower Actual: 370 ft.	•	GILLESPIE FIELD BILLY MITCHEL EL CAJON, CA 92020 CORTESE	n	
	Name: Address:	GILLESPIE FIELD AIRPORTS BILLY MITCHELL		

Database(s)

EDR ID Number EPA ID Number

	GILLESPIE FIELD (Continued)		S100179010	
	Date Reported: N Staff Initials: N Board File Number: N Facility Type: N Discharge Date: N	L CAJON, CA ot reported ot reported ot reported ot reported ot reported ot reported ot reported		
G30 SE 1/2-1 0.975 mi. 5149 ft.	CHEM-TRONICS, INC. 1150 W. BRADLEY AVENUE EL CAJON, CA 92020 Site 1 of 2 in cluster G	ENVIROSTOR	S118757448 N/A	
Actual: 384 ft.	Address: City,State,Zip: Facility ID: Status: Status Date: Site Code: Site Type: Site Type Detailed: Acres: NPL: Regulatory Agencies: Lead Agency: Program Manager: Suparainer:	1150 W. BRADLEY AVENUE EL CAJON, CA 92020 71003200 No Action Required 09/24/2006 Not reported Tiered Permit Tiered Permit Not reported NO NONE SPECIFIED NONE SPECIFIED Not reported		
	Supervisor: Division Branch: Assembly: Senate: Special Program: Restricted Use: Site Mgmt Req: Funding: Latitude: Longitude: APN: Past Use: Potential COC: Confirmed COC: Potential Description: Alias Name: Alias Type: Alias Name: Alias Type: Alias Name: Alias Type: Alias Name: Alias Type:	Not reported Cleanup Cypress 71 38 Not reported NO NONE SPECIFIED Not reported 32.81754 -116.9774 NONE SPECIFIED AEROSPACE MANUFACTURING/MAINTENANCE, METAL FINISHING NONE SPECIFIED NONE SPECIFIED NONE SPECIFIED SOIL CAD990845513 EPA Identification Number 11000478536 EPA (FRS #) 71003200 Envirostor ID Number		
	Completed Info: Completed Area Name: Completed Sub Area Na Completed Document T Completed Date: Comments:			

Database(s)

EDR ID Number **EPA ID Number** 

, ,	
Completed Area Name:	PROJECT WIDE
Completed Sub Area Name:	Not reported
Completed Document Type:	Phase 1
Completed Date:	09/24/2006
Comments:	Not reported
Future Area Name:	Not reported
Future Sub Area Name:	Not reported
Future Document Type:	Not reported
Future Due Date:	Not reported
Schedule Area Name:	Not reported
Schedule Sub Area Name:	Not reported
Schedule Document Type:	Not reported
Schedule Due Date:	Not reported
Schedule Revised Date:	Not reported

#### G31 CHEMTRONICS INC SE 1150 W BRADLEY AVE

1/2-1 0.975 mi. 5149 ft.

**Relative:** Lower

Actual: 384 ft.

HMMD SAN DIEGO:

EL CAJON, CA 92020

Site 2 of 2 in cluster G

TIVIND SAN DIEGO.		
Name:	GKN AEROSPACE CHEM-TRONICS INC	
Address:	1150 W BRADLEY AV	
City,State,Zip:	EL CAJON, CA 92020	
Permit Number:	109623	
Business Type:	6HK49	
EPA Id Number:	CAD990845513	
APN:	387-110-47-00	
Last HMMD Inspection:	12/03/2009	
Facility Telephone:	619-448-2320	
Permit Status:	OPEN	
Permit Expiration:	01/31/2013	
Date Last Updated:	11/02/2012	
Facility Owner:	CHEM-TRONICS INC	
Facility Mailing Address:	P O BOX 1604	
Facility Mailing City:	EL CAJON	
Facility Mailing State:	CA	
Facility Mailing Zip:	92020-	
UST Owner:	CHEM-TRONICS INC	
Handle Regulated Hazmat:	Y	
Own Or Operate UST:	Not reported	
Subject To APSA:	Y	
Generate Haz Waste:	Y	
Treat Haz Waste:	Y	
Generate Medical Waste:	Y	
Inventory Active Permits (not SQG	Medical):	
Permit Number:	109623	
Update Date:	11/02/2012	
Case Number:	98-56-6	
Name:	1-CHLORO-4-(TRIFLUOROMETHYL)-BENZENE	
Other Information:	OXSOL 100	

S1	18	757	'448
31	10	131	440

N/A

1000294639 San Diego Co. HMMD SWEEPS UST HIST UST CHMIRS **US AIRS** NPDES Notify 65 CIWQS CERS

Material ACUTE

Database(s)

EDR ID Number **EPA ID Number** 

### **CHEMTRONICS INC (Continued)**

Hazardous Categories 1:

Material Waste:

Name:

Name:

Name:

Name:

Name:

Name:

Hazardous Categories 2:

Not reported Hazardous Categories 2: Permit Number: 109623 Update Date: 11/02/2012 Case Number: Not reported 50/50 BLEND SOLVENT (TOLUENE 50% ALCOHOL 50%) Other Information: Not reported Material Waste: Material Hazardous Categories 1: FIRE ACUTE Hazardous Categories 2: Permit Number: 109623 Update Date: 11/02/2012 Case Number: 98-56-6 AC-824-ST-1A-0 MASKANT (80% OXSOL 100) Other Information: Not reported Material Waste: Material Hazardous Categories 1: FIRE Hazardous Categories 2: ACUTE Permit Number: 109623 Update Date: 11/02/2012 Case Number: 67-64-1 ACETONE Other Information: Not reported Material Waste: Material Hazardous Categories 1: FIRE Hazardous Categories 2: ACUTE Permit Number: 109623 Update Date: 11/02/2012 Case Number: 74-86-2 ACETYLENE GAS Other Information: Not reported Material Waste: Material Hazardous Categories 1: FIRE PRESSURE RELEASE Hazardous Categories 2: Permit Number: 109623 Update Date: 11/02/2012 Case Number: Not reported ACID CLEANERS (CHEM BRITE) Other Information: HF 10% & NITRIC 40% Material Waste: Material Hazardous Categories 1: ACUTE Hazardous Categories 2: Not reported Permit Number: 109623 Update Date: 11/02/2012 Case Number: MIXTURE ACRYLIC PAINTS- WATER BASED Other Information: Not reported Material Waste: Material Hazardous Categories 1: ACUTE

Not reported

Database(s)

EDR ID Number EPA ID Number

1000294639

#### CHEMTRONICS INC (Continued)

Case Number:

Permit Number: 109623 11/02/2012 Update Date: Case Number: Not reported Name: ACTIVOL 1357 (SURFACTANT) Other Information: Not reported Material Waste: Material Hazardous Categories 1: ACUTE Hazardous Categories 2: Not reported Permit Number: 109623 Update Date: 11/02/2012 Case Number: 1310-73-2 ALKALINE CLEANING SOLUTIONS N.O.S. Name: Other Information: 50% NAOH Material Waste: Material Hazardous Categories 1: ACUTE Hazardous Categories 2: Not reported Permit Number: 109623 11/02/2012 Update Date: Case Number: 1302-62-1 Name: ALMANDITE GARNET Other Information: GARNET ABRASIVE SAND Material Waste: Material CHRONIC Hazardous Categories 1: Hazardous Categories 2: Not reported Permit Number: 109623 Update Date: 11/02/2012 Case Number: Not reported ALMCO 2260D FINISHING COMPOUND (SURFACTANT) Name: Other Information: Not reported Material Waste: Material Hazardous Categories 1: ACUTE Hazardous Categories 2: Not reported Permit Number: 109623 Update Date: 11/02/2012 Case Number: 1344-28-1 ALUMINUM OXIDE, BLAST GRIT Name: Other Information: Not reported Material Waste: Material Hazardous Categories 1: CHRONIC Hazardous Categories 2: Not reported Permit Number: 109623 Update Date: 11/02/2012 Case Number: MIXTURE Name: ARDOX 9814 FLUORESCENT DYE PENETRANT Other Information: Not reported Material Waste: Material Hazardous Categories 1: ACUTE Hazardous Categories 2: Not reported Permit Number: 109623 Update Date: 11/02/2012

MIXTURE

Database(s)

EDR ID Number EPA ID Number

### CHEMTRONICS INC (Continued)

EMTRONICS INC (Continued)	
Name:	ARDOX 9881 EMULSIFIER
Other Information:	Not reported
Material Waste:	Material
Hazardous Categories 1:	ACUTE
•	
Hazardous Categories 2:	Not reported
Permit Number:	109623
Update Date:	11/02/2012
Case Number:	MIXTURE
Name:	ARDROX 9704 FLUORESCENT DYE PENETRANT
Other Information:	Not reported
Material Waste:	Material
Hazardous Categories 1:	ACUTE
Hazardous Categories 2:	Not reported
Permit Number:	109623
Update Date:	11/02/2012
Case Number:	Not reported
Name:	ARDROX TRACER TECH 9134D FLOURESCENT DYE PENETRANT
Other Information:	Not reported
Material Waste:	Material
Hazardous Categories 1:	ACUTE
Hazardous Categories 2:	Not reported
Permit Number:	109623
Update Date:	11/02/2012
Case Number:	7440-37-1
Name:	ARGON GAS, BULK
Other Information:	Not reported
Material Waste:	Material
Hazardous Categories 1:	PRESSURE RELEASE
Hazardous Categories 2:	ACUTE
Permit Number:	109623
Update Date:	11/02/2012
Case Number:	7440-37-1
Name:	ARGON GAS, CYLINDER
Other Information:	Not reported
Material Waste:	Material
Hazardous Categories 1:	PRESSURE RELEASE
Hazardous Categories 2:	Not reported
Permit Number:	109623
Update Date:	11/02/2012
Case Number:	Not reported
Name:	ARGON, HELIUM, NITROGEN
Other Information:	MIXED GASES, INERT (SPECIALTY WELDING GASES)
Material Waste:	Material
Hazardous Categories 1:	ACUTE
Hazardous Categories 2:	Not reported
Permit Number:	109623
Update Date:	11/02/2012
Case Number:	Not reported
Name:	BLASOCUT 2000 CF MACHINE TOOL COOLANT
Other Information:	Not reported
Other Information: Material Waste:	Not reported Material

Database(s)

EDR ID Number EPA ID Number

#### CHEMTRONICS INC (Continued)

Hazardous Categories 1: ACUTE Hazardous Categories 2: Not reported Permit Number: 109623 Update Date: 11/02/2012 Case Number: 1305-62-0 CALCIUM HYDROXIDE SOLUTION Name: Other Information: Not reported Material Waste: Material Hazardous Categories 1: ACUTE Hazardous Categories 2: Not reported Permit Number: 109623 Update Date: 11/02/2012 Case Number: 124-38-9 Name: CARBON DIOXIDE CYLINDER Other Information: Not reported Material Waste: Material PRESSURE RELEASE Hazardous Categories 1: Hazardous Categories 2: Not reported Permit Number: 109623 Update Date: 11/02/2012 Case Number: Not reported CAUSTIC ETCHANT Name: 25% NAOH, 25% NANO3 Other Information: Material Waste: Material Hazardous Categories 1: ACUTE Hazardous Categories 2: Not reported Permit Number: 109623 Update Date: 11/02/2012 Case Number: 1310-73-2 Name: CAUSTIC SODA LIQUID Other Information: 50 % NAOH ( AST & STEEL DRUM) Material Waste: Material Hazardous Categories 1: REACTIVE Hazardous Categories 2: ACUTE 109623 Permit Number: Update Date: 11/02/2012 Case Number: Not reported CHROMIC ACID Name: Other Information: ALODINE 1200 (CHEMICAL CONVERSION COATING) Material Waste: Material CHRONIC Hazardous Categories 1: Hazardous Categories 2: Not reported Permit Number: 109623 Update Date: 11/02/2012 Case Number: Not reported Name: DASCOOL 2003A COOLANT WATER SOLUBLE OIL Other Information: Not reported Material Waste: Material Hazardous Categories 1: ACUTE Hazardous Categories 2: Not reported

Database(s)

EDR ID Number EPA ID Number

#### **CHEMTRONICS INC (Continued)**

Permit Number: 109623 11/02/2012 Update Date: Case Number: Not reported Name: DEOXIDIZER SOLUTION Other Information: 7% NITRIC, 5% FERRIC SULFATE Material Waste: Material Hazardous Categories 1: ACUTE Hazardous Categories 2: Not reported Permit Number: 109623 Update Date: 11/02/2012 68476-34-6 Case Number: DIESEL FUEL OIL Name: Other Information: Not reported Material Waste: Material Hazardous Categories 1: FIRE Hazardous Categories 2: ACUTE Permit Number: 109623 11/02/2012 Update Date: Case Number: 5989-27-5 Name: **D-LIMONENE 90%** Other Information: **CITRUS STRIPPER/ CLEANER** Material Waste: Material Hazardous Categories 1: ACUTE Hazardous Categories 2: Not reported Permit Number: 109623 Update Date: 11/02/2012 Case Number: Not reported ENAMEL PAINTS Name: Other Information: Not reported Material Waste: Material Hazardous Categories 1: FIRE Hazardous Categories 2: ACUTE Permit Number: 109623 Update Date: 11/02/2012 Case Number: Not reported ETCHANTS, ACID TITANIUM Name: Other Information: 10 % NITRIC, 3% HF Material Waste: Material Hazardous Categories 1: ACUTE Hazardous Categories 2: Not reported Permit Number: 109623 Update Date: 11/02/2012 Case Number: Not reported ETCHANTS, ACID, INCONEL Name: Other Information: 35% HCL, 1% HF, 1% CR, 1% NI Material Waste: Material Hazardous Categories 1: ACUTE Hazardous Categories 2: Not reported Permit Number: 109623 Update Date: 11/02/2012 Case Number: 107-21-1

Database(s)

EDR ID Number EPA ID Number

## CHEMTRONICS INC (Continued)

MTRONICS INC (Continued)	
Name: Other Information:	ETHYLENE GLYCOL ANTIFREEZE
Material Waste:	Material
Hazardous Categories 1:	ACUTE
Hazardous Categories 2:	Not reported
Permit Number:	109623
Update Date:	11/02/2012
Case Number:	MXTURE
Name:	EXXON MOBILE DTE LUBRICATION OILS
Other Information: Material Waste:	Not reported Material
Hazardous Categories 1:	FIRE
Hazardous Categories 2:	Not reported
Permit Number:	109623
Update Date:	11/02/2012
Case Number:	MIXTURE
Name:	EXXON MOBILE VACTRA OILS 1,2,3,4
Other Information:	Not reported
Material Waste: Hazardous Categories 1:	Material FIRE
Hazardous Categories 2:	Not reported
-	
Permit Number:	109623
Update Date: Case Number:	11/02/2012 7705-08-0
Name:	FERRIC CHLORIDE
Other Information:	Not reported
Material Waste:	Material
Hazardous Categories 1:	ACUTE
Hazardous Categories 2:	Not reported
Permit Number:	109623
Update Date:	11/02/2012
Case Number:	Not reported
Name: Other Information:	FERRI-FLOC Not reported
Material Waste:	Material
Hazardous Categories 1:	ACUTE
Hazardous Categories 2:	Not reported
Permit Number:	109623
Update Date:	11/02/2012
Case Number:	65997-17-3
Name: Other Information:	GLASS IMPACT BEADS SODA-LIME GLASS
Other Information: Material Waste:	Material
Hazardous Categories 1:	CHRONIC
Hazardous Categories 2:	Not reported
Permit Number:	109623
Update Date:	11/02/2012
Case Number:	
Name: Other Information:	HEAVY PETROLEUM LUBRICATING OILS, VARIOUS Not reported
Material Waste:	Material
material materia.	material

Database(s)

EDR ID Number EPA ID Number

#### CHEMTRONICS INC (Continued)

ACUTE Hazardous Categories 1: Not reported Hazardous Categories 2: Permit Number: 109623 Update Date: 11/02/2012 Case Number: 7727-37-9 HELIUM GAS-BULK Name: Other Information: Not reported Material Waste: Material Hazardous Categories 1: PRESSURE RELEASE Hazardous Categories 2: ACUTE Permit Number: 109623 Update Date: 11/02/2012 Case Number: Not reported HIGH PRESSURE AIR, SPECIAL GRADES Name: Other Information: Not reported Material Waste: Material Hazardous Categories 1: PRESSURE RELEASE Hazardous Categories 2: Not reported Permit Number: 109623 Update Date: 11/02/2012 Case Number: Not reported HONING OIL Name: Other Information: Not reported Material Waste: Material Hazardous Categories 1: FIRE ACUTE Hazardous Categories 2: Permit Number: 109623 Update Date: 11/02/2012 Case Number: 7647-01-0 Name: HYDROCHLORIC ACID 35% (MURIATIC ACID) Other Information: Not reported Material Material Waste: Hazardous Categories 1: REACTIVE Hazardous Categories 2: ACUTE 109623 Permit Number: Update Date: 11/02/2012 Case Number: 7664-39-3 Name: HYDROFLUORIC ACID 49% Other Information: Not reported Material Waste: Material REACTIVE Hazardous Categories 1: Hazardous Categories 2: ACUTE Permit Number: 109623 Update Date: 11/02/2012 1333-74-0 Case Number: Name: HYDROGEN GAS Other Information: Not reported Material Waste: Material Hazardous Categories 1: FIRE Hazardous Categories 2: PRESSURE RELEASE

Database(s)

EDR ID Number EPA ID Number

#### CHEMTRONICS INC (Continued)

Permit Number: 109623 11/02/2012 Update Date: Case Number: 64742-65-0 Name: HYDROTEX AIR COMPRESSOR OIL Other Information: Not reported Material Waste: Material Hazardous Categories 1: FIRE ACUTE Hazardous Categories 2: Permit Number: 109623 Update Date: 11/02/2012 Case Number: 67-63-0 ISOPROPYL ALCOHOL, ANHYDROUS Name: Other Information: Not reported Material Waste: Material Hazardous Categories 1: FIRE Hazardous Categories 2: ACUTE Permit Number: 109623 11/02/2012 Update Date: Case Number: 8008-20-6 KEROSENE Name: Other Information: Not reported Material Waste: Material Hazardous Categories 1: FIRE Hazardous Categories 2: ACUTE Permit Number: 109623 Update Date: 11/02/2012 Case Number: Not reported LPS GREASELESS LUBRICANTS Name: Other Information: Not reported Material Waste: Material Hazardous Categories 1: FIRE ACUTE Hazardous Categories 2: Permit Number: 109623 Update Date: 11/02/2012 Case Number: Not reported METEX M629 SALT Name: Other Information: Not reported Material Waste: Material Hazardous Categories 1: ACUTE Hazardous Categories 2: Not reported Permit Number: 109623 Update Date: 11/02/2012 Case Number: 7697-37-2 Name: NITRIC ACID 67% Other Information: Not reported Material Waste: Material Hazardous Categories 1: REACTIVE Hazardous Categories 2: ACUTE Permit Number: 109623 Update Date: 11/02/2012 Case Number: 7727-37-9

Database(s)

EDR ID Number EPA ID Number

#### CHEMTRONICS INC (Continued)

Name: NITROGEN GAS Other Information: Not reported Material Waste: Material Hazardous Categories 1: PRESSURE RELEASE Hazardous Categories 2: ACUTE 109623 Permit Number: Update Date: 11/02/2012 Case Number: 14808-60-7 Name: NOVACITE 200 Other Information: SILICA POWDER Material Waste: Material Hazardous Categories 1: CHRONIC Hazardous Categories 2: Not reported 109623 Permit Number: Update Date: 11/02/2012 Case Number: Not reported Name: OIL - BASE CRODA FLUID PRESERVATIVE OIL Other Information: Material Waste: Material Hazardous Categories 1: ACUTE Hazardous Categories 2: Not reported Permit Number: 109623 Update Date: 11/02/2012 Case Number: 7782-44-7 Name: OXYGEN, GAS Other Information: Not reported Material Waste: Material Hazardous Categories 1: REACTIVE Hazardous Categories 2: PRESSURE RELEASE Permit Number: 109623 Update Date: 11/02/2012 Case Number: Not reported PHOTO-FIXER, DEVELOPER, CLEANER Name: Other Information: Not reported Material Waste: Material Hazardous Categories 1: ACUTE Hazardous Categories 2: Not reported Permit Number: 109623 Update Date: 11/02/2012 Case Number: 7447-40-7 POTASSIUM CHLORIDE Name: Other Information: Not reported Material Waste: Material Hazardous Categories 1: ACUTE Hazardous Categories 2: Not reported Permit Number: 109623 11/02/2012 Update Date: Case Number: 16919-27-0 POTASSIUM TITANIUM HEXAFLUORIDE Name: Other Information: Not reported Material Waste: Material

Database(s)

EDR ID Number EPA ID Number

# CHEMTRONICS INC (Continued)

Hazardous Categories 1:	ACUTE
Hazardous Categories 2:	Not reported
Permit Number:	109623
Update Date:	11/02/2012
Case Number:	74-98-6
Name:	PROPANE
Other Information:	Not reported
Material Waste:	Material
Hazardous Categories 1:	FIRE
Hazardous Categories 2:	PRESSURE RELEASE
Permit Number:	109623
Update Date:	11/02/2012
Case Number:	6381-59-5
Name:	ROCHELLE SALTS
Other Information:	Not reported
Material Waste:	Material
Hazardous Categories 1:	ACUTE
Hazardous Categories 2:	Not reported
Permit Number:	109623
Update Date:	11/02/2012
Case Number:	497-19-8
Name:	SODIUM CARBONATE (SODA ASH)
Other Information:	Not reported
Material Waste:	Material
Hazardous Categories 1:	ACUTE
Hazardous Categories 2:	Not reported
Permit Number:	109623
Update Date:	11/02/2012
Case Number:	7631-99-4
Name:	SODIUM NITRATE
Other Information:	Not reported
Material Waste:	Material
Hazardous Categories 1:	ACUTE
Hazardous Categories 2:	Not reported
Permit Number:	109623
Update Date:	11/02/2012
Case Number:	7664-93-9
Name:	SULFURIC ACID
Other Information:	Not reported
Material Waste:	Material
Hazardous Categories 1:	REACTIVE
Hazardous Categories 2:	ACUTE
Permit Number:	109623
Update Date:	11/02/2012
Case Number:	108-88-3
Name:	TOLUENE
Other Information:	Not reported
Material Waste:	Material
Hazardous Categories 1:	FIRE
Hazardous Categories 2:	ACUTE

Database(s)

EDR ID Number EPA ID Number

### CHEMTRONICS INC (Continued)

HEMTRONICS INC (Continued)	
Permit Number:	109623
Update Date:	11/02/2012
Case Number:	MIXTURE
Name:	TRIM MICROSOL 585XT, MACHINE TOOL COLLANT
Other Information:	Not reported
Material Waste:	Material
Hazardous Categories 1:	ACUTE
Hazardous Categories 2:	Not reported
Permit Number:	109623
Update Date:	11/02/2012
Case Number:	Not reported
Name:	TURCO 4215 NC-LT ALKALINE CLEANER
Other Information:	Not reported
Material Waste:	Material
Hazardous Categories 1:	ACUTE
Hazardous Categories 2:	Not reported
Permit Number:	109623
Update Date:	11/02/2012
Case Number:	Not reported
Name:	TURCO LIQUID SMUT-GO
Other Information:	Not reported
Material Waste:	Material
Hazardous Categories 1:	ACUTE
Hazardous Categories 2:	Not reported
Permit Number:	109623
Update Date:	11/02/2012
Case Number:	Not reported
Name:	TURCO T-4181
Other Information:	Not reported
Material Waste:	Material
Hazardous Categories 1:	ACUTE
Hazardous Categories 2:	Not reported
Permit Number:	109623
Update Date:	11/02/2012
Case Number:	Not reported
Name:	VACUUM OILS (PETROLEUM BASE)
Other Information:	Not reported
Material Waste:	Material
Hazardous Categories 1:	FIRE
•	
Hazardous Categories 2:	ACUTE
Permit Number:	109623
Update Date:	11/02/2012
Case Number:	Not reported
Name:	VITRO KLENE (SODIUM HYDROXIDE SOLUTION)
Other Information:	Not reported
Material Waste:	Material
Hazardous Categories 1:	ACUTE
Hazardous Categories 2:	Not reported
Permit Number:	109623
Update Date:	11/02/2012
Case Number:	Not reported

Database(s)

EDR ID Number EPA ID Number

# CHEMTRONICS INC (Continued)

Name:	VITRO-KLENE
Other Information:	Not reported
Material Waste:	Material
Hazardous Categories 1:	ACUTE
-	
Hazardous Categories 2:	Not reported
Permit Number:	109623
Update Date:	11/02/2012
Case Number:	Not reported
Name:	WASTE 131 AQUEOUS SOL'N W/REACTIVE ANION
Other Information:	METAL PLASMA DUST W/H2O
Material Waste:	Waste
Hazardous Categories 1:	Not reported
-	
Hazardous Categories 2:	Not reported
Permit Number:	109623
Update Date:	11/02/2012
Case Number:	Not reported
Name:	WASTE 135 UNSPECIFIED AQUEOUS SOL'N
Other Information:	AQUEOUS PARTS WASHERS (134)
Material Waste:	Waste
Hazardous Categories 1:	
-	Not reported
Hazardous Categories 2:	Not reported
Permit Number:	109623
Update Date:	11/02/2012
Case Number:	Not reported
Name:	WASTE 141 OFF-SPEC, AGED, SURPL INORGANICS
Other Information:	ARDROX PENETRANT
Material Waste:	Waste
Hazardous Categories 1:	
-	Not reported
Hazardous Categories 2:	Not reported
Permit Number:	109623
Update Date:	11/02/2012
Case Number:	Not reported
Name:	WASTE 141 OFF-SPEC, AGED, SURPL INORGANICS
Other Information:	SERMETEL W/CR
Material Waste:	Waste
Hazardous Categories 1:	Not reported
-	Not reported
Hazardous Categories 2:	Not reported
Permit Number:	109623
Update Date:	11/02/2012
Case Number:	Not reported
Name:	WASTE 181 INORGANIC SOLID WASTE (OTHER)
Other Information:	PAINT BOOTH FILTERS
Material Waste:	Waste
Hazardous Categories 1:	Not reported
0	
Hazardous Categories 2:	Not reported
Permit Number:	109623
Update Date:	11/02/2012
Case Number:	Not reported
Name:	WASTE 181 INORGANIC SOLID WASTE (OTHER)
Other Information:	TI FILTERCAKE(F006)
Material Waste:	Waste

Database(s)

EDR ID Number EPA ID Number

## CHEMTRONICS INC (Continued)

Hazardous Categories 1:	Not reported
Hazardous Categories 2:	Not reported
Permit Number:	109623
Update Date:	11/02/2012
Case Number:	Not reported
Name:	WASTE 181 INORGANIC SOLID WASTE (OTHER) ABSORBANTS
Other Information:	ABSORBANTS AND DEBRIS W/ACID, D002
Material Waste:	Waste
Hazardous Categories 1:	Not reported
Hazardous Categories 2:	Not reported
Permit Number:	109623
Update Date:	11/02/2012
Case Number:	Not reported
Name:	WASTE 181 INORGANIC SOLID WASTE (OTHER) DUSTS
Other Information:	DUSTS & SANS W/METALS, D007
Material Waste:	Waste
Hazardous Categories 1:	Not reported
Hazardous Categories 2:	Not reported
Permit Number:	109623
Update Date:	11/02/2012
Case Number:	Not reported
Name:	WASTE 181 INORGANIC SOLID WASTE (OTHER) NON-RCRA
Other Information:	NON-RCRA DUST AND DEBRIS
Material Waste:	Waste
Hazardous Categories 1:	Not reported
Hazardous Categories 2:	Not reported
Permit Number:	109623
Update Date:	11/02/2012
Case Number:	Not reported
Name:	WASTE 221 WASTE OIL & MIXED OIL
Other Information:	COOLANT
Material Waste:	Waste
Hazardous Categories 1:	Not reported
Hazardous Categories 2:	Not reported
Permit Number:	109623
Update Date:	11/02/2012
Case Number:	Not reported
Name:	WASTE 222 OIL/WATER SEPARATION SLUDGE
Other Information:	SUMP SLUDGE & OILY MOP WATER
Material Waste:	Waste
Hazardous Categories 1:	Not reported
Hazardous Categories 2:	Not reported
Permit Number:	109623
Update Date:	11/02/2012
Case Number:	Not reported
Name:	WASTE 291 LATEX WASTE
Other Information:	SI CHALK
Material Waste:	Waste
Hazardous Categories 1:	Not reported
Hazardous Categories 2:	Not reported

Database(s)

EDR ID Number EPA ID Number

# CHEMTRONICS INC (Continued)

HEMIRONICS INC (Continued)	
Permit Number:	109623
Update Date:	11/02/2012
Case Number:	Not reported
Name:	WASTE 331 OFF-SPEC, AGED, SURPLUS ORGANICS
Other Information:	(LAB PACK)
Material Waste:	Waste
Hazardous Categories 1:	Not reported
Hazardous Categories 2:	Not reported
Permit Number:	109623
Update Date:	11/02/2012
Case Number:	Not reported
Name:	WASTE 331 OFF-SPEC, AGED, SURPLUS ORGANICS
Other Information:	PAINT WASTE (D001, D007)
Material Waste:	Waste
Hazardous Categories 1:	Not reported
Hazardous Categories 2:	Not reported
Permit Number:	109623
Update Date:	11/02/2012
Case Number:	Not reported
Name:	WASTE 331 OFF-SPEC, AGED, SURPLUS ORGANICS (OTHER)
Other Information:	AEROSOLS
Material Waste:	Waste
Hazardous Categories 1:	Not reported
-	· · · · · · · · · · · · · · · · · · ·
Hazardous Categories 2:	Not reported
Permit Number:	109623
Update Date:	11/02/2012
Case Number:	Not reported
Name:	WASTE 341 ORGANIC LIQUIDS W/HALOGENS
Other Information:	MASKANT WASTE (D001)
Material Waste:	Waste
Hazardous Categories 1:	Not reported
Hazardous Categories 2:	Not reported
Permit Number:	109623
Update Date:	11/02/2012
Case Number:	Not reported
Name:	WASTE 352 ORGANIC SOLIDS (OTHER)
Other Information:	PAINT DEBRIS W/PB & CR
Material Waste:	Waste
Hazardous Categories 1:	Not reported
Hazardous Categories 2:	Not reported
Permit Number:	109623
Update Date:	11/02/2012
Case Number:	Not reported
Name:	WASTE 444 USED BATTERIES
Other Information:	LEAD ACID BATTERIES
Material Waste:	Waste
Hazardous Categories 1:	Not reported
Hazardous Categories 2:	Not reported
Permit Number:	109623
Update Date:	11/02/2012
Case Number:	Not reported
	Notropolied

Database(s)

EDR ID Number EPA ID Number

#### CHEMTRONICS INC (Continued)

WASTE 491 UNSPECIFIED SLUDGE WASTE Name: MACHINE SUMP SLUDGE Other Information: Material Waste: Waste Hazardous Categories 1: Not reported Hazardous Categories 2: Not reported 109623 Permit Number: Update Date: 11/02/2012 Case Number: Not reported Name: WASTE 541 PHOTOCHEM/PHOTOPROC WASTE X-RAY/PHOTOPROCESSING/FLM ON SITE RECYCLE Other Information: Material Waste: Waste Hazardous Categories 1: Not reported Hazardous Categories 2: Not reported Permit Number: 109623 Update Date: 11/02/2012 Case Number: Not reported WASTE 791 LIQUIDS WITH PH <OR= 2 Name: UNIT 2, CA, BLDG 2 Other Information: Material Waste: Waste Hazardous Categories 1: Not reported Hazardous Categories 2: Not reported Permit Number: 109623 Update Date: 11/02/2012 Case Number: Not reported Name: WASTE 791 LIQUIDS WITH PH <OR= 2 Other Information: UNIT 3, CA, BLDG 6 Material Waste: Waste Hazardous Categories 1: Not reported Hazardous Categories 2: Not reported Permit Number: 109623 11/02/2012 Update Date: Case Number: Not reported WASTE 792 LIQUIDS W/PH <OR= 2 W/METALS Name: Other Information: INOR., LIQ.CORR.ACID Material Waste: Waste Hazardous Categories 1: Not reported Hazardous Categories 2: Not reported Permit Number: 109623 Update Date: 11/02/2012 Case Number: Not reported WASTE 792 LIQUIDS W/PH <OR= 2 W/METALS Name: Other Information: PBR, UNIT 1 (D002, D007) Material Waste: Waste Hazardous Categories 1: Not reported Hazardous Categories 2: Not reported Permit Number: 109623 11/02/2012 Update Date: Case Number: Not reported WASTE 888 USED OIL FILTERS Name: Other Information: Not reported Material Waste: Waste

Not reported Not reported

109623

Waste

109623

11/02/2012

Not reported

Not reported

Not reported

11/02/2012

Not reported

1330-20-7

**XYLENE** 

Database(s)

EDR ID Number **EPA ID Number** 

# **CHEMTRONICS INC (Continued)** Hazardous Categories 1:

Hazardous Categories 2:

Violations Active Permits: Permit Number:

Update Date:

Violation: Violation Citation:

Inspection Date:

Violation Code:

Permit Number:

Update Date:

Name:

Case Number:

Other Information:

Material Waste:

Permit Number:

Update Date:

Name:

Case Number:

Other Information:

Material Waste:

Permit Number:

Update Date:

Name:

Case Number:

Other Information:

Material Waste:

WASTE 902 INFECTIOUS WASTE, SHARPS ONSITE MED CARE, SHARPS, M. 1 BACK

Material FIRE ACUTE 109623 11/02/2012 Not reported ZIRBLAST CERAMIC MEDIA (ZIRCON SILICON DIOXIDE) Not reported Material CHRONIC Not reported 109623

11/02/2012 12/14/2004 6HV0207 FIRE/EXPLOSION/RELEASE NOT MINIMIZED Facility not maintained &/operated to minimize possibility of fire, explosion or release. CCR 66265.31 ACTIVE

Activity: Permit Number: 109623 Update Date: 11/02/2012 Inspection Date: 12/14/2004 Violation Code: 6HV0301 Violation: HAZWASTE: UNAUTHORIZED DISPOSAL Violation Citation: Disposal or causing the disposal of hazardous waste to an unauthorized point (ground, storm drain, sewer system, trash, or air). HSC 25189.5(a) or 25189(d) ACTIVE Activity: Permit Number: 109623 Update Date: 11/02/2012 Inspection Date: 12/14/2004 Violation Code: 6HV0401 TRAINING RECORDS UNAVAILABLE Violation: Violation Citation: Personnel training records are not maintained to document compliance with requirements for current and former employees. CCR

Database(s)

EDR ID Number EPA ID Number

# CHEMTRONICS INC (Continued)

	66265.16(d)&(e)
Activity:	ACTIVE
Permit Number: Update Date: Inspection Date: Violation Code: Violation: Violation Citation:	109623 11/02/2012 07/15/2003 6HV0209 WASTE ONSITE >90/180/270 DAYS Hazardous waste is stored in excess of allowable time period (90 days) without a State permit or written variance. CCR 25201(a) & 66262.34(a)&( c)
Activity:	ACTIVE
Permit Number: Update Date: Inspection Date: Violation Code: Violation: Violation Citation: Activity:	109623 11/02/2012 07/15/2003 6HV1601 HAZWASTE TANKS W/O P.E. ASSESSMENT Failed to obtain a P.E. assessment for hazardous waste tank system. 66265.191(a) or 66265.192(a) ACTIVE
Permit Number: Update Date: Inspection Date: Violation Code: Violation: Violation Citation:	109623 11/02/2012 07/15/2003 6HV1605 NO DAILY TANK INSPECTION/LOG Failed to inspect and/or document daily HW tank system inspections. 66265.195 ( c)
Activity:	ACTIVE
Permit Number: Update Date: Inspection Date: Violation Code: Violation: Violation Citation:	109623 11/02/2012 07/15/2003 6HV0202 WASTE CONTAINER W/O LABELS Hazardous waste containers &/or tanks are missing labels, accumulation date and/or are improperly labeled. CCR 66262.34(a)(2); 66262.34(a)(3) & 66262.34(f)
Activity:	ACTIVE
Permit Number: Update Date: Inspection Date: Violation Code: Violation: Violation Citation: Activity:	109623 11/02/2012 07/15/2003 6HV0210 DID NOT CLEAN SPILL TO FLOOR Failure to clean up hazardous waste off of floor surface. 66262.10b ACTIVE
Permit Number: Update Date: Inspection Date: Violation Code: Violation: Violation Citation: Activity:	109623 11/02/2012 07/15/2003 6HV0216 HAZMATS WITHOUT PROPER LABELS Hazardous materials have not been adequately labeled within 10 days & are now declared hazardous waste. HSC 25124(b)(3)(A) & 66262.34(f) ACTIVE

Database(s)

EDR ID Number EPA ID Number

# **CHEMTRONICS INC (Continued)**

INTRONICS INC (Continued)		1000294639
Permit Number:	109623	
Update Date:	11/02/2012	
Inspection Date:	07/15/2003	
Violation Code:	6HV0304	
Violation:	WASTE DETERMINATION NOT MADE	
Violation Citation:	Generator of a waste has not determined if that waste is a hazardous	
	waste as defined by law. CCR 66262.11 & 66260.200( c)	
Activity:	ACTIVE	
Permit Number:	109623	
Update Date:	11/02/2012	
Inspection Date:	07/15/2003	
Violation Code:	6HV2660	
Violation:	EMPL NOT TRAINED IN OPS PROC. FOR DUTIES	
Violation Citation:	Owner/operator of a stationary source failed to ensure that each	
	employee presently operating a process/newly assigned to a covered	
	process was trained or tested competent in the operating procedures	
	pertaining to their duties. 2755.4(a)	
Activity:	ACTIVE	
/ totivity.	Nonve	
Permit Number:	109623	
Update Date:	11/02/2012	
Inspection Date:		
	07/15/2003	
Violation Code:		
Violation:	QUIPMENT MAINT. EMPLOYEES NOT TRAINED	
Violation Citation:	Owner/operator of a stationary source failed to train each employee	
	involved in maintaining the ongoing mechanical integrity of the	
	process. 2755.5(b)	
Activity:	ACTIVE	
Permit Number:	109623	
Update Date:	11/02/2012	
Inspection Date:	07/15/2003	
Violation Code:	6HV2668	
Violation:	DID NOT COMPLY W/AUDIT REQUIREMENTS	
Violation Citation:	Owner/operator of a stationary source failed to meet compliance audit	
	requirements. 2755.6	
Activity:	ACTIVE	
, louvity.		
Permit Number:	109623	
Update Date:	11/02/2012	
Inspection Date:	07/15/2003	
Violation Code:	6HV0293	
Violation:	TANK MGMT STANDARDS NOT MET	
Violation Citation:	TIERED PERMITTING:ALL UNITS-Generator does not meet manager	nent
•	standards.	
Activity:	ACTIVE	
Permit Number:	109623	
Update Date:	11/02/2012	
Inspection Date:	07/15/2003	
Violation Code:	6HV1563	
Violation:	NO 2ND. CONTAINMT: TANKS/CONTAINERS	
Violation Citation:	TIERED PERMITTING-CA & PBR UNITS: The generator does not have	e secondarv
	containment for treatment in containers and tanks (due by 1/24/98).	· · · · · · · · · · · · · · · · · · ·
Activity:	ACTIVE	
···· <b>·</b>		

Database(s)

EDR ID Number EPA ID Number

# CHEMTRONICS INC (Continued)

	100025
Permit Number:	109623
Update Date:	11/02/2012
Inspection Date:	07/15/2003
Violation Code:	6HV0194
Violation:	INADEQUATE SOURCE REDUCT REVIEW
Violation Citation:	SOURCE REDUCTION: Source Reduction Evaluation Review and Plan failed
	to contain, at a minimum, of the following five required elements:
	certification, amounts of wastes generated, process description, block
	diagrams, and implementation schedule.
Activity:	ACTIVE
Permit Number:	109623
Update Date:	11/02/2012
Inspection Date:	07/10/2007
Violation Code:	6HV1609
Violation:	IMPROPER USE OF HW TANK SYSTEM
Violation Citation:	Failed to remove unfit hazardous waste tank system from service.
violation enation.	66265.196
A otivity of	ACTIVE
Activity:	ACTIVE
	400000
Permit Number:	109623
Update Date:	11/02/2012
Inspection Date:	07/10/2007
Violation Code:	6HV0138
Violation:	NO TSDF SIGNED MANIFEST ONSITE
Violation Citation:	Generator has not maintained the required signed copy of the hazardous
	waste manifest from the TSD facility on site for review. CCR
	66262.40(a)
Activity:	ACTIVE
Permit Number:	109623
Update Date:	11/02/2012
Inspection Date:	12/03/2009
Violation Code:	6HV3102
Violation:	OPER. PERMIT NOT CURRENT/ONSITE
Violation Citation:	Current Operating Permit not available at facility. 25284(a),
	25286(a); 2712(i); 68.1003
Activity:	ACTIVE
Activity.	Aonve
Permit Number:	109623
Update Date:	11/02/2012
Inspection Date:	07/10/2007
Violation Code:	6HV0201
Violation:	WASTE CONTAINER NOT CLOSED
Violation Citation:	Hazardous waste containers are not kept closed while in storage. CCR
	66265.173(a)
Activity:	ACTIVE
Permit Number:	109623
Update Date:	11/02/2012
Inspection Date:	07/10/2007
Violation Code:	6HV0202
Violation:	WASTE CONTAINER W/O LABELS
Violation Citation:	Hazardous waste containers &/or tanks are missing labels, accumulation
	date and/or are improperly labeled. CCR 66262.34(a)(2);
	66262.34(a)(3) & 66262.34(f)
Activity:	ACTIVE
Aduvity.	

Database(s)

EDR ID Number EPA ID Number

# **CHEMTRONICS INC (Continued)**

EMIRONICS INC (Continued)	10
Permit Number:	109623
Update Date:	11/02/2012
Inspection Date:	07/10/2007
Violation Code:	6HV1602
Violation:	P.E. ASSESSMENT REPORT NOT COMPLETE
Violation Citation:	Failed to provide adequate P.E. Assessment report for a HW tank
VIOIATION CITATION.	
A stinite	system. 66265.191(g) or 66265.192(k)
Activity:	ACTIVE
Permit Number:	109623
Update Date:	11/02/2012
Inspection Date:	07/10/2007
Violation Code:	6HV1603
Violation:	NO 2ND CONTAINMENT FOR HW TANK
Violation Citation:	
VIOIATION CITATION.	Failed to provide proper secondary containment and/or leak detection
A stinite	for Hazardous waste tank system. 66265.193(a)
Activity:	ACTIVE
Permit Number:	109623
Update Date:	11/02/2012
Inspection Date:	07/10/2007
Violation Code:	6HV1604
Violation:	2ND. CONTAINMENT NOT KEPT EMPTY
Violation Citation:	Secondary containment not kept empty. 66265.196(b)(c), 66265.194( c)
	ACTIVE
Activity:	ACTIVE
Permit Number:	109623
Update Date:	11/02/2012
Inspection Date:	07/10/2007
Violation Code:	6HV1605
Violation:	NO DAILY TANK INSPECTION/LOG
Violation Citation:	Failed to inspect and/or document daily HW tank system inspections.
	66265.195 ( c)
Activity:	ACTIVE
Permit Number:	109623
Update Date:	11/02/2012
Inspection Date:	10/14/2009
Violation Code:	6HV1711
Violation:	INADEQ./NO ONSITE UNIT INSPECTION SCHED.
Violation Citation:	Inadequate or no onsite written inspection schedule for containers,
	tanks, & equipment (must include inspections for safety equipment,
	emergency & security devices, specify problems checked for, and
	frequency of inspections). {For containers-CE: 25201.5(d)(4)&(5); CEL:
	25201.14(c)(1); CA: 25200.3(c)(5); PBR: 67450.3(c)(8)(B) &
	67450.3(c)(9)(A) & (D); 66265.15} (For tanks, also 66265.195)
Activity:	ACTIVE
, lourny:	
Permit Number:	109623
Update Date:	11/02/2012
Inspection Date:	10/14/2009
Violation Code:	6HV1712
Violation:	INADEQ./NO RECORDS OF UNIT INSPECTIONS
Violation Citation:	Inadequate or no onsite records/logs of inspections conducted (must
	include dates, times, name of inspector, observations, and specifics
	of any needed repairs or corrective actions). (3 years for CE and PBR
	units, 5 years for CA). {CE: 25201.5(d)(4)&(5), 25201.14(c)(1); CA:

EDR ID Number Database(s) EPA ID Number

# CHEMTRONICS INC (Continued)

	I
Activity:	25200.3(c)(5)&(7); PBR: 67450.3(c)(8) & (9)(A) & (D), 66265.73(a)&(b)(1); 66265.15(b) & (d)} ACTIVE
Permit Number: Update Date: Inspection Date: Violation Code:	109623 11/02/2012 10/14/2009 6HV1752
Violation: Violation Citation:	TREATMENT UNIT NOT PROPERLY MARKED Exterior of treatment unit was not permanently marked with facility ID number, an individual serial number, and name of the owner/operator. {67450.3(c)(7)}
Activity:	ACTIVE
Permit Number: Update Date: Inspection Date: Violation Code: Violation:	109623 11/02/2012 05/31/2007 6HV1741 SECONDARY CONTAINMENT INADEQ/ABSENT
Violation Citation:	Proper secondary containment is not provided or is not: compatible with stored waste, free of cracks & leaks, protecting containers from contact with accumulated liquid, capable of containing a 24 hour/25 year storm precipitation plus 10% volume of all containers, or 100% largest container volume, whichever is greater. {Containers: 66264.175(a)&(b) for CA: 25200.3(c)(4) for PBR: 67450.3(c)(9)} {Tank systems: 66265.193 and .194}
Activity:	ACTIVE
Permit Number: Update Date: Inspection Date: Violation Code: Violation: Violation Citation:	109623 11/02/2012 05/31/2007 6HV1742 NO PE WRITTEN ASSESSMENT OBTAINED Facility has not obtained a written statement/assessment signed by an independent, California registered professional engineer (PE) certifying that tank system and secondary containment for tanks or containers meet all the design requirements of Title 22 CCR. For the CA tier, treatment in "containers" does not require a written statement signed by a PE for the containment area. {66264.175(c); & 66265.190 through 66265.202; PBR: 67450.3(c)(9) & (12); For CA 25200.3(c)(4)}
Activity:	ACTIVE
Permit Number: Update Date: Inspection Date: Violation Code: Violation: Violation Citation:	109623 11/02/2012 05/31/2007 6HV1756 WRITTEN ANALYSIS PLAN INADEQUATE/ABSENT Written waste analysis plan does not exist or is inadequate in specifying parameters of analysis, testing methods, frequency of analysis and sampling methods used to obtain representative samples. {66265.13(b) & 67450.3(c)(9)(A)}
Activity:	ACTIVE
Permit Number: Update Date: Inspection Date:	109623 11/02/2012 05/31/2007

EDR ID Number Database(s) EPA ID Number

# CHEMTRONICS INC (Continued)

Violation Code: Violation: Violation Citation: Activity:	6HV1601 HAZWASTE TANKS W/O P.E. ASSESSMENT Failed to obtain a P.E. assessment for hazardous waste tank system. 66265.191(a) or 66265.192(a) ACTIVE
Permit Number: Update Date: Inspection Date: Violation Code: Violation: Violation Citation:	109623 11/02/2012 05/31/2007 6HV1712 INADEQ./NO RECORDS OF UNIT INSPECTIONS Inadequate or no onsite records/logs of inspections conducted (must include dates, times, name of inspector, observations, and specifics of any needed repairs or corrective actions). (3 years for CE and PBR units, 5 years for CA). {CE: 25201.5(d)(4)&(5), 25201.14(c)(1); CA: 25200.3(c)(5)&(7); PBR: 67450.3(c)(8) & (9)(A) & (D), 66265.73(a)&(b)(1); 66265.15(b) & (d)} ACTIVE
Permit Number: Update Date: Inspection Date: Violation Code: Violation: Violation Citation:	109623 11/02/2012 05/31/2007 6HV1716 INADEQ/NO WRITTEN UNIT OPERATING INSTR. Inadequate or no written operating instructions for treatment unit (must include for every unit: how to operate unit, how to perform waste treatment, and how to manage residuals AND records of the dates, volumes, and types of wastes treated). Records must be kept 3 years for CE; 5 years for CA; or until closure for PBR unit. {CE: 25201.5(d)(3)&(5); CEL: 25201.14(c)(1); CA: 25200.3(c)(6) & (7); PBR: 67450.3(c)(9)(D) and 66265.73(a) & (b)(1)}
Activity:	ACTIVE
Permit Number: Update Date: Inspection Date: Violation Code: Violation: Violation Citation: Activity:	109623 11/02/2012 10/14/2009 6HV1602 P.E. ASSESSMENT REPORT NOT COMPLETE Failed to provide adequate P.E. Assessment report for a HW tank system. 66265.191(g) or 66265.192(k) ACTIVE
Permit Number: Update Date: Inspection Date: Violation Code: Violation: Violation Citation: Activity:	109623 11/02/2012 10/14/2009 6HV1603 NO 2ND CONTAINMENT FOR HW TANK Failed to provide proper secondary containment and/or leak detection for Hazardous waste tank system. 66265.193(a) ACTIVE
Permit Number: Update Date: Inspection Date: Violation Code: Violation: Violation Citation:	109623 11/02/2012 10/14/2009 6HV1605 NO DAILY TANK INSPECTION/LOG Failed to inspect and/or document daily HW tank system inspections.

**CHEMTRONICS INC (Continued)** 

MAP FINDINGS

Database(s)

EDR ID Number EPA ID Number

# 66265.195 ( c) ACTIVE Activity P U In Vi Vi Vi Ad P

Activity:	ACTIVE
Permit Number:	109623
Update Date:	11/02/2012
Inspection Date:	10/14/2009
Violation Code:	6HV0138
	NO TSDF SIGNED MANIFEST ONSITE
Violation:	
Violation Citation:	Generator has not maintained the required signed copy of the hazardous waste manifest from the TSD facility on site for review. CCR 66262.40(a)
Activity:	ACTIVE
Permit Number:	109623
Update Date:	11/02/2012
Inspection Date:	10/14/2009
Violation Code:	6HV0141
Violation:	OPERATING TSDF W/O AUTHORIZATION
Violation Citation:	
violation Citation.	Operating a Treatment, Storage, Disposal Facility without receiving
•	written authorization from Cal-EPA. HSC 25201(a)
Activity:	ACTIVE
Permit Number:	109623
Update Date:	11/02/2012
Inspection Date:	10/14/2009
Violation Code:	6HV0146
Violation:	NO ERM EXEMPTION CLAIM DOCUMENTS
Violation Citation:	
	Failed to have adequate records demonstrating claim of exemption for Excluded Recyclable Material (ERM). 25143.2(f) & 66261.2(g)
Activity:	ACTIVE
Permit Number:	109623
Update Date:	11/02/2012
Inspection Date:	10/14/2009
Violation Code:	6HV0304
Violation:	WASTE DETERMINATION NOT MADE
Violation Citation:	Generator of a waste has not determined if that waste is a hazardous
	waste as defined by law. CCR 66262.11 & 66260.200( c)
Activity:	ACTIVE
Permit Number:	109623
Update Date:	11/02/2012
Inspection Date:	10/14/2009
Violation Code:	6HV0222
Violation:	DID NOT PROPERLY LABEL ERM
Violation Citation:	Eailed to properly label EPM 25142 Q(a)
	Failed to properly label ERM. 25143.9(a)
Activity:	Failed to properly label ERM. 25143.9(a) ACTIVE
Activity:	ACTIVE
Activity: Permit Number: Update Date:	ACTIVE 109623 11/02/2012
Activity: Permit Number: Update Date: Inspection Date:	ACTIVE 109623 11/02/2012 10/14/2009
Activity: Permit Number: Update Date: Inspection Date: Violation Code:	ACTIVE 109623 11/02/2012 10/14/2009 6HV0224
Activity: Permit Number: Update Date: Inspection Date: Violation Code: Violation:	ACTIVE 109623 11/02/2012 10/14/2009 6HV0224 MISMANAGED EMPTY CONTAINERS >5GALS.
Activity: Permit Number: Update Date: Inspection Date: Violation Code:	ACTIVE 109623 11/02/2012 10/14/2009 6HV0224
Activity: Permit Number: Update Date: Inspection Date: Violation Code: Violation:	ACTIVE 109623 11/02/2012 10/14/2009 6HV0224 MISMANAGED EMPTY CONTAINERS >5GALS. Failed to mark date on empty container larger than 5 gallons and/or

Database(s) EP

EDR ID Number EPA ID Number

### CHEMTRONICS INC (Continued)

EMTRONICS INC (Continued)	100
Permit Number:	109623
Update Date:	11/02/2012
Inspection Date:	10/14/2009
Violation Code:	6HV0201
Violation:	WASTE CONTAINER NOT CLOSED
Violation Citation:	Hazardous waste containers are not kept closed while in storage. CCR 66265.173(a)
Activity:	ACTIVE
Permit Number:	109623
Update Date:	11/02/2012
Inspection Date:	10/14/2009
Violation Code:	6HV0202
Violation:	WASTE CONTAINER W/O LABELS
Violation Citation:	Hazardous waste containers &/or tanks are missing labels, accumulation date and/or are improperly labeled. CCR 66262.34(a)(2); 66262.34(a)(3) & 66262.34(f)
Activity:	ACTIVE
Permit Number:	109623
Update Date:	11/02/2012
Inspection Date:	10/14/2009
Violation Code:	6HV0209
Violation:	WASTE ONSITE >90/180/270 DAYS
Violation Citation:	Hazardous waste is stored in excess of allowable time period (90 days)
	without a State permit or written variance. CCR 25201(a) &
	66262.34(a)&( c)
Activity:	ACTIVE
Permit Number:	109623
Update Date:	11/02/2012
Inspection Date:	10/14/2009
Violation Code:	6HV1604
Violation:	2ND. CONTAINMENT NOT KEPT EMPTY
Violation Citation:	Secondary containment not kept empty. 66265.196(b)(c), 66265.194( c)
Activity:	ACTIVE
Permit Number:	109623
Update Date:	11/02/2012
Inspection Date:	10/14/2009
Violation Code:	6HV1741
Violation:	SECONDARY CONTAINMENT INADEQ/ABSENT
Violation Citation:	Proper secondary containment is not provided or is not: compatible
	with stored waste, free of cracks & leaks, protecting containers
	from contact with accumulated liquid, capable of containing a 24
	hour/25 year storm precipitation plus 10% volume of all containers, or
	100% largest container volume, whichever is greater. {Containers:
	66264.175(a)&(b) for CA: 25200.3( c)(4) for PBR: 67450.3( c)(9)}
	{Tank systems: 66265.193 and .194}
Activity:	ACTIVE
Permit Number:	109623
Update Date:	11/02/2012
Inspection Date:	10/14/2009
Violation Code:	6HV1742
Violation:	NO PE WRITTEN ASSESSMENT OBTAINED
Violation Citation:	Facility has not obtained a written statement/assessment signed by an

EDR ID Number Database(s) EPA ID Number

CHEMTRONICS INC (Continued)	1	000294639
Activity:	independent, California registered professional engineer (PE) certifying that tank system and secondary containment for tanks or containers meet all the design requirements of Title 22 CCR. For the CA tier, treatment in "containers" does not require a written statement signed by a PE for the containment area. {66264.175(c); & 66265.190 through 66265.202; PBR: 67450.3(c)(9) & (12); For CA 25200.3( c)(4)} ACTIVE	
Permit Number: Update Date: Inspection Date: Violation Code: Violation: Violation Citation:	109623 11/02/2012 10/14/2009 6HV1756 WRITTEN ANALYSIS PLAN INADEQUATE/ABSENT Written waste analysis plan does not exist or is inadequate in specifying parameters of analysis, testing methods, frequency of analysis and sampling methods used to obtain representative samples.	
Activity:	{66265.13(b) & 67450.3(c)(9)(A)} ACTIVE	
Permit Number: Update Date: Inspection Date: Violation Code: Violation: Violation Citation:	109623 11/02/2012 04/22/2005 6HV0202 WASTE CONTAINER W/O LABELS Hazardous waste containers &/or tanks are missing labels, accumulation date and/or are improperly labeled. CCR 66262.34(a)(2);	
Activity:	66262.34(a)(3) & 66262.34(f) ACTIVE	
Permit Number: Update Date: Inspection Date: Violation Code: Violation: Violation Citation: Activity:	109623 11/02/2012 04/22/2005 6HV0210 DID NOT CLEAN SPILL TO FLOOR Failure to clean up hazardous waste off of floor surface. 66262.10b ACTIVE	
Permit Number: Update Date: Inspection Date: Violation Code: Violation: Violation Citation:	109623 11/02/2012 04/22/2005 6HV0301 HAZWASTE:UNAUTHORIZED DISPOSAL Disposal or causing the disposal of hazardous waste to an unauthorized point (ground, storm drain, sewer system, trash, or air). HSC 25189.5(a) or 25189(d)	
Activity:	ACTIVE	
Permit Number: Update Date: Inspection Date: Violation Code: Violation: Violation Citation: Activity:	109623 11/02/2012 04/22/2005 6HV0401 TRAINING RECORDS UNAVAILABLE Personnel training records are not maintained to document compliance with requirements for current and former employees. CCR 66265.16(d)&(e) ACTIVE	
Activity.		

Database(s)

EDR ID Number EPA ID Number

## CHEMTRONICS INC (Continued)

HEMTRONICS INC (Continued)		1
Permit Number:	109623	
Update Date:	11/02/2012	
Inspection Date:	04/22/2005	
Violation Code:	6HV1011	
Violation:	TRAINING RECORDS NOT AVAILABLE	
Violation Citation:	Personnel training records not available. 19 CCR 2732	
	•	
Activity:	ACTIVE	
Permit Number:	109623	
Update Date:	11/02/2012	
Inspection Date:	04/22/2005	
Violation Code:	6HV1602	
Violation:	P.E. ASSESSMENT REPORT NOT COMPLETE	
Violation Citation:	Failed to provide adequate P.E. Assessment report for a HW tank	
	system. 66265.191(g) or 66265.192(k)	
Activity:	ACTIVE	
2		
Permit Number:	109623	
Update Date:	11/02/2012	
Inspection Date:	04/22/2005	
Violation Code:	6HV1603	
Violation:	NO 2ND CONTAINMENT FOR HW TANK	
Violation Citation:	Failed to provide proper secondary containment and/or leak detection	
	for Hazardous waste tank system. 66265.193(a)	
Activity:	ACTIVE	
Permit Number:	109623	
Update Date:	11/02/2012	
Inspection Date:	04/22/2005	
Violation Code:	6HV1604	
Violation:	2ND. CONTAINMENT NOT KEPT EMPTY	
Violation Citation:	Secondary containment not kept empty. 66265.196(b)(c), 66265.194( d	;)
Activity:	ACTIVE	
Permit Number:	109623	
Update Date:	11/02/2012	
Inspection Date:	04/22/2005	
Violation Code:	6HV1605	
Violation:	NO DAILY TANK INSPECTION/LOG	
Violation Citation:	Failed to inspect and/or document daily HW tank system inspections.	
A	66265.195 ( c)	
Activity:	ACTIVE	
Permit Number:	109623	
Update Date:	11/02/2012	
Inspection Date:	04/22/2005	
Violation Code:	6HV1609	
Violation:	IMPROPER USE OF HW TANK SYSTEM	
Violation Citation:	Failed to remove unfit hazardous waste tank system from service.	
violation oration.	66265.196	
Activity:	ACTIVE	
UST:	_	
UST Name:	UNDERGROUND TANK 109623 T001	
Last Update:	2012-11-02 14:17:38	
Permit Number:	109623	
Tank Type:	SINGLE WALL	

Database(s)

EDR ID Number EPA ID Number

# CHEMTRONICS INC (Continued)

	1000234033
Additional Id:	1
Capacity Gallons:	75000
UST Contents:	
Other Content Info:	SEE FILE FOR CONTENTS
Reg Status:	EXEMPT
Remove Close Date:	Not reported
Year Installed:	1982-01-01 00:00:00
Pipe Type:	Not reported
Delivery System:	Not reported
Monitor Code:	90
UST Monitor Method:	NO MONITORING ALTERNATIVE SELECTED. VERIFY AND ENTER MONITORING
	ALTERNATIVE DURING INSPECTION.
UST Name:	UNDERGROUND TANK 109623 T002
Last Update:	2012-11-02 14:17:38
Permit Number:	109623
Tank Type:	SINGLE WALL
Additional Id:	2
Capacity Gallons:	9000
UST Contents:	Not reported
Other Content Info:	SEE FILE FOR CONTENTS
Reg Status:	EXEMPT
Remove Close Date:	Not reported
Year Installed:	1978-01-01 00:00:00
Pipe Type:	Not reported
Delivery System:	Not reported
Monitor Code:	24
UST Monitor Method:	VISUAL MONITORING: DAILY (MINIMUM) LOG OF INSPECTIONS
Name:	GKN AEROSPACE CHEM-TRONICS INC
Address:	1150 W BRADLEY AV
City,State,Zip:	EL CAJON, CA 92020
Permit Number:	109623
Business Type:	6HK49
EPA Id Number: APN:	CAD990845513
	387-110-47-00
Last HMMD Inspection:	12/03/2009
Facility Telephone:	619-448-2320
Permit Status:	OPEN
Permit Expiration:	01/31/2013
Date Last Updated:	11/02/2012
Facility Owner:	CHEM-TRONICS INC
Facility Mailing Address:	P O BOX 1604
Facility Mailing City:	EL CAJON
Facility Mailing State:	CA
Facility Mailing Zip:	92020-
UST Owner:	CHEM-TRONICS INC
Handle Regulated Hazmat:	Y
Own Or Operate UST:	Not reported
Subject To APSA:	Not reported
Generate Haz Waste:	Y
Treat Haz Waste:	Y
Generate Medical Waste:	Y
Generale medical waste:	T
Inventory Active Permits (not SQG	Medical):
Permit Number:	109623
Update Date:	11/02/2012
- F	

Database(s)

EDR ID Number EPA ID Number

# CHEMTRONICS INC (Continued)

-	MIRONICS INC (Continued)	
	Case Number:	98-56-6
	Name:	1-CHLORO-4-(TRIFLUOROMETHYL)-BENZENE
	Other Information:	OXSOL 100
	Material Waste:	Material
	Hazardous Categories 1:	ACUTE
	Hazardous Categories 2:	Not reported
	Permit Number:	109623
	Update Date:	11/02/2012
	Case Number:	Not reported
	Name:	50/50 BLEND SOLVENT (TOLUENE 50% ALCOHOL 50%)
	Other Information:	Not reported
	Material Waste:	Material
	Hazardous Categories 1:	FIRE
	Hazardous Categories 2:	ACUTE
	Permit Number:	109623
	Update Date:	11/02/2012
	Case Number:	98-56-6
	Name:	AC-824-ST-1A-0 MASKANT (80% OXSOL 100)
	Other Information:	Not reported
	Material Waste:	Material
	Hazardous Categories 1:	FIRE
	Hazardous Categories 2:	ACUTE
	Permit Number:	109623
	Update Date:	11/02/2012
	Case Number:	67-64-1
	Name:	ACETONE
	Other Information:	Not reported
	Material Waste:	Material
	Hazardous Categories 1:	FIRE
	Hazardous Categories 2:	ACUTE
	Permit Number:	109623
	Update Date:	11/02/2012
	Case Number:	74-86-2
	Name:	ACETYLENE GAS
	Other Information:	Not reported
	Material Waste:	Material
	Hazardous Categories 1:	
	Hazardous Categories 2:	PRESSURE RELEASE
	Permit Number:	109623
	Update Date:	11/02/2012
	Case Number:	Not reported
	Name:	ACID CLEANERS (CHEM BRITE)
	Other Information:	HF 10% & NITRIC 40%
	Material Waste:	Material
	Hazardous Categories 1:	ACUTE
	Hazardous Categories 2:	Not reported
	Permit Number:	109623
	Update Date:	11/02/2012
	Case Number:	MIXTURE
	Name:	ACRYLIC PAINTS- WATER BASED
	Other Information:	Not reported

Database(s)

EDR ID Number EPA ID Number

## CHEMTRONICS INC (Continued)

Material Waste:	Material
Hazardous Categories 1:	ACUTE
Hazardous Categories 2:	Not reported
Permit Number:	109623
Update Date:	11/02/2012
Case Number:	Not reported
Name:	ACTIVOL 1357 (SURFACTANT)
Other Information:	Not reported
Material Waste:	Material
Hazardous Categories 1:	ACUTE
Hazardous Categories 2:	Not reported
Permit Number:	109623
Update Date:	11/02/2012
Case Number:	1310-73-2
Name:	ALKALINE CLEANING SOLUTIONS N.O.S.
Other Information:	50% NAOH
Material Waste:	Material
Hazardous Categories 1:	ACUTE
Hazardous Categories 2:	Not reported
Permit Number:	109623
Update Date:	11/02/2012
Case Number:	1302-62-1
Name:	ALMANDITE GARNET
Other Information:	GARNET ABRASIVE SAND
Material Waste:	Material
Hazardous Categories 1:	CHRONIC
Hazardous Categories 2:	Not reported
Permit Number:	109623
Update Date:	11/02/2012
Case Number:	Not reported
Name:	ALMCO 2260D FINISHING COMPOUND (SURFACTANT)
Other Information:	Not reported
Material Waste:	Material
Hazardous Categories 1:	ACUTE
Hazardous Categories 2:	Not reported
Permit Number:	109623
Update Date:	11/02/2012
Case Number:	1344-28-1
Name:	ALUMINUM OXIDE, BLAST GRIT
Other Information:	Not reported
Material Waste:	Material
Hazardous Categories 1:	CHRONIC
Hazardous Categories 2:	Not reported
Permit Number:	109623
Update Date:	11/02/2012
Case Number:	MIXTURE
Name:	ARDOX 9814 FLUORESCENT DYE PENETRANT
Other Information:	Not reported
Material Waste:	Material
Hazardous Categories 1:	ACUTE
Hazardous Categories 2:	Not reported

Database(s)

EDR ID Number EPA ID Number

## CHEMTRONICS INC (Continued)

HE	MTRONICS INC (Continued)	·
	Permit Number:	109623
	Update Date:	11/02/2012
	Case Number:	MIXTURE
	Name:	ARDOX 9881 EMULSIFIER
	Other Information:	Not reported
	Material Waste:	Material
	Hazardous Categories 1:	ACUTE
	Hazardous Categories 2:	Not reported
	3	
	Permit Number:	109623
	Update Date:	11/02/2012
	Case Number:	MIXTURE
	Name:	ARDROX 9704 FLUORESCENT DYE PENETRANT
	Other Information:	Not reported
	Material Waste:	Material
	Hazardous Categories 1:	ACUTE
	Hazardous Categories 2:	Not reported
	Permit Number:	109623
	Update Date:	11/02/2012
	Case Number:	Not reported
	Name:	ARDROX TRACER TECH 9134D FLOURESCENT DYE PENETRANT
	Other Information:	Not reported
	Material Waste:	Material
	Hazardous Categories 1:	ACUTE
	Hazardous Categories 2:	Not reported
	Permit Number:	109623
	Update Date:	11/02/2012
	Case Number:	7440-37-1
	Name:	ARGON GAS, BULK
	Other Information:	Not reported
	Material Waste:	Material
	Hazardous Categories 1:	PRESSURE RELEASE
	Hazardous Categories 2:	ACUTE
	Permit Number:	109623
	Update Date:	11/02/2012
	Case Number:	7440-37-1
	Name:	ARGON GAS, CYLINDER
	Other Information:	Not reported
	Material Waste:	Material
	Hazardous Categories 1:	PRESSURE RELEASE
	Hazardous Categories 2:	Not reported
	Permit Number:	100622
	Update Date:	109623 11/02/2012
	Case Number:	Not reported
	Name:	ARGON, HELIUM, NITROGEN
	Other Information:	MIXED GASES, INERT (SPECIALTY WELDING GASES)
	Material Waste:	Material
	Hazardous Categories 1:	ACUTE
	Hazardous Categories 2:	Not reported
	-	
	Permit Number:	109623
	Update Date:	11/02/2012
	Case Number:	Not reported

Map ID Direction Distance Elevation Site MAP FINDINGS

EDR ID Number Database(s)

1000294639

**EPA ID Number** 

#### **CHEMTRONICS INC (Continued)**

Name: BLASOCUT 2000 CF MACHINE TOOL COOLANT Other Information: Not reported Material Waste: Material Hazardous Categories 1: ACUTE Hazardous Categories 2: Not reported 109623 Permit Number: Update Date: 11/02/2012 Case Number: 1305-62-0 Name: CALCIUM HYDROXIDE SOLUTION Other Information: Not reported Material Waste: Material Hazardous Categories 1: ACUTE Hazardous Categories 2: Not reported 109623 Permit Number: Update Date: 11/02/2012 Case Number: 124-38-9 Name: CARBON DIOXIDE CYLINDER Other Information: Not reported Material Waste: Material Hazardous Categories 1: PRESSURE RELEASE Hazardous Categories 2: Not reported Permit Number: 109623 Update Date: 11/02/2012 Case Number: Not reported Name: CAUSTIC ETCHANT Other Information: 25% NAOH, 25% NANO3 Material Waste: Material Hazardous Categories 1: ACUTE Hazardous Categories 2: Not reported Permit Number: 109623 Update Date: 11/02/2012 Case Number: 1310-73-2 CAUSTIC SODA LIQUID Name: Other Information: 50 % NAOH (AST & STEEL DRUM) Material Waste: Material REACTIVE Hazardous Categories 1: Hazardous Categories 2: ACUTE Permit Number: 109623 Update Date: 11/02/2012 Case Number: Not reported Name: CHROMIC ACID Other Information: ALODINE 1200 (CHEMICAL CONVERSION COATING) Material Waste: Material Hazardous Categories 1: CHRONIC Hazardous Categories 2: Not reported Permit Number: 109623 11/02/2012 Update Date: Case Number: Not reported Name: DASCOOL 2003A COOLANT WATER SOLUBLE OIL Other Information: Not reported Material Waste: Material

Database(s)

EDR ID Number EPA ID Number

# CHEMTRONICS INC (Continued)

Hazardous Categories 1:	ACUTE
Hazardous Categories 2:	Not reported
Permit Number:	109623
Update Date:	11/02/2012
Case Number:	Not reported
Name:	DEOXIDIZER SOLUTION
Other Information:	7% NITRIC, 5% FERRIC SULFATE
Material Waste:	Material
Hazardous Categories 1:	ACUTE
Hazardous Categories 2:	Not reported
Permit Number:	109623
Update Date:	11/02/2012
Case Number:	68476-34-6
Name:	DIESEL FUEL OIL
Other Information:	Not reported
Material Waste:	Material
Hazardous Categories 1:	FIRE
Hazardous Categories 2:	ACUTE
Permit Number:	109623
Update Date:	11/02/2012
Case Number:	5989-27-5
Name:	D-LIMONENE 90%
Other Information:	CITRUS STRIPPER/ CLEANER
Material Waste:	Material
Hazardous Categories 1:	ACUTE
Hazardous Categories 2:	Not reported
Permit Number:	109623
Update Date:	11/02/2012
Case Number:	Not reported
Name:	ENAMEL PAINTS
Other Information:	Not reported
Material Waste:	Material
Hazardous Categories 1:	FIRE
Hazardous Categories 2:	ACUTE
Permit Number:	109623
Update Date:	11/02/2012
Case Number:	Not reported
Name:	ETCHANTS, ACID TITANIUM
Other Information:	10 % NITRIC, 3% HF
Material Waste:	Material
Hazardous Categories 1:	ACUTE
Hazardous Categories 2:	Not reported
Permit Number:	109623
Update Date:	11/02/2012
Case Number:	Not reported
Name:	ETCHANTS, ACID, INCONEL
Other Information:	35% HCL, 1% HF, 1% CR, 1% NI
Material Waste:	Material
Hazardous Categories 1:	ACUTE
Hazardous Categories 2:	Not reported

Database(s)

EDR ID Number EPA ID Number

#### CHEMTRONICS INC (Continued)

Permit Number: 109623 11/02/2012 Update Date: Case Number: 107-21-1 Name: ETHYLENE GLYCOL Other Information: ANTIFREEZE Material Waste: Material Hazardous Categories 1: ACUTE Hazardous Categories 2: Not reported Permit Number: 109623 Update Date: 11/02/2012 MXTURE Case Number: EXXON MOBILE DTE LUBRICATION OILS Name: Other Information: Not reported Material Waste: Material Hazardous Categories 1: FIRE Hazardous Categories 2: Not reported Permit Number: 109623 11/02/2012 Update Date: MIXTURE Case Number: EXXON MOBILE VACTRA OILS 1,2,3,4 Name: Other Information: Not reported Material Waste: Material Hazardous Categories 1: FIRE Hazardous Categories 2: Not reported Permit Number: 109623 Update Date: 11/02/2012 7705-08-0 Case Number: FERRIC CHLORIDE Name: Other Information: Not reported Material Waste: Material Hazardous Categories 1: ACUTE Hazardous Categories 2: Not reported Permit Number: 109623 Update Date: 11/02/2012 Case Number: Not reported FERRI-FLOC Name: Other Information: Not reported Material Waste: Material Hazardous Categories 1: ACUTE Hazardous Categories 2: Not reported Permit Number: 109623 Update Date: 11/02/2012 Case Number: 65997-17-3 Name: GLASS IMPACT BEADS Other Information: SODA-LIME GLASS Material Waste: Material Hazardous Categories 1: CHRONIC Hazardous Categories 2: Not reported Permit Number: 109623 Update Date: 11/02/2012 Case Number: 8002-05-9

EDR ID Number Database(s)

EPA ID Number

1000294639

## **CHEMTRONICS INC (Continued)**

Name:

HEAVY PETROLEUM LUBRICATING OILS, VARIOUS

Name:	HEAVY PETROLEUM LUBRICATING OILS, VARIOUS
Other Information:	Not reported
Material Waste:	Material
Hazardous Categories 1:	ACUTE
Hazardous Categories 2:	Not reported
Permit Number:	109623
Update Date:	11/02/2012
Case Number:	7727-37-9
Name:	HELIUM GAS-BULK
Other Information:	Not reported
Material Waste:	Material
Hazardous Categories 1:	PRESSURE RELEASE
Hazardous Categories 2:	ACUTE
Permit Number:	109623
Update Date:	11/02/2012
Case Number:	Not reported
Name:	HIGH PRESSURE AIR, SPECIAL GRADES
Other Information:	Not reported
Material Waste:	Material
Hazardous Categories 1:	PRESSURE RELEASE
Hazardous Categories 2:	Not reported
Permit Number:	109623
Update Date:	11/02/2012
Case Number:	Not reported
Name:	HONING OIL
Other Information:	Not reported
Material Waste:	Material
Hazardous Categories 1:	FIRE
Hazardous Categories 2:	ACUTE
Permit Number:	109623
Update Date:	11/02/2012
Case Number:	7647-01-0
Name:	HYDROCHLORIC ACID 35% (MURIATIC ACID)
Other Information:	Not reported
Material Waste:	Material
Hazardous Categories 1:	REACTIVE
Hazardous Categories 2:	ACUTE
Permit Number:	109623
Update Date:	11/02/2012
Case Number:	7664-39-3
Name:	HYDROFLUORIC ACID 49%
Other Information:	Not reported
Material Waste:	Material
Hazardous Categories 1:	REACTIVE
Hazardous Categories 2:	ACUTE
Permit Number:	109623
Update Date:	11/02/2012
Case Number:	1333-74-0
Name:	HYDROGEN GAS
Other Information:	Not reported
Material Waste:	Material

Database(s)

EDR ID Number EPA ID Number

## CHEMTRONICS INC (Continued)

Hazardous Categories 1:	FIRE
Hazardous Categories 2:	PRESSURE RELEASE
Permit Number:	109623
Update Date:	11/02/2012
Case Number:	64742-65-0
Name:	HYDROTEX AIR COMPRESSOR OIL
Other Information:	Not reported
Material Waste:	Material
Hazardous Categories 1:	FIRE
Hazardous Categories 2:	ACUTE
Permit Number:	109623
Update Date:	11/02/2012
Case Number:	67-63-0
Name:	ISOPROPYL ALCOHOL, ANHYDROUS
Other Information:	Not reported
Material Waste:	Material
Hazardous Categories 1:	FIRE
Hazardous Categories 2:	ACUTE
Permit Number:	109623
Update Date:	11/02/2012
Case Number:	8008-20-6
Name:	KEROSENE
Other Information:	Not reported
Material Waste:	Material
Hazardous Categories 1:	FIRE
Hazardous Categories 2:	ACUTE
Permit Number:	109623
Update Date:	11/02/2012
Case Number:	Not reported
Name:	LPS GREASELESS LUBRICANTS
Other Information:	Not reported
Material Waste:	Material
Hazardous Categories 1:	FIRE
Hazardous Categories 2:	ACUTE
Permit Number:	109623
Update Date:	11/02/2012
Case Number:	Not reported
Name:	METEX M629 SALT
Other Information:	Not reported
Material Waste:	Material
Hazardous Categories 1:	ACUTE
Hazardous Categories 2:	Not reported
Permit Number:	109623
Update Date:	11/02/2012
Case Number:	7697-37-2
Name:	NITRIC ACID 67%
Other Information:	Not reported
Material Waste:	Material
Hazardous Categories 1:	REACTIVE
Hazardous Categories 2:	ACUTE

Database(s)

EDR ID Number EPA ID Number

#### CHEMTRONICS INC (Continued)

Permit Number: 109623 11/02/2012 Update Date: Case Number: 7727-37-9 Name: NITROGEN GAS Other Information: Not reported Material Waste: Material PRESSURE RELEASE Hazardous Categories 1: Hazardous Categories 2: ACUTE Permit Number: 109623 11/02/2012 Update Date: Case Number: 14808-60-7 NOVACITE 200 Name: Other Information: SILICA POWDER Material Waste: Material CHRONIC Hazardous Categories 1: Hazardous Categories 2: Not reported Permit Number: 109623 11/02/2012 Update Date: Case Number: Not reported OIL - BASE Name: Other Information: CRODA FLUID PRESERVATIVE OIL Material Waste: Material Hazardous Categories 1: ACUTE Hazardous Categories 2: Not reported Permit Number: 109623 Update Date: 11/02/2012 7782-44-7 Case Number: OXYGEN, GAS Name: Other Information: Not reported Material Waste: Material Hazardous Categories 1: REACTIVE Hazardous Categories 2: PRESSURE RELEASE Permit Number: 109623 Update Date: 11/02/2012 Case Number: Not reported PHOTO-FIXER, DEVELOPER, CLEANER Name: Other Information: Not reported Material Waste: Material Hazardous Categories 1: ACUTE Hazardous Categories 2: Not reported Permit Number: 109623 Update Date: 11/02/2012 7447-40-7 Case Number: Name: POTASSIUM CHLORIDE Other Information: Not reported Material Waste: Material Hazardous Categories 1: ACUTE Hazardous Categories 2: Not reported Permit Number: 109623 Update Date: 11/02/2012 Case Number: 16919-27-0

Database(s)

EDR ID Number EPA ID Number

#### CHEMTRONICS INC (Continued)

Name: POTASSIUM TITANIUM HEXAFLUORIDE Other Information: Not reported Material Waste: Material Hazardous Categories 1: ACUTE Hazardous Categories 2: Not reported 109623 Permit Number: Update Date: 11/02/2012 Case Number: 74-98-6 Name: PROPANE Other Information: Not reported Material Waste: Material Hazardous Categories 1: FIRE Hazardous Categories 2: PRESSURE RELEASE Permit Number: 109623 Update Date: 11/02/2012 Case Number: 6381-59-5 Name: ROCHELLE SALTS Other Information: Not reported Material Waste: Material Hazardous Categories 1: ACUTE Hazardous Categories 2: Not reported Permit Number: 109623 Update Date: 11/02/2012 Case Number: 497-19-8 Name: SODIUM CARBONATE (SODA ASH) Other Information: Not reported Material Waste: Material Hazardous Categories 1: ACUTE Hazardous Categories 2: Not reported Permit Number: 109623 11/02/2012 Update Date: Case Number: 7631-99-4 Name: SODIUM NITRATE Other Information: Not reported Material Waste: Material Hazardous Categories 1: ACUTE Hazardous Categories 2: Not reported Permit Number: 109623 Update Date: 11/02/2012 Case Number: 7664-93-9 SULFURIC ACID Name: Other Information: Not reported Material Waste: Material Hazardous Categories 1: REACTIVE Hazardous Categories 2: ACUTE Permit Number: 109623 11/02/2012 Update Date: Case Number: 108-88-3 TOLUENE Name: Other Information: Not reported Material Waste: Material

Database(s)

EDR ID Number EPA ID Number

# CHEMTRONICS INC (Continued)

Hazardous Categories 1:	FIRE
Hazardous Categories 2:	ACUTE
Permit Number:	109623
Update Date:	11/02/2012
Case Number:	MIXTURE
Name:	TRIM MICROSOL 585XT, MACHINE TOOL COLLANT
Other Information:	Not reported
Material Waste:	Material
Hazardous Categories 1:	ACUTE
Hazardous Categories 2:	Not reported
Permit Number:	109623
Update Date:	11/02/2012
Case Number:	Not reported
Name:	TURCO 4215 NC-LT ALKALINE CLEANER
Other Information:	Not reported
Material Waste:	Material
Hazardous Categories 1:	ACUTE
Hazardous Categories 2:	Not reported
Permit Number:	109623
Update Date:	11/02/2012
Case Number:	Not reported
Name:	TURCO LIQUID SMUT-GO
Other Information:	Not reported
Material Waste:	Material
Hazardous Categories 1:	ACUTE
Hazardous Categories 2:	Not reported
Permit Number:	109623
Update Date:	11/02/2012
Case Number:	Not reported
Name:	TURCO T-4181
Other Information:	Not reported
Material Waste:	Material
Hazardous Categories 1:	ACUTE
Hazardous Categories 2:	Not reported
Permit Number:	109623
Update Date:	11/02/2012
Case Number:	Not reported
Name:	VACUUM OILS (PETROLEUM BASE)
Other Information:	Not reported
Material Waste:	Material
Hazardous Categories 1:	FIRE
Hazardous Categories 2:	ACUTE
Permit Number:	109623
Update Date:	11/02/2012
Case Number:	Not reported
Name:	VITRO KLENE (SODIUM HYDROXIDE SOLUTION)
Other Information:	Not reported
Material Waste:	Material
Hazardous Categories 1:	ACUTE
Hazardous Categories 2:	Not reported

Database(s)

EDR ID Number EPA ID Number

1000294639

#### CHEMTRONICS INC (Continued)

Permit Number: 109623 11/02/2012 Update Date: Not reported Case Number: Name: VITRO-KLENE Other Information: Not reported Material Waste: Material Hazardous Categories 1: ACUTE Hazardous Categories 2: Not reported Permit Number: 109623 11/02/2012 Update Date: Case Number: Not reported WASTE 131 AQUEOUS SOL'N W/REACTIVE ANION Name: Other Information: METAL PLASMA DUST W/H2O Material Waste: Waste Hazardous Categories 1: Not reported Hazardous Categories 2: Not reported Permit Number: 109623 11/02/2012 Update Date: Case Number: Not reported Name: WASTE 135 UNSPECIFIED AQUEOUS SOL'N Other Information: AQUEOUS PARTS WASHERS (134) Material Waste: Waste Hazardous Categories 1: Not reported Not reported Hazardous Categories 2: Permit Number: 109623 Update Date: 11/02/2012 Case Number: Not reported WASTE 141 OFF-SPEC, AGED, SURPL INORGANICS Name: Other Information: ARDROX PENETRANT Material Waste: Waste Hazardous Categories 1: Not reported Hazardous Categories 2: Not reported Permit Number: 109623 Update Date: 11/02/2012 Case Number: Not reported WASTE 141 OFF-SPEC, AGED, SURPL INORGANICS Name: Other Information: SERMETEL W/CR Material Waste: Waste Hazardous Categories 1: Not reported Hazardous Categories 2: Not reported Permit Number: 109623 Update Date: 11/02/2012 Case Number: Not reported Name: WASTE 181 INORGANIC SOLID WASTE (OTHER) Other Information: PAINT BOOTH FILTERS Material Waste: Waste Hazardous Categories 1: Not reported Hazardous Categories 2: Not reported Permit Number: 109623 Update Date: 11/02/2012

Case Number:

Database(s) EPA

EDR ID Number EPA ID Number

# CHEMTRONICS INC (Continued)

EMIRONICS INC (Continued)	
Name:	WASTE 181 INORGANIC SOLID WASTE (OTHER)
Other Information:	TI FILTERCAKE(F006)
Material Waste:	Waste
Hazardous Categories 1:	Not reported
6	•
Hazardous Categories 2:	Not reported
De meit Nivmeh em	100000
Permit Number:	109623
Update Date:	11/02/2012
Case Number:	Not reported
Name:	WASTE 181 INORGANIC SOLID WASTE (OTHER) ABSORBANTS
Other Information:	ABSORBANTS AND DEBRIS W/ACID, D002
Material Waste:	Waste
Hazardous Categories 1:	Not reported
Hazardous Categories 2:	Not reported
5	'
Permit Number:	109623
Update Date:	11/02/2012
Case Number:	Not reported
	•
Name:	WASTE 181 INORGANIC SOLID WASTE (OTHER) DUSTS
Other Information:	DUSTS & SANS W/METALS, D007
Material Waste:	Waste
Hazardous Categories 1:	Not reported
Hazardous Categories 2:	Not reported
Permit Number:	109623
Update Date:	11/02/2012
Case Number:	Not reported
Name:	WASTE 181 INORGANIC SOLID WASTE (OTHER) NON-RCRA
Other Information:	NON-RCRA DUST AND DEBRIS
Material Waste:	Waste
Hazardous Categories 1:	Not reported
Hazardous Categories 2:	Not reported
Permit Number:	109623
Update Date:	11/02/2012
Case Number:	Not reported
Name:	WASTE 221 WASTE OIL & MIXED OIL
Other Information:	COOLANT
Material Waste:	Waste
Hazardous Categories 1:	Not reported
Hazardous Categories 2:	· · · ·
Tiazardous Calegories 2.	Not reported
Permit Number:	109623
	11/02/2012
Update Date:	
Case Number:	
Name:	WASTE 222 OIL/WATER SEPARATION SLUDGE
Other Information:	SUMP SLUDGE & OILY MOP WATER
Material Waste:	Waste
Hazardous Categories 1:	Not reported
Hazardous Categories 2:	Not reported
	100000
Permit Number:	109623
Update Date:	11/02/2012
Case Number:	Not reported
Name:	WASTE 291 LATEX WASTE
Other Information:	SI CHALK
Material Waste:	Waste

Database(s)

EDR ID Number EPA ID Number

# CHEMTRONICS INC (Continued)

Hazardous Categories 1:	Not reported
Hazardous Categories 2:	Not reported
Permit Number:	109623
Update Date:	11/02/2012
Case Number:	Not reported
Name:	WASTE 331 OFF-SPEC,AGED,SURPLUS ORGANICS
Other Information:	(LAB PACK)
Material Waste:	Waste
Hazardous Categories 1:	Not reported
Hazardous Categories 2:	Not reported
Permit Number:	109623
Update Date:	11/02/2012
Case Number:	Not reported
Name:	WASTE 331 OFF-SPEC,AGED,SURPLUS ORGANICS
Other Information:	PAINT WASTE (D001, D007)
Material Waste:	Waste
Hazardous Categories 1:	Not reported
Hazardous Categories 2:	Not reported
Permit Number:	109623
Update Date:	11/02/2012
Case Number:	Not reported
Name:	WASTE 331 OFF-SPEC,AGED,SURPLUS ORGANICS (OTHER)
Other Information:	AEROSOLS
Material Waste:	Waste
Hazardous Categories 1:	Not reported
Hazardous Categories 2:	Not reported
Permit Number:	109623
Update Date:	11/02/2012
Case Number:	Not reported
Name:	WASTE 341 ORGANIC LIQUIDS W/HALOGENS
Other Information:	MASKANT WASTE (D001)
Material Waste:	Waste
Hazardous Categories 1:	Not reported
Hazardous Categories 2:	Not reported
Permit Number:	109623
Update Date:	11/02/2012
Case Number:	Not reported
Name:	WASTE 352 ORGANIC SOLIDS (OTHER)
Other Information:	PAINT DEBRIS W/PB & CR
Material Waste:	Waste
Hazardous Categories 1:	Not reported
Hazardous Categories 2:	Not reported
Permit Number:	109623
Update Date:	11/02/2012
Case Number:	Not reported
Name:	WASTE 444 USED BATTERIES
Other Information:	LEAD ACID BATTERIES
Material Waste:	Waste
Hazardous Categories 1:	Not reported
Hazardous Categories 2:	Not reported

Database(s)

EDR ID Number EPA ID Number

1000294639

#### CHEMTRONICS INC (Continued)

Permit Number: 109623 11/02/2012 Update Date: Not reported Case Number: Name: WASTE 491 UNSPECIFIED SLUDGE WASTE Other Information: MACHINE SUMP SLUDGE Material Waste: Waste Hazardous Categories 1: Not reported Hazardous Categories 2: Not reported Permit Number: 109623 11/02/2012 Update Date: Case Number: Not reported WASTE 541 PHOTOCHEM/PHOTOPROC WASTE Name: Other Information: X-RAY/PHOTOPROCESSING/FLM ON SITE RECYCLE Material Waste: Waste Hazardous Categories 1: Not reported Hazardous Categories 2: Not reported Permit Number: 109623 11/02/2012 Update Date: Case Number: Not reported WASTE 791 LIQUIDS WITH PH <OR= 2 Name: Other Information: UNIT 2, CA, BLDG 2 Material Waste: Waste Hazardous Categories 1: Not reported Hazardous Categories 2: Not reported Permit Number: 109623 Update Date: 11/02/2012 Case Number: Not reported WASTE 791 LIQUIDS WITH PH <OR= 2 Name: Other Information: UNIT 3, CA, BLDG 6 Material Waste: Waste Hazardous Categories 1: Not reported Hazardous Categories 2: Not reported Permit Number: 109623 Update Date: 11/02/2012 Case Number: Not reported WASTE 792 LIQUIDS W/PH <OR= 2 W/METALS Name: Other Information: INOR., LIQ.CORR.ACID Material Waste: Waste Hazardous Categories 1: Not reported Not reported Hazardous Categories 2: Permit Number: 109623 Update Date: 11/02/2012 Case Number: Not reported WASTE 792 LIQUIDS W/PH <OR= 2 W/METALS Name: Other Information: PBR, UNIT 1 (D002, D007) Material Waste: Waste Hazardous Categories 1: Not reported Hazardous Categories 2: Not reported Permit Number: 109623 Update Date: 11/02/2012 Case Number: Not reported

Database(s)

EDR ID Number EPA ID Number

1000294639

#### CHEMTRONICS INC (Continued)

Name: WASTE 888 USED OIL FILTERS Other Information: Not reported Material Waste: Waste Hazardous Categories 1: Not reported Hazardous Categories 2: Not reported 109623 Permit Number: Update Date: 11/02/2012 Case Number: Not reported Name: WASTE 902 INFECTIOUS WASTE, SHARPS Other Information: ONSITE MED CARE, SHARPS, M. 1 BACK Material Waste: Waste Hazardous Categories 1: Not reported Hazardous Categories 2: Not reported Permit Number: 109623 Update Date: 11/02/2012 Case Number: 1330-20-7 Name: **XYLENE** Other Information: Not reported Material Waste: Material Hazardous Categories 1: FIRE Hazardous Categories 2: ACUTE Permit Number: 109623 Update Date: 11/02/2012 Case Number: Not reported Name: ZIRBLAST CERAMIC MEDIA (ZIRCON SILICON DIOXIDE) Other Information: Not reported Material Waste: Material Hazardous Categories 1: CHRONIC Hazardous Categories 2: Not reported Violations Active Permits: Permit Number: 109623 Update Date: 11/02/2012 Inspection Date: 12/14/2004 Violation Code: 6HV0207 FIRE/EXPLOSION/RELEASE NOT MINIMIZED Violation: Facility not maintained &/operated to minimize possibility of fire, Violation Citation: explosion or release. CCR 66265.31 Activity: ACTIVE 109623 Permit Number: Update Date: 11/02/2012 12/14/2004 Inspection Date: Violation Code: 6HV0301 HAZWASTE: UNAUTHORIZED DISPOSAL Violation: Disposal or causing the disposal of hazardous waste to an unauthorized Violation Citation: point (ground, storm drain, sewer system, trash, or air). HSC 25189.5(a) or 25189(d) Activity: ACTIVE Permit Number: 109623 Update Date: 11/02/2012 Inspection Date: 12/14/2004 Violation Code: 6HV0401

EDR ID Number Database(s) EPA ID Number

# CHEMTRONICS INC (Continued)

WIRONICS INC (Continued)	I
Violation: Violation Citation:	TRAINING RECORDS UNAVAILABLE Personnel training records are not maintained to document compliance with requirements for current and former employees. CCR 66265.16(d)&(e)
Activity:	ACTIVE
Permit Number:	109623
Update Date:	11/02/2012
Inspection Date:	07/15/2003
Violation Code:	6HV0209
Violation:	WASTE ONSITE >90/180/270 DAYS
Violation Citation:	Hazardous waste is stored in excess of allowable time period (90 days) without a State permit or written variance. CCR 25201(a) & 66262.34(a)&( c)
Activity:	ACTIVE
Permit Number:	109623
Update Date:	11/02/2012
Inspection Date:	07/15/2003
Violation Code:	6HV1601
Violation:	HAZWASTE TANKS W/O P.E. ASSESSMENT
Violation Citation:	Failed to obtain a P.E. assessment for hazardous waste tank system.
Activity:	66265.191(a) or 66265.192(a) ACTIVE
Permit Number:	109623
Update Date:	11/02/2012
Inspection Date:	07/15/2003
Violation Code:	6HV1605
Violation:	NO DAILY TANK INSPECTION/LOG
Violation Citation:	Failed to inspect and/or document daily HW tank system inspections.
	66265.195 ( c)
Activity:	ACTIVE
Permit Number:	109623
Update Date:	11/02/2012
Inspection Date:	07/15/2003
Violation Code:	6HV0202
Violation:	WASTE CONTAINER W/O LABELS
Violation Citation:	Hazardous waste containers &/or tanks are missing labels, accumulation
	date and/or are improperly labeled. CCR 66262.34(a)(2);
Activity:	66262.34(a)(3) & 66262.34(f) ACTIVE
-	400000
Permit Number:	109623
Update Date: Inspection Date:	11/02/2012
Violation Code:	07/15/2003 6HV0210
Violation:	DID NOT CLEAN SPILL TO FLOOR
Violation Citation:	Failure to clean up hazardous waste off of floor surface. 66262.10b
Activity:	ACTIVE
Permit Number:	109623
Update Date:	11/02/2012
Inspection Date:	07/15/2003
Violation Code:	6HV0216
Violation:	HAZMATS WITHOUT PROPER LABELS

EDR ID Number Database(s) EPA ID Number

#### **CHEMTRONICS INC (Continued)** 1000294639 Violation Citation: Hazardous materials have not been adequately labeled within 10 days & are now declared hazardous waste. HSC 25124(b)(3)(A) & 66262.34(f) ACTIVE Activity: Permit Number: 109623 Update Date: 11/02/2012 Inspection Date: 07/15/2003 Violation Code: 6HV0304 WASTE DETERMINATION NOT MADE Violation: Violation Citation: Generator of a waste has not determined if that waste is a hazardous waste as defined by law. CCR 66262.11 & 66260.200( c) Activity: ACTIVE Permit Number: 109623 Update Date: 11/02/2012 Inspection Date: 07/15/2003 Violation Code: 6HV2660 EMPL NOT TRAINED IN OPS PROC. FOR DUTIES Violation: Violation Citation: Owner/operator of a stationary source failed to ensure that each employee presently operating a process/newly assigned to a covered process was trained or tested competent in the operating procedures pertaining to their duties. 2755.4(a) Activity: ACTIVE Permit Number: 109623 Update Date: 11/02/2012 Inspection Date: 07/15/2003 Violation Code: 6HV2665 QUIPMENT MAINT. EMPLOYEES NOT TRAINED Violation: Violation Citation: Owner/operator of a stationary source failed to train each employee involved in maintaining the ongoing mechanical integrity of the process. 2755.5(b) Activity: ACTIVE Permit Number: 109623 11/02/2012 Update Date: Inspection Date: 07/15/2003 Violation Code: 6HV2668 DID NOT COMPLY W/AUDIT REQUIREMENTS Violation: Violation Citation: Owner/operator of a stationary source failed to meet compliance audit requirements. 2755.6 ACTIVE Activity: Permit Number: 109623 Update Date: 11/02/2012 Inspection Date: 07/15/2003 Violation Code: 6HV0293 Violation: TANK MGMT STANDARDS NOT MET Violation Citation: TIERED PERMITTING:ALL UNITS-Generator does not meet management standards. Activity: ACTIVE Permit Number: 109623 Update Date: 11/02/2012 Inspection Date: 07/15/2003 Violation Code: 6HV1563 Violation: NO 2ND. CONTAINMT: TANKS/CONTAINERS

EDR ID Number Database(s) EPA ID Number

CHEMTRONICS INC (Continued)	1000294639
Violation Citation:	TIERED PERMITTING-CA & PBR UNITS: The generator does not have secondary containment for treatment in containers and tanks (due by 1/24/98).
Activity:	ACTIVE
Permit Number:	109623
Update Date:	11/02/2012
Inspection Date:	07/15/2003
Violation Code:	6HV0194
Violation:	INADEQUATE SOURCE REDUCT REVIEW
Violation Citation:	SOURCE REDUCTION: Source Reduction Evaluation Review and Plan failed
	to contain, at a minimum, of the following five required elements:
	certification, amounts of wastes generated, process description, block
	diagrams, and implementation schedule.
Activity:	ACTIVE
Permit Number:	109623
Update Date:	11/02/2012
Inspection Date:	07/10/2007
Violation Code:	6HV1609
Violation:	IMPROPER USE OF HW TANK SYSTEM
Violation Citation:	Failed to remove unfit hazardous waste tank system from service.
	66265.196
Activity:	ACTIVE
Permit Number:	109623
Update Date:	11/02/2012
Inspection Date:	07/10/2007
Violation Code:	6HV0138
Violation:	NO TSDF SIGNED MANIFEST ONSITE
Violation Citation:	Generator has not maintained the required signed copy of the hazardous
	waste manifest from the TSD facility on site for review. CCR
	66262.40(a)
Activity:	ACTIVE
Permit Number:	109623
Update Date:	11/02/2012
Inspection Date:	12/03/2009
Violation Code:	6HV3102
Violation:	OPER. PERMIT NOT CURRENT/ONSITE
Violation Citation:	Current Operating Permit not available at facility. 25284(a),
	25286(a); 2712(i); 68.1003
Activity:	ACTIVE
Permit Number:	109623
Update Date:	11/02/2012
Inspection Date:	07/10/2007
Violation Code:	6HV0201
Violation:	WASTE CONTAINER NOT CLOSED
Violation Citation:	Hazardous waste containers are not kept closed while in storage. CCR
	66265.173(a)
Activity:	ACTIVE
Permit Number:	109623
Update Date:	11/02/2012
Inspection Date:	07/10/2007
Violation Code:	6HV0202
Violation:	WASTE CONTAINER W/O LABELS

EDR ID Number Database(s) EPA ID Number

# CHEMTRONICS INC (Continued)

EMIRONICS INC (Continued)	10
Violation Citation:	Hazardous waste containers &/or tanks are missing labels, accumulation date and/or are improperly labeled. CCR 66262.34(a)(2); 66262.34(a)(3) & 66262.34(f)
Activity:	ACTIVE
Permit Number:	109623
Update Date:	11/02/2012
Inspection Date:	07/10/2007
Violation Code:	6HV1602
Violation:	P.E. ASSESSMENT REPORT NOT COMPLETE
Violation Citation:	Failed to provide adequate P.E. Assessment report for a HW tank system. 66265.191(g) or 66265.192(k)
Activity:	ACTIVE
Permit Number:	109623
Update Date:	11/02/2012
Inspection Date:	07/10/2007
Violation Code:	6HV1603
Violation:	NO 2ND CONTAINMENT FOR HW TANK
Violation Citation:	Failed to provide proper secondary containment and/or leak detection for Hazardous waste tank system. 66265.193(a)
Activity:	ACTIVE
Permit Number:	109623
Update Date:	11/02/2012
Inspection Date:	07/10/2007
Violation Code:	6HV1604
Violation:	2ND. CONTAINMENT NOT KEPT EMPTY
Violation Citation:	Secondary containment not kept empty. 66265.196(b)(c), 66265.194( c)
Activity:	ACTIVE
Permit Number:	109623
Update Date:	11/02/2012
Inspection Date:	07/10/2007
Violation Code:	6HV1605
Violation:	NO DAILY TANK INSPECTION/LOG
Violation Citation:	Failed to inspect and/or document daily HW tank system inspections. 66265.195 ( c)
Activity:	ACTIVE
Permit Number:	109623
Update Date:	11/02/2012
Inspection Date:	10/14/2009
Violation Code:	6HV1711
Violation:	INADEQ./NO ONSITE UNIT INSPECTION SCHED.
Violation Citation:	Inadequate or no onsite written inspection schedule for containers,
	tanks, & equipment (must include inspections for safety equipment, emergency & security devices, specify problems checked for, and
	frequency of inspections). {For containers-CE: 25201.5(d)(4)&(5); CEL:
	25201.14(c)(1); CA: 25200.3(c)(5); PBR: 67450.3(c)(8)(B) &
	67450.3(c)(9)(A) & (D); 66265.15} (For tanks, also 66265.195)
Activity:	ACTIVE
Permit Number:	109623
Update Date:	11/02/2012
Inspection Date:	10/14/2009
Violation Code:	6HV1712

EDR ID Number Database(s) EPA ID Number

#### **CHEMTRONICS INC (Continued)** 1000294639 Violation: INADEQ./NO RECORDS OF UNIT INSPECTIONS Violation Citation: Inadequate or no onsite records/logs of inspections conducted (must include dates, times, name of inspector, observations, and specifics of any needed repairs or corrective actions). (3 years for CE and PBR units, 5 years for CA). {CE: 25201.5(d)(4)&(5), 25201.14(c)(1); CA: 25200.3(c)(5)&(7); PBR: 67450.3(c)(8) & (9)(A) & (D), 66265.73(a)&(b)(1); 66265.15(b) & (d)} Activity: ACTIVE Permit Number: 109623 Update Date: 11/02/2012 Inspection Date: 10/14/2009 Violation Code: 6HV1752 TREATMENT UNIT NOT PROPERLY MARKED Violation: Violation Citation: Exterior of treatment unit was not permanently marked with facility ID number, an individual serial number, and name of the owner/operator. {67450.3(c)(7)} Activity: ACTIVE Permit Number: 109623 Update Date: 11/02/2012 Inspection Date: 05/31/2007 Violation Code: 6HV1741 Violation: SECONDARY CONTAINMENT INADEQ/ABSENT Violation Citation: Proper secondary containment is not provided or is not: compatible with stored waste, free of cracks & leaks, protecting containers from contact with accumulated liquid, capable of containing a 24 hour/25 year storm precipitation plus 10% volume of all containers, or 100% largest container volume, whichever is greater. {Containers: 66264.175(a)&(b) for CA: 25200.3( c)(4) for PBR: 67450.3( c)(9)} {Tank systems: 66265.193 and .194} Activity: ACTIVE Permit Number: 109623 11/02/2012 Update Date: Inspection Date: 05/31/2007 Violation Code: 6HV1742 Violation: NO PE WRITTEN ASSESSMENT OBTAINED Violation Citation: Facility has not obtained a written statement/assessment signed by an independent, California registered professional engineer (PE) certifying that tank system and secondary containment for tanks or containers meet all the design requirements of Title 22 CCR. For the CA tier, treatment in "containers" does not require a written statement signed by a PE for the containment area. {66264.175(c); & 66265.190 through 66265.202; PBR: 67450.3(c)(9) & (12); For CA 25200.3( c)(4)} ACTIVE Activity: Permit Number: 109623 11/02/2012 Update Date: Inspection Date: 05/31/2007 Violation Code: 6HV1756 WRITTEN ANALYSIS PLAN INADEQUATE/ABSENT Violation: Violation Citation: Written waste analysis plan does not exist or is inadequate in specifying parameters of analysis, testing methods, frequency of analysis and sampling methods used to obtain representative samples. {66265.13(b) & 67450.3(c)(9)(A)}

Database(s)

EDR ID Number EPA ID Number

# CHEMTRONICS INC (Continued)

		10
Activity:	ACTIVE	
Permit Number: Update Date: Inspection Date: Violation Code: Violation: Violation Citation:	109623 11/02/2012 05/31/2007 6HV1601 HAZWASTE TANKS W/O P.E. ASSESSMENT Failed to obtain a P.E. assessment for hazardous waste tank system.	
Activity:	66265.191(a) or 66265.192(a) ACTIVE	
Permit Number: Update Date: Inspection Date: Violation Code: Violation: Violation Citation:	109623 11/02/2012 05/31/2007 6HV1712 INADEQ./NO RECORDS OF UNIT INSPECTIONS Inadequate or no onsite records/logs of inspections conducted (must include dates, times, name of inspector, observations, and specifics of any needed repairs or corrective actions). (3 years for CE and PBR units, 5 years for CA). {CE: 25201.5(d)(4)&(5), 25201.14(c)(1); CA: 25200.3(c)(5)&(7); PBR: 67450.3(c)(8) & (9)(A) & (D), 66265.73(a)&(b)(1); 66265.15(b) & (d)}	
Activity:	ACTIVE	
Permit Number: Update Date: Inspection Date: Violation Code: Violation: Violation Citation:	109623 11/02/2012 05/31/2007 6HV1716 INADEQ/NO WRITTEN UNIT OPERATING INSTR. Inadequate or no written operating instructions for treatment unit (must include for every unit: how to operate unit, how to perform waste treatment, and how to manage residuals AND records of the date volumes, and types of wastes treated). Records must be kept 3 years for CE; 5 years for CA; or until closure for PBR unit. {CE: 25201.5(d)(3)&(5); CEL: 25201.14(c)(1); CA: 25200.3(c)(6) & (7); PBR: 67450.3(c)(9)(D) and 66265.73(a) & (b)(1)}	s,
Activity:	ACTIVE	
Permit Number: Update Date: Inspection Date: Violation Code: Violation: Violation Citation: Activity:	109623 11/02/2012 10/14/2009 6HV1602 P.E. ASSESSMENT REPORT NOT COMPLETE Failed to provide adequate P.E. Assessment report for a HW tank system. 66265.191(g) or 66265.192(k) ACTIVE	
Permit Number: Update Date: Inspection Date: Violation Code: Violation: Violation Citation: Activity:	109623 11/02/2012 10/14/2009 6HV1603 NO 2ND CONTAINMENT FOR HW TANK Failed to provide proper secondary containment and/or leak detection for Hazardous waste tank system. 66265.193(a) ACTIVE	
Permit Number:	109623	

Database(s) EPA

EDR ID Number EPA ID Number

## CHEMTRONICS INC (Continued)

MTRONICS INC (Continued)	10
Update Date:	11/02/2012
Inspection Date:	10/14/2009
Violation Code:	6HV1605
Violation:	NO DAILY TANK INSPECTION/LOG
Violation Citation:	Failed to inspect and/or document daily HW tank system inspections. 66265.195 ( c)
Activity:	ACTIVE
Permit Number:	109623
Update Date:	11/02/2012
Inspection Date:	10/14/2009
Violation Code:	6HV0138
Violation:	NO TSDF SIGNED MANIFEST ONSITE
Violation Citation:	Generator has not maintained the required signed copy of the hazardous waste manifest from the TSD facility on site for review. CCR 66262.40(a)
Activity:	ACTIVE
Permit Number:	109623
Update Date:	11/02/2012
Inspection Date:	10/14/2009
Violation Code:	6HV0141
Violation:	OPERATING TSDF W/O AUTHORIZATION
Violation Citation:	Operating a Treatment, Storage, Disposal Facility without receiving
Activity:	written authorization from Cal-EPA. HSC 25201(a) ACTIVE
Permit Number:	109623
Update Date:	11/02/2012
Inspection Date:	10/14/2009
Violation Code:	6HV0146
Violation:	NO ERM EXEMPTION CLAIM DOCUMENTS
Violation Citation:	Failed to have adequate records demonstrating claim of exemption for
violation enation.	Excluded Recyclable Material (ERM). 25143.2(f) & 66261.2(g)
Activity:	ACTIVE
Permit Number:	109623
Update Date:	11/02/2012
Inspection Date:	10/14/2009
Violation Code:	6HV0304
Violation:	WASTE DETERMINATION NOT MADE
Violation Citation:	Generator of a waste has not determined if that waste is a hazardous
	waste as defined by law. CCR 66262.11 & 66260.200( c)
Activity:	ACTIVE
Permit Number:	109623
Update Date:	11/02/2012
Inspection Date:	10/14/2009
Violation Code:	6HV0222
Violation:	DID NOT PROPERLY LABEL ERM
Violation Citation:	Failed to properly label ERM. 25143.9(a)
Activity:	ACTIVE
Permit Number:	109623
Update Date:	11/02/2012
Inspection Date:	10/14/2009
Violation Code:	6HV0224

EDR ID Number Database(s) EPA ID Number

CHEMTRONICS INC (Continued)	1000294639
Violation:	MISMANAGED EMPTY CONTAINERS >5GALS.
Violation Citation:	Failed to mark date on empty container larger than 5 gallons and/or
	manage it within one year. 66261.7(e) & (f).
Activity:	ACTIVE
Permit Number:	109623
Update Date:	11/02/2012
Inspection Date:	10/14/2009
Violation Code:	6HV0201
Violation:	WASTE CONTAINER NOT CLOSED
Violation Citation:	Hazardous waste containers are not kept closed while in storage. CCR
	66265.173(a)
Activity:	ACTIVE
Permit Number:	109623
Update Date:	11/02/2012
Inspection Date:	10/14/2009
Violation Code:	6HV0202
Violation:	WASTE CONTAINER W/O LABELS
Violation Citation:	Hazardous waste containers &/or tanks are missing labels, accumulation
	date and/or are improperly labeled. CCR 66262.34(a)(2);
	66262.34(a)(3) & 66262.34(f)
Activity:	ACTIVE
Permit Number:	109623
Update Date:	11/02/2012
Inspection Date:	10/14/2009
Violation Code:	6HV0209
Violation:	WASTE ONSITE >90/180/270 DAYS
Violation Citation:	Hazardous waste is stored in excess of allowable time period (90 days)
	without a State permit or written variance. CCR 25201(a) &
	66262.34(a)&( c)
Activity:	ACTIVE
Permit Number:	109623
Update Date:	11/02/2012
Inspection Date:	10/14/2009
Violation Code:	6HV1604
Violation:	2ND. CONTAINMENT NOT KEPT EMPTY
Violation Citation:	Secondary containment not kept empty. 66265.196(b)(c), 66265.194( c)
Activity:	ACTIVE
Permit Number:	109623
Update Date:	11/02/2012
Inspection Date: Violation Code:	10/14/2009 6HV1741
Violation:	SECONDARY CONTAINMENT INADEQ/ABSENT
Violation Citation:	
Violation Citation.	Proper secondary containment is not provided or is not: compatible
	with stored waste, free of cracks & leaks, protecting containers
	from contact with accumulated liquid, capable of containing a 24
	hour/25 year storm precipitation plus 10% volume of all containers, or
	100% largest container volume, whichever is greater. {Containers:
	66264.175(a)&(b) for CA: 25200.3( c)(4) for PBR: 67450.3( c)(9)}
Activity:	{Tank systems: 66265.193 and .194} ACTIVE
Activity.	AUTIVE
Permit Number:	109623

Database(s)

EDR ID Number EPA ID Number

#### **CHEMTRONICS INC (Continued)** 1000294639 Update Date: 11/02/2012 Inspection Date: 10/14/2009 Violation Code: 6HV1742 Violation: NO PE WRITTEN ASSESSMENT OBTAINED Violation Citation: Facility has not obtained a written statement/assessment signed by an independent, California registered professional engineer (PE) certifying that tank system and secondary containment for tanks or containers meet all the design requirements of Title 22 CCR. For the CA tier, treatment in "containers" does not require a written statement signed by a PE for the containment area. {66264.175(c); & 66265.190 through 66265.202; PBR: 67450.3(c)(9) & (12); For CA 25200.3( c)(4)} Activity: ACTIVE Permit Number: 109623 Update Date: 11/02/2012 Inspection Date: 10/14/2009 Violation Code: 6HV1756 Violation: WRITTEN ANALYSIS PLAN INADEQUATE/ABSENT Violation Citation: Written waste analysis plan does not exist or is inadequate in specifying parameters of analysis, testing methods, frequency of analysis and sampling methods used to obtain representative samples. {66265.13(b) & 67450.3(c)(9)(A)} Activity: ACTIVE Permit Number: 109623 Update Date: 11/02/2012 Inspection Date: 04/22/2005 Violation Code: 6HV0202 WASTE CONTAINER W/O LABELS Violation: Violation Citation: Hazardous waste containers &/or tanks are missing labels, accumulation date and/or are improperly labeled. CCR 66262.34(a)(2); 66262.34(a)(3) & 66262.34(f) Activity: ACTIVE Permit Number: 109623 Update Date: 11/02/2012 Inspection Date: 04/22/2005 Violation Code: 6HV0210 DID NOT CLEAN SPILL TO FLOOR Violation: Violation Citation: Failure to clean up hazardous waste off of floor surface. 66262.10b Activity: ACTIVE Permit Number: 109623 Update Date: 11/02/2012 Inspection Date: 04/22/2005 Violation Code: 6HV0301 HAZWASTE: UNAUTHORIZED DISPOSAL Violation:

Disposal or causing the disposal of hazardous waste to an unauthorized

point (ground, storm drain, sewer system, trash, or air). HSC

25189.5(a) or 25189(d)

ACTIVE

109623

11/02/2012

04/22/2005 6HV0401

Activity:

Violation Citation:

Permit Number:
Update Date:
Inspection Date:
Violation Code:

EDR ID Number Database(s) EPA ID Number

## **CHEMTRONICS INC (Continued)**

MTRONICS INC (Continued)		1
Violation: Violation Citation:	TRAINING RECORDS UNAVAILABLE Personnel training records are not maintained to document compliance with requirements for current and former employees. CCR 66265.16(d)&(e)	
Activity:	ACTIVE	
Permit Number: Update Date: Inspection Date: Violation Code: Violation: Violation Citation: Activity:	109623 11/02/2012 04/22/2005 6HV1011 TRAINING RECORDS NOT AVAILABLE Personnel training records not available. 19 CCR 2732 ACTIVE	
Permit Number: Update Date: Inspection Date: Violation Code: Violation: Violation Citation: Activity:	109623 11/02/2012 04/22/2005 6HV1602 P.E. ASSESSMENT REPORT NOT COMPLETE Failed to provide adequate P.E. Assessment report for a HW tank system. 66265.191(g) or 66265.192(k) ACTIVE	
Permit Number: Update Date: Inspection Date: Violation Code: Violation: Violation Citation: Activity:	109623 11/02/2012 04/22/2005 6HV1603 NO 2ND CONTAINMENT FOR HW TANK Failed to provide proper secondary containment and/or leak detection for Hazardous waste tank system. 66265.193(a) ACTIVE	
Permit Number: Update Date: Inspection Date: Violation Code: Violation: Violation Citation: Activity:	109623 11/02/2012 04/22/2005 6HV1604 2ND. CONTAINMENT NOT KEPT EMPTY Secondary containment not kept empty. 66265.196(b)(c), 66265.194( c) ACTIVE	)
Permit Number: Update Date: Inspection Date: Violation Code: Violation: Violation Citation: Activity:	109623 11/02/2012 04/22/2005 6HV1605 NO DAILY TANK INSPECTION/LOG Failed to inspect and/or document daily HW tank system inspections. 66265.195 ( c) ACTIVE	
Permit Number: Update Date: Inspection Date: Violation Code: Violation: Violation Citation: Activity:	109623 11/02/2012 04/22/2005 6HV1609 IMPROPER USE OF HW TANK SYSTEM Failed to remove unfit hazardous waste tank system from service. 66265.196 ACTIVE	

Database(s)

EDR ID Number EPA ID Number

### **CHEMTRONICS INC (Continued)**

1000294639

UST: UST Name: UNDERGROUND TANK 109623 T001 Last Update: 2012-11-02 14:17:38 Permit Number: 109623 Tank Type: SINGLE WALL Additional Id: 1 Capacity Gallons: 75000 UST Contents: Not reported Other Content Info: SEE FILE FOR CONTENTS **Reg Status:** EXEMPT Remove Close Date: Not reported 1982-01-01 00:00:00 Year Installed: Pipe Type: Not reported Delivery System: Not reported Monitor Code: 90 NO MONITORING ALTERNATIVE SELECTED. VERIFY AND ENTER MONITORING UST Monitor Method: ALTERNATIVE DURING INSPECTION. UST Name: UNDERGROUND TANK 109623 T002 Last Update: 2012-11-02 14:17:38 Permit Number: 109623 SINGLE WALL Tank Type: Additional Id: 2 Capacity Gallons: 9000 UST Contents: Not reported SEE FILE FOR CONTENTS Other Content Info: EXEMPT Reg Status: Remove Close Date: Not reported 1978-01-01 00:00:00 Year Installed: Pipe Type: Not reported Delivery System: Not reported Monitor Code: 24 VISUAL MONITORING: DAILY (MINIMUM) LOG OF INSPECTIONS UST Monitor Method: **GKN AEROSPACE CHEM-TRONICS INC** Name: Address: 1150 W BRADLEY AV City,State,Zip: EL CAJON, CA 92020 Permit Number: 109623 Business Type: 6HK49 EPA Id Number: CAD990845513 APN: 387-110-47-00 Last HMMD Inspection: 12/03/2009 Facility Telephone: 619-448-2320 Permit Status: OPEN Permit Expiration: 01/31/2013 Date Last Updated: 11/02/2012 Facility Owner: CHEM-TRONICS INC Facility Mailing Address: P O BOX 1604 Facility Mailing City: EL CAJON Facility Mailing State: CA Facility Mailing Zip: 92020-UST Owner: CHEM-TRONICS INC Handle Regulated Hazmat: Υ Own Or Operate UST: Not reported Subject To APSA: Υ Generate Haz Waste: Υ

Database(s)

EDR ID Number EPA ID Number

#### **CHEMTRONICS INC (Continued)** 1000294639 Treat Haz Waste: Υ Υ Generate Medical Waste: Inventory Active Permits (not SQG Medical): Permit Number: 109623 Update Date: 11/02/2012 Case Number: 98-56-6 Name: 1-CHLORO-4-(TRIFLUOROMETHYL)-BENZENE OXSOL 100 Other Information: Material Waste: Material Hazardous Categories 1: ACUTE Hazardous Categories 2: Not reported 109623 Permit Number: Update Date: 11/02/2012 Case Number: Not reported 50/50 BLEND SOLVENT (TOLUENE 50% ALCOHOL 50%) Name: Other Information: Not reported Material Waste: Material Hazardous Categories 1: FIRE ACUTE Hazardous Categories 2: Permit Number: 109623 Update Date: 11/02/2012 Case Number: 98-56-6 Name: AC-824-ST-1A-0 MASKANT (80% OXSOL 100) Other Information: Not reported Material Waste: Material Hazardous Categories 1: FIRE Hazardous Categories 2: ACUTE Permit Number: 109623 Update Date: 11/02/2012 Case Number: 67-64-1 ACETONE Name: Other Information: Not reported Material Waste: Material Hazardous Categories 1: FIRE Hazardous Categories 2: ACUTE Permit Number: 109623 Update Date: 11/02/2012 Case Number: 74-86-2 Name: ACETYLENE GAS Other Information: Not reported Material Waste: Material Hazardous Categories 1: FIRE PRESSURE RELEASE Hazardous Categories 2: Permit Number: 109623 Update Date: 11/02/2012 Case Number: Not reported ACID CLEANERS (CHEM BRITE) Name: HF 10% & NITRIC 40% Other Information: Material Waste: Material Hazardous Categories 1: ACUTE Hazardous Categories 2: Not reported

Database(s)

EDR ID Number EPA ID Number

#### CHEMTRONICS INC (Continued)

Permit Number: 109623 11/02/2012 Update Date: Case Number: MIXTURE Name: ACRYLIC PAINTS- WATER BASED Other Information: Not reported Material Waste: Material Hazardous Categories 1: ACUTE Hazardous Categories 2: Not reported Permit Number: 109623 Update Date: 11/02/2012 Case Number: Not reported ACTIVOL 1357 (SURFACTANT) Name: Other Information: Not reported Material Waste: Material Hazardous Categories 1: ACUTE Hazardous Categories 2: Not reported Permit Number: 109623 11/02/2012 Update Date: Case Number: 1310-73-2 Name: ALKALINE CLEANING SOLUTIONS N.O.S. Other Information: 50% NAOH Material Waste: Material Hazardous Categories 1: ACUTE Hazardous Categories 2: Not reported Permit Number: 109623 Update Date: 11/02/2012 Case Number: 1302-62-1 ALMANDITE GARNET Name: Other Information: GARNET ABRASIVE SAND Material Waste: Material Hazardous Categories 1: CHRONIC Hazardous Categories 2: Not reported Permit Number: 109623 Update Date: 11/02/2012 Case Number: Not reported ALMCO 2260D FINISHING COMPOUND (SURFACTANT) Name: Other Information: Not reported Material Waste: Material Hazardous Categories 1: ACUTE Hazardous Categories 2: Not reported Permit Number: 109623 Update Date: 11/02/2012 Case Number: 1344-28-1 Name: ALUMINUM OXIDE, BLAST GRIT Other Information: Not reported Material Waste: Material Hazardous Categories 1: CHRONIC Hazardous Categories 2: Not reported Permit Number: 109623 Update Date: 11/02/2012 Case Number: MIXTURE

Map ID Direction Distance Elevation Site MAP FINDINGS

Database(s) EF

EDR ID Number EPA ID Number

#### **CHEMTRONICS INC (Continued)** 1000294639 Name: ARDOX 9814 FLUORESCENT DYE PENETRANT Other Information: Not reported Material Waste: Material Hazardous Categories 1: ACUTE Hazardous Categories 2: Not reported 109623 Permit Number: Update Date: 11/02/2012 Case Number: MIXTURE Name: ARDOX 9881 EMULSIFIER Other Information: Not reported Material Waste: Material Hazardous Categories 1: ACUTE Hazardous Categories 2: Not reported 109623 Permit Number: Update Date: 11/02/2012 Case Number: MIXTURE Name: ARDROX 9704 FLUORESCENT DYE PENETRANT Other Information: Not reported Material Waste: Material Hazardous Categories 1: ACUTE Hazardous Categories 2: Not reported Permit Number: 109623 Update Date: 11/02/2012 Case Number: Not reported Name: ARDROX TRACER TECH 9134D FLOURESCENT DYE PENETRANT Other Information: Not reported Material Waste: Material Hazardous Categories 1: ACUTE Hazardous Categories 2: Not reported Permit Number: 109623 11/02/2012 Update Date: Case Number: 7440-37-1 ARGON GAS, BULK Name: Other Information: Not reported Material Waste: Material PRESSURE RELEASE Hazardous Categories 1: Hazardous Categories 2: ACUTE Permit Number: 109623 Update Date: 11/02/2012 Case Number: 7440-37-1 ARGON GAS, CYLINDER Name: Other Information: Not reported Material Waste: Material Hazardous Categories 1: PRESSURE RELEASE Hazardous Categories 2: Not reported Permit Number: 109623 11/02/2012 Update Date: Case Number: Not reported Name: ARGON, HELIUM, NITROGEN Other Information: MIXED GASES, INERT (SPECIALTY WELDING GASES) Material Waste: Material

Database(s)

EDR ID Number EPA ID Number

### CHEMTRONICS INC (Continued)

ACUTE Hazardous Categories 1: Not reported Hazardous Categories 2: Permit Number: 109623 Update Date: 11/02/2012 Case Number: Not reported BLASOCUT 2000 CF MACHINE TOOL COOLANT Name: Other Information: Not reported Material Waste: Material Hazardous Categories 1: ACUTE Hazardous Categories 2: Not reported Permit Number: 109623 Update Date: 11/02/2012 Case Number: 1305-62-0 CALCIUM HYDROXIDE SOLUTION Name: Other Information: Not reported Material Waste: Material Hazardous Categories 1: ACUTE Hazardous Categories 2: Not reported Permit Number: 109623 Update Date: 11/02/2012 Case Number: 124-38-9 CARBON DIOXIDE CYLINDER Name: Other Information: Not reported Material Waste: Material Hazardous Categories 1: PRESSURE RELEASE Hazardous Categories 2: Not reported Permit Number: 109623 Update Date: 11/02/2012 Case Number: Not reported Name: CAUSTIC ETCHANT Other Information: 25% NAOH, 25% NANO3 Material Waste: Material Hazardous Categories 1: ACUTE Hazardous Categories 2: Not reported Permit Number: 109623 Update Date: 11/02/2012 Case Number: 1310-73-2 Name: CAUSTIC SODA LIQUID Other Information: 50 % NAOH ( AST & STEEL DRUM) Material Waste: Material Hazardous Categories 1: REACTIVE Hazardous Categories 2: ACUTE Permit Number: 109623 Update Date: 11/02/2012 Case Number: Not reported Name: CHROMIC ACID ALODINE 1200 (CHEMICAL CONVERSION COATING) Other Information: Material Waste: Material Hazardous Categories 1: CHRONIC Hazardous Categories 2: Not reported

109623

Database(s)

EDR ID Number EPA ID Number

#### CHEMTRONICS INC (Continued)

Permit Number:

Case Number:

11/02/2012 Update Date: Case Number: Not reported Name: DASCOOL 2003A COOLANT WATER SOLUBLE OIL Other Information: Not reported Material Waste: Material Hazardous Categories 1: ACUTE Hazardous Categories 2: Not reported Permit Number: 109623 Update Date: 11/02/2012 Case Number: Not reported DEOXIDIZER SOLUTION Name: Other Information: 7% NITRIC, 5% FERRIC SULFATE Material Waste: Material Hazardous Categories 1: ACUTE Hazardous Categories 2: Not reported Permit Number: 109623 11/02/2012 Update Date: Case Number: 68476-34-6 DIESEL FUEL OIL Name: Other Information: Not reported Material Waste: Material Hazardous Categories 1: FIRE Hazardous Categories 2: ACUTE Permit Number: 109623 Update Date: 11/02/2012 Case Number: 5989-27-5 **D-LIMONENE 90%** Name: Other Information: CITRUS STRIPPER/ CLEANER Material Waste: Material Hazardous Categories 1: ACUTE Hazardous Categories 2: Not reported Permit Number: 109623 Update Date: 11/02/2012 Case Number: Not reported Name: ENAMEL PAINTS Other Information: Not reported Material Waste: Material Hazardous Categories 1: FIRE ACUTE Hazardous Categories 2: 109623 Permit Number: Update Date: 11/02/2012 Case Number: Not reported Name: ETCHANTS, ACID TITANIUM Other Information: 10 % NITRIC, 3% HF Material Waste: Material Hazardous Categories 1: ACUTE Hazardous Categories 2: Not reported Permit Number: 109623 Update Date: 11/02/2012

Not reported

Database(s)

EDR ID Number EPA ID Number

### CHEMTRONICS INC (Continued)

Name: ETCHANTS, ACID, INCONEL 35% HCL, 1% HF, 1% CR, 1% NI Other Information: Material Waste: Material Hazardous Categories 1: ACUTE Hazardous Categories 2: Not reported 109623 Permit Number: Update Date: 11/02/2012 Case Number: 107-21-1 Name: ETHYLENE GLYCOL Other Information: ANTIFREEZE Material Material Waste: Hazardous Categories 1: ACUTE Hazardous Categories 2: Not reported 109623 Permit Number: Update Date: 11/02/2012 Case Number: **MXTURE** EXXON MOBILE DTE LUBRICATION OILS Name: Other Information: Not reported Material Waste: Material Hazardous Categories 1: FIRE Hazardous Categories 2: Not reported Permit Number: 109623 Update Date: 11/02/2012 Case Number: MIXTURE Name: **EXXON MOBILE VACTRA OILS 1,2,3,4** Other Information: Not reported Material Waste: Material Hazardous Categories 1: FIRE Hazardous Categories 2: Not reported Permit Number: 109623 11/02/2012 Update Date: Case Number: 7705-08-0 FERRIC CHLORIDE Name: Other Information: Not reported Material Waste: Material Hazardous Categories 1: ACUTE Hazardous Categories 2: Not reported Permit Number: 109623 11/02/2012 Update Date: Case Number: Not reported FERRI-FLOC Name: Other Information: Not reported Material Waste: Material Hazardous Categories 1: ACUTE Hazardous Categories 2: Not reported Permit Number: 109623 11/02/2012 Update Date: 65997-17-3 Case Number: GLASS IMPACT BEADS Name: Other Information: SODA-LIME GLASS Material Waste: Material

Database(s)

EDR ID Number EPA ID Number

## CHEMTRONICS INC (Continued)

Hazardous Categories 1:	CHRONIC
Hazardous Categories 2:	Not reported
Permit Number:	109623
Update Date:	11/02/2012
Case Number:	8002-05-9
Name:	HEAVY PETROLEUM LUBRICATING OILS, VARIOUS
Other Information:	Not reported
Material Waste:	Material
Hazardous Categories 1:	ACUTE
Hazardous Categories 2:	Not reported
Permit Number:	109623
Update Date:	11/02/2012
Case Number:	7727-37-9
Name:	HELIUM GAS-BULK
Other Information:	Not reported
Material Waste:	Material
Hazardous Categories 1:	PRESSURE RELEASE
Hazardous Categories 2:	ACUTE
Permit Number:	109623
Update Date:	11/02/2012
Case Number:	Not reported
Name:	HIGH PRESSURE AIR, SPECIAL GRADES
Other Information:	Not reported
Material Waste:	Material
Hazardous Categories 1:	PRESSURE RELEASE
Hazardous Categories 2:	Not reported
Permit Number:	109623
Update Date:	11/02/2012
Case Number:	Not reported
Name:	HONING OIL
Other Information:	Not reported
Material Waste:	Material
Hazardous Categories 1:	FIRE
Hazardous Categories 2:	ACUTE
Permit Number:	109623
Update Date:	11/02/2012
Case Number:	7647-01-0
Name:	HYDROCHLORIC ACID 35% (MURIATIC ACID)
Other Information:	Not reported
Material Waste:	Material
Hazardous Categories 1:	REACTIVE
Hazardous Categories 2:	ACUTE
Permit Number:	109623
Update Date:	11/02/2012
Case Number:	7664-39-3
Name:	HYDROFLUORIC ACID 49%
Other Information:	Not reported
Material Waste:	Material
Hazardous Categories 1:	REACTIVE
Hazardous Categories 2:	ACUTE

Database(s)

EDR ID Number EPA ID Number

#### CHEMTRONICS INC (Continued)

Permit Number: 109623 11/02/2012 Update Date: Case Number: 1333-74-0 Name: HYDROGEN GAS Other Information: Not reported Material Waste: Material Hazardous Categories 1: FIRE PRESSURE RELEASE Hazardous Categories 2: Permit Number: 109623 Update Date: 11/02/2012 Case Number: 64742-65-0 HYDROTEX AIR COMPRESSOR OIL Name: Other Information: Not reported Material Waste: Material Hazardous Categories 1: FIRE Hazardous Categories 2: ACUTE Permit Number: 109623 Update Date: 11/02/2012 Case Number: 67-63-0 Name: ISOPROPYL ALCOHOL, ANHYDROUS Other Information: Not reported Material Waste: Material Hazardous Categories 1: FIRE Hazardous Categories 2: ACUTE Permit Number: 109623 Update Date: 11/02/2012 8008-20-6 Case Number: KEROSENE Name: Other Information: Not reported Material Waste: Material Hazardous Categories 1: FIRE ACUTE Hazardous Categories 2: Permit Number: 109623 Update Date: 11/02/2012 Case Number: Not reported LPS GREASELESS LUBRICANTS Name: Other Information: Not reported Material Waste: Material Hazardous Categories 1: FIRE ACUTE Hazardous Categories 2: 109623 Permit Number: Update Date: 11/02/2012 Case Number: Not reported Name: METEX M629 SALT Other Information: Not reported Material Waste: Material Hazardous Categories 1: ACUTE Hazardous Categories 2: Not reported Permit Number: 109623 Update Date: 11/02/2012 Case Number: 7697-37-2

Database(s)

EDR ID Number EPA ID Number

#### CHEMTRONICS INC (Continued)

Name: NITRIC ACID 67% Other Information: Not reported Material Waste: Material Hazardous Categories 1: REACTIVE Hazardous Categories 2: ACUTE 109623 Permit Number: Update Date: 11/02/2012 Case Number: 7727-37-9 Name: NITROGEN GAS Other Information: Not reported Material Waste: Material Hazardous Categories 1: PRESSURE RELEASE Hazardous Categories 2: ACUTE Permit Number: 109623 Update Date: 11/02/2012 14808-60-7 Case Number: Name: NOVACITE 200 SILICA POWDER Other Information: Material Waste: Material CHRONIC Hazardous Categories 1: Hazardous Categories 2: Not reported Permit Number: 109623 Update Date: 11/02/2012 Case Number: Not reported Name: OIL - BASE CRODA FLUID PRESERVATIVE OIL Other Information: Material Waste: Material Hazardous Categories 1: ACUTE Hazardous Categories 2: Not reported Permit Number: 109623 11/02/2012 Update Date: Case Number: 7782-44-7 Name: OXYGEN, GAS Other Information: Not reported Material Waste: Material Hazardous Categories 1: REACTIVE PRESSURE RELEASE Hazardous Categories 2: Permit Number: 109623 Update Date: 11/02/2012 Case Number: Not reported PHOTO-FIXER, DEVELOPER, CLEANER Name: Other Information: Not reported Material Waste: Material Hazardous Categories 1: ACUTE Hazardous Categories 2: Not reported Permit Number: 109623 11/02/2012 Update Date: 7447-40-7 Case Number: POTASSIUM CHLORIDE Name: Other Information: Not reported Material Waste: Material

Database(s)

EDR ID Number EPA ID Number

### CHEMTRONICS INC (Continued)

ACUTE Hazardous Categories 1: Not reported Hazardous Categories 2: Permit Number: 109623 Update Date: 11/02/2012 Case Number: 16919-27-0 POTASSIUM TITANIUM HEXAFLUORIDE Name: Other Information: Not reported Material Waste: Material Hazardous Categories 1: ACUTE Hazardous Categories 2: Not reported Permit Number: 109623 Update Date: 11/02/2012 Case Number: 74-98-6 Name: PROPANE Other Information: Not reported Material Waste: Material Hazardous Categories 1: FIRE PRESSURE RELEASE Hazardous Categories 2: Permit Number: 109623 Update Date: 11/02/2012 Case Number: 6381-59-5 Name: ROCHELLE SALTS Other Information: Not reported Material Waste: Material Hazardous Categories 1: ACUTE Hazardous Categories 2: Not reported Permit Number: 109623 Update Date: 11/02/2012 Case Number: 497-19-8 SODIUM CARBONATE (SODA ASH) Name: Other Information: Not reported Material Material Waste: Hazardous Categories 1: ACUTE Hazardous Categories 2: Not reported Permit Number: 109623 Update Date: 11/02/2012 Case Number: 7631-99-4 Name: SODIUM NITRATE Other Information: Not reported Material Material Waste: Hazardous Categories 1: ACUTE Hazardous Categories 2: Not reported Permit Number: 109623 Update Date: 11/02/2012 7664-93-9 Case Number: Name: SULFURIC ACID Other Information: Not reported Material Waste: Material Hazardous Categories 1: REACTIVE Hazardous Categories 2: ACUTE

Database(s)

EDR ID Number EPA ID Number

# CHEMTRONICS INC (Continued)

EMTRONICS INC (Continued)	
Permit Number:	109623
Update Date:	11/02/2012
Case Number:	108-88-3
Name:	TOLUENE
Other Information:	Not reported
Material Waste:	Material
Hazardous Categories 1:	FIRE
Hazardous Categories 2:	ACUTE
Permit Number:	109623
Update Date:	11/02/2012
Case Number:	MIXTURE
Name:	TRIM MICROSOL 585XT, MACHINE TOOL COLLANT
Other Information:	Not reported
Material Waste:	Material
Hazardous Categories 1:	ACUTE
Hazardous Categories 2:	Not reported
De mait Numer en	400000
Permit Number:	109623
Update Date:	11/02/2012
Case Number:	Not reported
Name:	TURCO 4215 NC-LT ALKALINE CLEANER
Other Information:	Not reported
Material Waste:	Material
Hazardous Categories 1:	ACUTE
Hazardous Categories 2:	Not reported
Permit Number:	109623
Update Date:	11/02/2012
Case Number:	Not reported
Name:	TURCO LIQUID SMUT-GO
Other Information:	Not reported
Material Waste:	Material
Hazardous Categories 1:	ACUTE
Hazardous Categories 2:	Not reported
Permit Number:	109623
Update Date:	11/02/2012
Case Number:	Not reported
Name:	TURCO T-4181
Other Information:	Not reported
Material Waste:	Material
Hazardous Categories 1:	ACUTE
Hazardous Categories 2:	Not reported
-	
Permit Number:	109623
Update Date:	11/02/2012
Case Number:	Not reported
Name:	VACUUM OILS (PETROLEUM BASE)
Other Information:	Not reported
Material Waste:	Material
Hazardous Categories 1:	FIRE
Hazardous Categories 2:	ACUTE
Permit Number:	109623
Update Date:	11/02/2012
Case Number:	Not reported

Database(s)

EDR ID Number EPA ID Number

#### **CHEMTRONICS INC (Continued)** 1000294639 VITRO KLENE (SODIUM HYDROXIDE SOLUTION) Name: Other Information: Not reported Material Waste: Material Hazardous Categories 1: ACUTE Hazardous Categories 2: Not reported 109623 Permit Number: Update Date: 11/02/2012 Case Number: Not reported Name: VITRO-KLENE Other Information: Not reported Material Waste: Material Hazardous Categories 1: ACUTE Hazardous Categories 2: Not reported 109623 Permit Number: Update Date: 11/02/2012 Case Number: Not reported Name: WASTE 131 AQUEOUS SOL'N W/REACTIVE ANION METAL PLASMA DUST W/H2O Other Information: Material Waste: Waste Hazardous Categories 1: Not reported Hazardous Categories 2: Not reported Permit Number: 109623 Update Date: 11/02/2012 Case Number: Not reported Name: WASTE 135 UNSPECIFIED AQUEOUS SOL'N Other Information: AQUEOUS PARTS WASHERS (134) Material Waste: Waste Hazardous Categories 1: Not reported Hazardous Categories 2: Not reported Permit Number: 109623 Update Date: 11/02/2012 Case Number: Not reported WASTE 141 OFF-SPEC, AGED, SURPL INORGANICS Name: Other Information: ARDROX PENETRANT Material Waste: Waste Hazardous Categories 1: Not reported Hazardous Categories 2: Not reported Permit Number: 109623 Update Date: 11/02/2012 Case Number: Not reported WASTE 141 OFF-SPEC, AGED, SURPL INORGANICS Name: Other Information: SERMETEL W/CR Material Waste: Waste Hazardous Categories 1: Not reported Hazardous Categories 2: Not reported Permit Number: 109623 11/02/2012 Update Date: Case Number: Not reported Name: WASTE 181 INORGANIC SOLID WASTE (OTHER) Other Information: PAINT BOOTH FILTERS Material Waste: Waste

Database(s)

EDR ID Number EPA ID Number

### CHEMTRONICS INC (Continued)

#### 1000294639

Hazardous Categories 1: Not reported Not reported Hazardous Categories 2: Permit Number: 109623 Update Date: 11/02/2012 Case Number: Not reported WASTE 181 INORGANIC SOLID WASTE (OTHER) Name: TI FILTERCAKE(F006) Other Information: Material Waste: Waste Hazardous Categories 1: Not reported Hazardous Categories 2: Not reported Permit Number: 109623 Update Date: 11/02/2012 Case Number: Not reported WASTE 181 INORGANIC SOLID WASTE (OTHER) ABSORBANTS Name: Other Information: ABSORBANTS AND DEBRIS W/ACID, D002 Material Waste: Waste Hazardous Categories 1: Not reported Hazardous Categories 2: Not reported Permit Number: 109623 Update Date: 11/02/2012 Case Number: Not reported WASTE 181 INORGANIC SOLID WASTE (OTHER) DUSTS Name: DUSTS & SANS W/METALS, D007 Other Information: Material Waste: Waste Hazardous Categories 1: Not reported Hazardous Categories 2: Not reported Permit Number: 109623 Update Date: 11/02/2012 Case Number: Not reported Name: WASTE 181 INORGANIC SOLID WASTE (OTHER) NON-RCRA Other Information: NON-RCRA DUST AND DEBRIS Material Waste: Waste Hazardous Categories 1: Not reported Hazardous Categories 2: Not reported Permit Number: 109623 Update Date: 11/02/2012 Case Number: Not reported Name: WASTE 221 WASTE OIL & MIXED OIL COOLANT Other Information: Material Waste: Waste Hazardous Categories 1: Not reported Hazardous Categories 2: Not reported Permit Number: 109623 Update Date: 11/02/2012 Case Number: Not reported Name: WASTE 222 OIL/WATER SEPARATION SLUDGE SUMP SLUDGE & OILY MOP WATER Other Information: Material Waste: Waste Hazardous Categories 1: Not reported Hazardous Categories 2: Not reported

Database(s)

EDR ID Number EPA ID Number

# CHEMTRONICS INC (Continued)

EMIRONICS INC (Continued)	
Permit Number:	109623
Update Date:	11/02/2012
Case Number:	Not reported
Name:	WASTE 291 LATEX WASTE
Other Information:	SI CHALK
Material Waste:	Waste
Hazardous Categories 1:	Not reported
Hazardous Categories 2:	Not reported
Permit Number:	109623
Update Date:	11/02/2012
Case Number:	Not reported
Name:	WASTE 331 OFF-SPEC,AGED,SURPLUS ORGANICS
Other Information:	(LAB PACK)
Material Waste:	Waste
Hazardous Categories 1:	Not reported
Hazardous Categories 2:	Not reported
Permit Number:	109623
Update Date:	11/02/2012
Case Number:	Not reported
Name:	WASTE 331 OFF-SPEC,AGED,SURPLUS ORGANICS
Other Information:	PAINT WASTE (D001, D007)
Material Waste:	Waste
Hazardous Categories 1:	Not reported
Hazardous Categories 2:	Not reported
Permit Number:	109623
Update Date:	11/02/2012
Case Number:	Not reported
Name:	WASTE 331 OFF-SPEC,AGED,SURPLUS ORGANICS (OTHER)
Other Information:	AEROSOLS
Material Waste:	Waste
Hazardous Categories 1:	Not reported
Hazardous Categories 2:	Not reported
Permit Number:	109623
Update Date:	11/02/2012
Case Number:	Not reported
Name:	WASTE 341 ORGANIC LIQUIDS W/HALOGENS
Other Information:	MASKANT WASTE (D001)
Material Waste:	Waste
Hazardous Categories 1:	Not reported
Hazardous Categories 2:	Not reported
Permit Number:	109623
Update Date:	11/02/2012
Case Number:	Not reported
Name:	WASTE 352 ORGANIC SOLIDS (OTHER)
Other Information:	PAINT DEBRIS W/PB & CR
Material Waste:	Waste
Hazardous Categories 1:	Not reported
Hazardous Categories 2:	Not reported
Permit Number:	109623
Update Date:	11/02/2012
Case Number:	Not reported

Database(s)

EDR ID Number EPA ID Number

#### CHEMTRONICS INC (Continued)

WASTE 444 USED BATTERIES Name: LEAD ACID BATTERIES Other Information: Material Waste: Waste Hazardous Categories 1: Not reported Hazardous Categories 2: Not reported 109623 Permit Number: Update Date: 11/02/2012 Case Number: Not reported Name: WASTE 491 UNSPECIFIED SLUDGE WASTE MACHINE SUMP SLUDGE Other Information: Material Waste: Waste Hazardous Categories 1: Not reported Hazardous Categories 2: Not reported Permit Number: 109623 Update Date: 11/02/2012 Case Number: Not reported WASTE 541 PHOTOCHEM/PHOTOPROC WASTE Name: X-RAY/PHOTOPROCESSING/FLM ON SITE RECYCLE Other Information: Material Waste: Waste Hazardous Categories 1: Not reported Hazardous Categories 2: Not reported Permit Number: 109623 Update Date: 11/02/2012 Case Number: Not reported Name: WASTE 791 LIQUIDS WITH PH <OR= 2 Other Information: UNIT 2, CA, BLDG 2 Material Waste: Waste Hazardous Categories 1: Not reported Hazardous Categories 2: Not reported Permit Number: 109623 Update Date: 11/02/2012 Case Number: Not reported WASTE 791 LIQUIDS WITH PH <OR= 2 Name: Other Information: UNIT 3, CA, BLDG 6 Material Waste: Waste Hazardous Categories 1: Not reported Hazardous Categories 2: Not reported Permit Number: 109623 Update Date: 11/02/2012 Case Number: Not reported WASTE 792 LIQUIDS W/PH <OR= 2 W/METALS Name: Other Information: INOR., LIQ.CORR.ACID Material Waste: Waste Hazardous Categories 1: Not reported Hazardous Categories 2: Not reported Permit Number: 109623 11/02/2012 Update Date: Case Number: Not reported Name: WASTE 792 LIQUIDS W/PH <OR= 2 W/METALS Other Information: PBR, UNIT 1 (D002, D007) Material Waste: Waste

Database(s)

EDR ID Number EPA ID Number

# CHEMTRONICS INC (Continued)

Hazardous Categories 1: Hazardous Categories 2:	Not reported Not reported
Permit Number:	109623
	11/02/2012
Update Date:	
Case Number:	Not reported
Name:	WASTE 888 USED OIL FILTERS
Other Information:	Not reported
Material Waste:	Waste
Hazardous Categories 1:	Not reported
Hazardous Categories 2:	Not reported
Permit Number:	109623
Update Date:	11/02/2012
Case Number:	Not reported
Name:	WASTE 902 INFECTIOUS WASTE, SHARPS
Other Information:	ONSITE MED CARE, SHARPS, M. 1 BACK
Material Waste:	Waste
Hazardous Categories 1:	Not reported
Hazardous Categories 2:	Not reported
Permit Number:	109623
Update Date:	11/02/2012
Case Number:	1330-20-7
Name:	XYLENE
Other Information:	Not reported
Material Waste:	Material
Hazardous Categories 1:	FIRE
Hazardous Categories 2:	ACUTE
Permit Number:	109623
Update Date:	11/02/2012
Case Number:	Not reported
Name:	ZIRBLAST CERAMIC MEDIA (ZIRCON SILICON DIOXIDE)
Other Information:	Not reported
Material Waste:	Material
Hazardous Categories 1:	CHRONIC
Hazardous Categories 2:	Not reported
Violations Active Permits:	
Permit Number:	109623
Update Date:	11/02/2012
Inspection Date:	12/14/2004
Violation Code:	6HV0207
Violation:	FIRE/EXPLOSION/RELEASE NOT MINIMIZED
Violation Citation:	Facility not maintained &/operated to minimize possibility of fire,
	explosion or release. CCR 66265.31
Activity:	ACTIVE
Permit Number:	109623
Update Date:	11/02/2012
Inspection Date:	12/14/2004
Violation Code:	6HV0301
Violation:	HAZWASTE:UNAUTHORIZED DISPOSAL
Violation Citation:	Disposal or causing the disposal of hazardous waste to an unauthorized
	point (ground, storm drain, sewer system, trash, or air). HSC
	25189.5(a) or 25189(d)

Database(s)

EDR ID Number EPA ID Number

# CHEMTRONICS INC (Continued)

Activity:	ACTIVE
Permit Number:	109623
Update Date:	11/02/2012
Inspection Date:	12/14/2004
Violation Code:	6HV0401
Violation:	TRAINING RECORDS UNAVAILABLE
Violation Citation:	Personnel training records are not maintained to document compliance
	with requirements for current and former employees. CCR
	66265.16(d)&(e)
Activity:	ACTIVE
Permit Number:	109623
Update Date:	11/02/2012
Inspection Date:	07/15/2003
Violation Code:	6HV0209
Violation:	WASTE ONSITE >90/180/270 DAYS
Violation Citation:	Hazardous waste is stored in excess of allowable time period (90 days)
violation citation.	
	without a State permit or written variance. CCR 25201(a) &
A	66262.34(a)&( c)
Activity:	ACTIVE
Permit Number:	109623
Update Date:	11/02/2012
Inspection Date:	07/15/2003
Violation Code:	
Violation:	HAZWASTE TANKS W/O P.E. ASSESSMENT
Violation Citation:	Failed to obtain a P.E. assessment for hazardous waste tank system.
	66265.191(a) or 66265.192(a)
Activity:	ACTIVE
Permit Number:	109623
Update Date:	11/02/2012
Inspection Date:	07/15/2003
Violation Code:	6HV1605
Violation:	NO DAILY TANK INSPECTION/LOG
Violation Citation:	Failed to inspect and/or document daily HW tank system inspections.
violation Citation.	66265.195 ( c)
A otivity :	ACTIVE
Activity:	ACTIVE
Permit Number:	109623
Update Date:	11/02/2012
Inspection Date:	07/15/2003
Violation Code:	6HV0202
Violation:	WASTE CONTAINER W/O LABELS
Violation Citation:	Hazardous waste containers &/or tanks are missing labels, accumulation
	date and/or are improperly labeled. CCR 66262.34(a)(2);
	66262.34(a)(3) & 66262.34(f)
Activity:	ACTIVE
Permit Number:	109623
Update Date:	11/02/2012
Inspection Date:	07/15/2003
Violation Code:	
Violation:	DID NOT CLEAN SPILL TO FLOOR
Violation Citation:	Failure to clean up hazardous waste off of floor surface. 66262.10b
Activity:	ACTIVE

Database(s)

EDR ID Number EPA ID Number

# **CHEMTRONICS INC (Continued)**

EWIRONICS INC (Continued)	100
Permit Number:	109623
Update Date:	11/02/2012
Inspection Date:	07/15/2003
Violation Code:	6HV0216
Violation:	HAZMATS WITHOUT PROPER LABELS
Violation Citation:	Hazardous materials have not been adequately labeled within 10 days &
	are now declared hazardous waste. HSC 25124(b)(3)(A) & 66262.34(f)
Activity:	ACTIVE
/ Kollwity.	Nome
Permit Number:	109623
Update Date:	11/02/2012
Inspection Date:	07/15/2003
Violation Code:	6HV0304
Violation:	WASTE DETERMINATION NOT MADE
Violation Citation:	Generator of a waste has not determined if that waste is a hazardous
	waste as defined by law. CCR 66262.11 & 66260.200( c)
Activity:	ACTIVE
Permit Number:	109623
Update Date:	11/02/2012
Inspection Date:	07/15/2003
Violation Code:	6HV2660
Violation:	EMPL NOT TRAINED IN OPS PROC. FOR DUTIES
Violation Citation:	Owner/operator of a stationary source failed to ensure that each
	employee presently operating a process/newly assigned to a covered
	process was trained or tested competent in the operating procedures
	pertaining to their duties. 2755.4(a)
Activity:	ACTIVE
·	
Permit Number:	109623
Update Date:	11/02/2012
Inspection Date:	07/15/2003
Violation Code:	6HV2665
Violation:	QUIPMENT MAINT. EMPLOYEES NOT TRAINED
Violation Citation:	Owner/operator of a stationary source failed to train each employee
	involved in maintaining the ongoing mechanical integrity of the
	process. 2755.5(b)
Activity:	ACTIVE
2	
Permit Number:	109623
Update Date:	11/02/2012
Inspection Date:	07/15/2003
Violation Code:	6HV2668
Violation:	DID NOT COMPLY W/AUDIT REQUIREMENTS
Violation Citation:	Owner/operator of a stationary source failed to meet compliance audit
	requirements. 2755.6
Activity:	ACTIVE
·	
Permit Number:	109623
Update Date:	11/02/2012
Inspection Date:	07/15/2003
Violation Code:	6HV0293
Violation:	TANK MGMT STANDARDS NOT MET
Violation Citation:	TIERED PERMITTING:ALL UNITS-Generator does not meet management
	standards.
Activity:	ACTIVE
-	

Database(s)

EDR ID Number EPA ID Number

# CHEMTRONICS INC (Continued)

	1000254055
Permit Number:	109623
Update Date:	11/02/2012
Inspection Date:	07/15/2003
Violation Code:	6HV1563
Violation:	NO 2ND. CONTAINMT: TANKS/CONTAINERS
Violation Citation:	TIERED PERMITTING-CA & PBR UNITS: The generator does not have secondary
A stir it :	containment for treatment in containers and tanks (due by 1/24/98).
Activity:	ACTIVE
Permit Number:	109623
Update Date:	
	11/02/2012
Inspection Date:	07/15/2003
Violation Code:	
Violation:	INADEQUATE SOURCE REDUCT REVIEW
Violation Citation:	SOURCE REDUCTION: Source Reduction Evaluation Review and Plan failed
	to contain, at a minimum, of the following five required elements:
	certification, amounts of wastes generated, process description, block
	diagrams, and implementation schedule.
Activity:	ACTIVE
Permit Number:	109623
Update Date:	11/02/2012
Inspection Date:	07/10/2007
Violation Code:	6HV1609
Violation:	IMPROPER USE OF HW TANK SYSTEM
Violation Citation:	Failed to remove unfit hazardous waste tank system from service.
	66265.196
Activity:	ACTIVE
De marit Nicorek e m	400000
Permit Number:	109623
Update Date:	11/02/2012
Inspection Date:	07/10/2007
Violation Code:	6HV0138
Violation:	NO TSDF SIGNED MANIFEST ONSITE
Violation Citation:	Generator has not maintained the required signed copy of the hazardous
	waste manifest from the TSD facility on site for review. CCR
	66262.40(a)
Activity:	ACTIVE
	100000
Permit Number:	109623
Update Date:	11/02/2012
Inspection Date:	12/03/2009
Violation Code:	6HV3102
Violation:	OPER. PERMIT NOT CURRENT/ONSITE
Violation Citation:	Current Operating Permit not available at facility. 25284(a),
	25286(a); 2712(i); 68.1003
Activity:	ACTIVE
De mait Numerie e r	400000
Permit Number:	109623
Update Date:	11/02/2012
Inspection Date:	07/10/2007
Violation Code:	6HV0201
Violation:	WASTE CONTAINER NOT CLOSED
Violation Citation:	Hazardous waste containers are not kept closed while in storage. CCR
	66265.173(a)
Activity:	ACTIVE

Database(s)

EDR ID Number EPA ID Number

### CHEMTRONICS INC (Continued)

MTRONICS INC (Continued)	100
Permit Number:	109623
Update Date:	11/02/2012
Inspection Date:	07/10/2007
Violation Code:	6HV0202
Violation:	WASTE CONTAINER W/O LABELS
Violation Citation:	Hazardous waste containers &/or tanks are missing labels, accumulation
	date and/or are improperly labeled. CCR 66262.34(a)(2);
A othinith in	66262.34(a)(3) & 66262.34(f)
Activity:	ACTIVE
Permit Number:	109623
Update Date:	11/02/2012
Inspection Date:	07/10/2007
Violation Code:	6HV1602
Violation:	P.E. ASSESSMENT REPORT NOT COMPLETE
Violation Citation:	Failed to provide adequate P.E. Assessment report for a HW tank
Violation Citation.	
A - 41: - 14:	system. 66265.191(g) or 66265.192(k) ACTIVE
Activity:	ACTIVE
Permit Number:	109623
Update Date:	11/02/2012
Inspection Date:	07/10/2007
Violation Code:	6HV1603
Violation:	NO 2ND CONTAINMENT FOR HW TANK
Violation Citation:	Failed to provide proper secondary containment and/or leak detection
	for Hazardous waste tank system. 66265.193(a)
Activity:	ACTIVE
Permit Number:	109623
Update Date:	11/02/2012
Inspection Date:	07/10/2007
Violation Code:	6HV1604
Violation:	2ND. CONTAINMENT NOT KEPT EMPTY
Violation Citation:	Secondary containment not kept empty. 66265.196(b)(c), 66265.194( c)
Activity:	ACTIVE
Permit Number:	109623
Update Date:	11/02/2012
Inspection Date:	07/10/2007
Violation Code:	6HV1605
Violation:	NO DAILY TANK INSPECTION/LOG
Violation Citation:	Failed to inspect and/or document daily HW tank system inspections.
	66265.195 ( c)
Activity:	ACTIVE
Permit Number:	109623
Update Date:	11/02/2012
Inspection Date:	10/14/2009
Violation Code:	6HV1711
Violation:	INADEQ./NO ONSITE UNIT INSPECTION SCHED.
Violation Citation:	Inadequate or no onsite written inspection schedule for containers,
	tanks, & equipment (must include inspections for safety equipment,
	emergency & security devices, specify problems checked for, and
	frequency of inspections). {For containers-CE: 25201.5(d)(4)&(5); CEL:
	25201.14(c)(1); CA: 25200.3(c)(5); PBR: 67450.3(c)(8)(B) &
	67450.3(c)(9)(A) & (D); 66265.15} (For tanks, also 66265.195)
Activity:	ACTIVE

Database(s)

EDR ID Number EPA ID Number

CHEMTRONICS INC (Continued)		100
Permit Number: Update Date: Inspection Date: Violation Code: Violation: Violation Citation:	109623 11/02/2012 10/14/2009 6HV1712 INADEQ./NO RECORDS OF UNIT INSPECTIONS Inadequate or no onsite records/logs of inspections conducted (must include dates, times, name of inspector, observations, and specifics of any needed repairs or corrective actions). (3 years for CE and PBR units, 5 years for CA). {CE: 25201.5(d)(4)&(5), 25201.14(c)(1); CA: 25200.3(c)(5)&(7); PBR: 67450.3(c)(8) & (9)(A) & (D), 66265.73(a)&(b)(1); 66265.15(b) & (d)}	
Activity:	ACTIVE	
Permit Number: Update Date: Inspection Date: Violation Code: Violation: Violation Citation:	109623 11/02/2012 10/14/2009 6HV1752 TREATMENT UNIT NOT PROPERLY MARKED Exterior of treatment unit was not permanently marked with facility ID number, an individual serial number, and name of the owner/operator. {67450.3(c)(7)}	
Activity:	ACTIVE	
Permit Number: Update Date: Inspection Date: Violation Code: Violation: Violation Citation:	109623 11/02/2012 05/31/2007 6HV1741 SECONDARY CONTAINMENT INADEQ/ABSENT Proper secondary containment is not provided or is not: compatible with stored waste, free of cracks & leaks, protecting containers from contact with accumulated liquid, capable of containing a 24 hour/25 year storm precipitation plus 10% volume of all containers, or 100% largest container volume, whichever is greater. {Containers: 66264.175(a)&(b) for CA: 25200.3( c)(4) for PBR: 67450.3( c)(9)} {Tank systems: 66265.193 and .194} ACTIVE	
Permit Number: Update Date: Inspection Date: Violation Code: Violation: Violation Citation:	109623 11/02/2012 05/31/2007 6HV1742 NO PE WRITTEN ASSESSMENT OBTAINED Facility has not obtained a written statement/assessment signed by an independent, California registered professional engineer (PE) certifying that tank system and secondary containment for tanks or containers meet all the design requirements of Title 22 CCR. For the CA tier, treatment in "containers" does not require a written statement signed by a PE for the containment area. {66264.175(c); & 66265.190 through 66265.202; PBR: 67450.3(c)(9) & (12); For CA 25200.3( c)(4)} ACTIVE	
Permit Number: Update Date: Inspection Date: Violation Code: Violation:	109623 11/02/2012 05/31/2007 6HV1756 WRITTEN ANALYSIS PLAN INADEQUATE/ABSENT	

EDR ID Number Database(s) EPA ID Number

## **CHEMTRONICS INC (Continued)**

EMIRONICS INC (Continued)		100
Violation Citation:	Written waste analysis plan does not exist or is inadequate in specifying parameters of analysis, testing methods, frequency of analysis and sampling methods used to obtain representative samples.	
Activity:	{66265.13(b) & 67450.3(c)(9)(A)} ACTIVE	
,		
Permit Number:	109623	
Update Date:	11/02/2012	
Inspection Date:	05/31/2007	
Violation Code:		
Violation:	HAZWASTE TANKS W/O P.E. ASSESSMENT Failed to obtain a P.E. assessment for hazardous waste tank system.	
Violation Citation:	66265.191(a) or 66265.192(a) ACTIVE	
Activity.		
Permit Number:	109623	
Update Date:	11/02/2012	
Inspection Date:	05/31/2007	
Violation Code:	6HV1712	
Violation:	INADEQ./NO RECORDS OF UNIT INSPECTIONS	
Violation Citation:	Inadequate or no onsite records/logs of inspections conducted (must include dates, times, name of inspector, observations, and specifics of any needed repairs or corrective actions). (3 years for CE and PBR units, 5 years for CA). {CE: 25201.5(d)(4)&(5), 25201.14(c)(1); CA: 25200.3(c)(5)&(7); PBR: 67450.3(c)(8) & (9)(A) & (D), 66265.73(a)&(b)(1); 66265.15(b) & (d)}	
Activity:	ACTIVE	
Permit Number:	109623	
Update Date:	11/02/2012	
Inspection Date:	05/31/2007	
Violation Code:	6HV1716	
Violation: Violation Citation:	INADEQ/NO WRITTEN UNIT OPERATING INSTR. Inadequate or no written operating instructions for treatment unit (must include for every unit: how to operate unit, how to perform waste treatment, and how to manage residuals AND records of the date volumes, and types of wastes treated). Records must be kept 3 years for CE; 5 years for CA; or until closure for PBR unit. {CE: 25201.5(d)(3)&(5); CEL: 25201.14(c)(1); CA: 25200.3(c)(6) & (7); PBR: 67450.3(c)(9)(D) and 66265.73(a) & (b)(1)}	
Activity:	ACTIVE	
Permit Number:	109623	
Update Date:	11/02/2012	
Inspection Date:	10/14/2009	
Violation Code:	6HV1602	
Violation:	P.E. ASSESSMENT REPORT NOT COMPLETE	
Violation Citation:	Failed to provide adequate P.E. Assessment report for a HW tank	
Activity:	system. 66265.191(g) or 66265.192(k) ACTIVE	
Permit Number:	109623	
Update Date:	11/02/2012	
Inspection Date:	10/14/2009	
Violation Code:	6HV1603	
Violation:	NO 2ND CONTAINMENT FOR HW TANK	
Violation Citation:	Failed to provide proper secondary containment and/or leak detection	

EDR ID Number Database(s) EPA ID Number

1000294639

#### CHEMTRONICS INC (Continued)

for Hazardous waste tank system. 66265.193(a) ACTIVE Activity: Permit Number: 109623 Update Date: 11/02/2012 Inspection Date: 10/14/2009 Violation Code: 6HV1605 Violation: NO DAILY TANK INSPECTION/LOG Violation Citation: Failed to inspect and/or document daily HW tank system inspections. 66265.195 (c) Activity: ACTIVE Permit Number: 109623 Update Date: 11/02/2012 Inspection Date: 10/14/2009 Violation Code: 6HV0138 NO TSDF SIGNED MANIFEST ONSITE Violation: Violation Citation: Generator has not maintained the required signed copy of the hazardous waste manifest from the TSD facility on site for review. CCR 66262.40(a) Activity: ACTIVE Permit Number: 109623 Update Date: 11/02/2012 Inspection Date: 10/14/2009 Violation Code: 6HV0141 Violation: **OPERATING TSDF W/O AUTHORIZATION** Violation Citation: Operating a Treatment, Storage, Disposal Facility without receiving written authorization from Cal-EPA. HSC 25201(a) Activity: ACTIVE Permit Number: 109623 Update Date: 11/02/2012 Inspection Date: 10/14/2009 Violation Code: 6HV0146 NO ERM EXEMPTION CLAIM DOCUMENTS Violation: Failed to have adequate records demonstrating claim of exemption for Violation Citation: Excluded Recyclable Material (ERM). 25143.2(f) & 66261.2(g) Activity: ACTIVE Permit Number: 109623 Update Date: 11/02/2012 Inspection Date: 10/14/2009 Violation Code: 6HV0304 WASTE DETERMINATION NOT MADE Violation: Violation Citation: Generator of a waste has not determined if that waste is a hazardous waste as defined by law. CCR 66262.11 & 66260.200( c) Activity: ACTIVE Permit Number: 109623 Update Date: 11/02/2012 Inspection Date: 10/14/2009 Violation Code: 6HV0222 Violation: DID NOT PROPERLY LABEL ERM Violation Citation: Failed to properly label ERM. 25143.9(a) ACTIVE Activity:

Database(s)

EDR ID Number EPA ID Number

# CHEMTRONICS INC (Continued)

	ĨŬ
Permit Number:	109623
Update Date:	11/02/2012
Inspection Date:	10/14/2009
Violation Code:	6HV0224
Violation:	MISMANAGED EMPTY CONTAINERS >5GALS.
Violation Citation:	Failed to mark date on empty container larger than 5 gallons and/or
A	manage it within one year. 66261.7(e) & (f).
Activity:	ACTIVE
Permit Number:	109623
Update Date:	11/02/2012
Inspection Date:	10/14/2009
Violation Code:	6HV0201
Violation:	WASTE CONTAINER NOT CLOSED
Violation Citation:	Hazardous waste containers are not kept closed while in storage. CCR
	66265.173(a)
Activity:	ACTIVE
Permit Number:	109623
Update Date:	11/02/2012
Inspection Date:	
•	10/14/2009
Violation Code:	
Violation:	WASTE CONTAINER W/O LABELS
Violation Citation:	Hazardous waste containers &/or tanks are missing labels, accumulation
	date and/or are improperly labeled. CCR 66262.34(a)(2);
	66262.34(a)(3) & 66262.34(f)
Activity:	ACTIVE
Permit Number:	109623
Update Date:	11/02/2012
Inspection Date:	10/14/2009
Violation Code:	6HV0209
Violation:	WASTE ONSITE >90/180/270 DAYS
Violation Citation:	Hazardous waste is stored in excess of allowable time period (90 days)
	without a State permit or written variance. CCR 25201(a) &
	66262.34(a)&( c)
Activity:	ACTIVE
/ ouvry.	Nonne
Permit Number:	109623
Update Date:	11/02/2012
Inspection Date:	10/14/2009
Violation Code:	
Violation:	2ND. CONTAINMENT NOT KEPT EMPTY
Violation Citation:	Secondary containment not kept empty. 66265.196(b)(c), 66265.194( c)
Activity:	ACTIVE
Permit Number:	109623
Update Date:	11/02/2012
Inspection Date:	10/14/2009
Violation Code:	6HV1741
Violation:	SECONDARY CONTAINMENT INADEQ/ABSENT
Violation Citation:	Proper secondary containment is not provided or is not: compatible
	with stored waste, free of cracks & leaks, protecting containers
	from contact with accumulated liquid, capable of containing a 24
	hour/25 year storm precipitation plus 10% volume of all containers, or
	100% largest container volume, whichever is greater. {Containers:
	66264.175(a)&(b) for CA: 25200.3( c)(4) for PBR: 67450.3( c)(9)}
	$00204.170(a)a(b) 101 OA. 20200.0(0)(4) 101 FDR. 07400.0(0)(9)}$

Database(s) EPA ID N

EDR ID Number EPA ID Number

1000294639

# CHEMTRONICS INC (Continued)

intronics inc (continued)		10002
	{Tank systems: 66265.193 and .194}	
Activity:	ACTIVE	
Permit Number:	109623	
Update Date:	11/02/2012	
Inspection Date:	10/14/2009	
Violation Code:	6HV1742	
Violation:	NO PE WRITTEN ASSESSMENT OBTAINED	
Violation Citation:	Facility has not obtained a written statement/assessment signed by an independent, California registered professional engineer (PE) certifying that tank system and secondary containment for tanks or	
	containers meet all the design requirements of Title 22 CCR. For the CA tier, treatment in "containers" does not require a written	
	statement signed by a PE for the containment area. {66264.175(c); & 66265.190 through 66265.202; PBR: 67450.3(c)(9) & (12); For CA	
	25200.3( c)(4)}	
Activity:	ACTIVE	
Permit Number:	109623	
Update Date:	11/02/2012	
Inspection Date:	10/14/2009	
Violation Code:	6HV1756	
Violation:	WRITTEN ANALYSIS PLAN INADEQUATE/ABSENT	
Violation Citation:	Written waste analysis plan does not exist or is inadequate in	
	specifying parameters of analysis, testing methods, frequency of	
	analysis and sampling methods used to obtain representative samples.	
	{66265.13(b) & 67450.3(c)(9)(A)}	
Activity:	ACTIVE	
Permit Number:	109623	
Update Date:	11/02/2012	
Inspection Date:	04/22/2005	
Violation Code:	6HV0202	
Violation:	WASTE CONTAINER W/O LABELS	
Violation Citation:	Hazardous waste containers &/or tanks are missing labels, accumulation	n
	date and/or are improperly labeled. CCR 66262.34(a)(2);	
	66262.34(a)(3) & 66262.34(f)	
Activity:	ACTIVE	
Activity.		
Permit Number:	109623	
Update Date:	11/02/2012	
Inspection Date:	04/22/2005	
Violation Code:	6HV0210	
Violation:	DID NOT CLEAN SPILL TO FLOOR	
Violation Citation:	Failure to clean up hazardous waste off of floor surface. 66262.10b	
Activity:	ACTIVE	
Permit Number:	109623	
Update Date:	11/02/2012	
Inspection Date:	04/22/2005	
Violation Code:	6HV0301	
Violation:	HAZWASTE:UNAUTHORIZED DISPOSAL	
Violation Citation:	Disposal or causing the disposal of hazardous waste to an unauthorize	d
	point (ground, storm drain, sewer system, trash, or air). HSC	~
	25189.5(a) or 25189(d)	
Activity:	ACTIVE	
Aduvity.		

Database(s)

EDR ID Number EPA ID Number

### **CHEMTRONICS INC (Continued)**

MTRONICS INC (Continued)		10
Permit Number:	109623	
Update Date:	11/02/2012	
Inspection Date:	04/22/2005	
Violation Code:	6HV0401	
Violation:	TRAINING RECORDS UNAVAILABLE	
Violation Citation:	Personnel training records are not maintained to document compliance	
	with requirements for current and former employees. CCR	
	66265.16(d)&(e)	
Activity:	ACTIVE	
Permit Number:	109623	
Update Date:	11/02/2012	
Inspection Date:	04/22/2005	
Violation Code:	6HV1011	
Violation:	TRAINING RECORDS NOT AVAILABLE	
Violation Citation:	Personnel training records not available. 19 CCR 2732	
Activity:	ACTIVE	
-		
Permit Number:	109623	
Update Date:	11/02/2012	
Inspection Date:	04/22/2005	
Violation Code:	6HV1602	
Violation:	P.E. ASSESSMENT REPORT NOT COMPLETE	
Violation Citation:	Failed to provide adequate P.E. Assessment report for a HW tank	
	system. 66265.191(g) or 66265.192(k)	
Activity:	ACTIVE	
Permit Number:	109623	
Update Date:	11/02/2012	
Inspection Date:	04/22/2005	
Violation Code:	6HV1603	
Violation:	NO 2ND CONTAINMENT FOR HW TANK	
Violation Citation:	Failed to provide proper secondary containment and/or leak detection	
	for Hazardous waste tank system. 66265.193(a)	
Activity:	ACTIVE	
Permit Number:	109623	
Update Date:	11/02/2012	
Inspection Date:	04/22/2005	
Violation Code:	6HV1604	
Violation:	2ND. CONTAINMENT NOT KEPT EMPTY	
Violation Citation:	Secondary containment not kept empty. 66265.196(b)(c), 66265.194(c)	)
Activity:	ACTIVE	
Permit Number:	109623	
Update Date:	11/02/2012	
Inspection Date:	04/22/2005	
Violation Code:	6HV1605	
Violation:	NO DAILY TANK INSPECTION/LOG	
Violation Citation:	Failed to inspect and/or document daily HW tank system inspections.	
	66265.195 ( c)	
Activity:	ACTIVE	
,		
Permit Number:	109623	
Update Date:	11/02/2012	
Inspection Date:	04/22/2005	
Violation Code:	6HV1609	

EDR ID Number Database(s) EPA ID Number

CHEMTRONICS INC (Continued)	1000294639
Violation:	IMPROPER USE OF HW TANK SYSTEM
Violation Citation:	Failed to remove unfit hazardous waste tank system from service. 66265.196
Activity:	ACTIVE
UST:	
UST Name:	UNDERGROUND TANK 109623 T001
Last Update:	2012-11-02 14:17:38
Permit Number:	109623
Tank Type:	SINGLE WALL
Additional Id:	1
Capacity Gallons:	75000
UST Contents:	Not reported
Other Content Info:	SEE FILE FOR CONTENTS
Reg Status:	EXEMPT
Remove Close Date:	Not reported
Year Installed:	1982-01-01 00:00:00
Pipe Type:	Not reported
Delivery System: Monitor Code:	Not reported 90
UST Monitor Method:	NO MONITORING ALTERNATIVE SELECTED. VERIFY AND ENTER MONITORING
	ALTERNATIVE DURING INSPECTION.
UST Name:	UNDERGROUND TANK 109623 T002
Last Update:	2012-11-02 14:17:38
Permit Number:	109623
Tank Type:	SINGLE WALL
Additional Id:	2
Capacity Gallons:	9000
UST Contents:	Not reported
Other Content Info:	SEE FILE FOR CONTENTS
Reg Status:	EXEMPT
Remove Close Date:	Not reported
Year Installed:	1978-01-01 00:00:00
Pipe Type: Delivery System:	Not reported
Monitor Code:	Not reported 24
UST Monitor Method:	VISUAL MONITORING: DAILY (MINIMUM) LOG OF INSPECTIONS
News	
Name:	GKN AEROSPACE CHEM-TRONICS INC
Address:	1150 W BRADLEY AV
City,State,Zip: Permit Number:	EL CAJON, CA 92020 109623
Business Type:	6HK49
EPA Id Number:	CAD990845513
APN:	387-110-47-00
Last HMMD Inspection:	12/03/2009
Facility Telephone:	619-448-2320
Permit Status:	OPEN
Permit Expiration:	01/31/2013
Date Last Updated:	11/02/2012
Facility Owner:	CHEM-TRONICS INC
Facility Mailing Address:	P O BOX 1604
Facility Mailing City:	EL CAJON
Facility Mailing State:	CA
Facility Mailing Zip:	92020-

Database(s)

EDR ID Number EPA ID Number

1000294639

# CHEMTRONICS INC (Continued)

HEMIRONICS INC (Continued)	
UST Owner:	CHEM-TRONICS INC
Handle Regulated Hazmat:	Y
Own Or Operate UST:	Not reported
Subject To APSA:	Not reported
Generate Haz Waste:	Y
Treat Haz Waste:	Y
Generate Medical Waste:	Y
Inventory Active Permits (not SQG	Medical):
Permit Number:	109623
Update Date:	11/02/2012
Case Number:	98-56-6
Name:	1-CHLORO-4-(TRIFLUOROMETHYL)-BENZENE
Other Information:	OXSOL 100
Material Waste:	Material
Hazardous Categories 1:	ACUTE
Hazardous Categories 2:	Not reported
-	
Permit Number:	109623
Update Date:	11/02/2012
Case Number:	Not reported
Name:	50/50 BLEND SOLVENT (TOLUENE 50% ALCOHOL 50%)
Other Information:	
Material Waste:	Not reported
	Material
Hazardous Categories 1:	FIRE
Hazardous Categories 2:	ACUTE
Denvil Merchan	400000
Permit Number:	109623
Update Date:	11/02/2012
Case Number:	98-56-6
Name:	AC-824-ST-1A-0 MASKANT (80% OXSOL 100)
Other Information:	Not reported
Material Waste:	Material
Hazardous Categories 1:	FIRE
Hazardous Categories 2:	ACUTE
Permit Number:	109623
Update Date:	11/02/2012
Case Number:	67-64-1
Name:	ACETONE
Other Information:	Not reported
Material Waste:	Material
Hazardous Categories 1:	FIRE
Hazardous Categories 2:	ACUTE
	NOOTE
Permit Number:	109623
Update Date:	11/02/2012
Case Number:	74-86-2
Name:	ACETYLENE GAS
Other Information:	Not reported
Material Waste:	I I I I I I I I I I I I I I I I I I I
	Material
Hazardous Categories 1:	
Hazardous Categories 2:	PRESSURE RELEASE
Permit Number:	109623
Update Date:	11/02/2012
Case Number:	Not reported
Name:	ACID CLEANERS (CHEM BRITE)

Database(s)

EDR ID Number EPA ID Number

#### CHEMTRONICS INC (Continued)

Other Information: HF 10% & NITRIC 40% Material Waste: Material Hazardous Categories 1: ACUTE Hazardous Categories 2: Not reported 109623 Permit Number: Update Date: 11/02/2012 Case Number: MIXTURE Name: ACRYLIC PAINTS- WATER BASED Other Information: Not reported Material Waste: Material Hazardous Categories 1: ACUTE Hazardous Categories 2: Not reported Permit Number: 109623 Update Date: 11/02/2012 Case Number: Not reported Name: ACTIVOL 1357 (SURFACTANT) Other Information: Not reported Material Waste: Material Hazardous Categories 1: ACUTE Hazardous Categories 2: Not reported Permit Number: 109623 Update Date: 11/02/2012 Case Number: 1310-73-2 Name: ALKALINE CLEANING SOLUTIONS N.O.S. Other Information: 50% NAOH Material Waste: Material Hazardous Categories 1: ACUTE Hazardous Categories 2: Not reported Permit Number: 109623 Update Date: 11/02/2012 Case Number: 1302-62-1 ALMANDITE GARNET Name: Other Information: GARNET ABRASIVE SAND Material Waste: Material Hazardous Categories 1: CHRONIC Hazardous Categories 2: Not reported Permit Number: 109623 Update Date: 11/02/2012 Case Number: Not reported Name: ALMCO 2260D FINISHING COMPOUND (SURFACTANT) Other Information: Not reported Material Waste: Material Hazardous Categories 1: ACUTE Hazardous Categories 2: Not reported 109623 Permit Number: Update Date: 11/02/2012 Case Number: 1344-28-1 Name: ALUMINUM OXIDE, BLAST GRIT Other Information: Not reported Material Waste: Material Hazardous Categories 1: CHRONIC

Database(s)

EDR ID Number EPA ID Number

# CHEMTRONICS INC (Continued)

Hazardous Categories 2:	Not reported
Permit Number: Update Date: Case Number:	109623 11/02/2012 MIXTURE
Name:	ARDOX 9814 FLUORESCENT DYE PENETRANT
Other Information:	Not reported
Material Waste:	Material ACUTE
Hazardous Categories 1: Hazardous Categories 2:	Not reported
Permit Number:	109623
Update Date:	11/02/2012
Case Number:	MIXTURE
Name: Other Information:	ARDOX 9881 EMULSIFIER Not reported
Material Waste:	Material
Hazardous Categories 1:	ACUTE
Hazardous Categories 2:	Not reported
Permit Number:	109623
Update Date:	11/02/2012
Case Number: Name:	MIXTURE ARDROX 9704 FLUORESCENT DYE PENETRANT
Other Information:	Not reported
Material Waste:	Material
Hazardous Categories 1:	ACUTE
Hazardous Categories 2:	Not reported
Denneit Numerie en	100622
Permit Number:	109623
Update Date:	11/02/2012
Update Date: Case Number:	11/02/2012 Not reported
Update Date:	11/02/2012
Update Date: Case Number: Name: Other Information: Material Waste:	11/02/2012 Not reported ARDROX TRACER TECH 9134D FLOURESCENT DYE PENETRANT
Update Date: Case Number: Name: Other Information: Material Waste: Hazardous Categories 1:	11/02/2012 Not reported ARDROX TRACER TECH 9134D FLOURESCENT DYE PENETRANT Not reported Material ACUTE
Update Date: Case Number: Name: Other Information: Material Waste:	11/02/2012 Not reported ARDROX TRACER TECH 9134D FLOURESCENT DYE PENETRANT Not reported Material
Update Date: Case Number: Name: Other Information: Material Waste: Hazardous Categories 1: Hazardous Categories 2: Permit Number:	11/02/2012 Not reported ARDROX TRACER TECH 9134D FLOURESCENT DYE PENETRANT Not reported Material ACUTE Not reported 109623
Update Date: Case Number: Name: Other Information: Material Waste: Hazardous Categories 1: Hazardous Categories 2: Permit Number: Update Date:	11/02/2012 Not reported ARDROX TRACER TECH 9134D FLOURESCENT DYE PENETRANT Not reported Material ACUTE Not reported 109623 11/02/2012
Update Date: Case Number: Name: Other Information: Material Waste: Hazardous Categories 1: Hazardous Categories 2: Permit Number:	11/02/2012 Not reported ARDROX TRACER TECH 9134D FLOURESCENT DYE PENETRANT Not reported Material ACUTE Not reported 109623 11/02/2012 7440-37-1
Update Date: Case Number: Name: Other Information: Material Waste: Hazardous Categories 1: Hazardous Categories 2: Permit Number: Update Date: Case Number:	11/02/2012 Not reported ARDROX TRACER TECH 9134D FLOURESCENT DYE PENETRANT Not reported Material ACUTE Not reported 109623 11/02/2012
Update Date: Case Number: Name: Other Information: Material Waste: Hazardous Categories 1: Hazardous Categories 2: Permit Number: Update Date: Case Number: Name: Other Information: Material Waste:	11/02/2012 Not reported ARDROX TRACER TECH 9134D FLOURESCENT DYE PENETRANT Not reported Material ACUTE Not reported 109623 11/02/2012 7440-37-1 ARGON GAS, BULK Not reported Material
Update Date: Case Number: Name: Other Information: Material Waste: Hazardous Categories 1: Hazardous Categories 2: Permit Number: Update Date: Case Number: Name: Other Information: Material Waste: Hazardous Categories 1:	11/02/2012 Not reported ARDROX TRACER TECH 9134D FLOURESCENT DYE PENETRANT Not reported Material ACUTE Not reported 109623 11/02/2012 7440-37-1 ARGON GAS, BULK Not reported Material PRESSURE RELEASE
Update Date: Case Number: Name: Other Information: Material Waste: Hazardous Categories 1: Hazardous Categories 2: Permit Number: Update Date: Case Number: Name: Other Information: Material Waste:	11/02/2012 Not reported ARDROX TRACER TECH 9134D FLOURESCENT DYE PENETRANT Not reported Material ACUTE Not reported 109623 11/02/2012 7440-37-1 ARGON GAS, BULK Not reported Material
Update Date: Case Number: Name: Other Information: Material Waste: Hazardous Categories 1: Hazardous Categories 2: Permit Number: Update Date: Case Number: Name: Other Information: Material Waste: Hazardous Categories 1: Hazardous Categories 2: Permit Number:	11/02/2012 Not reported ARDROX TRACER TECH 9134D FLOURESCENT DYE PENETRANT Not reported Material ACUTE Not reported 109623 11/02/2012 7440-37-1 ARGON GAS, BULK Not reported Material PRESSURE RELEASE ACUTE 109623
Update Date: Case Number: Name: Other Information: Material Waste: Hazardous Categories 1: Hazardous Categories 2: Permit Number: Update Date: Case Number: Name: Other Information: Material Waste: Hazardous Categories 1: Hazardous Categories 2: Permit Number: Update Date:	11/02/2012 Not reported ARDROX TRACER TECH 9134D FLOURESCENT DYE PENETRANT Not reported Material ACUTE Not reported 109623 11/02/2012 7440-37-1 ARGON GAS, BULK Not reported Material PRESSURE RELEASE ACUTE 109623 11/02/2012
Update Date: Case Number: Name: Other Information: Material Waste: Hazardous Categories 1: Hazardous Categories 2: Permit Number: Update Date: Case Number: Name: Other Information: Material Waste: Hazardous Categories 1: Hazardous Categories 2: Permit Number: Update Date: Case Number: Update Date: Case Number:	11/02/2012 Not reported ARDROX TRACER TECH 9134D FLOURESCENT DYE PENETRANT Not reported Material ACUTE Not reported 109623 11/02/2012 7440-37-1 ARGON GAS, BULK Not reported Material PRESSURE RELEASE ACUTE 109623 11/02/2012 7440-37-1
Update Date: Case Number: Name: Other Information: Material Waste: Hazardous Categories 1: Hazardous Categories 2: Permit Number: Update Date: Case Number: Name: Other Information: Material Waste: Hazardous Categories 1: Hazardous Categories 2: Permit Number: Update Date:	11/02/2012 Not reported ARDROX TRACER TECH 9134D FLOURESCENT DYE PENETRANT Not reported Material ACUTE Not reported 109623 11/02/2012 7440-37-1 ARGON GAS, BULK Not reported Material PRESSURE RELEASE ACUTE 109623 11/02/2012
Update Date: Case Number: Name: Other Information: Material Waste: Hazardous Categories 1: Hazardous Categories 2: Permit Number: Update Date: Case Number: Name: Other Information: Material Waste: Hazardous Categories 1: Hazardous Categories 2: Permit Number: Update Date: Case Number: Update Date: Case Number: Name:	11/02/2012 Not reported ARDROX TRACER TECH 9134D FLOURESCENT DYE PENETRANT Not reported Material ACUTE Not reported 109623 11/02/2012 7440-37-1 ARGON GAS, BULK Not reported Material PRESSURE RELEASE ACUTE 109623 11/02/2012 7440-37-1 ARGON GAS, CYLINDER
Update Date: Case Number: Name: Other Information: Material Waste: Hazardous Categories 1: Hazardous Categories 2: Permit Number: Update Date: Case Number: Name: Other Information: Material Waste: Hazardous Categories 1: Hazardous Categories 2: Permit Number: Update Date: Case Number: Update Date: Case Number: Name: Other Information: Material Waste: Hazardous Categories 1:	11/02/2012 Not reported ARDROX TRACER TECH 9134D FLOURESCENT DYE PENETRANT Not reported Material ACUTE Not reported 109623 11/02/2012 7440-37-1 ARGON GAS, BULK Not reported Material PRESSURE RELEASE ACUTE 109623 11/02/2012 7440-37-1 ARGON GAS, CYLINDER Not reported Material PRESSURE RELEASE
Update Date: Case Number: Name: Other Information: Material Waste: Hazardous Categories 1: Hazardous Categories 2: Permit Number: Update Date: Case Number: Name: Other Information: Material Waste: Hazardous Categories 1: Hazardous Categories 2: Permit Number: Update Date: Case Number: Update Date: Case Number: Name: Other Information: Material Waste:	11/02/2012 Not reported ARDROX TRACER TECH 9134D FLOURESCENT DYE PENETRANT Not reported Material ACUTE Not reported 109623 11/02/2012 7440-37-1 ARGON GAS, BULK Not reported Material PRESSURE RELEASE ACUTE 109623 11/02/2012 7440-37-1 ARGON GAS, CYLINDER Not reported Material

Database(s)

EDR ID Number EPA ID Number

#### CHEMTRONICS INC (Continued)

#### 1000294639

Update Date: 11/02/2012 Not reported Case Number: ARGON, HELIUM, NITROGEN Name: Other Information: MIXED GASES, INERT (SPECIALTY WELDING GASES) Material Waste: Material Hazardous Categories 1: ACUTE Hazardous Categories 2: Not reported Permit Number: 109623 Update Date: 11/02/2012 Case Number: Not reported BLASOCUT 2000 CF MACHINE TOOL COOLANT Name: Other Information: Not reported Material Waste: Material Hazardous Categories 1: ACUTE Hazardous Categories 2: Not reported Permit Number: 109623 Update Date: 11/02/2012 Case Number: 1305-62-0 Name: CALCIUM HYDROXIDE SOLUTION Other Information: Not reported Material Waste: Material Hazardous Categories 1: ACUTE Hazardous Categories 2: Not reported Permit Number: 109623 Update Date: 11/02/2012 Case Number: 124-38-9 CARBON DIOXIDE CYLINDER Name: Other Information: Not reported Material Waste: Material Hazardous Categories 1: PRESSURE RELEASE Hazardous Categories 2: Not reported 109623 Permit Number: Update Date: 11/02/2012 Case Number: Not reported CAUSTIC ETCHANT Name: 25% NAOH, 25% NANO3 Other Information: Material Material Waste: Hazardous Categories 1: ACUTE Hazardous Categories 2: Not reported 109623 Permit Number: Update Date: 11/02/2012 Case Number: 1310-73-2 CAUSTIC SODA LIQUID Name: Other Information: 50 % NAOH (AST & STEEL DRUM) Material Waste: Material Hazardous Categories 1: REACTIVE Hazardous Categories 2: ACUTE Permit Number: 109623 Update Date: 11/02/2012 Case Number: Not reported Name: CHROMIC ACID

Map ID Direction Distance Elevation Site MAP FINDINGS

Database(s) EPA

EDR ID Number EPA ID Number

1000294639

## CHEMTRONICS INC (Continued)

EMTRONICS INC (Continued)	
Other Information:	ALODINE 1200 (CHEMICAL CONVERSION COATING)
Material Waste:	Material
Hazardous Categories 1:	CHRONIC
Hazardous Categories 2:	Not reported
-	
Permit Number:	109623
Update Date:	11/02/2012
Case Number:	Not reported
Name:	DASCOOL 2003A COOLANT WATER SOLUBLE OIL
Other Information:	Not reported
Material Waste:	Material
Hazardous Categories 1:	ACUTE
Hazardous Categories 2:	Not reported
	100000
Permit Number:	109623
Update Date:	11/02/2012
Case Number:	Not reported
Name:	
Other Information:	7% NITRIC, 5% FERRIC SULFATE
Material Waste:	Material
Hazardous Categories 1:	ACUTE
Hazardous Categories 2:	Not reported
Permit Number:	109623
Update Date:	11/02/2012
, Case Number:	68476-34-6
Name:	DIESEL FUEL OIL
Other Information:	Not reported
Material Waste:	Material
Hazardous Categories 1:	FIRE
Hazardous Categories 2:	ACUTE
	100000
Permit Number:	109623
Update Date:	11/02/2012
Case Number:	5989-27-5
Name: Other Information:	D-LIMONENE 90% CITRUS STRIPPER/ CLEANER
Material Waste:	Material
Hazardous Categories 1:	ACUTE
Hazardous Categories 1. Hazardous Categories 2:	Not reported
	Not reported
Permit Number:	109623
Update Date:	11/02/2012
, Case Number:	Not reported
Name:	ENAMEL PAINTS
Other Information:	Not reported
Material Waste:	Material
Hazardous Categories 1:	FIRE
Hazardous Categories 2:	ACUTE
	400000
Permit Number:	109623
Update Date:	11/02/2012
Case Number:	
Name:	
Other Information: Material Waste:	10 % NITRIC, 3% HF
Hazardous Categories 1:	Material ACUTE
nazaruous valeguiles 1.	AUUIL

Database(s)

EDR ID Number EPA ID Number

# **CHEMTRONICS INC (Continued)**

Hazardous Categories 2:	Not reported
Permit Number:	109623
Update Date:	11/02/2012
Case Number:	Not reported
Name:	ETCHANTS, ACID, INCONEL
Other Information:	35% HCL, 1% HF, 1% CR, 1% NI
Material Waste:	Material
Hazardous Categories 1:	ACUTE
Hazardous Categories 2:	Not reported
Permit Number:	109623
Update Date:	11/02/2012
Case Number:	107-21-1
Name:	ETHYLENE GLYCOL
Other Information:	ANTIFREEZE
Material Waste:	Material
Hazardous Categories 1:	ACUTE
Hazardous Categories 2:	Not reported
Permit Number:	109623
Update Date:	11/02/2012
Case Number:	MXTURE
Name:	EXXON MOBILE DTE LUBRICATION OILS
Other Information:	Not reported
Material Waste:	Material
Hazardous Categories 1:	FIRE
Hazardous Categories 2:	Not reported
Permit Number:	109623
Update Date:	11/02/2012
Case Number:	MIXTURE
Name:	EXXON MOBILE VACTRA OILS 1,2,3,4
Other Information:	Not reported
Material Waste:	Material
Hazardous Categories 1:	FIRE
Hazardous Categories 2:	Not reported
Case Number:	MIXTURE
Name:	EXXON MOBILE VACTRA OILS 1,2,3,4
Other Information:	Not reported
Material Waste:	Material
Hazardous Categories 1:	FIRE
Case Number:	MIXTURE
Name:	EXXON MOBILE VACTRA OILS 1,2,3,4
Other Information:	Not reported
Material Waste:	Material
Hazardous Categories 1:	FIRE
Hazardous Categories 2:	Not reported
Permit Number:	109623
Update Date:	11/02/2012
Case Number:	7705-08-0
Name:	FERRIC CHLORIDE
Other Information:	Not reported
Material Waste:	Material
Hazardous Categories 1:	ACUTE

Database(s)

EDR ID Number EPA ID Number

## **CHEMTRONICS INC (Continued)**

EMTRONICS INC (Continued)	
Update Date:	11/02/2012
Case Number:	65997-17-3
Name:	GLASS IMPACT BEADS
Other Information:	SODA-LIME GLASS
Material Waste:	Material
Hazardous Categories 1:	CHRONIC
Hazardous Categories 2:	Not reported
Permit Number:	109623
Update Date:	11/02/2012
Case Number:	8002-05-9
Name:	HEAVY PETROLEUM LUBRICATING OILS, VARIOUS
Other Information:	Not reported
Material Waste:	Material
Hazardous Categories 1:	ACUTE
Hazardous Categories 2:	Not reported
Permit Number:	109623
Update Date:	11/02/2012
Case Number:	7727-37-9
Name:	HELIUM GAS-BULK
Other Information:	Not reported
Material Waste:	Material
Hazardous Categories 1:	PRESSURE RELEASE
Hazardous Categories 2:	ACUTE
-	
Permit Number:	109623
Update Date:	11/02/2012
Case Number:	Not reported
Name:	HIGH PRESSURE AIR, SPECIAL GRADES
Other Information:	Not reported
Material Waste:	Material
Hazardous Categories 1:	PRESSURE RELEASE
Hazardous Categories 2:	Not reported
Permit Number:	109623
Update Date:	11/02/2012
Case Number:	Not reported
Name:	HONING OIL
Other Information:	Not reported
Material Waste:	Material
Hazardous Categories 1:	FIRE
Hazardous Categories 2:	ACUTE
Permit Number:	109623
Update Date:	11/02/2012
Case Number:	
Name:	HYDROCHLORIC ACID 35% (MURIATIC ACID)
Other Information:	Not reported
Material Waste:	
Hazardous Categories 1:	REACTIVE
Hazardous Categories 2:	ACUTE
Permit Number:	109623
Update Date:	11/02/2012
Case Number:	7664-39-3
Name:	HYDROFLUORIC ACID 49%

Database(s)

EDR ID Number EPA ID Number

#### CHEMTRONICS INC (Continued)

Other Information: Not reported Material Waste: Material REACTIVE Hazardous Categories 1: Hazardous Categories 2: ACUTE 109623 Permit Number: Update Date: 11/02/2012 Case Number: 1333-74-0 Name: HYDROGEN GAS Other Information: Not reported Material Waste: Material Hazardous Categories 1: FIRE PRESSURE RELEASE Hazardous Categories 2: Permit Number: 109623 Update Date: 11/02/2012 Case Number: 64742-65-0 HYDROTEX AIR COMPRESSOR OIL Name: Other Information: Not reported Material Waste: Material Hazardous Categories 1: FIRE Hazardous Categories 2: ACUTE Permit Number: 109623 Update Date: 11/02/2012 Case Number: 67-63-0 Name: ISOPROPYL ALCOHOL, ANHYDROUS Other Information: Not reported Material Waste: Material Hazardous Categories 1: FIRE Hazardous Categories 2: ACUTE Permit Number: 109623 Update Date: 11/02/2012 8008-20-6 Case Number: KEROSENE Name: Other Information: Not reported Material Waste: Material Hazardous Categories 1: FIRE Hazardous Categories 2: ACUTE Permit Number: 109623 Update Date: 11/02/2012 Case Number: Not reported LPS GREASELESS LUBRICANTS Name: Other Information: Not reported Material Waste: Material Hazardous Categories 1: FIRE Hazardous Categories 2: ACUTE Permit Number: 109623 Update Date: 11/02/2012 Case Number: Not reported Name: METEX M629 SALT Other Information: Not reported Material Waste: Material Hazardous Categories 1: ACUTE

Database(s)

EDR ID Number EPA ID Number

#### CHEMTRONICS INC (Continued)

Hazardous Categories 2: Not reported Permit Number: 109623 Update Date: 11/02/2012 Case Number: 7697-37-2 NITRIC ACID 67% Name: Other Information: Not reported Material Waste: Material Hazardous Categories 1: REACTIVE Hazardous Categories 2: ACUTE Permit Number: 109623 Update Date: 11/02/2012 Case Number: 7727-37-9 Name: NITROGEN GAS Other Information: Not reported Material Waste: Material PRESSURE RELEASE Hazardous Categories 1: Hazardous Categories 2: ACUTE Permit Number: 109623 Update Date: 11/02/2012 Case Number: 14808-60-7 Name: NOVACITE 200 Other Information: SILICA POWDER Material Waste: Material Hazardous Categories 1: CHRONIC Not reported Hazardous Categories 2: Permit Number: 109623 11/02/2012 Update Date: Case Number: Not reported Name: OIL - BASE Other Information: CRODA FLUID PRESERVATIVE OIL Material Waste: Material Hazardous Categories 1: ACUTE Hazardous Categories 2: Not reported 109623 Permit Number: Update Date: 11/02/2012 Case Number: 7782-44-7 OXYGEN, GAS Name: Other Information: Not reported Material Waste: Material Hazardous Categories 1: REACTIVE Hazardous Categories 2: PRESSURE RELEASE Permit Number: 109623 Update Date: 11/02/2012 Case Number: Not reported PHOTO-FIXER, DEVELOPER, CLEANER Name: Other Information: Not reported Material Waste: Material Hazardous Categories 1: ACUTE Hazardous Categories 2: Not reported

Permit Number:

Database(s)

EDR ID Number EPA ID Number

#### CHEMTRONICS INC (Continued)

Update Date: 11/02/2012 Case Number: 7447-40-7 POTASSIUM CHLORIDE Name: Other Information: Not reported Material Waste: Material Hazardous Categories 1: ACUTE Hazardous Categories 2: Not reported Permit Number: 109623 Update Date: 11/02/2012 Case Number: 16919-27-0 Name: POTASSIUM TITANIUM HEXAFLUORIDE Other Information: Not reported Material Waste: Material Hazardous Categories 1: ACUTE Hazardous Categories 2: Not reported 109623 Permit Number: Update Date: 11/02/2012 Case Number: 74-98-6 Name: PROPANE Other Information: Not reported Material Material Waste: Hazardous Categories 1: FIRE PRESSURE RELEASE Hazardous Categories 2: Permit Number: 109623 Update Date: 11/02/2012 Case Number: 6381-59-5 ROCHELLE SALTS Name: Other Information: Not reported Material Waste: Material Hazardous Categories 1: ACUTE Hazardous Categories 2: Not reported Permit Number: 109623 Update Date: 11/02/2012 Case Number: 497-19-8 SODIUM CARBONATE (SODA ASH) Name: Other Information: Not reported Material Material Waste: Hazardous Categories 1: ACUTE Hazardous Categories 2: Not reported 109623 Permit Number: Update Date: 11/02/2012 Case Number: 7631-99-4 Name: SODIUM NITRATE Other Information: Not reported Material Material Waste: Hazardous Categories 1: ACUTE Hazardous Categories 2: Not reported Permit Number: 109623 Update Date: 11/02/2012 Case Number: 7664-93-9 Name: SULFURIC ACID

Database(s)

EDR ID Number EPA ID Number

#### CHEMTRONICS INC (Continued)

Other Information: Not reported Material Waste: Material REACTIVE Hazardous Categories 1: Hazardous Categories 2: ACUTE 109623 Permit Number: Update Date: 11/02/2012 Case Number: 108-88-3 Name: TOLUENE Other Information: Not reported Material Waste: Material Hazardous Categories 1: FIRE ACUTE Hazardous Categories 2: Permit Number: 109623 Update Date: 11/02/2012 Case Number: MIXTURE Name: TRIM MICROSOL 585XT, MACHINE TOOL COLLANT Other Information: Not reported Material Waste: Material Hazardous Categories 1: ACUTE Hazardous Categories 2: Not reported Permit Number: 109623 Update Date: 11/02/2012 Case Number: Not reported Name: TURCO 4215 NC-LT ALKALINE CLEANER Other Information: Not reported Material Waste: Material Hazardous Categories 1: ACUTE Hazardous Categories 2: Not reported Permit Number: 109623 Update Date: 11/02/2012 Case Number: Not reported TURCO LIQUID SMUT-GO Name: Other Information: Not reported Material Waste: Material Hazardous Categories 1: ACUTE Hazardous Categories 2: Not reported Permit Number: 109623 Update Date: 11/02/2012 Case Number: Not reported **TURCO T-4181** Name: Other Information: Not reported Material Waste: Material Hazardous Categories 1: ACUTE Hazardous Categories 2: Not reported Permit Number: 109623 Update Date: 11/02/2012 Case Number: Not reported VACUUM OILS (PETROLEUM BASE) Name: Other Information: Not reported Material Waste: Material Hazardous Categories 1: FIRE

Database(s)

EDR ID Number EPA ID Number

#### CHEMTRONICS INC (Continued)

Hazardous Categories 2: ACUTE 109623 Permit Number: Update Date: 11/02/2012 Case Number: Not reported VITRO KLENE (SODIUM HYDROXIDE SOLUTION) Name: Other Information: Not reported Material Waste: Material Hazardous Categories 1: ACUTE Hazardous Categories 2: Not reported Permit Number: 109623 Update Date: 11/02/2012 Case Number: Not reported VITRO-KLENE Name: Other Information: Not reported Material Material Waste: Hazardous Categories 1: ACUTE Hazardous Categories 2: Not reported Permit Number: 109623 Update Date: 11/02/2012 Case Number: Not reported Name: WASTE 131 AQUEOUS SOL'N W/REACTIVE ANION Other Information: METAL PLASMA DUST W/H2O Material Waste: Waste Hazardous Categories 1: Not reported Not reported Hazardous Categories 2: Permit Number: 109623 11/02/2012 Update Date: Case Number: Not reported Name: WASTE 135 UNSPECIFIED AQUEOUS SOL'N Other Information: AQUEOUS PARTS WASHERS (134) Material Waste: Waste Hazardous Categories 1: Not reported Hazardous Categories 2: Not reported 109623 Permit Number: Update Date: 11/02/2012 Case Number: Not reported WASTE 141 OFF-SPEC, AGED, SURPL INORGANICS Name: Other Information: ARDROX PENETRANT Material Waste: Waste Hazardous Categories 1: Not reported Hazardous Categories 2: Not reported Permit Number: 109623 Update Date: 11/02/2012 Case Number: Not reported WASTE 141 OFF-SPEC, AGED, SURPL INORGANICS Name: Other Information: SERMETEL W/CR Material Waste: Waste Hazardous Categories 1: Not reported Hazardous Categories 2: Not reported

Permit Number:

Database(s)

EDR ID Number EPA ID Number

# **CHEMTRONICS INC (Continued)**

EMTRONICS INC (Continued)	
Update Date:	11/02/2012
Case Number:	Not reported
Name:	WASTE 181 INORGANIC SOLID WASTE (OTHER)
Other Information:	PAINT BOOTH FILTERS
Material Waste:	
	Waste
Hazardous Categories 1:	Not reported
Hazardous Categories 2:	Not reported
Permit Number:	109623
Update Date:	11/02/2012
Case Number:	Not reported
Name:	WASTE 181 INORGANIC SOLID WASTE (OTHER)
Other Information:	TI FILTERCAKE(F006)
Material Waste:	Waste
Hazardous Categories 1:	Not reported
Hazardous Categories 2:	Not reported
0	'
Permit Number:	109623
Update Date:	11/02/2012
Case Number:	Not reported
Name:	WASTE 181 INORGANIC SOLID WASTE (OTHER) ABSORBANTS
Other Information:	
	ABSORBANTS AND DEBRIS W/ACID, D002
Material Waste:	Waste
Hazardous Categories 1:	Not reported
Hazardous Categories 2:	Not reported
	100000
Permit Number:	109623
Update Date:	11/02/2012
Case Number:	Not reported
Name:	WASTE 181 INORGANIC SOLID WASTE (OTHER) DUSTS
Other Information:	DUSTS & SANS W/METALS, D007
Material Waste:	Waste
Hazardous Categories 1:	Not reported
Hazardous Categories 2:	Not reported
Permit Number:	109623
Update Date:	11/02/2012
Case Number:	Not reported
Name:	WASTE 181 INORGANIC SOLID WASTE (OTHER) NON-RCRA
Other Information:	NON-RCRA DUST AND DEBRIS
Material Waste:	Waste
Hazardous Categories 1:	Not reported
Hazardous Categories 2:	Not reported
-	
Permit Number:	109623
Update Date:	11/00/0010
	11/02/2012
Case Number:	Not reported
•	
Case Number:	Not reported
Case Number: Name:	Not reported WASTE 221 WASTE OIL & MIXED OIL COOLANT
Case Number: Name: Other Information: Material Waste:	Not reported WASTE 221 WASTE OIL & MIXED OIL COOLANT Waste
Case Number: Name: Other Information: Material Waste: Hazardous Categories 1:	Not reported WASTE 221 WASTE OIL & MIXED OIL COOLANT Waste Not reported
Case Number: Name: Other Information: Material Waste:	Not reported WASTE 221 WASTE OIL & MIXED OIL COOLANT Waste
Case Number: Name: Other Information: Material Waste: Hazardous Categories 1:	Not reported WASTE 221 WASTE OIL & MIXED OIL COOLANT Waste Not reported Not reported
Case Number: Name: Other Information: Material Waste: Hazardous Categories 1: Hazardous Categories 2: Permit Number:	Not reported WASTE 221 WASTE OIL & MIXED OIL COOLANT Waste Not reported Not reported 109623
Case Number: Name: Other Information: Material Waste: Hazardous Categories 1: Hazardous Categories 2: Permit Number: Update Date:	Not reported WASTE 221 WASTE OIL & MIXED OIL COOLANT Waste Not reported Not reported 109623 11/02/2012
Case Number: Name: Other Information: Material Waste: Hazardous Categories 1: Hazardous Categories 2: Permit Number:	Not reported WASTE 221 WASTE OIL & MIXED OIL COOLANT Waste Not reported Not reported 109623

Database(s)

EDR ID Number EPA ID Number

1000294639

#### CHEMTRONICS INC (Continued)

SUMP SLUDGE & OILY MOP WATER Other Information: Material Waste: Waste Hazardous Categories 1: Not reported Hazardous Categories 2: Not reported 109623 Permit Number: Update Date: 11/02/2012 Case Number: Not reported Name: WASTE 291 LATEX WASTE Other Information: SI CHALK Material Waste: Waste Hazardous Categories 1: Not reported Hazardous Categories 2: Not reported Permit Number: 109623 Update Date: 11/02/2012 Case Number: Not reported Name: WASTE 331 OFF-SPEC, AGED, SURPLUS ORGANICS Other Information: (LAB PACK) Material Waste: Waste Hazardous Categories 1: Not reported Hazardous Categories 2: Not reported Permit Number: 109623 Update Date: 11/02/2012 Case Number: Not reported Name: WASTE 331 OFF-SPEC, AGED, SURPLUS ORGANICS Other Information: PAINT WASTE (D001, D007) Material Waste: Waste Hazardous Categories 1: Not reported Hazardous Categories 2: Not reported Permit Number: 109623 Update Date: 11/02/2012 Case Number: Not reported WASTE 331 OFF-SPEC, AGED, SURPLUS ORGANICS (OTHER) Name: Other Information: AEROSOLS Material Waste: Waste Hazardous Categories 1: Not reported Hazardous Categories 2: Not reported 109623 Permit Number: Update Date: 11/02/2012 Case Number: Not reported WASTE 341 ORGANIC LIQUIDS W/HALOGENS Name: MASKANT WASTE (D001) Other Information: Material Waste: Waste Hazardous Categories 1: Not reported Hazardous Categories 2: Not reported Permit Number: 109623 Update Date: 11/02/2012 Case Number: Not reported Name: WASTE 352 ORGANIC SOLIDS (OTHER) PAINT DEBRIS W/PB & CR Other Information: Waste Material Waste: Hazardous Categories 1: Not reported

Database(s)

EDR ID Number EPA ID Number

# **CHEMTRONICS INC (Continued)**

Hazardous Categories 2:	Not reported
Permit Number:	109623
Update Date:	11/02/2012
Case Number:	Not reported
Name:	WASTE 444 USED BATTERIES
Other Information:	LEAD ACID BATTERIES
Material Waste:	Waste
Hazardous Categories 1:	Not reported
Hazardous Categories 2:	Not reported
Permit Number:	109623
Update Date:	11/02/2012
Case Number:	Not reported
Name:	WASTE 491 UNSPECIFIED SLUDGE WASTE
Other Information:	MACHINE SUMP SLUDGE
Material Waste:	Waste
Hazardous Categories 1:	Not reported
Hazardous Categories 2:	Not reported
Permit Number:	109623
Update Date:	11/02/2012
Case Number:	Not reported
Name:	WASTE 541 PHOTOCHEM/PHOTOPROC WASTE
Other Information:	X-RAY/PHOTOPROCESSING/FLM ON SITE RECYCLE
Material Waste:	Waste
Hazardous Categories 1:	Not reported
Hazardous Categories 2:	Not reported
Permit Number:	109623
Update Date:	11/02/2012
Case Number:	Not reported
Name:	WASTE 791 LIQUIDS WITH PH <or= 2<="" td=""></or=>
Other Information:	UNIT 2, CA, BLDG 2
Material Waste:	Waste
Hazardous Categories 1:	Not reported
Hazardous Categories 2:	Not reported
Permit Number:	109623
Update Date:	11/02/2012
Case Number:	Not reported
Name:	WASTE 791 LIQUIDS WITH PH <or= 2<="" td=""></or=>
Other Information:	UNIT 3, CA, BLDG 6
Material Waste:	Waste
Hazardous Categories 1:	Not reported
Hazardous Categories 2:	Not reported
Permit Number:	109623
Update Date:	11/02/2012
Case Number:	Not reported
Name:	WASTE 792 LIQUIDS W/PH <or= 2="" metals<="" td="" w=""></or=>
Other Information:	INOR., LIQ.CORR.ACID
Material Waste:	Waste
Hazardous Categories 1:	Not reported
Hazardous Categories 2:	Not reported
Permit Number:	109623

Database(s)

EDR ID Number EPA ID Number

#### **CHEMTRONICS INC (Continued)**

Hazardous Categories 1:

Hazardous Categories 2:

Update Date:

Name:

Case Number:

Other Information:

Material Waste:

Permit Number:

Update Date:

Name:

Case Number:

Other Information:

Material Waste:

Permit Number:

Update Date:

Name:

Case Number:

Other Information:

Material Waste:

Permit Number:

Update Date:

Name:

Case Number:

Other Information: Material Waste:

Permit Number:

Update Date:

Name:

Case Number:

Other Information:

Hazardous Categories 1: Hazardous Categories 2:

Material Waste:

Inspection Date:

11/02/2012 Not reported WASTE 792 LIQUIDS W/PH <OR= 2 W/METALS PBR, UNIT 1 (D002, D007) Waste Not reported Not reported 109623 11/02/2012 Not reported WASTE 888 USED OIL FILTERS Not reported Waste Not reported Not reported 109623 11/02/2012 Not reported WASTE 902 INFECTIOUS WASTE, SHARPS ONSITE MED CARE, SHARPS, M. 1 BACK Waste Not reported Not reported 109623 11/02/2012 1330-20-7 XYLENE Not reported Material FIRE ACUTE

109623 11/02/2012 Not reported ZIRBLAST CERAMIC MEDIA (ZIRCON SILICON DIOXIDE) Not reported Material CHRONIC Not reported

Violations Active Permits: Permit Number: 109623 Update Date: 11/02/2012 Inspection Date: 12/14/2004 6HV0207 Violation Code: FIRE/EXPLOSION/RELEASE NOT MINIMIZED Violation: Violation Citation: Facility not maintained &/operated to minimize possibility of fire, explosion or release. CCR 66265.31 ACTIVE Activity: Permit Number: 109623 Update Date: 11/02/2012

12/14/2004

EDR ID Number Database(s) EPA ID Number

# CHEMTRONICS INC (Continued)

wirkowics inc (continued)		1000
Violation Code:	6HV0301	
Violation:	HAZWASTE:UNAUTHORIZED DISPOSAL	
Violation Citation:	Disposal or causing the disposal of hazardous waste to an unauthorized	d
	point (ground, storm drain, sewer system, trash, or air). HSC	
	25189.5(a) or 25189(d)	
Activity:	ACTIVE	
Degreeit Nuger en	400000	
Permit Number: Update Date:	109623 11/02/2012	
Inspection Date:	12/14/2004	
Violation Code:	6HV0401	
Violation:	TRAINING RECORDS UNAVAILABLE	
Violation Citation:	Personnel training records are not maintained to document compliance	ł
	with requirements for current and former employees. CCR	
	66265.16(d)&(e)	
Activity:	ACTIVE	
Permit Number:	100622	
Update Date:	109623 11/02/2012	
Inspection Date:	07/15/2003	
Violation Code:	6HV0209	
Violation:	WASTE ONSITE >90/180/270 DAYS	
Violation Citation:	Hazardous waste is stored in excess of allowable time period (90 days)	)
	without a State permit or written variance. CCR 25201(a) &	
	66262.34(a)&( c)	
Activity:	ACTIVE	
Permit Number:	109623	
Update Date:	11/02/2012	
Inspection Date:	07/15/2003	
Violation Code:	6HV1601	
Violation:	HAZWASTE TANKS W/O P.E. ASSESSMENT	
Violation Citation:	Failed to obtain a P.E. assessment for hazardous waste tank system.	
	66265.191(a) or 66265.192(a)	
Activity:	ACTIVE	
Permit Number:	109623	
Update Date:	11/02/2012	
Inspection Date:	07/15/2003	
Violation Code:	6HV1605	
Violation:	NO DAILY TANK INSPECTION/LOG	
Violation Citation:	Failed to inspect and/or document daily HW tank system inspections.	
	66265.195 ( c)	
Activity:	ACTIVE	
Permit Number:	109623	
Update Date:	11/02/2012	
Inspection Date:	07/15/2003	
Violation Code:	6HV0202	
Violation:	WASTE CONTAINER W/O LABELS	
Violation Citation:	Hazardous waste containers &/or tanks are missing labels, accumulation	วท
	date and/or are improperly labeled. CCR 66262.34(a)(2);	
	66262.34(a)(3) & 66262.34(f)	
Activity:	ACTIVE	
Permit Number:	109623	
Update Date:	11/02/2012	
	· · · · · · · · · · · · ·	

EDR ID Number Database(s) EPA ID Number

## CHEMTRONICS INC (Continued)

MTRONICS INC (Continued)	1
Inspection Date:	07/15/2003
Violation Code:	6HV0210
Violation:	DID NOT CLEAN SPILL TO FLOOR
Violation Citation:	Failure to clean up hazardous waste off of floor surface. 66262.10b
Activity:	ACTIVE
Permit Number:	109623
Update Date:	11/02/2012
Inspection Date:	07/15/2003
Violation Code: Violation:	6HV0216 HAZMATS WITHOUT PROPER LABELS
Violation Citation:	Hazardous materials have not been adequately labeled within 10 days &
	are now declared hazardous waste. HSC 25124(b)(3)(A) & 66262.34(f)
Activity:	ACTIVE
Permit Number:	109623
Update Date:	11/02/2012
Inspection Date:	07/15/2003
Violation Code:	6HV0304
Violation:	WASTE DETERMINATION NOT MADE
Violation Citation:	Generator of a waste has not determined if that waste is a hazardous waste as defined by law. CCR 66262.11 & 66260.200( c)
Activity:	ACTIVE
Permit Number:	109623
Update Date:	11/02/2012
Inspection Date:	07/15/2003
Violation Code:	6HV2660
Violation:	EMPL NOT TRAINED IN OPS PROC. FOR DUTIES
Violation Citation:	Owner/operator of a stationary source failed to ensure that each
	employee presently operating a process/newly assigned to a covered
	process was trained or tested competent in the operating procedures
Activity:	pertaining to their duties. 2755.4(a) ACTIVE
Dermit Number	100600
Permit Number: Update Date:	109623 11/02/2012
Inspection Date:	07/15/2003
Violation Code:	6HV2665
Violation:	QUIPMENT MAINT. EMPLOYEES NOT TRAINED
Violation Citation:	Owner/operator of a stationary source failed to train each employee
	involved in maintaining the ongoing mechanical integrity of the
	process. 2755.5(b)
Activity:	ACTIVE
Permit Number:	109623
Update Date:	11/02/2012
Inspection Date:	07/15/2003
Violation Code:	
Violation:	DID NOT COMPLY W/AUDIT REQUIREMENTS
Violation Citation:	Owner/operator of a stationary source failed to meet compliance audit
Activity:	requirements. 2755.6 ACTIVE
Permit Number:	109623
Update Date:	11/02/2012
Inspection Date:	07/15/2003

EDR ID Number Database(s) EPA ID Number

# **CHEMTRONICS INC (Continued)**

	-	_	_				-
1	0	0	0	29	)4	63	9

EMIRONICS INC (Continued)	100029463
Violation Code:	6HV0293
Violation:	TANK MGMT STANDARDS NOT MET
Violation Citation:	TIERED PERMITTING: ALL UNITS-Generator does not meet management
	standards.
Activity:	ACTIVE
Permit Number:	109623
Update Date:	11/02/2012
Inspection Date:	07/15/2003
Violation Code:	
Violation:	NO 2ND. CONTAINMT:TANKS/CONTAINERS
Violation Citation:	TIERED PERMITTING-CA & PBR UNITS: The generator does not have secondary
Activity:	containment for treatment in containers and tanks (due by 1/24/98). ACTIVE
Permit Number:	109623
Update Date:	11/02/2012
Inspection Date:	07/15/2003
Violation Code:	6HV0194
Violation:	INADEQUATE SOURCE REDUCT REVIEW
Violation Citation:	SOURCE REDUCTION: Source Reduction Evaluation Review and Plan failed
	to contain, at a minimum, of the following five required elements:
	certification, amounts of wastes generated, process description, block
A attivity of	diagrams, and implementation schedule. ACTIVE
Activity:	ACTIVE
Permit Number:	109623
Update Date:	11/02/2012
Inspection Date:	07/10/2007
Violation Code:	6HV1609
Violation:	IMPROPER USE OF HW TANK SYSTEM
Violation Citation:	Failed to remove unfit hazardous waste tank system from service.
	66265.196
Activity:	ACTIVE
Permit Number:	109623
Update Date:	11/02/2012
Inspection Date:	07/10/2007
Violation Code:	6HV0138
Violation:	NO TSDF SIGNED MANIFEST ONSITE
Violation Citation:	Generator has not maintained the required signed copy of the hazardous
	waste manifest from the TSD facility on site for review. CCR
	66262.40(a)
Activity:	ACTIVE
Permit Number:	109623
Update Date:	11/02/2012
Inspection Date:	12/03/2009
Violation Code:	6HV3102
Violation:	OPER. PERMIT NOT CURRENT/ONSITE
Violation Citation:	Current Operating Permit not available at facility. 25284(a),
	25286(a); 2712(i); 68.1003
Activity:	ACTIVE
Permit Number:	109623
Update Date:	11/02/2012
Inspection Date:	07/10/2007

EDR ID Number Database(s) EPA ID Number

# **CHEMTRONICS INC (Continued)**

EMIRONICS INC (Continued)	100
Violation Code:	6HV0201
Violation:	WASTE CONTAINER NOT CLOSED
Violation Citation:	Hazardous waste containers are not kept closed while in storage. CCR
	66265.173(a)
Activity:	ACTIVE
Permit Number:	109623
Update Date:	11/02/2012
Inspection Date:	07/10/2007
Violation Code:	6HV0202
Violation:	WASTE CONTAINER W/O LABELS
Violation Citation:	Hazardous waste containers &/or tanks are missing labels, accumulation
	date and/or are improperly labeled. CCR 66262.34(a)(2); 66262.34(a)(3) & 66262.34(f)
Activity:	ACTIVE
Permit Number:	109623
Update Date:	11/02/2012
Inspection Date:	07/10/2007
Violation Code:	6HV1602
Violation:	P.E. ASSESSMENT REPORT NOT COMPLETE
Violation Citation:	Failed to provide adequate P.E. Assessment report for a HW tank
	system. 66265.191(g) or 66265.192(k)
Activity:	ACTIVE
Permit Number:	109623
Update Date:	11/02/2012
Inspection Date:	07/10/2007
Violation Code:	6HV1603
Violation:	NO 2ND CONTAINMENT FOR HW TANK
Violation Citation:	Failed to provide proper secondary containment and/or leak detection
	for Hazardous waste tank system. 66265.193(a)
Activity:	ACTIVE
Permit Number:	109623
Update Date:	11/02/2012
Inspection Date:	07/10/2007
Violation Code:	6HV1604
Violation:	2ND. CONTAINMENT NOT KEPT EMPTY
Violation Citation:	Secondary containment not kept empty. 66265.196(b)(c), 66265.194( c)
Activity:	ACTIVE
Permit Number:	109623
Update Date:	11/02/2012
Inspection Date:	07/10/2007
Violation Code:	6HV1605
Violation:	NO DAILY TANK INSPECTION/LOG
Violation Citation:	Failed to inspect and/or document daily HW tank system inspections.
	66265.195 ( c)
Activity:	ACTIVE
Permit Number:	109623
Update Date:	11/02/2012
Inspection Date:	10/14/2009
Violation Code:	6HV1711
Violation:	INADEQ./NO ONSITE UNIT INSPECTION SCHED.
Violation Citation:	Inadequate or no onsite written inspection schedule for containers,

EDR ID Number Database(s) EPA ID Number

## CHEMTRONICS INC (Continued)

	100
tanks, & equipment (must include inspections for safety equipment, emergency & security devices, specify problems checked for, and frequency of inspections). {For containers-CE: 25201.5(d)(4)&(5); CEL 25201.14(c)(1); CA: 25200.3(c)(5); PBR: 67450.3(c)(8)(B) & 67450.3(c)(9)(A) & (D); 66265.15} (For tanks, also 66265.195) ACTIVE	:
109623 11/02/2012 10/14/2009 6HV1712 INADEQ./NO RECORDS OF UNIT INSPECTIONS Inadequate or no onsite records/logs of inspections conducted (must include dates, times, name of inspector, observations, and specifics of any needed repairs or corrective actions). (3 years for CE and PBR units, 5 years for CA). {CE: 25201.5(d)(4)&(5), 25201.14(c)(1); CA:	
25200.3(c)(5)&(7); PBR: 67450.3(c)(8) & (9)(A) & (D), 66265.73(a)&(b)(1); 66265.15(b) & (d)} ACTIVE	
109623 11/02/2012 10/14/2009 6HV1752 TREATMENT UNIT NOT PROPERLY MARKED Exterior of treatment unit was not permanently marked with facility ID number, an individual serial number, and name of the owner/operator. {67450.3(c)(7)} ACTIVE	
109623 11/02/2012 05/31/2007 6HV1741 SECONDARY CONTAINMENT INADEQ/ABSENT Proper secondary containment is not provided or is not: compatible with stored waste, free of cracks & leaks, protecting containers from contact with accumulated liquid, capable of containing a 24 hour/25 year storm precipitation plus 10% volume of all containers, or 100% largest container volume, whichever is greater. {Containers: 66264.175(a)&(b) for CA: 25200.3( c)(4) for PBR: 67450.3( c)(9)} {Tank systems: 66265.193 and .194} ACTIVE	
100622	
109623 11/02/2012 05/31/2007 6HV1742 NO PE WRITTEN ASSESSMENT OBTAINED Facility has not obtained a written statement/assessment signed by an independent, California registered professional engineer (PE) certifying that tank system and secondary containment for tanks or containers meet all the design requirements of Title 22 CCR. For the CA tier, treatment in "containers" does not require a written statement signed by a PE for the containment area. {66264.175(c); & 66265.190 through 66265.202; PBR: 67450.3(c)(9) & (12); For CA 25200.3( c)(4)}	
	emergency & security devices, specify problems checked for, and frequency of inspections). (For containers-CE: 25201.5(d)(4)&(5); CEL 25201.14(c)(1); CA: 25200.3(c)(5); PBR: 67450.3(c)(8)(B) & 67450.3(c)(9)(A) & (D); 66265.15) (For tanks, also 66265.195) ACTIVE 109623 11/02/2012 10/14/2009 6HV1712 INADEQ./NO RECORDS OF UNIT INSPECTIONS Inadequate or no onsite records/logs of inspections conducted (must include dates, times, name of inspector, observations, and specifics of any needed repairs or corrective actions). (3 years for CE and PBR units, 5 years for CA). (CE: 25201.5(d)(4)&(5), 25201.14(c)(1); CA: 25200.3(c)(5)&(7); PBR: 67450.3(c)(8) & (9)(A) & (D), 66265.73(a)&(b)(1); 66265.15(b) & (d)) ACTIVE 109623 11/02/2012 10/14/2009 6HV1752 TREATMENT UNIT NOT PROPERLY MARKED Exterior of treatment unit was not permanently marked with facility ID number, an individual serial number, and name of the owner/operator. (67450.3(c)(7)) ACTIVE 109623 11/02/2012 05/31/2007 6HV1741 SECONDARY CONTAINMENT INADEQ/ABSENT Proper secondary containment is not provided or is not: compatible with stored waste, free of cracks & leaks, protecting containers from contact with accumulated liquid, capable of containing a 24 hour/25 year storm precipitation plus 10% volume of all containers, or 100% largest container volume, whichever is greater. (Containers: 66264.175(a)&(b) for CA: 25200.3(c)(4) for PBR: 67450.3(c)(9)) (Tank systems: 66265.193 and .194) ACTIVE 109623 11/02/2012 05/31/2007 6HV1742 NO PE WRITTEN ASSESSMENT OBTAINED Facility has not obtained a written statement/assessment signed by an independent, California registered professional engineer (PE) certifying that ank system and secondary containment for tanks or containers meet all the design requirements of Title 22 CCR. For the CA tier, treatment in "containers" does not require a written statement signed by a PE for the containment area. (66264.175(c); & 66265.190 through 66265.202; PBR: 67450.3(c)(9) & (12); For CA

Database(s)

EDR ID Number EPA ID Number

#### **CHEMTRONICS INC (Continued)** 1000294639 Activity: ACTIVE Permit Number: 109623 Update Date: 11/02/2012 Inspection Date: 05/31/2007 Violation Code: 6HV1756 Violation: WRITTEN ANALYSIS PLAN INADEQUATE/ABSENT Violation Citation: Written waste analysis plan does not exist or is inadequate in specifying parameters of analysis, testing methods, frequency of analysis and sampling methods used to obtain representative samples. {66265.13(b) & 67450.3(c)(9)(A)} Activity: ACTIVE Permit Number: 109623 Update Date: 11/02/2012 Inspection Date: 05/31/2007 Violation Code: 6HV1601 HAZWASTE TANKS W/O P.E. ASSESSMENT Violation: Violation Citation: Failed to obtain a P.E. assessment for hazardous waste tank system. 66265.191(a) or 66265.192(a) Activity: ACTIVE Permit Number: 109623 Update Date: 11/02/2012 Inspection Date: 05/31/2007 Violation Code: 6HV1712 Violation: INADEQ./NO RECORDS OF UNIT INSPECTIONS Violation Citation: Inadequate or no onsite records/logs of inspections conducted (must include dates, times, name of inspector, observations, and specifics of any needed repairs or corrective actions). (3 years for CE and PBR units, 5 years for CA). {CE: 25201.5(d)(4)&(5), 25201.14(c)(1); CA: 25200.3(c)(5)&(7); PBR: 67450.3(c)(8) & (9)(A) & (D), 66265.73(a)&(b)(1); 66265.15(b) & (d)} Activity: ACTIVE Permit Number: 109623 Update Date: 11/02/2012 Inspection Date: 05/31/2007 Violation Code: 6HV1716 INADEQ/NO WRITTEN UNIT OPERATING INSTR. Violation: Violation Citation: Inadequate or no written operating instructions for treatment unit (must include for every unit: how to operate unit, how to perform waste treatment, and how to manage residuals AND records of the dates, volumes, and types of wastes treated). Records must be kept 3 years for CE; 5 years for CA; or until closure for PBR unit. {CE: 25201.5(d)(3)&(5); CEL: 25201.14(c)(1); CA: 25200.3(c)(6) & (7); PBR: 67450.3(c)(9)(D) and 66265.73(a) & (b)(1)} Activity: ACTIVE Permit Number: 109623 Update Date: 11/02/2012 Inspection Date: 10/14/2009 Violation Code: 6HV1602 P.E. ASSESSMENT REPORT NOT COMPLETE Violation: Violation Citation: Failed to provide adequate P.E. Assessment report for a HW tank system. 66265.191(g) or 66265.192(k) Activity: ACTIVE

Database(s)

EDR ID Number EPA ID Number

## **CHEMTRONICS INC (Continued)**

MIRONICS INC (Continued)	10
Permit Number:	109623
Update Date:	11/02/2012
Inspection Date:	10/14/2009
Violation Code:	6HV1603
Violation:	NO 2ND CONTAINMENT FOR HW TANK
Violation Citation:	Failed to provide proper secondary containment and/or leak detection
violation ortation.	for Hazardous waste tank system. 66265.193(a)
Activity:	ACTIVE
Activity.	ACTIVE
Permit Number:	109623
Update Date:	11/02/2012
Inspection Date:	10/14/2009
Violation Code:	6HV1605
Violation:	NO DAILY TANK INSPECTION/LOG
Violation Citation:	
	Failed to inspect and/or document daily HW tank system inspections.
Activity:	66265.195 ( c) ACTIVE
Activity.	ACTIVE
Permit Number:	109623
Update Date:	11/02/2012
Inspection Date:	10/14/2009
Violation Code:	6HV0138
Violation:	NO TSDF SIGNED MANIFEST ONSITE
Violation Citation:	Generator has not maintained the required signed copy of the hazardous
Violation Citation.	waste manifest from the TSD facility on site for review. CCR
A otivity (	66262.40(a) ACTIVE
Activity:	ACTIVE
Permit Number:	109623
Update Date:	11/02/2012
Inspection Date:	10/14/2009
Violation Code:	6HV0141
Violation:	OPERATING TSDF W/O AUTHORIZATION
Violation Citation:	
	Operating a Treatment, Storage, Disposal Facility without receiving
A stirite	written authorization from Cal-EPA. HSC 25201(a)
Activity:	ACTIVE
Permit Number:	109623
Update Date:	11/02/2012
•	10/14/2009
Inspection Date:	
Violation Code:	6HV0146
Violation:	NO ERM EXEMPTION CLAIM DOCUMENTS
Violation Citation:	Failed to have adequate records demonstrating claim of exemption for
A	Excluded Recyclable Material (ERM). 25143.2(f) & 66261.2(g)
Activity:	ACTIVE
Permit Number:	109623
	11/02/2012
Update Date:	
Inspection Date:	10/14/2009
Violation Code:	6HV0304
Violation:	WASTE DETERMINATION NOT MADE
Violation Citation:	Generator of a waste has not determined if that waste is a hazardous
A otivity a	waste as defined by law. CCR 66262.11 & 66260.200( c)
Activity:	ACTIVE
Permit Number:	109623
Update Date:	11/02/2012
opulio Dulo.	

Database(s)

EDR ID Number EPA ID Number

# **CHEMTRONICS INC (Continued)**

Inspection Date:	10/14/2009
Violation Code:	6HV0222
Violation:	DID NOT PROPERLY LABEL ERM
Violation Citation:	Failed to properly label ERM. 25143.9(a)
Activity:	ACTIVE
Activity.	ACTIVE
Permit Number:	109623
Update Date:	11/02/2012
Inspection Date:	10/14/2009
Violation Code:	6HV0224
Violation:	MISMANAGED EMPTY CONTAINERS >5GALS.
Violation Citation:	
Violation Citation.	Failed to mark date on empty container larger than 5 gallons and/or
A ativity a	manage it within one year. 66261.7(e) & (f).
Activity:	ACTIVE
Permit Number:	109623
Update Date:	11/02/2012
Inspection Date:	10/14/2009
Violation Code:	
Violation:	WASTE CONTAINER NOT CLOSED
Violation Citation:	Hazardous waste containers are not kept closed while in storage. CCR
	66265.173(a)
Activity:	ACTIVE
Dormit Number	400000
Permit Number:	109623
Update Date:	11/02/2012
Inspection Date:	10/14/2009
Violation Code:	6HV0202
Violation:	WASTE CONTAINER W/O LABELS
Violation Citation:	Hazardous waste containers &/or tanks are missing labels, accumulation
	date and/or are improperly labeled. CCR 66262.34(a)(2);
	66262.34(a)(3) & 66262.34(f)
Activity:	ACTIVE
Dormit Number	400000
Permit Number:	109623
Update Date:	11/02/2012
Inspection Date:	10/14/2009
Violation Code:	6HV0209
Violation:	WASTE ONSITE >90/180/270 DAYS
Violation Citation:	Hazardous waste is stored in excess of allowable time period (90 days)
	without a State permit or written variance. CCR 25201(a) &
	66262.34(a)&( c)
Activity:	ACTIVE
Dormit Number	100600
Permit Number:	109623
Update Date:	11/02/2012
Inspection Date:	10/14/2009
Violation Code:	6HV1604
Violation:	2ND. CONTAINMENT NOT KEPT EMPTY
Violation Citation:	Secondary containment not kept empty. 66265.196(b)(c), 66265.194( c)
Activity:	ACTIVE
Dormit Number	100602
Permit Number:	109623
Update Date:	11/02/2012
Update Date: Inspection Date:	11/02/2012 10/14/2009
Update Date:	11/02/2012

EDR ID Number Database(s) EPA ID Number

CHEMTRONICS INC (Continued)		1000294639
Violation Citation:	Proper secondary containment is not provided or is not: compatible with stored waste, free of cracks & leaks, protecting containers from contact with accumulated liquid, capable of containing a 24 hour/25 year storm precipitation plus 10% volume of all containers, or 100% largest container volume, whichever is greater. {Containers: 66264.175(a)&(b) for CA: 25200.3( c)(4) for PBR: 67450.3( c)(9)} {Tank systems: 66265.193 and .194}	
Activity:	ACTIVE	
Permit Number:	109623	
Update Date:	11/02/2012	
Inspection Date: Violation Code:	10/14/2009 6HV1742	
Violation:	NO PE WRITTEN ASSESSMENT OBTAINED	
Violation Citation:	Facility has not obtained a written statement/assessment signed by an independent, California registered professional engineer (PE) certifying that tank system and secondary containment for tanks or containers meet all the design requirements of Title 22 CCR. For the CA tier, treatment in "containers" does not require a written statement signed by a PE for the containment area. {66264.175(c); & 66265.190 through 66265.202; PBR: 67450.3(c)(9) & (12); For CA 25200.3( c)(4)}	
Activity:	ACTIVE	
Permit Number:	109623	
Update Date:	11/02/2012	
Inspection Date:	10/14/2009	
Violation Code:		
Violation: Violation Citation:	WRITTEN ANALYSIS PLAN INADEQUATE/ABSENT Written waste analysis plan does not exist or is inadequate in specifying parameters of analysis, testing methods, frequency of analysis and sampling methods used to obtain representative samples. {66265.13(b) & 67450.3(c)(9)(A)}	
Activity:	ACTIVE	
Permit Number:	109623	
Update Date:	11/02/2012	
Inspection Date:	04/22/2005	
Violation Code: Violation:	6HV0202 WASTE CONTAINER W/O LABELS	
Violation Citation:	Hazardous waste containers &/or tanks are missing labels, accumulation	n
violation onation.	date and/or are improperly labeled. CCR 66262.34(a)(2); 66262.34(a)(3) & 66262.34(f)	
Activity:	ACTIVE	
Permit Number:	109623	
Update Date:	11/02/2012	
Inspection Date:	04/22/2005	
Violation Code:		
Violation:	DID NOT CLEAN SPILL TO FLOOR	
Violation Citation: Activity:	Failure to clean up hazardous waste off of floor surface. 66262.10b ACTIVE	
Permit Number:	109623	
Update Date:	11/02/2012	
Inspection Date:	04/22/2005	
Violation Code:	6HV0301	

EDR ID Number Database(s) EPA ID Number

# **CHEMTRONICS INC (Continued)**

Violation: Violation Citation:	HAZWASTE:UNAUTHORIZED DISPOSAL Disposal or causing the disposal of hazardous waste to an unauthorized point (ground, storm drain, sewer system, trash, or air). HSC	
Activity:	25189.5(a) or 25189(d) ACTIVE	
Permit Number:	109623	
Update Date:	11/02/2012	
Inspection Date:	04/22/2005	
Violation Code:	6HV0401	
Violation:	TRAINING RECORDS UNAVAILABLE	
Violation Citation:	Personnel training records are not maintained to document compliance	
	with requirements for current and former employees. CCR 66265.16(d)&(e)	
Activity:	ACTIVE	
Permit Number:	109623	
Update Date:	11/02/2012	
Inspection Date:	04/22/2005	
Violation Code:	6HV1011	
Violation:	TRAINING RECORDS NOT AVAILABLE	
Violation Citation:	Personnel training records not available. 19 CCR 2732	
Activity:	ACTIVE	
Permit Number:	109623	
Update Date:	11/02/2012	
Inspection Date:	04/22/2005	
Violation Code:	6HV1602	
Violation:	P.E. ASSESSMENT REPORT NOT COMPLETE	
Violation Citation:	Failed to provide adequate P.E. Assessment report for a HW tank system. 66265.191(g) or 66265.192(k)	
Activity:	ACTIVE	
Permit Number:	109623	
Update Date:	11/02/2012	
Inspection Date:	04/22/2005	
Violation Code:	6HV1603	
Violation:	NO 2ND CONTAINMENT FOR HW TANK	
Violation Citation:	Failed to provide proper secondary containment and/or leak detection	
	for Hazardous waste tank system. 66265.193(a)	
Activity:	ACTIVE	
Permit Number:	109623	
Update Date:	11/02/2012	
Inspection Date:	04/22/2005	
Violation Code:	6HV1604	
Violation:	2ND. CONTAINMENT NOT KEPT EMPTY	
Violation Citation:	Secondary containment not kept empty. 66265.196(b)(c), 66265.194(c)	
Activity:	ACTIVE	
Permit Number:	109623	
Update Date:	11/02/2012	
Inspection Date:	04/22/2005	
Violation Code:	6HV1605	
Violation:	NO DAILY TANK INSPECTION/LOG	
Violation Citation:	Failed to inspect and/or document daily HW tank system inspections.	
	66265.195 ( c)	

Database(s)

EDR ID Number EPA ID Number

CHEMTRONICS INC (Continued)	1000294639
Activity:	ACTIVE
Permit Number:	109623
Update Date:	11/02/2012
Inspection Date:	04/22/2005
Violation Code:	6HV1609
Violation:	IMPROPER USE OF HW TANK SYSTEM
Violation Citation:	Failed to remove unfit hazardous waste tank system from service.
	66265.196
Activity:	ACTIVE
UST:	
UST Name:	UNDERGROUND TANK 109623 T001
Last Update:	2012-11-02 14:17:38
Permit Number:	109623
Tank Type:	SINGLE WALL
Additional Id:	1
Capacity Gallons:	75000
UST Contents:	Not reported
Other Content Info:	SEE FILE FOR CONTENTS
Reg Status:	EXEMPT
Remove Close Date:	Not reported
Year Installed:	1982-01-01 00:00:00
Pipe Type:	Not reported
Delivery System: Monitor Code:	Not reported
UST Monitor Method:	90 NO MONITORING ALTERNATIVE SELECTED. VERIFY AND ENTER MONITORING
	ALTERNATIVE DURING INSPECTION.
UST Name:	UNDERGROUND TANK 109623 T002
Last Update:	2012-11-02 14:17:38
Permit Number:	109623
Tank Type:	SINGLE WALL
Additional Id:	2
Capacity Gallons:	9000
UST Contents:	Not reported
Other Content Info:	SEE FILE FOR CONTENTS
Reg Status:	EXEMPT
Remove Close Date:	Not reported
Year Installed: Pipe Type:	1978-01-01 00:00:00 Not reported
Delivery System:	Not reported
Monitor Code:	24
UST Monitor Method:	VISUAL MONITORING: DAILY (MINIMUM) LOG OF INSPECTIONS
	······
Name:	GKN AEROSPACE CHEM-TRONICS INC
Address:	1150 W BRADLEY AVE
City,State,Zip:	EL CAJON, CA 92020
Permit Number:	Not reported
Business Type:	Not reported
EPA Id Number:	CAD990845513
APN:	Not reported
Last HMMD Inspection:	Not reported
Facility Telephone:	619-448-2320
Permit Status:	Permit Renewed
Permit Expiration:	Not reported

Database(s)

EDR ID Number **EPA ID Number** 

#### **CHEMTRONICS INC (Continued)**

Facility Mailing Address:

Date Last Updated:

Facility Mailing City:

Facility Mailing Zip:

UST Owner:

Facility Mailing State:

Own Or Operate UST:

Generate Haz Waste:

Subject To APSA:

Treat Haz Waste:

Inspection Violation: Record ID:

Permit Status:

Active Permit:

Facility Id Number:

Program Element:

Inspection Number:

Container/Tank Id:

Last Update: Inspection Date:

Record ID:

Nov:

Permit Status:

Active Permit:

Facility Id Number:

Program Element:

Inspection Number:

Container/Tank Id:

Inspection Date:

Violation Code:

Last Update:

Violation Classification:

Inspection Type:

Violation Code:

Violation Classification:

Inspection Type:

Nov:

Facility Owner:

01/30/2020 Not reported P O BOX 1604, EL CAJON, CA 9202 Not reported Not reported Not reported Ν Handle Regulated Hazmat: Not reported Not reported Not reported Υ Υ Generate Medical Waste: Not reported DEH2002-HUPFP-109623 Permit Renewed Υ 37-000-109623 Hazardous Waste Generator Routine 4991279 Return To Compliance Date: 2015-12-17T00:00:00.000 No Minor Underground Storage Tank Id: Not reported Not reported 2020-01-30T02:12:13.000 2015-11-17T16:24:00.000 HMD0235 Did not accumulate hazardous waste in a container or tank. 22 CCR 66262.34(a)(1)(A) DEH2002-HUPFP-109623 Permit Renewed Υ 37-000-109623 Hazardous Waste Generator Routine 5784387 2017-11-17T00:00:00.000 Return To Compliance Date: No Class II Underground Storage Tank Id: Not reported Not reported 2020-01-30T02:12:13.000 2017-11-15T00:00:00.000 HMD1604 Failed to maintain secondary containment empty. 22 CCR 66265.196(b) and (c); 66265.194(c)

DEH2002-HUPFP-109623

Hazardous Waste Generator

2018-08-17T00:00:00.000

Permit Renewed

37-000-109623

Site Investigation

6030484

No

Υ

1000294639

Record ID: Permit Status: Active Permit: Facility Id Number: Program Element: Inspection Type: Inspection Number: Return To Compliance Date: Nov:

Database(s)

EDR ID Number EPA ID Number

# CHEMTRONICS INC (Continued)

EMIRONICS INC (Continued)	1
Violation Classification: Underground Storage Tank Id: Container/Tank Id: Last Update: Inspection Date: Violation Code:	Minor Not reported 2020-01-30T02:12:13.000 2018-07-31T00:00:0000 3030007 Failed to properly label/date hazardous waste container &/or tank. 22 CCR 66262.34(f)
Record ID: Permit Status: Active Permit: Facility Id Number: Program Element: Inspection Type: Inspection Number: Return To Compliance Date: Nov: Violation Classification: Underground Storage Tank Id: Container/Tank Id: Last Update: Inspection Date: Violation Code:	DEH2002-HUPFP-109623 Permit Renewed Y 37-000-109623 Hazardous Waste Generator Routine 4096378 2013-07-01T00:00:00.000 No Minor Not reported Not reported Not reported 2020-01-30T02:12:13.000 2013-05-09T07:52:00.000 3130007 RCRA: Failure to properly close hazardous waste containers when not in active use. 22 CCR 15 66265.173
Record ID: Permit Status: Active Permit: Facility Id Number: Program Element: Inspection Type: Inspection Number: Return To Compliance Date: Nov: Violation Classification: Underground Storage Tank Id: Container/Tank Id: Last Update: Inspection Date: Violation Code:	DEH2002-HUPFP-109623 Permit Renewed Y 37-000-109623 Hazardous Materials Release Response Plans Site Investigation 6030484 2018-08-17T00:00:00.000 No Class II Not reported Not reported Not reported 2020-01-30T02:12:13.000 2018-07-31T00:00:000 1010004 Chemical inventory incomplete or not submitted in CERS. HSC 25505(a)(1); 25507(a); 25508.1(a-b); 19 CCR 2654 (a) or (d)
Record ID: Permit Status: Active Permit: Facility Id Number: Program Element: Inspection Type: Inspection Number: Return To Compliance Date: Nov: Violation Classification: Underground Storage Tank Id: Container/Tank Id: Last Update: Inspection Date: Violation Code:	DEH2002-HUPFP-109623 Permit Renewed Y 37-000-109623 Locally Collected Violations Routine 4096378 2013-07-01T00:00:00.000 No Minor Not reported Not reported 2020-01-30T02:12:13.000 2013-05-09T07:52:00.000 1 Violation

Database(s)

EDR ID Number EPA ID Number

#### CHEMTRONICS INC (Continued)

1000294639

Record ID: DEH2002-HUPFP-109623 Permit Status: Permit Renewed Active Permit: Y 37-000-109623 Facility Id Number: Program Element: Hazardous Waste Generator Inspection Type: Routine Inspection Number: 4991279 2015-12-17T00:00:00.000 Return To Compliance Date: Nov: No Violation Classification: Minor Underground Storage Tank Id: Not reported Container/Tank Id: Not reported 2020-01-30T02:12:13.000 Last Update: Inspection Date: 2015-11-17T16:24:00.000 Violation Code: HMD1604 Failed to maintain secondary containment empty. 22 CCR 66265.196(b) and (c); 66265.194(c) DEH2002-HUPFP-109623 Record ID: Permit Status: Permit Renewed Active Permit: Υ Facility Id Number: 37-000-109623 Program Element: Hazardous Waste Generator Inspection Type: Routine Inspection Number: 4991279 2015-12-17T00:00:00.000 Return To Compliance Date: Nov: No Violation Classification: Minor Underground Storage Tank Id: Not reported Container/Tank Id: Not reported Last Update: 2020-01-30T02:12:13.000 Inspection Date: 2015-11-17T16:24:00.000 Violation Code: 3130003 Failed to properly label/date hazardous waste container or tank. 22 CCR 66262.34(f), 66262.34(a)(2), 66262.34(a)(3) DEH2002-HUPFP-109623 Record ID: Permit Status: Permit Renewed Active Permit: Υ Facility Id Number: 37-000-109623 Program Element: Locally Collected Violations Inspection Type: Routine Inspection Number: 4096378 Return To Compliance Date: 2013-07-01T00:00:00.000 Nov: No Violation Classification: Minor Underground Storage Tank Id: Not reported Container/Tank Id: Not reported Last Update: 2020-01-30T02:12:13.000 Inspection Date: 2013-05-09T07:52:00.000 Violation Code: 2 Violation DEH2002-HUPFP-109623 Record ID: Permit Status: Permit Renewed Active Permit: Facility Id Number: 37-000-109623 Program Element: Locally Collected Violations Inspection Type: Routine Inspection Number: 4096378

2013-07-01T00:00:00.000

2020-01-30T02:12:13.000

2013-05-09T07:52:00.000

No

Minor

Not reported

Not reported

3 Violation

Database(s)

EDR ID Number EPA ID Number

1000294639

### CHEMTRONICS INC (Continued)

Return To Compliance Date: Nov: Violation Classification: Underground Storage Tank Id: Container/Tank Id: Last Update: Inspection Date: Violation Code:

## UST DTL:

Record ID: Permit Status: Active Permit: Facility Id Number: Facility Type (Ust Facility): Tank Owner Name: Tankid: Tank Status: Date Ust Permanently Closed: Tank Use: Piping System Type: Last Updated: Tank Capacityin Gallons: Tank Contents: Type Of Tank:

Record ID: Permit Status: Active Permit: Facility Id Number: Facility Type (Ust Facility): Tank Owner Name: Tankid: Tank Status: Date Ust Permanently Closed: Tank Use: Piping System Type: Last Updated: Tank Capacityin Gallons: Tank Contents: Type Of Tank: DEH2002-HUPFP-109623 Permit Renewed Υ 37-000-109623 Not reported GKN AEROSPACE CHEM-TRONICS INC 20672 Exempt Not reported Not reported Not reported 2020-01-30T02:12:37.000 75000 Not reported 01 DEH2002-HUPFP-109623 Permit Renewed Υ 37-000-109623 Not reported **GKN AEROSPACE CHEM-TRONICS INC** 20673 Exempt Not reported Not reported Not reported 2020-01-30T02:12:37.000 9000 Not reported 01

Waste and Materials: Record ID: Permit Status: Active Permit: Child Record Id: Trade Secret: Hazardous Material Type: Last Updated: Chemical Name: Common Name: Case Number:

Record ID: Permit Status: DEH2002-HUPFP-109623 Permit Renewed Y DEH2017-HCHEM-0153171 N Mixture 2018-04-03T00:47:13.000 Bonderite C-IC SmutgoNC akaTURCO LIQUID SMUT-GO Turco Liquid Smut-Go Mixture

DEH2002-HUPFP-109623 Permit Renewed

Database(s)

EDR ID Number EPA ID Number

## CHEMTRONICS INC (Continued)

EMIRONICS INC (Continued)	
Active Permit:	Y
Child Record Id:	DEH2017-HCHEM-0153172
Trade Secret:	N
Hazardous Material Type:	Mixture
Last Updated:	2018-04-03T00:47:13.000
Chemical Name:	Bonderite C-AK 4181L Aero - aka TURCO T-4181
Common Name:	Turco T-4181 Alkaline rust Remover
Case Number:	Mixture
Record ID:	DEH2002-HUPFP-109623
Permit Status:	Permit Renewed
Active Permit:	Y
Child Record Id:	DEH2017-HCHEM-0153173
Trade Secret:	N
Hazardous Material Type:	Pure
Last Updated:	2018-04-03T00:47:13.000
Chemical Name:	Liquid Argon, Bulk
Common Name:	Liquid Argon, Bulk
Case Number:	7440-37-1
Record ID:	DEH2002-HUPFP-109623
Permit Status:	Permit Renewed
Active Permit:	Y
Child Record Id:	DEH2017-HCHEM-0153189
Trade Secret:	N
Hazardous Material Type:	Mixture
Last Updated:	2018-04-03T00:47:13.000
Chemical Name:	Almco 2260D Finishing Compound (surfactant)
Common Name:	Almco 2260D Finishing Compound (surfactant)
Case Number:	Mixture
Record ID:	DEH2002-HUPFP-109623
Permit Status:	Permit Renewed
Active Permit:	Y
Child Record Id:	DEH2017-HCHEM-0153199
Trade Secret:	N
Hazardous Material Type:	Mixture
Last Updated:	2018-04-03T00:47:13.000
Chemical Name:	10 % NITRIC, 3% HF
Common Name:	Etchants, Acid, Titanium
Case Number:	Mixture
Record ID:	DEH2002-HUPFP-109623
Permit Status:	Permit Renewed
Active Permit:	Y
Child Record Id:	DEH2017-HWAST-0131449
Trade Secret:	N
Hazardous Material Type:	Not reported
Last Updated:	2018-04-03T00:47:15.000
Chemical Name:	WASTE 341 ORGANIC LIQUIDS W/HALOGENS
Common Name:	Maskant Waste (D001)
Case Number:	Not reported
Record ID:	DEH2002-HUPFP-109623
Permit Status:	Permit Renewed
Active Permit:	Y
Child Record Id:	DEH2017-HWAST-0131450

Database(s)

EDR ID Number EPA ID Number

## CHEMTRONICS INC (Continued)

EMTRONICS INC (Continued)	
Trade Secret:	N
Hazardous Material Type:	Not reported
Last Updated:	2018-04-03T00:47:15.000
Chemical Name:	Waste 181- Other Inorganic solid waste - Paint Filters
Common Name:	Paint Booth Filters (D007, D008)
Case Number:	Not reported
Record ID:	DEH2002-HUPFP-109623
Permit Status:	Permit Renewed
Active Permit:	Y
Child Record Id:	DEH2017-HWAST-0131451
Trade Secret:	N
Hazardous Material Type:	Not reported
Last Updated:	2018-04-03T00:47:15.000
Chemical Name:	WASTE 791 LIQUIDS WITH PH <or= 2<="" td=""></or=>
Common Name:	Acid and Alkaline Rinses, Unit 2, CA, Bldg 1
Case Number:	Not reported
Record ID:	DEH2002-HUPFP-109623
Permit Status:	Permit Renewed
Active Permit:	Y
Child Record Id:	DEH2017-HWAST-0131476
Trade Secret:	N
Hazardous Material Type:	Not reported
Last Updated:	2018-04-03T00:47:15.000
Chemical Name:	Lead
Common Name:	Waste, Lead Tape/Foil
Case Number:	Not reported
Record ID:	DEH2002-HUPFP-109623
Permit Status:	Permit Renewed
Active Permit:	Y
Child Record Id:	DEH2017-HCHEM-0153178
Trade Secret:	N
Hazardous Material Type:	Pure
Last Updated:	2018-04-03T00:47:13.000
Chemical Name:	Acetone
Common Name:	Acetone
Case Number:	67-64-1
Record ID:	DEH2002-HUPFP-109623
Permit Status:	Permit Renewed
Active Permit:	Y
Child Record Id:	DEH2017-HCHEM-0153193
Trade Secret:	N
Hazardous Material Type:	Mixture
Last Updated:	2018-04-03T00:47:13.000
Chemical Name:	SILICA POWDER
Common Name:	Novacite 200 Abrasive powder
Case Number:	14808-60-7
Record ID:	DEH2002-HUPFP-109623
Permit Status:	Permit Renewed
Active Permit:	Y
Child Record Id:	DEH2019-HCHEM-0210278
Trade Secret:	N
Hazardous Material Type:	Pure

Database(s)

EDR ID Number EPA ID Number

#### **CHEMTRONICS INC (Continued)**

Last Updated: 2020-01-30T02:12:23.000 ALUMINUM OXIDE, BLAST GRIT Chemical Name: Aluminum Oxide, Blast Grit Common Name: Case Number: 1344-28-1 Record ID: DEH2002-HUPFP-109623 Permit Status: Permit Renewed Active Permit: Υ Child Record Id: DEH2019-HCHEM-0210289 Trade Secret: Ν Hazardous Material Type: Mixture 2020-01-30T02:12:23.000 Last Updated: Chemical Name: **Rochelle Salt solution** Common Name: **Electrolytic Stripping Solutions** Case Number: Mixture DEH2002-HUPFP-109623 Record ID: Permit Status: Permit Renewed Active Permit: Υ DEH2019-HCHEM-0210290 Child Record Id: Trade Secret: Ν Hazardous Material Type: Mixture Last Updated: 2020-01-30T02:12:23.000 Chemical Name: ENAMEL PAINTS Common Name: **Enamel Paints** Case Number: Mixture Record ID: DEH2002-HUPFP-109623 Permit Status: Permit Renewed Active Permit: Υ Child Record Id: DEH2019-HCHEM-0210291 Trade Secret: Ν Hazardous Material Type: Mixture 2020-01-30T02:12:23.000 Last Updated: 35% HCL, 15% NITRIC,1% HF, 1% CR, 1% NI Chemical Name: Common Name: Etchants, Acid, Inconel Case Number: Mixture Record ID: DEH2002-HUPFP-109623 Permit Status: Permit Renewed Active Permit: Υ Child Record Id: DEH2019-HCHEM-0210292 Trade Secret: Ν Hazardous Material Type: Mixture 2020-01-30T02:12:23.000 Last Updated: 10 % NITRIC, 3% HF Chemical Name: Common Name: Etchants, Acid, Titanium Case Number: Mixture Record ID: DEH2002-HUPFP-109623 Permit Status: Permit Renewed Active Permit: DEH2019-HCHEM-0210298 Child Record Id: Trade Secret: Ν Hazardous Material Type: Pure 2020-01-30T02:12:23.000 Last Updated: Chemical Name: HELIUM GAS-BULK

Database(s)

EDR ID Number EPA ID Number

#### **CHEMTRONICS INC (Continued)**

Common Name: Helium Gas- Bulk 7727-37-9 Case Number: Record ID: DEH2002-HUPFP-109623 Permit Status: Permit Renewed Active Permit: Y DEH2019-HCHEM-0210299 Child Record Id: Trade Secret: Ν Hazardous Material Type: Pure Last Updated: 2020-01-30T02:12:23.000 Chemical Name: HONING OIL Honing Oil Common Name: Case Number: mixture DEH2002-HUPFP-109623 Record ID: Permit Status: Permit Renewed Active Permit: Y DEH2019-HCHEM-0210307 Child Record Id: Trade Secret: Ν Hazardous Material Type: Pure 2020-01-30T02:12:23.000 Last Updated: Chemical Name: Liquid Oxygen, Bulk Common Name: Liquid Oxygen, Bulk Case Number: 7782-44-7 DEH2002-HUPFP-109623 Record ID: Permit Status: Permit Renewed Active Permit: Υ DEH2019-HCHEM-0210308 Child Record Id: Trade Secret: Ν Hazardous Material Type: Pure Last Updated: 2020-01-30T02:12:23.000 Chemical Name: LPS GREASELESS LUBRICANTS Common Name: LPS Greaseless Lubricants Case Number: Mixture Record ID: DEH2002-HUPFP-109623 Permit Status: Permit Renewed Active Permit: Υ DEH2019-HCHEM-0210309 Child Record Id: Trade Secret: Ν Hazardous Material Type: Mixture Last Updated: 2020-01-30T02:12:23.000 Chemical Name: Waste 223 - Unspecified Oil containing waste Common Name: Machine Coolants and oily waters Case Number: Waste DEH2002-HUPFP-109623 Record ID: Permit Status: Permit Renewed Active Permit: Υ Child Record Id: DEH2019-HCHEM-0210314 Trade Secret: Ν Hazardous Material Type: Mixture Last Updated: 2020-01-30T02:12:23.000 Chemical Name: Waste 343 - Unspecified Organic Liquid Mixture Common Name: Oilv Water Case Number: Waste

Database(s)

EDR ID Number EPA ID Number

#### **CHEMTRONICS INC (Continued)**

1000294639

Record ID: DEH2002-HUPFP-109623 Permit Renewed Permit Status: Active Permit: Y Child Record Id: DEH2019-HCHEM-0210315 Trade Secret: Ν Hazardous Material Type: Pure 2020-01-30T02:12:23.000 Last Updated: Chemical Name: 1-Chloro-4-(Trifluoromethyl)-Benzene Common Name: Oxsol 100 Case Number: 98-56-6 DEH2002-HUPFP-109623 Record ID: Permit Status: Permit Renewed Active Permit: Child Record Id: DEH2019-HCHEM-0210316 Trade Secret: N Hazardous Material Type: Mixture 2020-01-30T02:12:23.000 Last Updated: Chemical Name: Waste 461 - Paint Sludge Common Name: Paint Sludge Case Number: Waste Record ID: DEH2002-HUPFP-109623 Permit Status: Permit Renewed Active Permit: Y DEH2019-HWAST-0182634 Child Record Id: Trade Secret: Ν Hazardous Material Type: Not reported 2020-01-30T02:12:33.000 Last Updated: WASTE 791 - LIQUIDS WITH PH <OR= 2 Chemical Name: Acid and Alkaline Rinses, Unit 2, CA, Bldg 1 Common Name: Case Number: Not reported DEH2002-HUPFP-109623 Record ID: Permit Renewed Permit Status: Active Permit: Y Child Record Id: DEH2019-HWAST-0182635 Trade Secret: Ν Hazardous Material Type: Not reported 2020-01-30T02:12:33.000 Last Updated: Chemical Name: WASTE 792 - LIQUIDS W/PH <OR= 2 W/METALS Common Name: Acid and Alkaline Rinses: PBR, UNIT 1 (D002, D007) Case Number: Not reported Record ID: DEH2002-HUPFP-109623 Permit Status: Permit Renewed Active Permit: Υ DEH2019-HWAST-0182637 Child Record Id: Trade Secret: Ν Hazardous Material Type: Not reported Last Updated: 2020-01-30T02:12:33.000 Chemical Name: Waste 792 - LIQUIDS W/PH <OR= 2 W/METALS Alodine Tank waste solution Common Name: Case Number: Not reported Record ID: DEH2002-HUPFP-109623 Permit Status: Permit Renewed

Database(s)

EDR ID Number EPA ID Number

#### CHEMTRONICS INC (Continued)

Active Permit: Y DEH2019-HWAST-0182643 Child Record Id: Trade Secret: Ν Hazardous Material Type: Not reported Last Updated: 2020-01-30T02:12:33.000 Soda-Lime Glass Chemical Name: **Glass Impact Beads** Common Name: Case Number: Not reported Record ID: DEH2002-HUPFP-109623 Permit Status: Permit Renewed Active Permit: Y Child Record Id: DEH2018-HCHEM-0191492 Trade Secret: Ν Hazardous Material Type: Mixture 2019-01-24T00:41:20.000 Last Updated: Chemical Name: AC-824-ST-1A-0 Maskant (80% Oxsol 100) Common Name: AC-824-ST-1A-0 Maskant (80% Oxsol 100) Case Number: 98-56-6 Record ID: DEH2002-HUPFP-109623 Permit Status: Permit Renewed Active Permit: Υ Child Record Id: DEH2018-HCHEM-0191493 Trade Secret: Ν Hazardous Material Type: Pure 2019-01-24T00:41:20.000 Last Updated: Chemical Name: ACETYLENE GAS Common Name: Acetylene Gas 74-86-2 Case Number: Record ID: DEH2002-HUPFP-109623 Permit Status: Permit Renewed Active Permit: DEH2018-HCHEM-0191494 Child Record Id: Trade Secret: Ν Hazardous Material Type: Mixture Last Updated: 2019-01-24T00:41:20.000 Chemical Name: HF 10% & NITRIC 40% Common Name: Acid Cleaning Solutions (Chem-brite) Case Number: Mixture Record ID: DEH2002-HUPFP-109623 Permit Status: Permit Renewed Active Permit: Υ DEH2018-HCHEM-0191495 Child Record Id: Trade Secret: Ν Hazardous Material Type: Mixture 2019-01-24T00:41:20.000 Last Updated: Chemical Name: Acid Solution Common Name: Acid Cleaning Solutions (small Tanks) Case Number: Mixture Record ID: DEH2002-HUPFP-109623 Permit Status: Permit Renewed Active Permit: Υ Child Record Id: DEH2018-HCHEM-0191496

Database(s)

EDR ID Number **EPA ID Number** 

#### **CHEMTRONICS INC (Continued)**

Trade Secret:

Last Updated:

Chemical Name:

Common Name:

Case Number:

Active Permit:

Last Updated:

Chemical Name:

Common Name:

Case Number:

Permit Status: Active Permit:

Child Record Id:

Trade Secret:

Last Updated: Chemical Name:

Common Name:

Case Number:

Active Permit: Child Record Id:

Trade Secret:

Last Updated:

Case Number:

Chemical Name: Common Name:

Record ID: Permit Status:

Record ID:

Child Record Id: Trade Secret:

Hazardous Material Type:

Record ID: Permit Status:

Ν Hazardous Material Type: Mixture 2019-01-24T00:41:20.000 15 - 30% Hydrochloric Acid Acid Pickle Solution 7647-01-0 DEH2002-HUPFP-109623 Permit Renewed Y DEH2018-HCHEM-0191497 Ν Mixture 2019-01-24T00:41:20.000 ACRYLIC PAINTS- WATER BASED Acrylic paints - water based Mixture DEH2002-HUPFP-109623 Permit Renewed Y DEH2018-HCHEM-0191498 Ν Hazardous Material Type: Mixture 2019-01-24T00:41:20.000 ACTIVOL 1357 (SURFACTANT) Activol 1357 (Surfactant) Mixture DEH2002-HUPFP-109623 Permit Renewed DEH2018-HCHEM-0191499 Ν Hazardous Material Type: Mixture 2019-01-24T00:41:20.000 Aerospace Primers w/ Chromium Aerospace Primers w/ Chromium Mixture DEH2002-HUPFP-109623 Permit Renewed

Record ID: Permit Status: Active Permit: Child Record Id: Trade Secret: Hazardous Material Type: Last Updated: Chemical Name: Common Name: Case Number:

Υ

Ν

Mixture

25% NaOH

1310-73-2

Record ID: Permit Status: Active Permit: Child Record Id: Trade Secret: Hazardous Material Type: DEH2002-HUPFP-109623 Permit Renewed DEH2018-HCHEM-0191501 Ν Mixture

DEH2018-HCHEM-0191500

2019-01-24T00:41:20.000

Alkaline Cleaning Solutions n.o.s

Database(s)

EDR ID Number EPA ID Number

#### **CHEMTRONICS INC (Continued)**

Last Updated: 2019-01-24T00:41:20.000 Chemical Name: Sodium Hydroxide solution Common Name: Alkaline Cleaning Solutions n.o.s (small tanks) Case Number: Mixture DEH2002-HUPFP-109623 Record ID: Permit Status: Permit Renewed Active Permit: Y Child Record Id: DEH2018-HCHEM-0191502 Trade Secret: Ν Hazardous Material Type: Mixture 2019-01-24T00:41:20.000 Last Updated: Chemical Name: Almco 2260D Finishing Compound (surfactant) Common Name: Almco 2260D Finishing Compound (surfactant) Case Number: Mixture Record ID: DEH2002-HUPFP-109623 Permit Status: Permit Renewed Active Permit: Υ DEH2018-HCHEM-0191503 Child Record Id: Trade Secret: Ν Hazardous Material Type: Mixture Last Updated: 2019-01-24T00:41:20.000 Chemical Name: CHROMIC ACID Common Name: Alodine 1200 (Chemical conversion coating) Case Number: mixture Record ID: DEH2002-HUPFP-109623 Permit Status: Permit Renewed Active Permit: Υ Child Record Id: DEH2018-HCHEM-0191504 Trade Secret: Ν Hazardous Material Type: Pure Last Updated: 2019-01-24T00:41:20.000 ALUMINUM OXIDE, BLAST GRIT Chemical Name: Aluminum Oxide, Blast Grit Common Name: 1344-28-1 Case Number: DEH2002-HUPFP-109623 Record ID: Permit Status: Permit Renewed Active Permit: Υ Child Record Id: DEH2018-HCHEM-0191505 Trade Secret: Ν Hazardous Material Type: Mixture 2019-01-24T00:41:20.000 Last Updated: ETHYLENE GLYCOL Chemical Name: Common Name: Antifreeze Case Number: 107-21-1 Record ID: DEH2002-HUPFP-109623 Permit Status: Permit Renewed Active Permit: DEH2018-HCHEM-0191506 Child Record Id: Trade Secret: Ν Hazardous Material Type: Mixture 2019-01-24T00:41:20.000 Last Updated: Chemical Name: ARDROX 9704 FLUORESCENT DYE PENETRANT

Database(s)

EDR ID Number EPA ID Number

#### **CHEMTRONICS INC (Continued)**

Common Name: Ardrox 9704 Fluorescent Dye Penetrant Case Number: Mixture Record ID: DEH2002-HUPFP-109623 Permit Status: Permit Renewed Active Permit: DEH2018-HCHEM-0191507 Child Record Id: Trade Secret: Ν Hazardous Material Type: Mixture Last Updated: 2019-01-24T00:41:20.000 Chemical Name: ARDOX 9814 FLUORESCENT DYE PENETRANT Ardrox 9814 Fluorescent Dye Penetrant Common Name: Case Number: Mixture DEH2002-HUPFP-109623 Record ID: Permit Status: Permit Renewed Active Permit: Y DEH2018-HCHEM-0191508 Child Record Id: Trade Secret: Ν Hazardous Material Type: Mixture Last Updated: 2019-01-24T00:41:20.000 Chemical Name: ARDOX 9881 EMULSIFIER Common Name: Ardrox 9881 Emulsifier Case Number: Mixture Record ID: DEH2002-HUPFP-109623 Permit Status: Permit Renewed Active Permit: Υ DEH2018-HCHEM-0191509 Child Record Id: Trade Secret: Ν Hazardous Material Type: Pure Last Updated: 2019-01-24T00:41:20.000 Chemical Name: ARGON GAS, CYLINDER Common Name: Argon gas, cylinder 7440-37-1 Case Number: Record ID: DEH2002-HUPFP-109623 Permit Status: Permit Renewed Active Permit: Υ DEH2018-HCHEM-0191510 Child Record Id: Trade Secret: Ν Hazardous Material Type: Pure Last Updated: 2019-01-24T00:41:20.000 Chemical Name: CARBON DIOXIDE CYLINDER Common Name: Carbon Dioxide Cylinder Case Number: 124-38-9 DEH2002-HUPFP-109623 Record ID: Permit Status: Permit Renewed Active Permit: Υ Child Record Id: DEH2018-HCHEM-0191511 Trade Secret: Ν Hazardous Material Type: Mixture Last Updated: 2019-01-24T00:41:20.000 Chemical Name: Sodium Hydroxide Solution 50% Common Name: Caustic Soda Solution 50% Case Number: 1310-73-2

Database(s)

EDR ID Number EPA ID Number

#### **CHEMTRONICS INC (Continued)**

# 1000294639

Record ID: DEH2002-HUPFP-109623 Permit Renewed Permit Status: Active Permit: Y Child Record Id: DEH2018-HCHEM-0191512 Trade Secret: Ν Hazardous Material Type: Pure 2019-01-24T00:41:20.000 Last Updated: Chemical Name: **D-LIMONENE 90%** Common Name: Citrus Stripper / Cleaner Case Number: 5989-27-5 DEH2002-HUPFP-109623 Record ID: Permit Status: Permit Renewed Active Permit: Child Record Id: DEH2018-HCHEM-0191513 Trade Secret: N Hazardous Material Type: Mixture 2019-01-24T00:41:20.000 Last Updated: Chemical Name: OIL - BASE Croda Fluid Preservative oil Common Name: Case Number: Mixture Record ID: DEH2002-HUPFP-109623 Permit Status: Permit Renewed Active Permit: Y Child Record Id: DEH2018-HCHEM-0191514 Trade Secret: Ν Hazardous Material Type: Pure 2019-01-24T00:41:20.000 Last Updated: DIESEL FUEL OIL Chemical Name: **Diesel Fuel Oil** Common Name: Case Number: 68476-34-6 DEH2002-HUPFP-109623 Record ID: Permit Renewed Permit Status: Active Permit: Y Child Record Id: DEH2018-HCHEM-0191515 Trade Secret: Ν Hazardous Material Type: Mixture 2019-01-24T00:41:20.000 Last Updated: Chemical Name: **Rochelle Salt solution** Common Name: **Electrolytic Stripping Solutions** Case Number: Mixture Record ID: DEH2002-HUPFP-109623 Permit Status: Permit Renewed Active Permit: Υ DEH2018-HCHEM-0191516 Child Record Id: Trade Secret: Ν Mixture Hazardous Material Type: 2019-01-24T00:41:20.000 Last Updated: Chemical Name: ENAMEL PAINTS Common Name: **Enamel Paints** Case Number: Mixture Record ID: DEH2002-HUPFP-109623 Permit Status: Permit Renewed

Y

Database(s)

EDR ID Number **EPA ID Number** 

#### **CHEMTRONICS INC (Continued)**

Active Permit:

Last Updated: Chemical Name:

Record ID:

Permit Status:

Active Permit:

Trade Secret:

Last Updated: Chemical Name:

Common Name:

Case Number:

Permit Status:

Active Permit:

Trade Secret:

Last Updated:

Chemical Name:

Common Name:

Case Number:

Permit Status:

Active Permit:

Last Updated:

Chemical Name:

Common Name:

Case Number:

Permit Status:

Active Permit:

Last Updated: Chemical Name:

Common Name:

Case Number:

Permit Status:

Active Permit:

Child Record Id:

Record ID:

Child Record Id: Trade Secret:

Record ID:

Child Record Id: Trade Secret:

Record ID:

Child Record Id:

Record ID:

Child Record Id:

Common Name: Case Number:

Child Record Id: Trade Secret:

DEH2018-HCHEM-0191517 Ν Hazardous Material Type: Mixture 2019-01-24T00:41:20.000 35% HCL, 15% NITRIC,1% HF, 1% CR, 1% NI Etchants, Acid, Inconel Mixture DEH2002-HUPFP-109623 Permit Renewed Y DEH2018-HCHEM-0191518 Ν Hazardous Material Type: Mixture 2019-01-24T00:41:20.000 10 % NITRIC, 3% HF Etchants, Acid, Titanium Mixture DEH2002-HUPFP-109623 Permit Renewed Υ DEH2018-HCHEM-0191519 Ν Hazardous Material Type: Pure 2019-01-24T00:41:20.000 EXXON MOBILE DTE LUBRICATION OILS Exxon Mobile DTE Lubrication Oils Mixture DEH2002-HUPFP-109623 Permit Renewed DEH2018-HCHEM-0191520 Ν Hazardous Material Type: Pure 2019-01-24T00:41:20.000 Exxon Mobile Vactra Oils 1,2,3,4 Exxon Mobile Vactra Oils 1,2,3,4 Mixture DEH2002-HUPFP-109623 Permit Renewed Υ DEH2018-HCHEM-0191521 Ν Hazardous Material Type: Pure 2019-01-24T00:41:20.000 FERRIC CHLORIDE Ferric Chloride 7705-08-0 DEH2002-HUPFP-109623 Permit Renewed Υ

DEH2018-HCHEM-0191522

Database(s)

EDR ID Number **EPA ID Number** 

#### **CHEMTRONICS INC (Continued)**

Trade Secret: Ν Hazardous Material Type: Pure Last Updated: 2019-01-24T00:41:20.000 Chemical Name: ALMANDITE GARNET Common Name: Garnet Abrasive Sand Case Number: 1302-62-1 DEH2002-HUPFP-109623 Record ID: Permit Status: Permit Renewed Active Permit: Y DEH2018-HCHEM-0191523 Child Record Id: Trade Secret: Ν Hazardous Material Type: Pure Last Updated: 2019-01-24T00:41:20.000 Heavy Petroleum Lubricating Oils, Various Chemical Name: Heavy Petroleum Lubricating Oils, Various Common Name: Case Number: Mixture DEH2002-HUPFP-109623 Record ID: Permit Renewed Permit Status: Active Permit: Y Child Record Id: DEH2018-HCHEM-0191524 Trade Secret: Ν Hazardous Material Type: Pure 2019-01-24T00:41:20.000 Last Updated: Chemical Name: HELIUM GAS-BULK Common Name: Helium Gas- Bulk Case Number: 7727-37-9 DEH2002-HUPFP-109623 Record ID: Permit Status: Permit Renewed Active Permit: Child Record Id: DEH2018-HCHEM-0191525 Trade Secret: Ν Hazardous Material Type: Pure 2019-01-24T00:41:20.000 Last Updated: HONING OIL Chemical Name: Common Name: Honing Oil Case Number: mixture DEH2002-HUPFP-109623 Record ID: Permit Status: Permit Renewed Active Permit: Υ DEH2018-HCHEM-0191526 Child Record Id: Trade Secret: Ν Hazardous Material Type: Mixture Last Updated: 2019-01-24T00:41:20.000 HYDROCHLORIC ACID 35% (MURIATIC ACID) Chemical Name: Common Name: Hydrochloric Acid 35% (Muratic Acid) Case Number: 7647-01-0 Record ID: DEH2002-HUPFP-109623 Permit Status: Permit Renewed Active Permit: Child Record Id: DEH2018-HCHEM-0191527 Trade Secret: Ν Hazardous Material Type: Mixture

Database(s)

EDR ID Number EPA ID Number

#### CHEMTRONICS INC (Continued)

Last Updated: 2019-01-24T00:41:20.000 HYDROFLUORIC ACID 49% Chemical Name: Hydrofluoric Acid 49% Common Name: Case Number: Mixture Record ID: DEH2002-HUPFP-109623 Permit Status: Permit Renewed Active Permit: Υ Child Record Id: DEH2018-HCHEM-0191530 Trade Secret: Ν Pure Hazardous Material Type: 2019-01-24T00:41:20.000 Last Updated: ISOPROPYL ALCOHOL, ANHYDROUS Chemical Name: Common Name: Isopropyl Alcohol, Anhydrous Case Number: 67-63-0 Record ID: DEH2002-HUPFP-109623 Permit Status: Permit Renewed Active Permit: Υ DEH2018-HCHEM-0191534 Child Record Id: Trade Secret: Ν Hazardous Material Type: Pure Last Updated: 2019-01-24T00:41:20.000 Chemical Name: LPS GREASELESS LUBRICANTS LPS Greaseless Lubricants Common Name: Case Number: Mixture Record ID: DEH2002-HUPFP-109623 Permit Status: Permit Renewed Active Permit: Υ Child Record Id: DEH2018-HCHEM-0191535 Trade Secret: Ν Hazardous Material Type: Mixture Last Updated: 2019-01-24T00:41:20.000 Waste 223 - Unspecified Oil containing waste Chemical Name: Common Name: Machine Coolants and oily waters Case Number: Waste DEH2002-HUPFP-109623 Record ID: Permit Status: Permit Renewed Active Permit: Υ Child Record Id: DEH2018-HCHEM-0191536 Trade Secret: Ν Hazardous Material Type: Mixture 2019-01-24T00:41:20.000 Last Updated: METEX M629 SALT Chemical Name: Common Name: Metex M629 Salt Case Number: Mixture Record ID: DEH2002-HUPFP-109623 Permit Status: Permit Renewed Active Permit: DEH2018-HCHEM-0191538 Child Record Id: Trade Secret: Ν Hazardous Material Type: Mixture 2019-01-24T00:41:20.000 Last Updated: Chemical Name: SILICA POWDER

Database(s)

EDR ID Number EPA ID Number

#### **CHEMTRONICS INC (Continued)**

Common Name: Novacite 200 Abrasive powder 14808-60-7 Case Number: Record ID: DEH2002-HUPFP-109623 Permit Status: Permit Renewed Active Permit: Y Child Record Id: DEH2018-HCHEM-0191539 Trade Secret: Ν Hazardous Material Type: Not reported Last Updated: 2019-01-24T00:41:20.000 Chemical Name: Waste 223 - Unspecified Oil containing waste **Oily Debris** Common Name: Case Number: Waste DEH2002-HUPFP-109623 Record ID: Permit Status: Permit Renewed Active Permit: Y DEH2018-HCHEM-0191540 Child Record Id: Trade Secret: Ν Hazardous Material Type: Mixture Last Updated: 2019-01-24T00:41:20.000 Chemical Name: Waste 343 - Unspecified Organic Liquid Mixture Common Name: Oilv Water Case Number: Waste DEH2002-HUPFP-109623 Record ID: Permit Status: Permit Renewed Active Permit: Υ DEH2018-HCHEM-0191555 Child Record Id: Trade Secret: Ν Mixture Hazardous Material Type: Last Updated: 2019-01-24T00:41:20.000 Chemical Name: **Xylene** Common Name: **Xylene** 1330-20-7 Case Number: Record ID: DEH2002-HUPFP-109623 Permit Status: Permit Renewed Active Permit: Υ DEH2018-HCHEM-0191541 Child Record Id: Trade Secret: Ν Hazardous Material Type: Pure Last Updated: 2019-01-24T00:41:20.000 Chemical Name: 1-Chloro-4-(Trifluoromethyl)-Benzene Oxsol 100 Common Name: 98-56-6 Case Number: DEH2002-HUPFP-109623 Record ID: Permit Status: Permit Renewed Active Permit: Υ Child Record Id: DEH2018-HCHEM-0191542 Trade Secret: Ν Hazardous Material Type: Mixture Last Updated: 2019-01-24T00:41:20.000 Chemical Name: Waste 461 - Paint Sludge Paint Sludge Common Name: Case Number: Waste

Database(s)

EDR ID Number EPA ID Number

## CHEMTRONICS INC (Continued)

Record ID:	DEH2002-HUPFP-109623
Permit Status:	Permit Renewed
Active Permit:	Y
Child Record Id:	DEH2018-HCHEM-0191543
Trade Secret:	N
Hazardous Material Type:	Mixture
Last Updated:	2019-01-24T00:41:20.000
Chemical Name:	PHOTO-FIXER, DEVELOPER, CLEANER
Common Name:	Photo-fixer, Developer, Cleaner
Case Number:	Mixture
Record ID:	DEH2002-HUPFP-109623
Permit Status:	Permit Renewed
Active Permit:	Y
Child Record Id:	DEH2018-HCHEM-0191544
Trade Secret:	N
Hazardous Material Type:	Pure
Last Updated:	2019-01-24T00:41:20.000
Chemical Name:	PROPANE
Common Name:	Propane
Case Number:	74-98-6
Record ID:	DEH2002-HUPFP-109623
Permit Status:	Permit Renewed
Active Permit:	Y
Child Record Id:	DEH2018-HCHEM-0191545
Trade Secret:	N
Hazardous Material Type:	Pure
Last Updated:	2019-01-24T00:41:20.000
Chemical Name:	ROCHELLE SALTS
Common Name:	Rochelle salts
Case Number:	6381-59-5
Record ID:	DEH2002-HUPFP-109623
Permit Status:	Permit Renewed
Active Permit:	Y
Child Record Id:	DEH2018-HCHEM-0191546
Trade Secret:	N
Hazardous Material Type:	Pure
Last Updated:	2019-01-24T00:41:20.000
Chemical Name:	SODIUM CARBONATE (SODA ASH)
Common Name:	Sodium Carbonate (SODA ASH)
Case Number:	497-19-8
Record ID:	DEH2002-HUPFP-109623
Permit Status:	Permit Renewed
Active Permit:	Y
Child Record Id:	DEH2018-HCHEM-0191547
Trade Secret:	N
Hazardous Material Type:	Mixture
Last Updated:	2019-01-24T00:41:20.000
Chemical Name:	50/50 BLEND SOLVENT (TOLUENE 50% ALCOHOL 50%)
Common Name:	Solvent Blend 50/50 (Toluene 50% Alcohol 50%)
Case Number:	Mixture
Record ID:	DEH2002-HUPFP-109623
Permit Status:	Permit Renewed

Database(s)

EDR ID Number EPA ID Number

#### CHEMTRONICS INC (Continued)

Active Permit: Y DEH2018-HCHEM-0191548 Child Record Id: Trade Secret: Ν Hazardous Material Type: Pure 2019-01-24T00:41:20.000 Last Updated: Chemical Name: Tartaric Acid Common Name: Tartaric Acid Case Number: 87-69-4 Record ID: DEH2002-HUPFP-109623 Permit Status: Permit Renewed Active Permit: Y Child Record Id: DEH2018-HCHEM-0191549 Trade Secret: Ν Hazardous Material Type: Pure Last Updated: 2019-01-24T00:41:20.000 Chemical Name: Toluene Common Name: Toluene Case Number: 108-88-3 Record ID: DEH2002-HUPFP-109623 Permit Status: Permit Renewed Active Permit: Υ Child Record Id: DEH2018-HCHEM-0191550 Trade Secret: Ν Hazardous Material Type: Mixture Last Updated: 2019-01-24T00:41:20.000 Chemical Name: TRIM MICROSOL 585XT, MACHINE TOOL COOLANT Common Name: TRIM Microsol 585XT, Machine Tool Coolant (Concentrate) Case Number: Mixture Record ID: DEH2002-HUPFP-109623 Permit Status: Permit Renewed Active Permit: DEH2018-HCHEM-0191551 Child Record Id: Trade Secret: Ν Hazardous Material Type: Mixture Last Updated: 2019-01-24T00:41:20.000 Bonderite C-IC SmutgoNC akaTURCO LIQUID SMUT-GO Chemical Name: Common Name: Turco Liquid Smut-Go Case Number: Mixture Record ID: DEH2002-HUPFP-109623 Permit Status: Permit Renewed Active Permit: Υ DEH2018-HCHEM-0191552 Child Record Id: Trade Secret: Ν Hazardous Material Type: Mixture Last Updated: 2019-01-24T00:41:20.000 Chemical Name: Bonderite C-AK 4181L Aero - aka TURCO T-4181 Common Name: Turco T-4181 Alkaline rust Remover Case Number: Mixture Record ID: DEH2002-HUPFP-109623 Permit Status: Permit Renewed Active Permit: Υ Child Record Id: DEH2018-HCHEM-0191553

Database(s)

EDR ID Number EPA ID Number

## CHEMTR

EMTRONICS INC (Continued)	
Trade Secret:	N
Hazardous Material Type:	Pure
Last Updated:	2019-01-24T00:41:20.000
Chemical Name:	Vacuum Oils (Petroleum Base)
Common Name:	Vacuum Oils (Petroleum Base)
Case Number:	Mixture
Record ID:	DEH2002-HUPFP-109623
Permit Status:	Permit Renewed
Active Permit:	Y
Child Record Id:	DEH2018-HCHEM-0191554
Trade Secret:	N
Hazardous Material Type:	Mixture
Last Updated:	2019-01-24T00:41:20.000
Chemical Name:	BONDERITE C-AK VITKL AERO - aka Turco Vitro Klene
Common Name:	Vitro-klene
Case Number:	Mixture
Record ID:	DEH2002-HUPFP-109623
Permit Status:	Permit Renewed
Active Permit:	Y
Child Record Id:	DEH2018-HCHEM-0191556
Trade Secret:	N
Hazardous Material Type:	Mixture
Last Updated:	2019-01-24T00:41:20.000
Chemical Name:	ZIRBLAST CERAMIC MEDIA (ZIRCON SILICON DIOXIDE)
Common Name:	Zirblast Ceramic Media (Zircon Silicon Dioxide)
Case Number:	Mixture
Record ID:	DEH2002-HUPFP-109623
Permit Status:	Permit Renewed
Active Permit:	Y
Child Record Id:	DEH2018-HCHEM-0191557
Trade Secret:	N
Hazardous Material Type:	Mixture
Last Updated:	2019-01-24T00:41:20.000
Chemical Name:	Dimalloy 2005NS and Metco 73FNS-1
Common Name:	Metal Powder 2005/73-1
Case Number:	Mixture
Record ID:	DEH2002-HUPFP-109623
Permit Status:	Permit Renewed
Active Permit:	Y
Child Record Id:	DEH2018-HCHEM-0191558
Trade Secret:	N
Hazardous Material Type:	Mixture
Last Updated:	2019-01-24T00:41:20.000
Chemical Name:	Metco 444
Common Name:	Metal Powder 444
Case Number:	Mixture
Record ID:	DEH2002-HUPFP-109623
Permit Status:	Permit Renewed
Active Permit:	Y
Child Record Id:	DEH2018-HCHEM-0191559
Trade Secret:	N
Hazardous Material Type:	Mixture

Database(s)

EDR ID Number **EPA ID Number** 

## CHEM

EMTRONICS INC (Continued)	
Last Updated:	2019-01-24T00:41:20.000
Chemical Name:	Metco 450 NS
Common Name:	Metal Powder 450NS
Case Number:	Mixture
Record ID:	DEH2002-HUPFP-109623
Permit Status:	Permit Renewed
Active Permit:	Y
Child Record Id:	DEH2018-HCHEM-0191560
Trade Secret:	N
Hazardous Material Type:	Mixture
Last Updated:	2019-01-24T00:41:20.000
Chemical Name:	Amdry 500C/ Metco 58NS
Common Name:	Metal Powder 500C
Case Number:	Mixture
Record ID:	DEH2002-HUPFP-109623
Permit Status:	Permit Renewed
Active Permit:	Y
Child Record Id:	DEH2018-HCHEM-0191561
Trade Secret:	N
Hazardous Material Type:	Mixture
Last Updated:	2019-01-24T00:41:20.000
Chemical Name:	Amdry 958
Common Name:	Metal Powder 958
Case Number:	Mixture
Record ID:	DEH2002-HUPFP-109623
Permit Status:	Permit Renewed
Active Permit:	Y
Child Record Id:	DEH2018-HCHEM-0191562
Trade Secret:	N
Hazardous Material Type:	Mixture
Last Updated:	2019-01-24T00:41:20.000
Chemical Name:	XPT-268
Common Name:	Metal Powder XPT268
Case Number:	Mixture
Record ID:	DEH2002-HUPFP-109623
Permit Status:	Permit Renewed
Active Permit:	Y
Child Record Id:	DEH2018-HCHEM-0191563
Trade Secret:	N
Hazardous Material Type:	Mixture
Last Updated:	2019-01-24T00:41:20.000
Chemical Name:	Metco 447NS
Common Name:	Metal Powder 447
Case Number:	Mixture
Record ID:	DEH2002-HUPFP-109623
Permit Status:	Permit Renewed
Active Permit:	Y
Child Record Id:	DEH2018-HWAST-0165746
Trade Secret:	N
Hazardous Material Type:	Not reported
Last Updated:	2019-01-24T00:41:24.000
Chemical Name:	Waste 181- Other Inorganic solid waste - Acid Debris

Database(s)

EDR ID Number EPA ID Number

#### **CHEMTRONICS INC (Continued)**

Common Name: Absorbants and Debris w/ Acid (Non-RCRA) Case Number: Not reported Record ID: DEH2002-HUPFP-109623 Permit Status: Permit Renewed Active Permit: DEH2018-HWAST-0165747 Child Record Id: Trade Secret: Ν Hazardous Material Type: Not reported Last Updated: 2019-01-24T00:41:24.000 Chemical Name: WASTE 791 - LIQUIDS WITH PH <OR= 2 Acid and Alkaline Rinses - Unit 3, CA, Bldg 6 Common Name: Case Number: Not reported DEH2002-HUPFP-109623 Record ID: Permit Status: Permit Renewed Active Permit: Y DEH2018-HWAST-0165748 Child Record Id: Trade Secret: Ν Hazardous Material Type: Not reported Last Updated: 2019-01-24T00:41:24.000 Chemical Name: WASTE 791 - LIQUIDS WITH PH <OR= 2 Common Name: Acid and Alkaline Rinses, Unit 2, CA, Bldg 1 Case Number: Not reported Record ID: DEH2002-HUPFP-109623 Permit Status: Permit Renewed Active Permit: Υ DEH2018-HWAST-0165749 Child Record Id: Trade Secret: Ν Hazardous Material Type: Not reported Last Updated: 2019-01-24T00:41:24.000 Chemical Name: WASTE 792 - LIQUIDS W/PH <OR= 2 W/METALS Common Name: Acid and Alkaline Rinses: PBR, UNIT 1 (D002, D007) Case Number: Not reported Record ID: DEH2002-HUPFP-109623 Permit Status: Permit Renewed Active Permit: Υ DEH2018-HWAST-0165750 Child Record Id: Trade Secret: Ν Hazardous Material Type: Not reported Last Updated: 2019-01-24T00:41:24.000 Waste 181 - Other Inorganic Solid Waste - Scrubber Packing Chemical Name: Common Name: Acid Gas Scrubber Packing Case Number: Not reported DEH2002-HUPFP-109623 Record ID: Permit Status: Permit Renewed Active Permit: Υ Child Record Id: DEH2018-HWAST-0165751 Trade Secret: Ν Hazardous Material Type: Not reported Last Updated: 2019-01-24T00:41:24.000 Waste 792 - LIQUIDS W/PH <OR= 2 W/METALS Chemical Name: Common Name: Alodine Tank waste solution Case Number: Not reported

Database(s)

EDR ID Number EPA ID Number

#### CHEMTRONICS INC (Continued)

1000294639

Record ID: DEH2002-HUPFP-109623 Permit Status: Permit Renewed Active Permit: Y Child Record Id: DEH2018-HWAST-0165752 Trade Secret: Ν Hazardous Material Type: Not reported 2019-01-24T00:41:24.000 Last Updated: Waste 135 - Unspecified Aqueous Solution Chemical Name: Common Name: Aqueous Parts Washer solution Case Number: Not reported DEH2002-HUPFP-109623 Record ID: Permit Status: Permit Renewed Active Permit: Child Record Id: DEH2018-HWAST-0165753 Trade Secret: N Hazardous Material Type: Not reported Last Updated: 2019-01-24T00:41:24.000 Chemical Name: Waste 141 - Off-spec, aged, surpl inorganics - Dye Solids Common Name: Ardrox Penetrant Dye Solids Case Number: Not reported Record ID: DEH2002-HUPFP-109623 Permit Status: Permit Renewed Active Permit: Y DEH2018-HWAST-0165754 Child Record Id: Trade Secret: N Hazardous Material Type: Not reported Last Updated: 2019-01-24T00:41:24.000 Chemical Name: Waste 181- Other Inorganic solid waste - Blast Media Blast Media (Non-RCRA) Common Name: Case Number: Not reported DEH2002-HUPFP-109623 Record ID: Permit Renewed Permit Status: Active Permit: Y Child Record Id: DEH2018-HWAST-0165755 Trade Secret: Ν Hazardous Material Type: Not reported Last Updated: 2019-01-24T00:41:24.000 Chemical Name: Waste 132 - Aqueous Solution w/ Metals - Chrome Water (Alodine Soln) Common Name: Chromate painting wash water Case Number: Not reported Record ID: DEH2002-HUPFP-109623 Permit Status: Permit Renewed Active Permit: Υ Child Record Id: DEH2018-HWAST-0165756 Trade Secret: Ν Hazardous Material Type: Not reported Last Updated: 2019-01-24T00:41:24.000 Chemical Name: Waste 181- Other Inorganic Solid Waste - Oily Absorb Common Name: Contaminated absorbant and debris with oil Case Number: Not reported Record ID: DEH2002-HUPFP-109623 Permit Status: Permit Renewed

Database(s)

EDR ID Number EPA ID Number

## CHEMTRONICS INC (Continued)

EMTRONICS INC (Continued)	
Active Permit:	Y
Child Record Id:	DEH2018-HWAST-0165757
Trade Secret:	N
Hazardous Material Type:	Not reported
Last Updated:	2019-01-24T00:41:24.000
Chemical Name:	Soda-Lime Glass
Common Name:	Glass Impact Beads
Case Number:	Not reported
Record ID:	DEH2002-HUPFP-109623
Permit Status:	Permit Renewed
Active Permit:	Y
Child Record Id:	DEH2018-HWAST-0165758
Trade Secret:	N
Hazardous Material Type:	Not reported
Last Updated:	2019-01-24T00:41:24.000
Chemical Name:	Waste 171 - Metal Sludge - Grinding Booth Sludge
Common Name:	Grinding Booth Sludge
Case Number:	Not reported
Record ID:	DEH2002-HUPFP-109623
Permit Status:	Permit Renewed
Active Permit:	Y
Child Record Id:	DEH2018-HWAST-0165759
Trade Secret:	N
Hazardous Material Type:	Not reported
Last Updated:	2019-01-24T00:41:24.000
Chemical Name:	Waste 331 - Off Spec, Aged or Surplus Organics
Common Name:	Lab Pack - Silicones and Resins
Case Number:	Not reported
Record ID:	DEH2002-HUPFP-109623
Permit Status:	Permit Renewed
Active Permit:	Y
Child Record Id:	DEH2018-HWAST-0165760
Trade Secret:	N
Hazardous Material Type:	Not reported
Last Updated:	2019-01-24T00:41:24.000
Chemical Name:	WASTE 341 ORGANIC LIQUIDS W/HALOGENS
Common Name:	Maskant Waste (D001)
Case Number:	Not reported
Record ID:	DEH2002-HUPFP-109623
Permit Status:	Permit Renewed
Active Permit:	Y
Child Record Id:	DEH2018-HWAST-0165761
Trade Secret:	N
Hazardous Material Type:	Not reported
Last Updated:	2019-01-24T00:41:24.000
Chemical Name:	Waste 131 - Waste aqueous soln /w reactive anion
Common Name:	Metal Plasma Dust w/Water (D007)
Case Number:	Not reported
Record ID:	DEH2002-HUPFP-109623
Permit Status:	Permit Renewed
Active Permit:	Y
Child Record Id:	DEH2018-HWAST-0165762

Database(s)

EDR ID Number EPA ID Number

## CHEMTRONICS INC (Continued)

EMTRONICS INC (Continued)	
Trade Secret:	N
Hazardous Material Type:	Not reported
Last Updated:	2019-01-24T00:41:24.000
Chemical Name:	Waste 181- Other Inorganic solid waste - Filter cake
Common Name:	Mixed Filter cake (F006)
Case Number:	Not reported
Record ID:	DEH2002-HUPFP-109623
Permit Status:	Permit Renewed
Active Permit:	Y
Child Record Id:	DEH2018-HWAST-0165763
Trade Secret:	N
Hazardous Material Type:	Not reported
Last Updated:	2019-01-24T00:41:24.000
Chemical Name:	Waste 222 - Oil/water Separation Sludge
Common Name:	Oily Sludge
Case Number:	Not reported
Record ID:	DEH2002-HUPFP-109623
Permit Status:	Permit Renewed
Active Permit:	Y
Child Record Id:	DEH2018-HWAST-0165764
Trade Secret:	N
Hazardous Material Type:	Not reported
Last Updated:	2019-01-24T00:41:24.000
Chemical Name:	Waste 181- Other Inorganic solid waste - Paint Filters
Common Name:	Paint Booth Filters (D007, D008)
Case Number:	Not reported
Record ID:	DEH2002-HUPFP-109623
Permit Status:	Permit Renewed
Active Permit:	Y
Child Record Id:	DEH2018-HWAST-0165765
Trade Secret:	N
Hazardous Material Type:	Not reported
Last Updated:	2019-01-24T00:41:24.000
Chemical Name:	Waste 331 - Off Spec, Aged or Surplus Organics - Liq Paint
Common Name:	Paint Waste (D001, D007, F003, F005)
Case Number:	Not reported
Record ID:	DEH2002-HUPFP-109623
Permit Status:	Permit Renewed
Active Permit:	Y
Child Record Id:	DEH2018-HWAST-0165766
Trade Secret:	N
Hazardous Material Type:	Not reported
Last Updated:	2019-01-24T00:41:24.000
Chemical Name:	Waste 181- Other Inorganic solid waste - Steel Shot
Common Name:	Steel Shot, spent (Non-RCRA)
Case Number:	Not reported
Record ID:	DEH2002-HUPFP-109623
Permit Status:	Permit Renewed
Active Permit:	Y
Child Record Id:	DEH2018-HWAST-0165767
Trade Secret:	N
Hazardous Material Type:	Not reported

EDR ID Number Database(s) EPA ID Number

#### **CHEMTRONICS INC (Continued)**

Last Updated:

Chemical Name:

Common Name:

Case Number:

Active Permit:

Trade Secret:

Last Updated:

Case Number:

Permit Status:

Active Permit:

Last Updated: Chemical Name:

Common Name:

Case Number:

Permit Status:

Active Permit:

Trade Secret:

Last Updated:

Record ID: Permit Status:

Active Permit:

Trade Secret:

Last Updated:

Chemical Name:

Common Name:

Case Number:

Permit Status:

Active Permit:

Last Updated: Chemical Name:

Child Record Id: Trade Secret:

Hazardous Material Type:

Record ID:

Child Record Id:

Hazardous Material Type:

Chemical Name:

Common Name: Case Number:

Child Record Id:

Hazardous Material Type:

Record ID:

Child Record Id: Trade Secret:

Hazardous Material Type:

Record ID:

Chemical Name: Common Name:

Child Record Id:

Hazardous Material Type:

Record ID: Permit Status: 2019-01-24T00:41:24.000 Waste 331 - Off Spec, Aged or Surplus Organics - Aerosols Waste Aerosols Not reported DEH2002-HUPFP-109623 Permit Renewed Y DEH2018-HWAST-0165768 Ν Not reported 2019-01-24T00:41:24.000 Waste 331 - Off Spec, Aged or Surplus Organics - Citrus Cleaner Waste Citrus cleaner Not reported DEH2002-HUPFP-109623 Permit Renewed DEH2018-HWAST-0165769 Ν Not reported 2019-01-24T00:41:24.000 Waste 181- Other Inorganic solid waste - Sand & Dust Waste Dusts and Sands w/ Metals, D007 Not reported DEH2002-HUPFP-109623 Permit Renewed Υ DEH2018-HWAST-0165770 Ν Not reported 2019-01-24T00:41:24.000 WASTE 792 -Liquids with pH <OR= 2 w/Metals Waste Etchants, Acid, Inconel and Titanium: PBR, Unit1 Not reported DEH2002-HUPFP-109623 Permit Renewed Υ DEH2018-HWAST-0165771 Ν Not reported 2019-01-24T00:41:24.000 Waste 181 - Other inorganic solid waste - Hardface Stripper Salts Waste Hardface Stripper Tank Bottom Not reported DEH2002-HUPFP-109623 Permit Renewed

Y DEH2018-HWAST-0165772 N Not reported 2019-01-24T00:41:24.000 Waste 221 - Waste oil and water mix

Database(s)

EDR ID Number EPA ID Number

1000294639

#### CHEMTRONICS INC (Continued)

Common Name: Waste Machine Coolants and oily waters Case Number: Not reported Record ID: DEH2002-HUPFP-109623 Permit Status: Permit Renewed Active Permit: Child Record Id: DEH2018-HWAST-0165773 Trade Secret: Ν Hazardous Material Type: Not reported Last Updated: 2019-01-24T00:41:24.000 Chemical Name: Waste 181- Other organic solid waste - Metal Plasma Dust Waste Metal Plasma Spray Dust (D007) Common Name: Case Number: Not reported DEH2002-HUPFP-109623 Record ID: Permit Status: Permit Renewed Active Permit: Y DEH2018-HWAST-0165774 Child Record Id: Trade Secret: Ν Hazardous Material Type: Not reported Last Updated: 2019-01-24T00:41:24.000 Chemical Name: Waste 181- Other Inorganic solid waste -Filters w/ metals Common Name: Waste Metal Plasma Spray Filters (D007) Case Number: Not reported Record ID: DEH2002-HUPFP-109623 Permit Status: Permit Renewed Active Permit: Υ DEH2018-HWAST-0165775 Child Record Id: Trade Secret: Ν Hazardous Material Type: Not reported 2019-01-24T00:41:24.000 Last Updated: Chemical Name: Waste 352 - Other organic solids - Paint solids Common Name: Waste Paint solids and Debris (D007, D008, D035, F003, F005) Case Number: Not reported Record ID: DEH2002-HUPFP-109623 Permit Status: Permit Renewed Active Permit: Υ DEH2018-HWAST-0165776 Child Record Id: Trade Secret: Ν Hazardous Material Type: Not reported Last Updated: 2019-01-24T00:41:24.000 Chemical Name: Waste 181- Other Inorganic solid waste - Water jet cutter sand RCRA Common Name: Waste Waterjet cutter sand w/ metal debris D007 Case Number: Not reported DEH2002-HUPFP-109623 Record ID: Permit Status: Permit Renewed Active Permit: Child Record Id: DEH2018-HWAST-0165777 Trade Secret: Ν Hazardous Material Type: Not reported Last Updated: 2019-01-24T00:41:24.000 Chemical Name: Waste 181- Other Inorganic solid waste- Waterjet sand NR Waste Waterjet cutter sand, Non-RCRA Common Name: Case Number: Not reported

Database(s)

EDR ID Number EPA ID Number

## **CHEMTRONICS INC (Continued)**

INTRONICS INC (Continued)	
Record ID:	DEH2002-HUPFP-109623
Permit Status:	Permit Renewed
Active Permit:	Y
Child Record Id:	DEH2018-HWAST-0165779
Trade Secret:	N
Hazardous Material Type:	Not reported
Last Updated:	2019-01-24T00:41:24.000
Chemical Name:	Lead
Common Name:	Waste, Lead Tape/Foil
Case Number:	Not reported
Record ID:	DEH2002-HUPFP-109623
Permit Status:	Permit Renewed
Active Permit:	Y
Child Record Id: Trade Secret:	DEH2019-HCHEM-0210284 N Pure
Hazardous Material Type: Last Updated: Chemical Name:	2020-01-30T02:12:23.000 CARBON DIOXIDE CYLINDER
Common Name:	Carbon Dioxide Cylinder
Case Number:	124-38-9
Record ID:	DEH2002-HUPFP-109623
Permit Status:	Permit Renewed
Active Permit:	Y
Child Record Id:	DEH2019-HCHEM-0210295
Trade Secret:	N
Hazardous Material Type:	Pure
Last Updated:	2020-01-30T02:12:23.000
Chemical Name:	FERRIC CHLORIDE
Common Name:	Ferric Chloride
Case Number:	7705-08-0
Record ID:	DEH2002-HUPFP-109623
Permit Status:	Permit Renewed
Active Permit:	Y
Child Record Id:	DEH2019-HCHEM-0210300
Trade Secret:	N
Hazardous Material Type:	Mixture
Last Updated:	2020-01-30T02:12:23.000
Chemical Name:	HYDROCHLORIC ACID 35% (MURIATIC ACID)
Common Name:	Hydrochloric Acid 35% (Muratic Acid)
Case Number:	7647-01-0
Record ID:	DEH2002-HUPFP-109623
Permit Status:	Permit Renewed
Active Permit:	Y
Child Record Id:	DEH2017-HCHEM-0153208
Trade Secret:	N
Hazardous Material Type:	Mixture
Last Updated:	2018-04-03T00:47:13.000
Chemical Name:	Xylene
Common Name:	Xylene
Case Number:	1330-20-7
Record ID:	DEH2002-HUPFP-109623
Permit Status:	Permit Renewed

Database(s)

EDR ID Number EPA ID Number

#### **CHEMTRONICS INC (Continued)**

Active Permit: Y DEH2016-HCHEM-0096162 Child Record Id: Trade Secret: Ν Hazardous Material Type: Pure 2017-01-28T00:54:19.000 Last Updated: **NITRIC ACID 67%** Chemical Name: Common Name: Nitric Acid 67% 7697-37-2 Case Number: Record ID: DEH2002-HUPFP-109623 Permit Status: Permit Renewed Active Permit: Y Child Record Id: DEH2016-HCHEM-0096127 Trade Secret: Ν Hazardous Material Type: Mixture 2017-01-28T00:54:19.000 Last Updated: Chemical Name: ACTIVOL 1357 (SURFACTANT) Activol 1357 (Surfactant) Common Name: Case Number: Mixture Record ID: DEH2002-HUPFP-109623 Permit Status: Permit Renewed Active Permit: Υ Child Record Id: DEH2016-HCHEM-0096128 Trade Secret: Ν Hazardous Material Type: Mixture Last Updated: 2017-01-28T00:54:19.000 Chemical Name: ARDOX 9881 EMULSIFIER Common Name: Ardrox 9881 Emulsifier Case Number: Mixture Record ID: DEH2002-HUPFP-109623 Permit Status: Permit Renewed Active Permit: DEH2016-HCHEM-0096129 Child Record Id: Trade Secret: Ν Hazardous Material Type: Mixture Last Updated: 2017-01-28T00:54:19.000 TRIM MICROSOL 585XT, MACHINE TOOL COOLANT Chemical Name: Common Name: TRIM Microsol 585XT, Machine Tool Coolant (Concentrate) Case Number: Mixture Record ID: DEH2002-HUPFP-109623 Permit Status: Permit Renewed Active Permit: Υ DEH2016-HCHEM-0096130 Child Record Id: Trade Secret: Ν Hazardous Material Type: Mixture Last Updated: 2017-01-28T00:54:19.000 Chemical Name: LPS GREASELESS LUBRICANTS Common Name: LPS Greaseless Lubricants Case Number: Mixture Record ID: DEH2002-HUPFP-109623 Permit Status: Permit Renewed Active Permit: Υ Child Record Id: DEH2016-HCHEM-0096131

Database(s)

EDR ID Number EPA ID Number

## CHEMT

EMTRONICS INC (Continued)	
Trade Secret:	N
Hazardous Material Type:	Mixture
Last Updated:	2017-01-28T00:54:19.000
Chemical Name:	PHOTO-FIXER, DEVELOPER, CLEANER
Common Name:	Photo-fixer, Developer, Cleaner
Case Number:	Mixture
Record ID:	DEH2002-HUPFP-109623
Permit Status:	Permit Renewed
Active Permit:	Y
Child Record Id:	DEH2016-HCHEM-0096132
Trade Secret:	N
Hazardous Material Type:	Mixture
Last Updated:	2017-01-28T00:54:19.000
Chemical Name:	METEX M629 SALT
Common Name:	Metex M629 Salt
Case Number:	Mixture
Record ID:	DEH2002-HUPFP-109623
Permit Status:	Permit Renewed
Active Permit:	Y
Child Record Id:	DEH2016-HCHEM-0096133
Trade Secret:	N
Hazardous Material Type:	Mixture
Last Updated:	2017-01-28T00:54:19.000
Chemical Name:	Bonderite C-IC SmutgoNC akaTURCO LIQUID SMUT-GO
Common Name:	Turco Liquid Smut-Go
Case Number:	Mixture
Record ID:	DEH2002-HUPFP-109623
Permit Status:	Permit Renewed
Active Permit:	Y
Child Record Id:	DEH2016-HCHEM-0096134
Trade Secret:	N
Hazardous Material Type:	Mixture
Last Updated:	2017-01-28T00:54:19.000
Chemical Name:	Bonderite C-AK 4181L Aero - aka TURCO T-4181
Common Name:	Turco T-4181 Alkaline rust Remover
Case Number:	Mixture
Record ID:	DEH2002-HUPFP-109623
Permit Status:	Permit Renewed
Active Permit:	Y
Child Record Id:	DEH2016-HCHEM-0096135
Trade Secret:	N
Hazardous Material Type:	Pure
Last Updated:	2017-01-28T00:54:19.000
Chemical Name:	Liquid Argon, Bulk
Common Name:	Liquid Argon, Bulk
Case Number:	7440-37-1
Record ID:	DEH2002-HUPFP-109623
Permit Status:	Permit Renewed
Active Permit:	Y
Child Record Id:	DEH2016-HCHEM-0096136
Trade Secret:	N
Hazardous Material Type:	Pure

Database(s)

EDR ID Number EPA ID Number

#### **CHEMTRONICS INC (Continued)**

Last Updated: 2017-01-28T00:54:19.000 Chemical Name: 1-Chloro-4-(Trifluoromethyl)-Benzene Oxsol 100 Common Name: Case Number: 98-56-6 Record ID: DEH2002-HUPFP-109623 Permit Status: Permit Renewed Active Permit: Υ Child Record Id: DEH2016-HCHEM-0096137 Trade Secret: Ν Hazardous Material Type: Mixture 2017-01-28T00:54:19.000 Last Updated: Chemical Name: HF 10% & NITRIC 40% Common Name: Acid Cleaning Solutions (Chem-brite) Case Number: Mixture DEH2002-HUPFP-109623 Record ID: Permit Renewed Permit Status: Active Permit: Υ DEH2016-HCHEM-0096138 Child Record Id: Trade Secret: Ν Hazardous Material Type: Pure Last Updated: 2017-01-28T00:54:19.000 Chemical Name: ALUMINUM OXIDE, BLAST GRIT Common Name: Aluminum Oxide, Blast Grit Case Number: 1344-28-1 Record ID: DEH2002-HUPFP-109623 Permit Status: Permit Renewed Active Permit: Υ Child Record Id: DEH2016-HCHEM-0096139 Trade Secret: Ν Hazardous Material Type: Mixture 2017-01-28T00:54:19.000 Last Updated: ENAMEL PAINTS Chemical Name: **Enamel Paints** Common Name: Case Number: Mixture Record ID: DEH2002-HUPFP-109623 Permit Status: Permit Renewed Active Permit: Υ Child Record Id: DEH2016-HCHEM-0096140 Trade Secret: Ν Hazardous Material Type: Pure 2017-01-28T00:54:19.000 Last Updated: Chemical Name: Acetone Common Name: Acetone Case Number: 67-64-1 Record ID: DEH2002-HUPFP-109623 Permit Status: Permit Renewed Active Permit: DEH2016-HCHEM-0096141 Child Record Id: Trade Secret: Ν Hazardous Material Type: Pure 2017-01-28T00:54:19.000 Last Updated: Chemical Name: FERRIC CHLORIDE

Database(s)

EDR ID Number EPA ID Number

#### **CHEMTRONICS INC (Continued)**

Common Name: Ferric Chloride 7705-08-0 Case Number: Record ID: DEH2002-HUPFP-109623 Permit Status: Permit Renewed Active Permit: Y DEH2016-HCHEM-0096142 Child Record Id: Trade Secret: Ν Hazardous Material Type: Mixture Last Updated: 2017-01-28T00:54:19.000 Chemical Name: 25% NaOH Alkaline Cleaning Solutions n.o.s Common Name: Case Number: 1310-73-2 DEH2002-HUPFP-109623 Record ID: Permit Status: Permit Renewed Active Permit: Y DEH2016-HCHEM-0096143 Child Record Id: Trade Secret: Ν Hazardous Material Type: Pure Last Updated: 2017-01-28T00:54:19.000 Chemical Name: ACETYLENE GAS Acetylene Gas Common Name: Case Number: 74-86-2 Record ID: DEH2002-HUPFP-109623 Permit Status: Permit Renewed Active Permit: Υ DEH2016-HCHEM-0096144 Child Record Id: Trade Secret: Ν Mixture Hazardous Material Type: Last Updated: 2017-01-28T00:54:19.000 Chemical Name: Exxon Mobile Vactra Oils 1,2,3,4 Exxon Mobile Vactra Oils 1,2,3,4 Common Name: MIXTURE Case Number: Record ID: DEH2002-HUPFP-109623 Permit Status: Permit Renewed Active Permit: Υ DEH2016-HCHEM-0096145 Child Record Id: Trade Secret: Ν Hazardous Material Type: Pure Last Updated: 2017-01-28T00:54:19.000 ISOPROPYL ALCOHOL, ANHYDROUS Chemical Name: Common Name: Isopropyl Alcohol, Anhydrous 67-63-0 Case Number: DEH2002-HUPFP-109623 Record ID: Permit Status: Permit Renewed Active Permit: Υ Child Record Id: DEH2016-HCHEM-0096146 Trade Secret: Ν Hazardous Material Type: Mixture Last Updated: 2017-01-28T00:54:19.000 Chemical Name: Vacuum Oils (Petroleum Base) Common Name: Vacuum Oils (Petroleum Base) Case Number: Mixture

Database(s)

EDR ID Number EPA ID Number

#### CHEMTRONICS INC (Continued)

Record ID: DEH2002-HUPFP-109623 Permit Renewed Permit Status: Active Permit: Y Child Record Id: DEH2016-HCHEM-0096147 Trade Secret: Ν Hazardous Material Type: Mixture 2017-01-28T00:54:19.000 Last Updated: Chemical Name: CHROMIC ACID Common Name: Alodine 1200 (Chemical conversion coating) Case Number: mixture DEH2002-HUPFP-109623 Record ID: Permit Status: Permit Renewed Active Permit: Child Record Id: DEH2016-HCHEM-0096148 Trade Secret: Ν Hazardous Material Type: Pure 2017-01-28T00:54:19.000 Last Updated: Chemical Name: ALMANDITE GARNET Common Name: Garnet Abrasive Sand Case Number: 1302-62-1 Record ID: DEH2002-HUPFP-109623 Permit Status: Permit Renewed Active Permit: Y DEH2016-HCHEM-0096149 Child Record Id: Trade Secret: Ν Hazardous Material Type: Mixture Last Updated: 2017-01-28T00:54:19.000 Chemical Name: 50/50 BLEND SOLVENT (TOLUENE 50% ALCOHOL 50%) 50/50 Blend Solvent (Toluene 50% Alcohol 50%) Common Name: Case Number: Mixture DEH2002-HUPFP-109623 Record ID: Permit Renewed Permit Status: Active Permit: Y Child Record Id: DEH2016-HCHEM-0096150 Trade Secret: Ν Hazardous Material Type: Pure 2017-01-28T00:54:19.000 Last Updated: Chemical Name: Liquid Nitrogen, Bulk Common Name: Liquid Nitrogen, Bulk Case Number: 7727-37-9 Record ID: DEH2002-HUPFP-109623 Permit Status: Permit Renewed Active Permit: Υ DEH2016-HCHEM-0096151 Child Record Id: Trade Secret: Ν Mixture Hazardous Material Type: 2017-01-28T00:54:19.000 Last Updated: Chemical Name: Almco 2260D Finishing Compound (surfactant) Common Name: Almco 2260D Finishing Compound (surfactant) Case Number: Mixture Record ID: DEH2002-HUPFP-109623 Permit Status: Permit Renewed

Database(s)

EDR ID Number EPA ID Number

#### **CHEMTRONICS INC (Continued)**

Active Permit: Y DEH2016-HCHEM-0096152 Child Record Id: Trade Secret: Ν Hazardous Material Type: Pure 2017-01-28T00:54:19.000 Last Updated: Chemical Name: HYDROGEN GAS Hydrogen Gas Common Name: 1333-74-0 Case Number: Record ID: DEH2002-HUPFP-109623 Permit Status: Permit Renewed Active Permit: Y Child Record Id: DEH2016-HCHEM-0096153 Trade Secret: Ν Hazardous Material Type: Mixture 2017-01-28T00:54:19.000 Last Updated: Chemical Name: AC-824-ST-1A-0 Maskant (80% Oxsol 100) Common Name: AC-824-ST-1A-0 Maskant (80% Oxsol 100) Case Number: 98-56-6 Record ID: DEH2002-HUPFP-109623 Permit Status: Permit Renewed Active Permit: Υ Child Record Id: DEH2016-HCHEM-0096154 Trade Secret: Ν Hazardous Material Type: Mixture Last Updated: 2017-01-28T00:54:19.000 Chemical Name: HYDROCHLORIC ACID 35% (MURIATIC ACID) Common Name: Hydrochloric Acid 35% (Muratic Acid) Case Number: 7647-01-0 Record ID: DEH2002-HUPFP-109623 Permit Status: Permit Renewed Active Permit: DEH2016-HCHEM-0096155 Child Record Id: Trade Secret: Ν Hazardous Material Type: Mixture 2017-01-28T00:54:19.000 Last Updated: SILICA POWDER Chemical Name: Common Name: Novacite 200 Abrasive powder Case Number: 14808-60-7 Record ID: DEH2002-HUPFP-109623 Permit Status: Permit Renewed Active Permit: Υ DEH2016-HCHEM-0096156 Child Record Id: Trade Secret: Ν Hazardous Material Type: Pure 2017-01-28T00:54:19.000 Last Updated: Chemical Name: HELIUM GAS-BULK Common Name: Helium Gas- Bulk Case Number: 7727-37-9 Record ID: DEH2002-HUPFP-109623 Permit Status: Permit Renewed Active Permit: Υ Child Record Id: DEH2016-HCHEM-0096157

Database(s)

EDR ID Number EPA ID Number

## CHEMTRONICS INC (Continued)

EMTRONICS INC (Continued)	
Trade Secret:	N
Hazardous Material Type:	Mixture
Last Updated:	2017-01-28T00:54:19.000
Chemical Name:	35% HCL, 15% NITRIC,1% HF, 1% CR, 1% NI
Common Name:	Etchants, Acid, Inconel
Case Number:	Mixture
Record ID:	DEH2002-HUPFP-109623
Permit Status:	Permit Renewed
Active Permit:	Y
Child Record Id:	DEH2016-HCHEM-0096158
Trade Secret:	N
Hazardous Material Type:	Mixture
Last Updated:	2017-01-28T00:54:19.000
Chemical Name:	ZIRBLAST CERAMIC MEDIA (ZIRCON SILICON DIOXIDE)
Common Name:	Zirblast Ceramic Media (Zircon Silicon Dioxide)
Case Number:	Mixture
Record ID:	DEH2002-HUPFP-109623
Permit Status:	Permit Renewed
Active Permit:	Y
Child Record Id:	DEH2016-HCHEM-0096159
Trade Secret:	N
Hazardous Material Type:	Pure
Last Updated:	2017-01-28T00:54:19.000
Chemical Name:	PROPANE
Common Name:	Propane
Case Number:	74-98-6
Record ID:	DEH2002-HUPFP-109623
Permit Status:	Permit Renewed
Active Permit:	Y
Child Record Id:	DEH2016-HCHEM-0096160
Trade Secret:	N
Hazardous Material Type:	Pure
Last Updated:	2017-01-28T00:54:19.000
Chemical Name:	Toluene
Common Name:	Toluene
Case Number:	108-88-3
Record ID:	DEH2002-HUPFP-109623
Permit Status:	Permit Renewed
Active Permit:	Y
Child Record Id:	DEH2016-HCHEM-0096161
Trade Secret:	N
Hazardous Material Type:	Mixture
Last Updated:	2017-01-28T00:54:19.000
Chemical Name:	10 % NITRIC, 3% HF
Common Name:	Etchants, Acid, Titanium
Case Number:	Mixture
Record ID:	DEH2002-HUPFP-109623
Permit Status:	Permit Renewed
Active Permit:	Y
Child Record Id:	DEH2016-HCHEM-0096163
Trade Secret:	N
Hazardous Material Type:	Pure

Database(s)

EDR ID Number EPA ID Number

### CHEMTRONICS INC (Continued)

#### 1000294639

Last Updated: 2017-01-28T00:54:19.000 Chemical Name: Liquid Oxygen, Bulk Liquid Oxygen, Bulk Common Name: Case Number: 7782-44-7 Record ID: DEH2002-HUPFP-109623 Permit Status: Permit Renewed Active Permit: Y Child Record Id: DEH2016-HCHEM-0096164 Trade Secret: Ν Hazardous Material Type: Mixture 2017-01-28T00:54:19.000 Last Updated: Chemical Name: BONDERITE C-AK VITKL AERO - aka Turco Vitro Klene Common Name: Vitro-klene Case Number: Mixture Record ID: DEH2002-HUPFP-109623 Permit Status: Permit Renewed Active Permit: DEH2016-HCHEM-0096165 Child Record Id: Trade Secret: Ν Hazardous Material Type: Pure Last Updated: 2017-01-28T00:54:19.000 Chemical Name: ARGON GAS, CYLINDER Common Name: Argon gas, cylinder Case Number: 7440-37-1 Record ID: DEH2002-HUPFP-109623 Permit Status: Permit Renewed Active Permit: Υ Child Record Id: DEH2016-HCHEM-0096166 Trade Secret: Ν Hazardous Material Type: Mixture 2017-01-28T00:54:19.000 Last Updated: OIL - BASE Chemical Name: Croda Fluid Preservative oil Common Name: Case Number: Mixture DEH2002-HUPFP-109623 Record ID: Permit Status: Permit Renewed Active Permit: Υ Child Record Id: DEH2016-HCHEM-0096167 Trade Secret: Ν Hazardous Material Type: Pure 2017-01-28T00:54:19.000 Last Updated: Chemical Name: SODIUM CARBONATE (SODA ASH) Common Name: Sodium Carbonate (SODA ASH) Case Number: 497-19-8 Record ID: DEH2002-HUPFP-109623 Permit Status: Permit Renewed Active Permit: DEH2016-HCHEM-0096168 Child Record Id: Trade Secret: Ν Hazardous Material Type: Pure 2017-01-28T00:54:19.000 Last Updated: Chemical Name: CARBON DIOXIDE CYLINDER

Database(s)

EDR ID Number EPA ID Number

### CHEMTRONICS INC (Continued)

#### Common Name: Carbon Dioxide Cylinder 124-38-9 Case Number: Record ID: DEH2002-HUPFP-109623 Permit Status: Permit Renewed Active Permit: Y DEH2016-HCHEM-0096169 Child Record Id: Trade Secret: Ν Hazardous Material Type: Mixture Last Updated: 2017-01-28T00:54:19.000 Chemical Name: EXXON MOBILE DTE LUBRICATION OILS Common Name: Exxon Mobile DTE Lubrication Oils **MXTURE** Case Number: DEH2002-HUPFP-109623 Record ID: Permit Status: Permit Renewed Active Permit: Y DEH2016-HCHEM-0096170 Child Record Id: Trade Secret: Ν Hazardous Material Type: Mixture 2017-01-28T00:54:19.000 Last Updated: Chemical Name: **Xylene** Common Name: **Xvlene** Case Number: 1330-20-7 Record ID: DEH2002-HUPFP-109623 Permit Status: Permit Renewed Active Permit: Υ DEH2016-HCHEM-0096171 Child Record Id: Trade Secret: Ν Mixture Hazardous Material Type: Last Updated: 2017-01-28T00:54:19.000 Chemical Name: ACRYLIC PAINTS- WATER BASED Common Name: Acrylic paints - water based MIXTURE Case Number: Record ID: DEH2002-HUPFP-109623 Permit Status: Permit Renewed Active Permit: Υ DEH2016-HCHEM-0096172 Child Record Id: Trade Secret: Ν Hazardous Material Type: Mixture 2017-01-28T00:54:19.000 Last Updated: ETHYLENE GLYCOL Chemical Name: Common Name: Antifreeze Case Number: 107-21-1 DEH2002-HUPFP-109623 Record ID: Permit Status: Permit Renewed Active Permit: Υ Child Record Id: DEH2016-HCHEM-0096173 Trade Secret: Ν Hazardous Material Type: Mixture 2017-01-28T00:54:19.000 Last Updated: Chemical Name: ARDOX 9814 FLUORESCENT DYE PENETRANT Common Name: Ardrox 9814 Fluorescent Dye Penetrant Case Number: MIXTURE

Database(s)

EDR ID Number EPA ID Number

1000294639

#### **CHEMTRONICS INC (Continued)**

Record ID: DEH2002-HUPFP-109623 Permit Renewed Permit Status: Active Permit: Y Child Record Id: DEH2016-HCHEM-0096174 Trade Secret: Ν Hazardous Material Type: Pure 2017-01-28T00:54:19.000 Last Updated: HYDROTEX AIR COMPRESSOR OIL Chemical Name: Common Name: Hydrotex Air Compressor Oil Case Number: 64742-65-0 DEH2002-HUPFP-109623 Record ID: Permit Status: Permit Renewed Active Permit: Child Record Id: DEH2016-HCHEM-0096175 Trade Secret: N Hazardous Material Type: Mixture 2017-01-28T00:54:19.000 Last Updated: Chemical Name: Heavy Petroleum Lubricating Oils, Various Common Name: Heavy Petroleoum Lubricating Oils, Various Case Number: Mixture Record ID: DEH2002-HUPFP-109623 Permit Status: Permit Renewed Active Permit: Y Child Record Id: DEH2016-HCHEM-0096176 Trade Secret: Ν Hazardous Material Type: Pure 2017-01-28T00:54:19.000 Last Updated: Chemical Name: ROCHELLE SALTS Rochelle salts Common Name: Case Number: 6381-59-5 DEH2002-HUPFP-109623 Record ID: Permit Renewed Permit Status: Active Permit: Y Child Record Id: DEH2016-HCHEM-0096177 Trade Secret: Ν Hazardous Material Type: Mixture 2017-01-28T00:54:19.000 Last Updated: Chemical Name: Sodium Hydroxide Solution 50% Common Name: Caustic Soda Solution 50% Case Number: 1310-73-2 Record ID: DEH2002-HUPFP-109623 Permit Status: Permit Renewed Active Permit: Υ DEH2016-HCHEM-0096178 Child Record Id: Trade Secret: Ν Mixture Hazardous Material Type: 2017-01-28T00:54:19.000 Last Updated: ARDROX 9704 FLUORESCENT DYE PENETRANT Chemical Name: Common Name: Ardrox 9704 Fluorescent Dye Penetrant Case Number: MIXTURE Record ID: DEH2002-HUPFP-109623 Permit Status: Permit Renewed

Database(s)

EDR ID Number EPA ID Number

#### **CHEMTRONICS INC (Continued)**

Active Permit: Y DEH2016-HCHEM-0096179 Child Record Id: Trade Secret: Ν Hazardous Material Type: Mixture 2017-01-28T00:54:19.000 Last Updated: HONING OIL Chemical Name: Honing Oil Common Name: Case Number: mixture Record ID: DEH2002-HUPFP-109623 Permit Status: Permit Renewed Active Permit: Y Child Record Id: DEH2016-HCHEM-0096180 Trade Secret: Ν Hazardous Material Type: Mixture 2017-01-28T00:54:19.000 Last Updated: Chemical Name: DIESEL FUEL OIL Common Name: **Diesel Fuel Oil** Case Number: 68476-34-6 Record ID: DEH2002-HUPFP-109623 Permit Status: Permit Renewed Active Permit: Υ Child Record Id: DEH2016-HCHEM-0096181 Trade Secret: Ν Hazardous Material Type: Pure Last Updated: 2017-01-28T00:54:19.000 Chemical Name: **D-LIMONENE 90%** Common Name: Citrus Stripper / Cleaner 5989-27-5 Case Number: Record ID: DEH2002-HUPFP-109623 Permit Status: Permit Renewed Active Permit: DEH2016-HCHEM-0096182 Child Record Id: Trade Secret: Ν Hazardous Material Type: Mixture Last Updated: 2017-01-28T00:54:19.000 Chemical Name: Aerospace Primers w/ Chromium Common Name: Aerospace Primers w/ Chromium Case Number: Mixture Record ID: DEH2002-HUPFP-109623 Permit Status: Permit Renewed Active Permit: Υ DEH2016-HCHEM-0096183 Child Record Id: Trade Secret: Ν Hazardous Material Type: Mixture 2017-01-28T00:54:19.000 Last Updated: Chemical Name: Sodium Hydroxide solution Common Name: Alkaline Cleaning Solutions n.o.s (small tanks) Case Number: Mixture Record ID: DEH2002-HUPFP-109623 Permit Status: Permit Renewed Active Permit: Υ Child Record Id: DEH2016-HCHEM-0096184

Database(s)

EDR ID Number EPA ID Number

# CHEMT

EMTRONICS INC (Continued)	
Trade Secret:	N
Hazardous Material Type:	Mixture
Last Updated:	2017-01-28T00:54:19.000
Chemical Name:	Acid Solution
Common Name:	Acid Cleaning Solutions (small Tanks)
Case Number:	Mixture
Record ID:	DEH2002-HUPFP-109623
Permit Status:	Permit Renewed
Active Permit:	Y
Child Record Id:	DEH2016-HCHEM-0096185
Trade Secret:	N
Hazardous Material Type:	Pure
Last Updated:	2017-01-28T00:54:19.000
Chemical Name:	15 - 30% Hydrochloric Acid
Common Name:	Acid Pickle Solution
Case Number:	7647-01-0
Record ID:	DEH2002-HUPFP-109623
Permit Status:	Permit Renewed
Active Permit:	Y
Child Record Id:	DEH2016-HCHEM-0096186
Trade Secret:	N
Hazardous Material Type:	Mixture
Last Updated:	2017-01-28T00:54:19.000
Chemical Name:	Rochelle Salt solution
Common Name:	Electrolytic Stripping Solutions
Case Number:	6381-59-5
Record ID:	DEH2002-HUPFP-109623
Permit Status:	Permit Renewed
Active Permit:	Y
Child Record Id:	DEH2016-HCHEM-0096187
Trade Secret:	N
Hazardous Material Type:	Pure
Last Updated:	2017-01-28T00:54:19.000
Chemical Name:	HYDROFLUORIC ACID 49%
Common Name:	Hydrofluoric Acid 49%
Case Number:	7664-39-3
Record ID:	DEH2002-HUPFP-109623
Permit Status:	Permit Renewed
Active Permit:	Y
Child Record Id:	DEH2016-HWAST-0078357
Trade Secret:	N
Hazardous Material Type:	Not reported
Last Updated:	2017-01-28T00:54:33.000
Chemical Name:	WASTE 541 PHOTOCHEM/PHOTOPROC WASTE
Common Name:	Waste X-ray Photoprocessing Film, Off-site recycling
Case Number:	Not reported
Record ID:	DEH2002-HUPFP-109623
Permit Status:	Permit Renewed
Active Permit:	Y
Child Record Id:	DEH2016-HWAST-0078358
Trade Secret:	N
Hazardous Material Type:	Not reported

Database(s)

EDR ID Number EPA ID Number

# **CHEMTRONICS INC (Continued)**

Last Updated: Chemical Name: Common Name: Case Number:	2017-01-28T00:54:33.000 WASTE 341 ORGANIC LIQUIDS W/HALOGENS Maskant Waste (D001) Not reported
Record ID: Permit Status: Active Permit:	DEH2002-HUPFP-109623 Permit Renewed Y
Child Record Id: Trade Secret:	DEH2016-HWAST-0078359 N
Hazardous Material Type: Last Updated: Chemical Name: Common Name:	Not reported 2017-01-28T00:54:33.000 Waste 181- Other Inorganic solid waste - Paint Filters Paint Booth Filters (D007, D008)
Case Number:	Not reported
Record ID: Permit Status: Active Permit:	DEH2002-HUPFP-109623 Permit Renewed Y
Child Record Id: Trade Secret:	DEH2016-HWAST-0078360 N
Hazardous Material Type: Last Updated:	Not reported 2017-01-28T00:54:33.000
Chemical Name: Common Name:	WASTE 791 LIQUIDS WITH PH <or= 2<="" td=""></or=>
Case Number:	Acid and Alkaline Rinses, Unit 2, CA, Bldg 1 Not reported
Record ID: Permit Status:	DEH2002-HUPFP-109623 Permit Renewed
Active Permit:	Y
Child Record Id: Trade Secret:	DEH2016-HWAST-0078361 N
Hazardous Material Type: Last Updated:	Not reported 2017-01-28T00:54:33.000
Chemical Name:	Waste 181- Other Inorganic solid waste - Filter cake
Common Name: Case Number:	Mixed Filter cake (F006) Not reported
Record ID:	DEH2002-HUPFP-109623 Permit Renewed
Permit Status: Active Permit:	Y
Child Record Id: Trade Secret:	DEH2016-HWAST-0078362 N
Hazardous Material Type: Last Updated:	Not reported
Chemical Name:	2017-01-28T00:54:33.000 Waste 135 - Unspecified Aqueous Solution
Common Name: Case Number:	Aqueous Parts Washer solution Not reported
Record ID:	DEH2002-HUPFP-109623
Permit Status: Active Permit:	Permit Renewed Y
Child Record Id: Trade Secret:	DEH2016-HWAST-0078363 N
Hazardous Material Type:	Not reported
Last Updated: Chemical Name:	2017-01-28T00:54:33.000 WASTE 792 LIQUIDS W/PH <or= 2="" metals<="" td="" w=""></or=>

Database(s)

EDR ID Number EPA ID Number

1000294639

#### **CHEMTRONICS INC (Continued)**

Common Name: Waste Etchants, Acid, Inconel and Titanium: PBR, Unit1 Case Number: Not reported Record ID: DEH2002-HUPFP-109623 Permit Status: Permit Renewed Active Permit: Child Record Id: DEH2016-HWAST-0078364 Trade Secret: Ν Hazardous Material Type: Not reported Last Updated: 2017-01-28T00:54:33.000 Chemical Name: Waste 181- Other Inorganic solid waste - Acid Debris Absorbants and Debris w/ Acid (Non-RCRA) Common Name: Case Number: Not reported DEH2002-HUPFP-109623 Record ID: Permit Status: Permit Renewed Active Permit: Y DEH2016-HWAST-0078365 Child Record Id: Trade Secret: Ν Hazardous Material Type: Not reported Last Updated: 2017-01-28T00:54:33.000 Chemical Name: WASTE 792 LIQUIDS W/PH <OR= 2 W/METALS Common Name: Acid and Alkaline Rinses: PBR, UNIT 1 (D002, D007) Case Number: Not reported Record ID: DEH2002-HUPFP-109623 Permit Status: Permit Renewed Active Permit: Υ DEH2016-HWAST-0078366 Child Record Id: Trade Secret: Ν Hazardous Material Type: Not reported Last Updated: 2017-01-28T00:54:33.000 Chemical Name: Waste 131 - Waste aqueous soln /w reactive anion Common Name: Metal Plasma Dust w/Water (D007) Not reported Case Number: Record ID: DEH2002-HUPFP-109623 Permit Status: Permit Renewed Active Permit: Υ DEH2016-HWAST-0078367 Child Record Id: Trade Secret: Ν Hazardous Material Type: Not reported Last Updated: 2017-01-28T00:54:33.000 Waste 331 - Off Spec, Aged or Surplus Organics Chemical Name: Lab Pack - Silicones and Resins Common Name: Case Number: Not reported DEH2002-HUPFP-109623 Record ID: Permit Status: Permit Renewed Active Permit: Υ Child Record Id: DEH2016-HWAST-0078368 Trade Secret: Ν Hazardous Material Type: Not reported Last Updated: 2017-01-28T00:54:33.000 Chemical Name: Waste 141 - Off-spec, aged, surpl inorganics - Dye Solids Ardrox Penetrant Dve Solids Common Name: Case Number: Not reported

Database(s)

EDR ID Number **EPA ID Number** 

#### **CHEMTRONICS INC (Continued)**

Record ID:

Permit Status:

Record ID: DEH2002-HUPFP-109623 Permit Status: Permit Renewed Active Permit: Y Child Record Id: DEH2016-HWAST-0078369 Trade Secret: Ν Hazardous Material Type: Not reported 2017-01-28T00:54:33.000 Last Updated: Chemical Name: Waste 221 - Waste oil and water mix Waste Machine Coolants and oily waters Common Name: Case Number: Not reported DEH2002-HUPFP-109623 Record ID: Permit Status: Permit Renewed Active Permit: Child Record Id: DEH2016-HWAST-0078370 Trade Secret: N Hazardous Material Type: Not reported 2017-01-28T00:54:33.000 Last Updated: Chemical Name: Soda-Lime Glass Common Name: **Glass Impact Beads** Case Number: Not reported Record ID: DEH2002-HUPFP-109623 Permit Status: Permit Renewed Active Permit: Y DEH2016-HWAST-0078371 Child Record Id: Trade Secret: N Hazardous Material Type: Not reported Last Updated: 2017-01-28T00:54:33.000 Chemical Name: Waste 181- Other Inorganic solid waste - Sand & Dust Waste Dusts and Sands w/ Metals, D007 Common Name: Case Number: Not reported DEH2002-HUPFP-109623 Record ID: Permit Renewed Permit Status: Active Permit: Y Child Record Id: DEH2016-HWAST-0078372 Trade Secret: Ν Hazardous Material Type: Not reported Last Updated: 2017-01-28T00:54:33.000 Chemical Name: Waste 331 - Off Spec, Aged or Surplus Organics - Aerosols Common Name: Waste Aerosols Case Number: Not reported DEH2002-HUPFP-109623 Record ID: Permit Status: Permit Renewed Active Permit: Υ Child Record Id: DEH2016-HWAST-0078373 Trade Secret: Ν Hazardous Material Type: Not reported Last Updated: 2017-01-28T00:54:33.000 Chemical Name: Waste 331 - Off Spec, Aged or Surplus Organics - Liq Paint Paint Waste (D001, D007, F003, F005) Common Name: Case Number: Not reported

> DEH2002-HUPFP-109623 Permit Renewed

Database(s)

EDR ID Number EPA ID Number

#### CHEMTRONICS INC (Continued)

#### 1000294639

Active Permit: Y DEH2016-HWAST-0078374 Child Record Id: Trade Secret: Ν Hazardous Material Type: Not reported Last Updated: 2017-01-28T00:54:33.000 Waste 352 - Other organic solids - Paint solids Chemical Name: Waste Paint solids and Debris (D007, D008, D035, F003, F005) Common Name: Case Number: Not reported Record ID: DEH2002-HUPFP-109623 Permit Status: Permit Renewed Active Permit: Y DEH2016-HWAST-0078375 Child Record Id: Trade Secret: Ν Hazardous Material Type: Not reported Last Updated: 2017-01-28T00:54:33.000 Chemical Name: WASTE 791 LIQUIDS WITH PH <OR= 2 Common Name: Acid and Alkaline Rinses - Unit 3, CA, Bldg 6 Case Number: Not reported Record ID: DEH2002-HUPFP-109623 Permit Status: Permit Renewed Active Permit: Υ Child Record Id: DEH2016-HWAST-0078376 Trade Secret: Ν Hazardous Material Type: Not reported Last Updated: 2017-01-28T00:54:33.000 Chemical Name: WASTE 902 INFECTIOUS WASTE, SHARPS Common Name: Onsite Medical Care, Sharps, M. 1 BACK Case Number: Not reported Record ID: DEH2002-HUPFP-109623 Permit Status: Permit Renewed Active Permit: DEH2016-HWAST-0078377 Child Record Id: Trade Secret: Ν Hazardous Material Type: Not reported Last Updated: 2017-01-28T00:54:33.000 Waste 181- Other Inorganic solid waste -Filters w/ metals Chemical Name: Common Name: Waste Metal Plasma Spray Filters (D007) Case Number: Not reported Record ID: DEH2002-HUPFP-109623 Permit Status: Permit Renewed Active Permit: Υ DEH2016-HWAST-0078378 Child Record Id: Trade Secret: Ν Hazardous Material Type: Not reported Last Updated: 2017-01-28T00:54:33.000 Chemical Name: Waste 181- Other Inorganic Solid Waste - Oily Absorb Common Name: Contaminated absorbant and debris with oil Case Number: Not reported Record ID: DEH2002-HUPFP-109623 Permit Status: Permit Renewed Active Permit: Υ Child Record Id: DEH2016-HWAST-0078379

EDR ID Number Database(s)

**EPA ID Number** 

1000294639

#### **CHEMTRONICS INC (Continued)**

Trade Secret:

Last Updated: Chemical Name:

Common Name:

Case Number:

Active Permit:

Last Updated:

Chemical Name:

Common Name:

Case Number:

Permit Status: Active Permit:

Child Record Id:

Trade Secret:

Last Updated:

Chemical Name:

Common Name:

Case Number:

Active Permit: Child Record Id:

Trade Secret:

Last Updated:

Case Number:

Permit Status:

Active Permit:

Last Updated:

Chemical Name:

Common Name:

Case Number:

Permit Status:

Active Permit: Child Record Id:

Trade Secret:

Record ID:

Child Record Id: Trade Secret:

Record ID:

Chemical Name: Common Name:

Record ID: Permit Status:

Record ID:

Child Record Id: Trade Secret:

Record ID: Permit Status:

Ν Hazardous Material Type: Not reported 2017-01-28T00:54:33.000 Waste 331 - Off Spec, Aged or Surplus Organics - Citrus Cleaner Waste Citrus cleaner Not reported DEH2002-HUPFP-109623 Permit Renewed DEH2016-HWAST-0078380 Ν Hazardous Material Type: Not reported 2017-01-28T00:54:33.000 Waste 181- Other organic solid waste - Metal Plasma Dust Waste Metal Plasma Spray Dust (D007) Not reported DEH2002-HUPFP-109623 Permit Renewed v DEH2016-HWAST-0078381 Ν Hazardous Material Type: Not reported 2017-01-28T00:54:33.000 Waste 181- Other Inorganic solid waste Waste Waterjet cutter sand w/ metal debris D007 Not reported DEH2002-HUPFP-109623 Permit Renewed DEH2016-HWAST-0078382 Ν Hazardous Material Type: Not reported 2017-01-28T00:54:33.000 Waste 181- Other Inorganic solid waste- Waterjet sand NR Waste Waterjet cutter sand, Non-RCRA Not reported DEH2002-HUPFP-109623 Permit Renewed Υ DEH2016-HWAST-0078383 Ν Hazardous Material Type: Not reported 2017-01-28T00:54:33.000 Waste 181- Other Inorganic solid waste - Steel Shot Steel Shot, spent (Non-RCRA) Not reported DEH2002-HUPFP-109623 Permit Renewed DEH2016-HWAST-0078384 Ν Hazardous Material Type: Not reported

Database(s)

EDR ID Number EPA ID Number

# **CHEMTRONICS INC (Continued)**

Last Updated:	2017-01-28T00:54:33.000
Chemical Name:	Waste 181- Other Inorganic solid waste - Blast Media
Common Name:	Blast Media (Non-RCRA)
Case Number:	Not reported
Record ID:	DEH2002-HUPFP-109623
Permit Status:	Permit Renewed
Active Permit:	Y
Child Record Id:	DEH2016-HWAST-0078385
Trade Secret:	N
Hazardous Material Type:	Not reported
Last Updated:	2017-01-28T00:54:33.000
Chemical Name:	Lead
Common Name:	Waste, Lead Tape/Foil
Case Number:	Not reported
Record ID:	DEH2002-HUPFP-109623
Permit Status:	Permit Renewed
Active Permit:	Y
Child Record Id:	DEH2016-HWAST-0078386
Trade Secret:	N
Hazardous Material Type:	Not reported
Last Updated:	2017-01-28T00:54:33.000
Chemical Name:	Waste 132 Aqueous Solution w/ Metals - Chrome Water (Alodine Soln)
Common Name:	Alodine Rinse Water
Case Number:	Not reported
Record ID:	DEH2002-HUPFP-109623
Permit Status:	Permit Renewed
Active Permit:	Y
Child Record Id:	DEH2016-HWAST-0078387
Trade Secret:	N
Hazardous Material Type:	Not reported
Last Updated:	2017-01-28T00:54:33.000
Chemical Name:	Waste 181 - Other inorganic solid waste - Hardface Stripper Salts
Common Name:	Hardface Stripper Tank Bottom Waste
Case Number:	Not reported
Record ID:	DEH2002-HUPFP-109623
Permit Status:	Permit Renewed
Active Permit:	Y
Child Record Id:	DEH2016-HWAST-0078388
Trade Secret:	N
Hazardous Material Type:	Not reported
Last Updated:	2017-01-28T00:54:33.000
Chemical Name:	Waste 171 - Metal Sludge - Grinding Booth Sludge
Common Name:	Grinding Booth Sludge
Case Number:	Not reported
Record ID:	DEH2002-HUPFP-109623
Permit Status:	Permit Renewed
Active Permit:	Y
Child Record Id:	DEH2018-HCHEM-0191528
Trade Secret:	N
Hazardous Material Type:	Pure
Last Updated:	2019-01-24T00:41:20.000
Chemical Name:	HYDROGEN GAS

Database(s)

EDR ID Number EPA ID Number

#### **CHEMTRONICS INC (Continued)**

Common Name: Hydrogen Gas 1333-74-0 Case Number: Record ID: DEH2002-HUPFP-109623 Permit Status: Permit Renewed Active Permit: Y Child Record Id: DEH2018-HCHEM-0191529 Trade Secret: Ν Hazardous Material Type: Pure Last Updated: 2019-01-24T00:41:20.000 HYDROTEX AIR COMPRESSOR OIL Chemical Name: Common Name: Hydrotex Air Compressor Oil Case Number: 64742-65-0 DEH2002-HUPFP-109623 Record ID: Permit Status: Permit Renewed Active Permit: Y DEH2018-HCHEM-0191531 Child Record Id: Trade Secret: Ν Hazardous Material Type: Pure 2019-01-24T00:41:20.000 Last Updated: Chemical Name: Liquid Argon, Bulk Common Name: Liquid Argon, Bulk Case Number: 7440-37-1 Record ID: DEH2002-HUPFP-109623 Permit Status: Permit Renewed Active Permit: Υ DEH2018-HCHEM-0191532 Child Record Id: Trade Secret: Ν Hazardous Material Type: Pure Last Updated: 2019-01-24T00:41:20.000 Chemical Name: Liquid Nitrogen, Bulk Common Name: Liquid Nitrogen, Bulk 7727-37-9 Case Number: Record ID: DEH2002-HUPFP-109623 Permit Status: Permit Renewed Active Permit: Υ DEH2018-HCHEM-0191533 Child Record Id: Trade Secret: Ν Hazardous Material Type: Pure Last Updated: 2019-01-24T00:41:20.000 Liquid Oxygen, Bulk Chemical Name: Liquid Oxygen, Bulk Common Name: 7782-44-7 Case Number: DEH2002-HUPFP-109623 Record ID: Permit Status: Permit Renewed Active Permit: Υ Child Record Id: DEH2018-HCHEM-0191537 Trade Secret: Ν Hazardous Material Type: Mixture 2019-01-24T00:41:20.000 Last Updated: **NITRIC ACID 67%** Chemical Name: Common Name: Nitric Acid 67% Case Number: 7697-37-2

Database(s)

EDR ID Number EPA ID Number

#### CHEMTRONICS INC (Continued)

Record ID: DEH2002-HUPFP-109623 Permit Renewed Permit Status: Active Permit: Y Child Record Id: DEH2018-HWAST-0165778 Trade Secret: Ν Hazardous Material Type: Not reported 2019-01-24T00:41:24.000 Last Updated: WASTE 541 PHOTOCHEM/PHOTOPROC WASTE Chemical Name: Common Name: Waste X-ray Photoprocessing Film, Off-site recycling Case Number: Not reported DEH2002-HUPFP-109623 Record ID: Permit Status: Permit Renewed Active Permit: Child Record Id: DEH2018-HCHEM-0181705 Trade Secret: N Hazardous Material Type: Mixture 2018-05-03T01:18:24.000 Last Updated: Chemical Name: AC-824-ST-1A-0 Maskant (80% Oxsol 100) Common Name: AC-824-ST-1A-0 Maskant (80% Oxsol 100) Case Number: 98-56-6 Record ID: DEH2002-HUPFP-109623 Permit Status: Permit Renewed Active Permit: Y Child Record Id: DEH2018-HCHEM-0181706 Trade Secret: Ν Hazardous Material Type: Pure 2018-05-03T01:18:24.000 Last Updated: Chemical Name: ACETYLENE GAS Common Name: Acetylene Gas Case Number: 74-86-2 DEH2002-HUPFP-109623 Record ID: Permit Renewed Permit Status: Active Permit: Y Child Record Id: DEH2018-HCHEM-0181707 Trade Secret: Ν Hazardous Material Type: Mixture 2018-05-03T01:18:24.000 Last Updated: Chemical Name: HF 10% & NITRIC 40% Common Name: Acid Cleaning Solutions (Chem-brite) Case Number: Mixture Record ID: DEH2002-HUPFP-109623 Permit Status: Permit Renewed Active Permit: Υ DEH2018-HCHEM-0181708 Child Record Id: Trade Secret: Ν Mixture Hazardous Material Type: 2018-05-03T01:18:24.000 Last Updated: Chemical Name: Acid Solution Acid Cleaning Solutions (small Tanks) Common Name: Case Number: Mixture Record ID: DEH2002-HUPFP-109623 Permit Status: Permit Renewed

Database(s)

EDR ID Number EPA ID Number

#### CHEMTRONICS INC (Continued)

Active Permit: Y DEH2018-HCHEM-0181709 Child Record Id: Trade Secret: Ν Hazardous Material Type: Mixture 2018-05-03T01:18:24.000 Last Updated: 15 - 30% Hydrochloric Acid Chemical Name: Acid Pickle Solution Common Name: 7647-01-0 Case Number: Record ID: DEH2002-HUPFP-109623 Permit Status: Permit Renewed Active Permit: Y Child Record Id: DEH2018-HCHEM-0181710 Trade Secret: Ν Hazardous Material Type: Mixture 2018-05-03T01:18:24.000 Last Updated: Chemical Name: ACRYLIC PAINTS- WATER BASED Common Name: Acrylic paints - water based Case Number: Mixture Record ID: DEH2002-HUPFP-109623 Permit Status: Permit Renewed Active Permit: Υ Child Record Id: DEH2018-HCHEM-0181711 Trade Secret: Ν Hazardous Material Type: Mixture 2018-05-03T01:18:24.000 Last Updated: Chemical Name: ACTIVOL 1357 (SURFACTANT) Common Name: Activol 1357 (Surfactant) Case Number: Mixture Record ID: DEH2002-HUPFP-109623 Permit Status: Permit Renewed Active Permit: DEH2018-HCHEM-0181712 Child Record Id: Trade Secret: Ν Hazardous Material Type: Mixture Last Updated: 2018-05-03T01:18:24.000 Chemical Name: Aerospace Primers w/ Chromium Common Name: Aerospace Primers w/ Chromium Case Number: Mixture Record ID: DEH2002-HUPFP-109623 Permit Status: Permit Renewed Active Permit: Υ DEH2018-HCHEM-0181713 Child Record Id: Trade Secret: Ν Hazardous Material Type: Mixture 2018-05-03T01:18:24.000 Last Updated: Chemical Name: 25% NaOH Common Name: Alkaline Cleaning Solutions n.o.s Case Number: 1310-73-2 Record ID: DEH2002-HUPFP-109623 Permit Status: Permit Renewed Active Permit: Υ Child Record Id: DEH2018-HCHEM-0181714

Database(s)

EDR ID Number EPA ID Number

# CHEMT

EMTRONICS INC (Continued)	
Trade Secret:	N
Hazardous Material Type:	Mixture
Last Updated:	2018-05-03T01:18:24.000
Chemical Name:	Sodium Hydroxide solution
Common Name:	Alkaline Cleaning Solutions n.o.s (small tanks)
Case Number:	Mixture
Record ID:	DEH2002-HUPFP-109623
Permit Status:	Permit Renewed
Active Permit:	Y
Child Record Id:	DEH2018-HCHEM-0181715
Trade Secret:	N
Hazardous Material Type:	Mixture
Last Updated:	2018-05-03T01:18:24.000
Chemical Name:	Almco 2260D Finishing Compound (surfactant)
Common Name:	Almco 2260D Finishing Compound (surfactant)
Case Number:	Mixture
Record ID:	DEH2002-HUPFP-109623
Permit Status:	Permit Renewed
Active Permit:	Y
Child Record Id:	DEH2018-HCHEM-0181716
Trade Secret:	N
Hazardous Material Type:	Mixture
Last Updated:	2018-05-03T01:18:24.000
Chemical Name:	CHROMIC ACID
Common Name:	Alodine 1200 (Chemical conversion coating)
Case Number:	mixture
Record ID:	DEH2002-HUPFP-109623
Permit Status:	Permit Renewed
Active Permit:	Y
Child Record Id:	DEH2018-HCHEM-0181717
Trade Secret:	N
Hazardous Material Type:	Pure
Last Updated:	2018-05-03T01:18:24.000
Chemical Name:	ALUMINUM OXIDE, BLAST GRIT
Common Name:	Aluminum Oxide, Blast Grit
Case Number:	1344-28-1
Record ID:	DEH2002-HUPFP-109623
Permit Status:	Permit Renewed
Active Permit:	Y
Child Record Id:	DEH2018-HCHEM-0181718
Trade Secret:	N
Hazardous Material Type:	Mixture
Last Updated:	2018-05-03T01:18:24.000
Chemical Name:	ETHYLENE GLYCOL
Common Name:	Antifreeze
Case Number:	107-21-1
Record ID:	DEH2002-HUPFP-109623
Permit Status:	Permit Renewed
Active Permit:	Y
Child Record Id:	DEH2018-HCHEM-0181719
Trade Secret:	N
Hazardous Material Type:	Mixture

Database(s) E

EDR ID Number EPA ID Number

# **CHEMTRONICS INC (Continued)**

EMTRONICS INC (Continued)	
Last Updated:	2018-05-03T01:18:24.000
Chemical Name:	ARDROX 9704 FLUORESCENT DYE PENETRANT
Common Name:	Ardrox 9704 Fluorescent Dye Penetrant
Case Number:	Mixture
Record ID:	DEH2002-HUPFP-109623
Permit Status:	Permit Renewed
Active Permit:	Y
Child Record Id:	DEH2018-HCHEM-0181720
Trade Secret:	N
Hazardous Material Type: Last Updated:	Mixture 2018-05-03T01:18:24.000
Chemical Name:	ARDOX 9814 FLUORESCENT DYE PENETRANT
Common Name:	Ardrox 9814 Fluorescent Dye Penetrant
Case Number:	Mixture
Record ID:	DEH2002-HUPFP-109623
Permit Status:	Permit Renewed
Active Permit:	Y
Child Record Id:	DEH2018-HCHEM-0181721
Trade Secret:	N
Hazardous Material Type: Last Updated:	Mixture 2018-05-03T01:18:24.000
Chemical Name:	ARDOX 9881 EMULSIFIER
Common Name:	Ardrox 9881 Emulsifier
Case Number:	Mixture
Record ID:	DEH2002-HUPFP-109623
Permit Status:	Permit Renewed
Active Permit:	Y
Child Record Id:	DEH2018-HCHEM-0181722
Trade Secret:	N Pure
Hazardous Material Type: Last Updated:	2018-05-03T01:18:24.000
Chemical Name:	ARGON GAS, CYLINDER
Common Name:	Argon gas, cylinder
Case Number:	7440-37-1
Record ID:	DEH2002-HUPFP-109623
Permit Status:	Permit Renewed
Active Permit:	
Child Record Id: Trade Secret:	DEH2018-HCHEM-0181723 N
Hazardous Material Type:	Pure
Last Updated:	2018-05-03T01:18:24.000
Chemical Name:	CARBON DIOXIDE CYLINDER
Common Name:	Carbon Dioxide Cylinder
Case Number:	124-38-9
Record ID:	DEH2002-HUPFP-109623
Permit Status:	Permit Renewed
Active Permit:	Y
Child Record Id:	DEH2018-HCHEM-0181724
Trade Secret: Hazardous Material Type:	N Mixture
Last Updated:	2018-05-03T01:18:24.000
Chemical Name:	Sodium Hydroxide Solution 50%
	-

Database(s)

EDR ID Number EPA ID Number

#### **CHEMTRONICS INC (Continued)**

#### Common Name: Caustic Soda Solution 50% 1310-73-2 Case Number: Record ID: DEH2002-HUPFP-109623 Permit Status: Permit Renewed Active Permit: Y Child Record Id: DEH2018-HCHEM-0181725 Trade Secret: Ν Hazardous Material Type: Pure Last Updated: 2018-05-03T01:18:24.000 **D-LIMONENE 90%** Chemical Name: Citrus Stripper / Cleaner Common Name: Case Number: 5989-27-5 DEH2002-HUPFP-109623 Record ID: Permit Status: Permit Renewed Active Permit: Y DEH2018-HCHEM-0181726 Child Record Id: Trade Secret: Ν Hazardous Material Type: Mixture Last Updated: 2018-05-03T01:18:24.000 Chemical Name: OIL - BASE Common Name: Croda Fluid Preservative oil Case Number: Mixture Record ID: DEH2002-HUPFP-109623 Permit Status: Permit Renewed Active Permit: Υ DEH2018-HCHEM-0181727 Child Record Id: Trade Secret: Ν Hazardous Material Type: Pure Last Updated: 2018-05-03T01:18:24.000 Chemical Name: DIESEL FUEL OIL Common Name: **Diesel Fuel Oil** 68476-34-6 Case Number: Record ID: DEH2002-HUPFP-109623 Permit Status: Permit Renewed Active Permit: Υ DEH2018-HCHEM-0181728 Child Record Id: Trade Secret: Ν Hazardous Material Type: Mixture 2018-05-03T01:18:24.000 Last Updated: Chemical Name: Rochelle Salt solution Common Name: **Electrolytic Stripping Solutions** Case Number: Mixture DEH2002-HUPFP-109623 Record ID: Permit Status: Permit Renewed Active Permit: Υ Child Record Id: DEH2018-HCHEM-0181729 Trade Secret: Ν Hazardous Material Type: Mixture 2018-05-03T01:18:24.000 Last Updated: Chemical Name: ENAMEL PAINTS Common Name: **Enamel Paints** Case Number: Mixture

Database(s)

EDR ID Number EPA ID Number

#### CHEMTRONICS INC (Continued)

Record ID: DEH2002-HUPFP-109623 Permit Renewed Permit Status: Active Permit: Y Child Record Id: DEH2018-HCHEM-0181730 Trade Secret: Ν Hazardous Material Type: Mixture 2018-05-03T01:18:24.000 Last Updated: Chemical Name: 35% HCL, 15% NITRIC,1% HF, 1% CR, 1% NI Common Name: Etchants, Acid, Inconel Case Number: Mixture DEH2002-HUPFP-109623 Record ID: Permit Status: Permit Renewed Active Permit: Child Record Id: DEH2018-HCHEM-0181731 Trade Secret: N Hazardous Material Type: Mixture 2018-05-03T01:18:24.000 Last Updated: Chemical Name: 10 % NITRIC, 3% HF Common Name: Etchants, Acid, Titanium Case Number: Mixture Record ID: DEH2002-HUPFP-109623 Permit Status: Permit Renewed Active Permit: Y Child Record Id: DEH2018-HCHEM-0181732 Trade Secret: Ν Hazardous Material Type: Pure Last Updated: 2018-05-03T01:18:24.000 Chemical Name: EXXON MOBILE DTE LUBRICATION OILS Exxon Mobile DTE Lubrication Oils Common Name: Case Number: Mixture DEH2002-HUPFP-109623 Record ID: Permit Renewed Permit Status: Active Permit: Y Child Record Id: DEH2018-HCHEM-0181733 Trade Secret: Ν Hazardous Material Type: Pure 2018-05-03T01:18:24.000 Last Updated: Chemical Name: Exxon Mobile Vactra Oils 1,2,3,4 Common Name: Exxon Mobile Vactra Oils 1,2,3,4 Case Number: Mixture Record ID: DEH2002-HUPFP-109623 Permit Status: Permit Renewed Active Permit: Υ DEH2018-HCHEM-0181734 Child Record Id: Trade Secret: Ν Pure Hazardous Material Type: 2018-05-03T01:18:24.000 Last Updated: Chemical Name: FERRIC CHLORIDE Common Name: Ferric Chloride Case Number: 7705-08-0 Record ID: DEH2002-HUPFP-109623 Permit Status: Permit Renewed

Database(s)

EDR ID Number EPA ID Number

#### **CHEMTRONICS INC (Continued)**

Active Permit: Y DEH2018-HCHEM-0181735 Child Record Id: Trade Secret: Ν Hazardous Material Type: Pure 2018-05-03T01:18:24.000 Last Updated: Chemical Name: ALMANDITE GARNET Garnet Abrasive Sand Common Name: Case Number: 1302-62-1 Record ID: DEH2002-HUPFP-109623 Permit Status: Permit Renewed Active Permit: Y Child Record Id: DEH2018-HCHEM-0181736 Trade Secret: Ν Hazardous Material Type: Pure Last Updated: 2018-05-03T01:18:24.000 Chemical Name: Heavy Petroleum Lubricating Oils, Various Common Name: Heavy Petroleum Lubricating Oils, Various Case Number: Mixture Record ID: DEH2002-HUPFP-109623 Permit Status: Permit Renewed Active Permit: Υ Child Record Id: DEH2018-HCHEM-0181737 Trade Secret: Ν Hazardous Material Type: Pure Last Updated: 2018-05-03T01:18:24.000 Chemical Name: HELIUM GAS-BULK Common Name: Helium Gas- Bulk Case Number: 7727-37-9 Record ID: DEH2002-HUPFP-109623 Permit Status: Permit Renewed Active Permit: DEH2018-HCHEM-0181738 Child Record Id: Trade Secret: Ν Hazardous Material Type: Pure Last Updated: 2018-05-03T01:18:24.000 Chemical Name: HONING OIL Common Name: Honing Oil Case Number: mixture Record ID: DEH2002-HUPFP-109623 Permit Status: Permit Renewed Active Permit: Υ DEH2018-HCHEM-0181739 Child Record Id: Trade Secret: Ν Hazardous Material Type: Mixture Last Updated: 2018-05-03T01:18:24.000 Chemical Name: HYDROCHLORIC ACID 35% (MURIATIC ACID) Common Name: Hydrochloric Acid 35% (Muratic Acid) Case Number: 7647-01-0 Record ID: DEH2002-HUPFP-109623 Permit Status: Permit Renewed Active Permit: Υ Child Record Id: DEH2018-HCHEM-0181740

Database(s)

EDR ID Number EPA ID Number

# **CHEMTRONICS INC (Continued)**

EMTRONICS INC (Continued)	
Trade Secret:	N
Hazardous Material Type:	Mixture
Last Updated:	2018-05-03T01:18:24.000
Chemical Name:	HYDROFLUORIC ACID 49%
Common Name:	Hydrofluoric Acid 49%
Case Number:	Mixture
Record ID:	DEH2002-HUPFP-109623
Permit Status:	Permit Renewed
Active Permit:	Y
Child Record Id:	DEH2018-HCHEM-0181741
Trade Secret:	N
Hazardous Material Type:	Pure
Last Updated:	2018-05-03T01:18:24.000
Chemical Name:	HYDROGEN GAS
Common Name:	Hydrogen Gas
Case Number:	1333-74-0
Record ID:	DEH2002-HUPFP-109623
Permit Status:	Permit Renewed
Active Permit:	Y
Child Record Id:	DEH2018-HCHEM-0181742
Trade Secret:	N
Hazardous Material Type:	Pure
Last Updated:	2018-05-03T01:18:24.000
Chemical Name:	HYDROTEX AIR COMPRESSOR OIL
Common Name:	Hydrotex Air Compressor Oil
Case Number:	64742-65-0
Record ID:	DEH2002-HUPFP-109623
Permit Status:	Permit Renewed
Active Permit:	Y
Child Record Id:	DEH2018-HCHEM-0181743
Trade Secret:	N
Hazardous Material Type:	Pure
Last Updated:	2018-05-03T01:18:24.000
Chemical Name:	ISOPROPYL ALCOHOL, ANHYDROUS
Common Name:	Isopropyl Alcohol, Anhydrous
Case Number:	67-63-0
Record ID:	DEH2002-HUPFP-109623
Permit Status:	Permit Renewed
Active Permit:	Y
Child Record Id:	DEH2018-HCHEM-0181744
Trade Secret:	N
Hazardous Material Type:	Pure
Last Updated:	2018-05-03T01:18:24.000
Chemical Name:	Liquid Argon, Bulk
Common Name:	Liquid Argon, Bulk
Case Number:	7440-37-1
Record ID:	DEH2002-HUPFP-109623
Permit Status:	Permit Renewed
Active Permit:	Y
Child Record Id:	DEH2018-HCHEM-0181745
Trade Secret:	N
Hazardous Material Type:	Pure

Database(s)

EDR ID Number EPA ID Number

# CHEMTRONICS INC (Continued)

MTRONICS INC (Continued)		
Last Updated:	2018-05-03T01:18:24.000	
Chemical Name:	Liquid Nitrogen, Bulk	
Common Name:	Liquid Nitrogen, Bulk	
Case Number:	7727-37-9	
Record ID:	DEH2002-HUPFP-109623	
Permit Status:	Permit Renewed	
Active Permit:	Y	
Child Record Id:	DEH2018-HCHEM-0181746	
Trade Secret:	N	
Hazardous Material Type:	Pure	
Last Updated:	2018-05-03T01:18:24.000	
Chemical Name:	Liquid Oxygen, Bulk	
Common Name:	Liquid Oxygen, Bulk	
Case Number:	7782-44-7	
Record ID:	DEH2002-HUPFP-109623	
Permit Status:	Permit Renewed	
Active Permit:	Y	
Child Record Id:	DEH2018-HCHEM-0181747	
Trade Secret:	N	
Hazardous Material Type:	Pure	
Last Updated:	2018-05-03T01:18:24.000	
Chemical Name:	LPS GREASELESS LUBRICANTS	
Common Name:	LPS Greaseless Lubricants	
Case Number:	Mixture	
Record ID:	DEH2002-HUPFP-109623	
Permit Status:	Permit Renewed	
Active Permit:	Y	
Child Record Id:	DEH2018-HCHEM-0181748	
Trade Secret:	N	
Hazardous Material Type:	Mixture	
Last Updated:	2018-05-03T01:18:24.000	
Chemical Name:	Waste 223 - Unspecified Oil containing waste	
Common Name:	Machine Coolants and oily waters	
Case Number:	Waste	
Record ID:	DEH2002-HUPFP-109623	
Permit Status:	Permit Renewed	
Active Permit:	Y	
Child Record Id:	DEH2018-HCHEM-0181749	
Trade Secret:	N	
Hazardous Material Type:	Mixture	
Last Updated:	2018-05-03T01:18:24.000	
Chemical Name:	METEX M629 SALT	
Common Name:	Metex M629 Salt	
Case Number:	Mixture	
Record ID:	DEH2002-HUPFP-109623	
Permit Status:	Permit Renewed	
Active Permit:	Y	
Child Record Id:	DEH2018-HCHEM-0181750	
Trade Secret:	N	
Hazardous Material Type:	Mixture	
Last Updated:	2018-05-03T01:18:24.000	
Chemical Name:	NITRIC ACID 67%	

Database(s)

EDR ID Number EPA ID Number

#### CHEMTRONICS INC (Continued)

Common Name: Nitric Acid 67% 7697-37-2 Case Number: Record ID: DEH2002-HUPFP-109623 Permit Status: Permit Renewed Active Permit: Y DEH2018-HCHEM-0181751 Child Record Id: Trade Secret: Ν Hazardous Material Type: Mixture Last Updated: 2018-05-03T01:18:24.000 Chemical Name: SILICA POWDER Novacite 200 Abrasive powder Common Name: 14808-60-7 Case Number: DEH2002-HUPFP-109623 Record ID: Permit Status: Permit Renewed Active Permit: Y DEH2018-HCHEM-0181752 Child Record Id: Trade Secret: Ν Hazardous Material Type: Not reported Last Updated: 2018-05-03T01:18:24.000 Chemical Name: Waste 223 - Unspecified Oil containing waste Common Name: Oilv Debris Case Number: Waste Record ID: DEH2002-HUPFP-109623 Permit Status: Permit Renewed Active Permit: Υ DEH2018-HCHEM-0181753 Child Record Id: Trade Secret: Ν Hazardous Material Type: Mixture Last Updated: 2018-05-03T01:18:24.000 Chemical Name: Waste 343 - Unspecified Organic Liquid Mixture Common Name: **Oily Water** Waste Case Number: Record ID: DEH2002-HUPFP-109623 Permit Status: Permit Renewed Active Permit: Υ DEH2018-HCHEM-0181754 Child Record Id: Trade Secret: Ν Hazardous Material Type: Pure Last Updated: 2018-05-03T01:18:24.000 Chemical Name: 1-Chloro-4-(Trifluoromethyl)-Benzene Oxsol 100 Common Name: 98-56-6 Case Number: DEH2002-HUPFP-109623 Record ID: Permit Status: Permit Renewed Active Permit: Υ Child Record Id: DEH2018-HCHEM-0181755 Trade Secret: Ν Hazardous Material Type: Mixture Last Updated: 2018-05-03T01:18:24.000 Chemical Name: Waste 461 - Paint Sludge Paint Sludge Common Name: Case Number: Waste

Database(s)

EDR ID Number EPA ID Number

# CHEMTRONICS INC (Continued)

Record ID:	DEH2002-HUPFP-109623
Permit Status:	Permit Renewed
Active Permit:	Y
Child Record Id:	DEH2018-HCHEM-0181756
Trade Secret:	N
Hazardous Material Type:	Mixture
Last Updated:	2018-05-03T01:18:24.000
Chemical Name:	PHOTO-FIXER, DEVELOPER, CLEANER
Common Name:	Photo-fixer, Developer, Cleaner
Case Number:	Mixture
Record ID:	DEH2002-HUPFP-109623
Permit Status:	Permit Renewed
Active Permit:	Y
Child Record Id:	DEH2018-HCHEM-0181757
Trade Secret:	N
Hazardous Material Type:	Pure
Last Updated:	2018-05-03T01:18:24.000
Chemical Name:	PROPANE
Common Name:	Propane
Case Number:	74-98-6
Record ID:	DEH2002-HUPFP-109623
Permit Status:	Permit Renewed
Active Permit:	Y
Child Record Id:	DEH2018-HCHEM-0181758
Trade Secret:	N
Hazardous Material Type:	Pure
Last Updated:	2018-05-03T01:18:24.000
Chemical Name:	ROCHELLE SALTS
Common Name:	Rochelle salts
Case Number:	6381-59-5
Record ID:	DEH2002-HUPFP-109623
Permit Status:	Permit Renewed
Active Permit:	Y
Child Record Id:	DEH2018-HCHEM-0181759
Trade Secret:	N
Hazardous Material Type:	Pure
Last Updated:	2018-05-03T01:18:24.000
Chemical Name:	SODIUM CARBONATE (SODA ASH)
Common Name:	Sodium Carbonate (SODA ASH)
Case Number:	497-19-8
Record ID:	DEH2002-HUPFP-109623
Permit Status:	Permit Renewed
Active Permit:	Y
Child Record Id:	DEH2018-HCHEM-0181760
Trade Secret:	N
Hazardous Material Type:	Mixture
Last Updated:	2018-05-03T01:18:24.000
Chemical Name:	50/50 BLEND SOLVENT (TOLUENE 50% ALCOHOL 50%)
Common Name:	Solvent Blend 50/50 (Toluene 50% Alcohol 50%)
Case Number:	Mixture
Record ID:	DEH2002-HUPFP-109623
Permit Status:	Permit Renewed

Database(s)

EDR ID Number **EPA ID Number** 

#### **CHEMTRONICS INC (Continued)**

Active Permit:

Trade Secret:

Last Updated:

Case Number:

Permit Status:

Active Permit:

Trade Secret:

Last Updated:

Case Number:

Permit Status:

Active Permit:

Trade Secret:

Last Updated:

Case Number:

Permit Status:

Active Permit:

Trade Secret:

Last Updated:

Case Number:

Permit Status:

Active Permit:

Trade Secret:

Last Updated:

Case Number:

Permit Status:

Active Permit:

Child Record Id:

Record ID:

Record ID:

Record ID:

Record ID:

Record ID:

Y DEH2018-HCHEM-0181761 Child Record Id: Ν Hazardous Material Type: Pure 2018-05-03T01:18:24.000 Chemical Name: Tartaric Acid Common Name: Tartaric Acid 87-69-4 DEH2002-HUPFP-109623 Permit Renewed Y DEH2018-HCHEM-0181762 Child Record Id: Ν Hazardous Material Type: Pure 2018-05-03T01:18:24.000 Chemical Name: Toluene Common Name: Toluene 108-88-3 DEH2002-HUPFP-109623 Permit Renewed Υ Child Record Id: DEH2018-HCHEM-0181763 Ν Hazardous Material Type: Mixture 2018-05-03T01:18:24.000 Chemical Name: TRIM MICROSOL 585XT, MACHINE TOOL COOLANT Common Name: TRIM Microsol 585XT, Machine Tool Coolant (Concentrate) Mixture DEH2002-HUPFP-109623 Permit Renewed DEH2018-HCHEM-0181764 Child Record Id: Ν Hazardous Material Type: Mixture 2018-05-03T01:18:24.000 Bonderite C-IC SmutgoNC akaTURCO LIQUID SMUT-GO Chemical Name: Common Name: Turco Liquid Smut-Go Mixture DEH2002-HUPFP-109623 Permit Renewed Υ DEH2018-HCHEM-0181765 Child Record Id: Ν Hazardous Material Type: Mixture 2018-05-03T01:18:24.000 Chemical Name: Bonderite C-AK 4181L Aero - aka TURCO T-4181 Common Name: Turco T-4181 Alkaline rust Remover Mixture DEH2002-HUPFP-109623 Permit Renewed Υ

DEH2018-HCHEM-0181766

Database(s)

EDR ID Number EPA ID Number

# CHEMTRONICS INC (Continued)

EMTRONICS INC (Continued)	
Trade Secret:	N
Hazardous Material Type:	Pure
Last Updated:	2018-05-03T01:18:24.000
Chemical Name:	Vacuum Oils (Petroleum Base)
Common Name:	Vacuum Oils (Petroleum Base)
Case Number:	Mixture
Record ID:	DEH2002-HUPFP-109623
Permit Status:	Permit Renewed
Active Permit:	Y
Child Record Id:	DEH2018-HCHEM-0181767
Trade Secret:	N
Hazardous Material Type:	Mixture
Last Updated:	2018-05-03T01:18:24.000
Chemical Name:	BONDERITE C-AK VITKL AERO - aka Turco Vitro Klene
Common Name:	Vitro-klene
Case Number:	Mixture
Record ID:	DEH2002-HUPFP-109623
Permit Status:	Permit Renewed
Active Permit:	Y
Child Record Id:	DEH2018-HCHEM-0181768
Trade Secret:	N
Hazardous Material Type:	Mixture
Last Updated:	2018-05-03T01:18:24.000
Chemical Name:	Xylene
Common Name:	Xylene
Case Number:	1330-20-7
Record ID:	DEH2002-HUPFP-109623
Permit Status:	Permit Renewed
Active Permit:	Y
Child Record Id:	DEH2018-HCHEM-0181769
Trade Secret:	N
Hazardous Material Type:	Mixture
Last Updated:	2018-05-03T01:18:24.000
Chemical Name:	ZIRBLAST CERAMIC MEDIA (ZIRCON SILICON DIOXIDE)
Common Name:	Zirblast Ceramic Media (Zircon Silicon Dioxide)
Case Number:	Mixture
Record ID:	DEH2002-HUPFP-109623
Permit Status:	Permit Renewed
Active Permit:	Y
Child Record Id:	DEH2018-HWAST-0156093
Trade Secret:	N
Hazardous Material Type:	Not reported
Last Updated:	2018-05-03T01:18:28.000
Chemical Name:	Waste 181- Other Inorganic solid waste - Acid Debris
Common Name:	Absorbants and Debris w/ Acid (Non-RCRA)
Case Number:	Not reported
Record ID:	DEH2002-HUPFP-109623
Permit Status:	Permit Renewed
Active Permit:	Y
Child Record Id:	DEH2018-HWAST-0156094
Trade Secret:	N
Hazardous Material Type:	Not reported

Database(s)

EDR ID Number EPA ID Number

# **CHEMTRONICS INC (Continued)**

Last Updated:	2018-05-03T01:18:28.000
Chemical Name:	WASTE 791 - LIQUIDS WITH PH <or= 2<="" td=""></or=>
Common Name:	Acid and Alkaline Rinses - Unit 3, CA, Bldg 6
Case Number:	Not reported
Record ID:	DEH2002-HUPFP-109623
Permit Status:	Permit Renewed
Active Permit:	Y
Child Record Id:	DEH2018-HWAST-0156095
Trade Secret:	N
Hazardous Material Type:	Not reported
Last Updated:	2018-05-03T01:18:28.000
Chemical Name:	WASTE 791 - LIQUIDS WITH PH <or= 2<="" td=""></or=>
Common Name:	Acid and Alkaline Rinses, Unit 2, CA, Bldg 1
Case Number:	Not reported
Record ID:	DEH2002-HUPFP-109623
Permit Status:	Permit Renewed
Active Permit:	Y
Child Record Id:	DEH2018-HWAST-0156096
Trade Secret:	N
Hazardous Material Type:	Not reported
Last Updated:	2018-05-03T01:18:28.000
Chemical Name:	WASTE 792 - LIQUIDS W/PH <or= 2="" metals<="" td="" w=""></or=>
Common Name:	Acid and Alkaline Rinses: PBR, UNIT 1 (D002, D007)
Case Number:	Not reported
Record ID:	DEH2002-HUPFP-109623
Permit Status:	Permit Renewed
Active Permit:	Y
Child Record Id:	DEH2018-HWAST-0156097
Trade Secret:	N
Hazardous Material Type:	Not reported
Last Updated:	2018-05-03T01:18:28.000
Chemical Name:	Waste 181 - Other Inorganic Solid Waste - Scrubber Packing
Common Name:	Acid Gas Scrubber Packing
Case Number:	Not reported
Record ID:	DEH2002-HUPFP-109623
Permit Status:	Permit Renewed
Active Permit:	Y
Child Record Id:	DEH2018-HWAST-0156098
Trade Secret:	N
Hazardous Material Type:	Not reported
Last Updated:	2018-05-03T01:18:28.000
Chemical Name:	Waste 792 - LIQUIDS W/PH <or= 2="" metals<="" td="" w=""></or=>
Common Name:	Alodine Tank waste solution
Case Number:	Not reported
Record ID:	DEH2002-HUPFP-109623
Permit Status:	Permit Renewed
Active Permit:	Y
Child Record Id:	DEH2018-HWAST-0156099
Trade Secret:	N
Hazardous Material Type:	Not reported
Last Updated:	2018-05-03T01:18:28.000
Chemical Name:	Waste 135 - Unspecified Aqueous Solution

Database(s)

EDR ID Number **EPA ID Number** 

1000294639

#### **CHEMTRONICS INC (Continued)**

Common Name:

Case Number:

Permit Status:

Active Permit:

Last Updated:

Record ID: Permit Status:

Active Permit:

Last Updated:

Chemical Name:

Common Name:

Case Number:

Permit Status:

Active Permit:

Last Updated:

Chemical Name:

Common Name:

Case Number:

Permit Status:

Active Permit:

Last Updated:

Chemical Name:

Common Name:

Case Number:

Active Permit:

Trade Secret:

Last Updated:

Chemical Name:

Common Name:

Case Number:

Child Record Id:

Record ID: Permit Status:

Child Record Id: Trade Secret:

Record ID:

Child Record Id: Trade Secret:

Record ID:

Child Record Id: Trade Secret:

Chemical Name:

Common Name: Case Number:

Child Record Id: Trade Secret:

Record ID:

Aqueous Parts Washer solution Not reported DEH2002-HUPFP-109623 Permit Renewed DEH2018-HWAST-0156100 Ν Hazardous Material Type: Not reported 2018-05-03T01:18:28.000 Waste 141 - Off-spec, aged, surpl inorganics - Dye Solids Ardrox Penetrant Dye Solids Not reported DEH2002-HUPFP-109623 Permit Renewed Y DEH2018-HWAST-0156101 Ν Hazardous Material Type: Not reported 2018-05-03T01:18:28.000 Waste 181- Other Inorganic solid waste - Blast Media Blast Media (Non-RCRA) Not reported DEH2002-HUPFP-109623 Permit Renewed Υ DEH2018-HWAST-0156102 Ν Hazardous Material Type: Not reported 2018-05-03T01:18:28.000 Waste 132 - Aqueous Solution w/ Metals - Chrome Water (Alodine Soln) Chromate painting wash water Not reported DEH2002-HUPFP-109623 Permit Renewed Υ DEH2018-HWAST-0156103 Ν Hazardous Material Type: Not reported 2018-05-03T01:18:28.000 Waste 181- Other Inorganic Solid Waste - Oily Absorb Contaminated absorbant and debris with oil Not reported DEH2002-HUPFP-109623 Permit Renewed Υ DEH2018-HWAST-0156104 Ν Hazardous Material Type: Not reported 2018-05-03T01:18:28.000 Soda-Lime Glass Glass Impact Beads Not reported

TC6133299.2s Page 372

Database(s)

EDR ID Number EPA ID Number

#### CHEMTRONICS INC (Continued)

1000294639

Record ID: DEH2002-HUPFP-109623 Permit Renewed Permit Status: Active Permit: Y Child Record Id: DEH2018-HWAST-0156105 Trade Secret: Ν Hazardous Material Type: Not reported 2018-05-03T01:18:28.000 Last Updated: Chemical Name: Waste 171 - Metal Sludge - Grinding Booth Sludge Common Name: Grinding Booth Sludge Case Number: Not reported DEH2002-HUPFP-109623 Record ID: Permit Status: Permit Renewed Active Permit: Child Record Id: DEH2018-HWAST-0156106 Trade Secret: N Hazardous Material Type: Not reported 2018-05-03T01:18:28.000 Last Updated: Chemical Name: Waste 331 - Off Spec, Aged or Surplus Organics Common Name: Lab Pack - Silicones and Resins Case Number: Not reported Record ID: DEH2002-HUPFP-109623 Permit Status: Permit Renewed Active Permit: Y Child Record Id: DEH2018-HWAST-0156107 Trade Secret: Ν Hazardous Material Type: Not reported 2018-05-03T01:18:28.000 Last Updated: WASTE 341 ORGANIC LIQUIDS W/HALOGENS Chemical Name: Maskant Waste (D001) Common Name: Case Number: Not reported DEH2002-HUPFP-109623 Record ID: Permit Renewed Permit Status: Active Permit: Y Child Record Id: DEH2018-HWAST-0156108 Trade Secret: Ν Hazardous Material Type: Not reported 2018-05-03T01:18:28.000 Last Updated: Chemical Name: Waste 131 - Waste aqueous soln /w reactive anion Common Name: Metal Plasma Dust w/Water (D007) Case Number: Not reported Record ID: DEH2002-HUPFP-109623 Permit Status: Permit Renewed Active Permit: Υ DEH2018-HWAST-0156109 Child Record Id: Trade Secret: Ν Hazardous Material Type: Not reported 2018-05-03T01:18:28.000 Last Updated: Chemical Name: Waste 181- Other Inorganic solid waste - Filter cake Mixed Filter cake (F006) Common Name: Case Number: Not reported Record ID: DEH2002-HUPFP-109623 Permit Status: Permit Renewed

Database(s)

EDR ID Number EPA ID Number

#### CHEMTRONICS INC (Continued)

#### 1000294639

Active Permit: Y DEH2018-HWAST-0156110 Child Record Id: Trade Secret: Ν Hazardous Material Type: Not reported Last Updated: 2018-05-03T01:18:28.000 Waste 222 - Oil/water Separation Sludge Chemical Name: Common Name: Oily Sludge Case Number: Not reported Record ID: DEH2002-HUPFP-109623 Permit Status: Permit Renewed Active Permit: Y Child Record Id: DEH2018-HWAST-0156111 Trade Secret: Ν Hazardous Material Type: Not reported Last Updated: 2018-05-03T01:18:28.000 Chemical Name: Waste 181- Other Inorganic solid waste - Paint Filters Paint Booth Filters (D007, D008) Common Name: Case Number: Not reported Record ID: DEH2002-HUPFP-109623 Permit Status: Permit Renewed Active Permit: Υ Child Record Id: DEH2018-HWAST-0156112 Trade Secret: Ν Hazardous Material Type: Not reported Last Updated: 2018-05-03T01:18:28.000 Chemical Name: Waste 331 - Off Spec, Aged or Surplus Organics - Lig Paint Paint Waste (D001, D007, F003, F005) Common Name: Not reported Case Number: Record ID: DEH2002-HUPFP-109623 Permit Status: Permit Renewed Active Permit: DEH2018-HWAST-0156113 Child Record Id: Trade Secret: Ν Hazardous Material Type: Not reported Last Updated: 2018-05-03T01:18:28.000 Waste 181- Other Inorganic solid waste - Steel Shot Chemical Name: Common Name: Steel Shot, spent (Non-RCRA) Case Number: Not reported Record ID: DEH2002-HUPFP-109623 Permit Status: Permit Renewed Active Permit: Υ DEH2018-HWAST-0156114 Child Record Id: Trade Secret: Ν Hazardous Material Type: Not reported 2018-05-03T01:18:28.000 Last Updated: Chemical Name: Waste 331 - Off Spec, Aged or Surplus Organics - Aerosols Common Name: Waste Aerosols Case Number: Not reported Record ID: DEH2002-HUPFP-109623 Permit Status: Permit Renewed Active Permit: Υ Child Record Id: DEH2018-HWAST-0156115

EDR ID Number Database(s) EPA ID Number

CHEMTRONICS INC (Continued)

EMTRONICS INC (Continued)	
Trade Secret:	N
Hazardous Material Type:	Not reported
Last Updated:	2018-05-03T01:18:28.000
Chemical Name:	Waste 331 - Off Spec, Aged or Surplus Organics - Citrus Cleaner
Common Name:	Waste Citrus cleaner
Case Number:	Not reported
Record ID:	DEH2002-HUPFP-109623
Permit Status:	Permit Renewed
Active Permit:	Y
Child Record Id:	DEH2018-HWAST-0156116
Trade Secret:	N
Hazardous Material Type:	Not reported
Last Updated:	2018-05-03T01:18:28.000
Chemical Name:	Waste 181- Other Inorganic solid waste - Sand & Dust
Common Name:	Waste Dusts and Sands w/ Metals, D007
Case Number:	Not reported
Record ID:	DEH2002-HUPFP-109623
Permit Status:	Permit Renewed
Active Permit:	Y
Child Record Id:	DEH2018-HWAST-0156120
Trade Secret:	N
Hazardous Material Type:	Not reported
Last Updated:	2018-05-03T01:18:28.000
Chemical Name:	Waste 181- Other organic solid waste - Metal Plasma Dust
Common Name:	Waste Metal Plasma Spray Dust (D007)
Case Number:	Not reported
Record ID:	DEH2002-HUPFP-109623
Permit Status:	Permit Renewed
Active Permit:	Y
Child Record Id:	DEH2018-HWAST-0156121
Trade Secret:	N
Hazardous Material Type:	Not reported
Last Updated:	2018-05-03T01:18:28.000
Chemical Name:	Waste 181- Other Inorganic solid waste -Filters w/ metals
Common Name:	Waste Metal Plasma Spray Filters (D007)
Case Number:	Not reported
Record ID:	DEH2002-HUPFP-109623
Permit Status:	Permit Renewed
Active Permit:	Y
Child Record Id:	DEH2018-HWAST-0156122
Trade Secret:	N
Hazardous Material Type:	Not reported
Last Updated:	2018-05-03T01:18:28.000
Chemical Name:	Waste 352 - Other organic solids - Paint solids
Common Name:	Waste Paint solids and Debris (D007, D008, D035, F003, F005)
Case Number:	Not reported
Record ID:	DEH2002-HUPFP-109623
Permit Status:	Permit Renewed
Active Permit:	Y
Child Record Id:	DEH2018-HWAST-0156123
Trade Secret:	N
Hazardous Material Type:	Not reported

EDR ID Number Database(s) EPA ID Number

# **CHEMTRONICS INC (Continued)**

EMTRONICS INC (Continued)	
Last Updated:	2018-05-03T01:18:28.000
Chemical Name:	Waste 181- Other Inorganic solid waste - Water jet cutter sand RCRA
Common Name:	Waste Waterjet cutter sand w/ metal debris D007
Case Number:	Not reported
	·
Record ID:	DEH2002-HUPFP-109623
Permit Status:	Permit Renewed
Active Permit:	Y
Child Record Id:	DEH2018-HWAST-0156124
Trade Secret:	Ν
Hazardous Material Type:	Not reported
Last Updated:	2018-05-03T01:18:28.000
Chemical Name:	Waste 181- Other Inorganic solid waste- Waterjet sand NR
Common Name:	Waste Waterjet cutter sand, Non-RCRA
Case Number:	Not reported
Record ID:	DEH2002-HUPFP-109623
Permit Status:	Permit Renewed
Active Permit:	Y
Child Record Id:	DEH2018-HWAST-0156125
Trade Secret:	Ν
Hazardous Material Type:	Not reported
Last Updated:	2018-05-03T01:18:28.000
Chemical Name:	WASTE 541 PHOTOCHEM/PHOTOPROC WASTE
Common Name:	Waste X-ray Photoprocessing Film, Off-site recycling
Case Number:	Not reported
Record ID:	DEH2002-HUPFP-109623
Permit Status:	Permit Renewed
Active Permit:	Y
Child Record Id:	DEH2018-HWAST-0156126
Trade Secret:	N
Hazardous Material Type:	Not reported
Last Updated:	2018-05-03T01:18:28.000
Chemical Name:	Lead
Common Name:	Waste, Lead Tape/Foil
Case Number:	Not reported
Record ID:	DEH2002-HUPFP-109623
Permit Status:	Permit Renewed
Active Permit:	Y
Child Record Id:	DEH2018-HWAST-0156117
Trade Secret:	N
Hazardous Material Type:	Not reported
Last Updated:	2018-05-03T01:18:28.000
Chemical Name:	WASTE 792 -Liquids with pH <or= 2="" metals<="" td="" w=""></or=>
Common Name:	Waste Etchants, Acid, Inconel and Titanium: PBR, Unit1
Case Number:	Not reported
Record ID:	DEH2002-HUPFP-109623
Permit Status:	Permit Renewed
Active Permit:	Y
Child Record Id:	DEH2018-HWAST-0156118
Trade Secret:	N
Hazardous Material Type:	Not reported
Last Updated:	2018-05-03T01:18:28.000
Chemical Name:	Waste 181 - Other inorganic solid waste - Hardface Stripper Salts

Database(s)

EDR ID Number EPA ID Number

1000294639

#### **CHEMTRONICS INC (Continued)**

Common Name: Waste Hardface Stripper Tank Bottom Case Number: Not reported Record ID: DEH2002-HUPFP-109623 Permit Status: Permit Renewed Active Permit: DEH2018-HWAST-0156119 Child Record Id: Trade Secret: Ν Hazardous Material Type: Not reported Last Updated: 2018-05-03T01:18:28.000 Chemical Name: Waste 221 - Waste oil and water mix Common Name: Waste Machine Coolants and oily waters Case Number: Not reported DEH2002-HUPFP-109623 Record ID: Permit Status: Permit Renewed Active Permit: Y DEH2017-HCHEM-0153167 Child Record Id: Trade Secret: Ν Hazardous Material Type: Mixture Last Updated: 2018-04-03T00:47:13.000 Chemical Name: TRIM MICROSOL 585XT, MACHINE TOOL COOLANT Common Name: TRIM Microsol 585XT, Machine Tool Coolant (Concentrate) Case Number: Mixture Record ID: DEH2002-HUPFP-109623 Permit Status: Permit Renewed Active Permit: Υ DEH2017-HCHEM-0153183 Child Record Id: Trade Secret: Ν Hazardous Material Type: Pure Last Updated: 2018-04-03T00:47:13.000 Chemical Name: ISOPROPYL ALCOHOL, ANHYDROUS Common Name: Isopropyl Alcohol, Anhydrous Case Number: 67-63-0 Record ID: DEH2002-HUPFP-109623 Permit Status: Permit Renewed Active Permit: Υ DEH2017-HCHEM-0153184 Child Record Id: Trade Secret: Ν Hazardous Material Type: Mixture Last Updated: 2018-04-03T00:47:13.000 Chemical Name: Vacuum Oils (Petroleum Base) Vacuum Oils (Petroleum Base) Common Name: Case Number: Mixture DEH2002-HUPFP-109623 Record ID: Permit Status: Permit Renewed Active Permit: Υ Child Record Id: DEH2017-HCHEM-0153185 Trade Secret: Ν Hazardous Material Type: Mixture 2018-04-03T00:47:13.000 Last Updated: Chemical Name: CHROMIC ACID Common Name: Alodine 1200 (Chemical conversion coating) Case Number: mixture

Database(s)

EDR ID Number EPA ID Number

# **CHEMTRONICS INC (Continued)**

Record ID:	DEH2002-HUPFP-109623
Permit Status:	Permit Renewed
Active Permit:	Y
Child Record Id:	DEH2017-HCHEM-0153186
Trade Secret:	N
Hazardous Material Type:	Pure
Last Updated:	2018-04-03T00:47:13.000
Chemical Name:	ALMANDITE GARNET
Common Name:	Garnet Abrasive Sand
Case Number:	1302-62-1
Record ID:	DEH2002-HUPFP-109623
Permit Status:	Permit Renewed
Active Permit:	Y
Child Record Id:	DEH2017-HCHEM-0153190
Trade Secret:	N
Hazardous Material Type:	Pure
Last Updated:	2018-04-03T00:47:13.000
Chemical Name:	HYDROGEN GAS
Common Name:	Hydrogen Gas
Case Number:	1333-74-0
Record ID:	DEH2002-HUPFP-109623
Permit Status:	Permit Renewed
Active Permit:	Y
Child Record Id:	DEH2017-HCHEM-0153191
Trade Secret:	N
Hazardous Material Type:	Mixture
Last Updated:	2018-04-03T00:47:13.000
Chemical Name:	AC-824-ST-1A-0 Maskant (80% Oxsol 100)
Common Name:	AC-824-ST-1A-0 Maskant (80% Oxsol 100)
Case Number:	98-56-6
Record ID:	DEH2002-HUPFP-109623
Permit Status:	Permit Renewed
Active Permit:	Y
Child Record Id:	DEH2017-HCHEM-0153192
Trade Secret:	N
Hazardous Material Type:	Mixture
Last Updated:	2018-04-03T00:47:13.000
Chemical Name:	HYDROCHLORIC ACID 35% (MURIATIC ACID)
Common Name:	Hydrochloric Acid 35% (Muratic Acid)
Case Number:	7647-01-0
Record ID:	DEH2002-HUPFP-109623
Permit Status:	Permit Renewed
Active Permit:	Y
Child Record Id:	DEH2017-HCHEM-0153196
Trade Secret:	N
Hazardous Material Type:	Mixture
Last Updated:	2018-04-03T00:47:13.000
Chemical Name:	ZIRBLAST CERAMIC MEDIA (ZIRCON SILICON DIOXIDE)
Common Name:	Zirblast Ceramic Media (Zircon Silicon Dioxide)
Case Number:	Mixture
Record ID:	DEH2002-HUPFP-109623
Permit Status:	Permit Renewed

Database(s)

EDR ID Number EPA ID Number

# CHEMTRONICS INC (Continued)

Active Permit:	Y
Child Record Id:	DEH2017-HCHEM-0153198
Trade Secret:	N
Hazardous Material Type:	Pure
Last Updated:	2018-04-03T00:47:13.000
Chemical Name:	Toluene
Common Name:	Toluene
Case Number:	108-88-3
Record ID:	DEH2002-HUPFP-109623
Permit Status:	Permit Renewed
Active Permit:	Y
Child Record Id:	DEH2017-HCHEM-0153211
Trade Secret:	N
Hazardous Material Type:	Mixture
Last Updated:	2018-04-03T00:47:13.000
Chemical Name:	ARDOX 9814 FLUORESCENT DYE PENETRANT
Common Name:	Ardrox 9814 Fluorescent Dye Penetrant
Case Number:	MIXTURE
Case Number.	MIXTORE
Record ID:	DEH2002-HUPFP-109623
Permit Status:	Permit Renewed
Active Permit:	Y
Child Record Id:	DEH2017-HCHEM-0153218
Trade Secret:	Ν
Hazardous Material Type:	Mixture
Last Updated:	2018-04-03T00:47:13.000
Chemical Name:	DIESEL FUEL OIL
Common Name:	Diesel Fuel Oil
Case Number:	
Case Number.	68476-34-6
Record ID:	
	DEH2002-HUPFP-109623
Permit Status:	Permit Renewed
Active Permit:	Y
Child Record Id:	DEH2017-HCHEM-0153219
Trade Secret:	N
Hazardous Material Type:	Pure
Last Updated:	2018-04-03T00:47:13.000
Chemical Name:	D-LIMONENE 90%
Common Name:	Citrus Stripper / Cleaner
Case Number:	5989-27-5
	0000 21 0
Record ID:	DEH2002-HUPFP-109623
Permit Status:	Permit Renewed
Active Permit:	Υ
Child Record Id:	DEH2017-HCHEM-0153224
Trade Secret:	N
Hazardous Material Type:	Mixture
Last Updated:	2018-04-03T00:47:13.000
Chemical Name:	Rochelle Salt solution
Common Name:	Electrolytic Stripping Solutions
Common Name: Case Number:	Electrolytic Stripping Solutions 6381-59-5
Common Name: Case Number: Record ID:	Electrolytic Stripping Solutions 6381-59-5 DEH2002-HUPFP-109623
Common Name: Case Number: Record ID: Permit Status:	Electrolytic Stripping Solutions 6381-59-5 DEH2002-HUPFP-109623 Permit Renewed
Common Name: Case Number: Record ID: Permit Status: Active Permit:	Electrolytic Stripping Solutions 6381-59-5 DEH2002-HUPFP-109623 Permit Renewed Y
Common Name: Case Number: Record ID: Permit Status:	Electrolytic Stripping Solutions 6381-59-5 DEH2002-HUPFP-109623 Permit Renewed

Database(s)

EDR ID Number EPA ID Number

#### **CHEMTRONICS INC (Continued)**

Trade Secret: Ν Hazardous Material Type: Mixture Last Updated: 2018-04-03T00:47:13.000 Chemical Name: ACTIVOL 1357 (SURFACTANT) Common Name: Activol 1357 (Surfactant) Case Number: Mixture DEH2002-HUPFP-109623 Record ID: Permit Status: Permit Renewed Active Permit: Y DEH2017-HCHEM-0153166 Child Record Id: Trade Secret: Ν Hazardous Material Type: Mixture Last Updated: 2018-04-03T00:47:13.000 ARDOX 9881 EMULSIFIER Chemical Name: Ardrox 9881 Emulsifier Common Name: Case Number: Mixture DEH2002-HUPFP-109623 Record ID: Permit Renewed Permit Status: Active Permit: Y Child Record Id: DEH2017-HCHEM-0153168 Trade Secret: Ν Hazardous Material Type: Mixture 2018-04-03T00:47:13.000 Last Updated: Chemical Name: LPS GREASELESS LUBRICANTS Common Name: LPS Greaseless Lubricants Case Number: Mixture DEH2002-HUPFP-109623 Record ID: Permit Status: Permit Renewed Active Permit: γ Child Record Id: DEH2017-HCHEM-0153169 Trade Secret: Ν Hazardous Material Type: Mixture 2018-04-03T00:47:13.000 Last Updated: PHOTO-FIXER, DEVELOPER, CLEANER Chemical Name: Common Name: Photo-fixer, Developer, Cleaner Case Number: Mixture DEH2002-HUPFP-109623 Record ID: Permit Status: Permit Renewed Active Permit: Υ DEH2017-HCHEM-0153170 Child Record Id: Trade Secret: Ν Hazardous Material Type: Mixture Last Updated: 2018-04-03T00:47:13.000 Chemical Name: METEX M629 SALT Metex M629 Salt Common Name: Case Number: Mixture Record ID: DEH2002-HUPFP-109623 Permit Status: Permit Renewed Active Permit: Child Record Id: DEH2017-HCHEM-0153174 Trade Secret: Ν Hazardous Material Type: Pure

#### 1000294639

TC6133299.2s Page 380

Database(s)

EDR ID Number EPA ID Number

#### **CHEMTRONICS INC (Continued)**

Last Updated: 2018-04-03T00:47:13.000 Chemical Name: 1-Chloro-4-(Trifluoromethyl)-Benzene Oxsol 100 Common Name: Case Number: 98-56-6 Record ID: DEH2002-HUPFP-109623 Permit Status: Permit Renewed Active Permit: Υ Child Record Id: DEH2017-HCHEM-0153175 Trade Secret: Ν Hazardous Material Type: Mixture 2018-04-03T00:47:13.000 Last Updated: Chemical Name: HF 10% & NITRIC 40% Common Name: Acid Cleaning Solutions (Chem-brite) Case Number: Mixture DEH2002-HUPFP-109623 Record ID: Permit Status: Permit Renewed Active Permit: Υ DEH2017-HCHEM-0153176 Child Record Id: Trade Secret: Ν Hazardous Material Type: Pure Last Updated: 2018-04-03T00:47:13.000 Chemical Name: ALUMINUM OXIDE, BLAST GRIT Common Name: Aluminum Oxide, Blast Grit Case Number: 1344-28-1 Record ID: DEH2002-HUPFP-109623 Permit Status: Permit Renewed Active Permit: Υ Child Record Id: DEH2017-HCHEM-0153177 Trade Secret: Ν Hazardous Material Type: Mixture 2018-04-03T00:47:13.000 Last Updated: ENAMEL PAINTS Chemical Name: **Enamel Paints** Common Name: Case Number: Mixture Record ID: DEH2002-HUPFP-109623 Permit Status: Permit Renewed Active Permit: Υ Child Record Id: DEH2017-HCHEM-0153179 Trade Secret: Ν Hazardous Material Type: Pure 2018-04-03T00:47:13.000 Last Updated: FERRIC CHLORIDE Chemical Name: Common Name: Ferric Chloride Case Number: 7705-08-0 Record ID: DEH2002-HUPFP-109623 Permit Status: Permit Renewed Active Permit: DEH2017-HCHEM-0153180 Child Record Id: Trade Secret: Ν Hazardous Material Type: Mixture 2018-04-03T00:47:13.000 Last Updated: Chemical Name: 25% NaOH

Database(s)

EDR ID Number EPA ID Number

1000294639

#### **CHEMTRONICS INC (Continued)**

Common Name: Alkaline Cleaning Solutions n.o.s 1310-73-2 Case Number: Record ID: DEH2002-HUPFP-109623 Permit Status: Permit Renewed Active Permit: Y Child Record Id: DEH2017-HCHEM-0153181 Trade Secret: Ν Hazardous Material Type: Pure Last Updated: 2018-04-03T00:47:13.000 ACETYLENE GAS Chemical Name: Acetylene Gas Common Name: 74-86-2 Case Number: DEH2002-HUPFP-109623 Record ID: Permit Status: Permit Renewed Active Permit: Y DEH2017-HCHEM-0153182 Child Record Id: Trade Secret: Ν Hazardous Material Type: Mixture Last Updated: 2018-04-03T00:47:13.000 Chemical Name: Exxon Mobile Vactra Oils 1,2,3,4 Common Name: Exxon Mobile Vactra Oils 1,2,3,4 Case Number: MIXTURE Record ID: DEH2002-HUPFP-109623 Permit Status: Permit Renewed Active Permit: Υ DEH2017-HCHEM-0153187 Child Record Id: Trade Secret: Ν Hazardous Material Type: Mixture Last Updated: 2018-04-03T00:47:13.000 Chemical Name: 50/50 BLEND SOLVENT (TOLUENE 50% ALCOHOL 50%) Common Name: 50/50 Blend Solvent (Toluene 50% Alcohol 50%) Case Number: Mixture Record ID: DEH2002-HUPFP-109623 Permit Status: Permit Renewed Active Permit: Υ DEH2017-HCHEM-0153188 Child Record Id: Trade Secret: Ν Hazardous Material Type: Pure Last Updated: 2018-04-03T00:47:13.000 Chemical Name: Liquid Nitrogen, Bulk Liquid Nitrogen, Bulk Common Name: 7727-37-9 Case Number: DEH2002-HUPFP-109623 Record ID: Permit Status: Permit Renewed Active Permit: Υ Child Record Id: DEH2017-HCHEM-0153195 Trade Secret: Ν Hazardous Material Type: Mixture Last Updated: 2018-04-03T00:47:13.000 Chemical Name: 35% HCL, 15% NITRIC,1% HF, 1% CR, 1% NI Common Name: Etchants. Acid. Inconel Case Number: Mixture

Database(s)

EDR ID Number EPA ID Number

# **CHEMTRONICS INC (Continued)**

EMTRONICS INC (Continued)	
Record ID:	DEH2002-HUPFP-109623
Permit Status:	Permit Renewed
Active Permit:	Y
Child Record Id:	DEH2017-HCHEM-0153197
Trade Secret:	N
Hazardous Material Type:	Pure
Last Updated:	2018-04-03T00:47:13.000
Chemical Name:	PROPANE
Common Name:	Propane
Case Number:	74-98-6
Record ID:	DEH2002-HUPFP-109623
Permit Status:	Permit Renewed
Active Permit:	Y
Child Record Id:	DEH2017-HCHEM-0153200
Trade Secret:	N
Hazardous Material Type:	Pure
Last Updated:	2018-04-03T00:47:13.000
Chemical Name:	NITRIC ACID 67%
Common Name:	Nitric Acid 67%
Case Number:	7697-37-2
Record ID:	DEH2002-HUPFP-109623
Permit Status:	Permit Renewed
Active Permit:	Y
Child Record Id:	DEH2017-HCHEM-0153201
Trade Secret:	N
Hazardous Material Type:	Pure
Last Updated:	2018-04-03T00:47:13.000
Chemical Name:	Liquid Oxygen, Bulk
Common Name:	Liquid Oxygen, Bulk
Case Number:	7782-44-7
Record ID:	DEH2002-HUPFP-109623
Permit Status:	Permit Renewed
Active Permit:	Y
Child Record Id:	DEH2017-HCHEM-0153202
Trade Secret:	N
Hazardous Material Type:	Mixture
Last Updated:	2018-04-03T00:47:13.000
Chemical Name:	BONDERITE C-AK VITKL AERO - aka Turco Vitro Klene
Common Name:	Vitro-klene
Case Number:	Mixture
Record ID:	DEH2002-HUPFP-109623
Permit Status:	Permit Renewed
Active Permit:	Y
Child Record Id:	DEH2017-HCHEM-0153203
Trade Secret:	N
Hazardous Material Type:	Pure
Last Updated:	2018-04-03T00:47:13.000
Chemical Name:	ARGON GAS, CYLINDER
Common Name:	Argon gas, cylinder
Case Number:	7440-37-1
Record ID:	DEH2002-HUPFP-109623
Permit Status:	Permit Renewed

Database(s)

EDR ID Number EPA ID Number

#### **CHEMTRONICS INC (Continued)**

Active Permit: Y DEH2017-HCHEM-0153209 Child Record Id: Trade Secret: Ν Hazardous Material Type: Mixture 2018-04-03T00:47:13.000 Last Updated: Chemical Name: ACRYLIC PAINTS- WATER BASED Acrylic paints - water based Common Name: MIXTURE Case Number: Record ID: DEH2002-HUPFP-109623 Permit Status: Permit Renewed Active Permit: Y Child Record Id: DEH2017-HCHEM-0153210 Trade Secret: Ν Hazardous Material Type: Mixture 2018-04-03T00:47:13.000 Last Updated: Chemical Name: ETHYLENE GLYCOL Common Name: Antifreeze Case Number: 107-21-1 Record ID: DEH2002-HUPFP-109623 Permit Status: Permit Renewed Active Permit: Υ Child Record Id: DEH2017-HCHEM-0153212 Trade Secret: Ν Hazardous Material Type: Pure 2018-04-03T00:47:13.000 Last Updated: Chemical Name: HYDROTEX AIR COMPRESSOR OIL Common Name: Hydrotex Air Compressor Oil 64742-65-0 Case Number: Record ID: DEH2002-HUPFP-109623 Permit Status: Permit Renewed Active Permit: DEH2017-HCHEM-0153213 Child Record Id: Trade Secret: Ν Hazardous Material Type: Mixture Last Updated: 2018-04-03T00:47:13.000 Heavy Petroleum Lubricating Oils, Various Chemical Name: Common Name: Heavy Petroleoum Lubricating Oils, Various Case Number: Mixture Record ID: DEH2002-HUPFP-109623 Permit Status: Permit Renewed Active Permit: Υ DEH2017-HCHEM-0153214 Child Record Id: Trade Secret: Ν Hazardous Material Type: Pure 2018-04-03T00:47:13.000 Last Updated: Chemical Name: **ROCHELLE SALTS** Rochelle salts Common Name: Case Number: 6381-59-5 Record ID: DEH2002-HUPFP-109623 Permit Status: Permit Renewed Active Permit: Υ Child Record Id: DEH2017-HCHEM-0153215

Database(s)

EDR ID Number EPA ID Number

# CHEMT

MTRONICS INC (Continued)	
Trade Secret:	N
Hazardous Material Type:	Mixture
Last Updated:	2018-04-03T00:47:13.000
Chemical Name:	Sodium Hydroxide Solution 50%
Common Name:	Caustic Soda Solution 50%
Case Number:	1310-73-2
Record ID:	DEH2002-HUPFP-109623
Permit Status:	Permit Renewed
Active Permit:	Y
Child Record Id:	DEH2017-HCHEM-0153216
Trade Secret:	N
Hazardous Material Type:	Mixture
Last Updated:	2018-04-03T00:47:13.000
Chemical Name:	ARDROX 9704 FLUORESCENT DYE PENETRANT
Common Name:	Ardrox 9704 Fluorescent Dye Penetrant
Case Number:	MIXTURE
Record ID:	DEH2002-HUPFP-109623
Permit Status:	Permit Renewed
Active Permit:	Y
Child Record Id:	DEH2017-HCHEM-0153217
Trade Secret:	N
Hazardous Material Type:	Mixture
Last Updated:	2018-04-03T00:47:13.000
Chemical Name:	HONING OIL
Common Name:	Honing Oil
Case Number:	mixture
Record ID:	DEH2002-HUPFP-109623
Permit Status:	Permit Renewed
Active Permit:	Y
Child Record Id:	DEH2017-HCHEM-0153220
Trade Secret:	N
Hazardous Material Type:	Mixture
Last Updated:	2018-04-03T00:47:13.000
Chemical Name:	Aerospace Primers w/ Chromium
Common Name:	Aerospace Primers w/ Chromium
Case Number:	Mixture
Record ID:	DEH2002-HUPFP-109623
Permit Status:	Permit Renewed
Active Permit:	Y
Child Record Id:	DEH2017-HCHEM-0153221
Trade Secret:	N
Hazardous Material Type:	Mixture
Last Updated:	2018-04-03T00:47:13.000
Chemical Name:	Sodium Hydroxide solution
Common Name:	Alkaline Cleaning Solutions n.o.s (small tanks)
Case Number:	Mixture
Record ID:	DEH2002-HUPFP-109623
Permit Status:	Permit Renewed
Active Permit:	Y
Child Record Id:	DEH2017-HCHEM-0153222
Trade Secret:	N
Hazardous Material Type:	Mixture

Database(s)

EDR ID Number EPA ID Number

#### **CHEMTRONICS INC (Continued)**

Last Updated: 2018-04-03T00:47:13.000 Acid Solution Chemical Name: Common Name: Acid Cleaning Solutions (small Tanks) Case Number: Mixture DEH2002-HUPFP-109623 Record ID: Permit Status: Permit Renewed Active Permit: Υ Child Record Id: DEH2017-HCHEM-0153223 Trade Secret: Ν Hazardous Material Type: Pure 2018-04-03T00:47:13.000 Last Updated: Chemical Name: 15 - 30% Hydrochloric Acid Common Name: Acid Pickle Solution Case Number: 7647-01-0 Record ID: DEH2002-HUPFP-109623 Permit Status: Permit Renewed Active Permit: DEH2017-HCHEM-0153225 Child Record Id: Trade Secret: Ν Hazardous Material Type: Pure Last Updated: 2018-04-03T00:47:13.000 Chemical Name: HYDROFLUORIC ACID 49% Common Name: Hydrofluoric Acid 49% Case Number: 7664-39-3 Record ID: DEH2002-HUPFP-109623 Permit Status: Permit Renewed Active Permit: Υ Child Record Id: DEH2017-HWAST-0131448 Trade Secret: Ν Hazardous Material Type: Not reported Last Updated: 2018-04-03T00:47:15.000 WASTE 541 PHOTOCHEM/PHOTOPROC WASTE Chemical Name: Waste X-ray Photoprocessing Film, Off-site recycling Common Name: Case Number: Not reported DEH2002-HUPFP-109623 Record ID: Permit Status: Permit Renewed Active Permit: Υ Child Record Id: DEH2017-HWAST-0131452 Trade Secret: Ν Hazardous Material Type: Not reported Last Updated: 2018-04-03T00:47:15.000 Waste 181- Other Inorganic solid waste - Filter cake Chemical Name: Common Name: Mixed Filter cake (F006) Case Number: Not reported Record ID: DEH2002-HUPFP-109623 Permit Status: Permit Renewed Active Permit: DEH2017-HWAST-0131453 Child Record Id: Trade Secret: N Hazardous Material Type: Not reported 2018-04-03T00:47:15.000 Last Updated: Chemical Name: Waste 135 - Unspecified Aqueous Solution

Database(s)

EDR ID Number EPA ID Number

1000294639

### **CHEMTRONICS INC (Continued)**

Common Name: Aqueous Parts Washer solution Not reported Case Number: Record ID: DEH2002-HUPFP-109623 Permit Status: Permit Renewed Active Permit: DEH2017-HWAST-0131454 Child Record Id: Trade Secret: Ν Hazardous Material Type: Not reported Last Updated: 2018-04-03T00:47:15.000 WASTE 792 LIQUIDS W/PH <OR= 2 W/METALS Chemical Name: Waste Etchants, Acid, Inconel and Titanium: PBR, Unit1 Common Name: Case Number: Not reported DEH2002-HUPFP-109623 Record ID: Permit Status: Permit Renewed Active Permit: Y DEH2017-HWAST-0131455 Child Record Id: Trade Secret: Ν Hazardous Material Type: Not reported Last Updated: 2018-04-03T00:47:15.000 Chemical Name: Waste 181- Other Inorganic solid waste - Acid Debris Common Name: Absorbants and Debris w/ Acid (Non-RCRA) Case Number: Not reported Record ID: DEH2002-HUPFP-109623 Permit Status: Permit Renewed Active Permit: Υ DEH2017-HWAST-0131456 Child Record Id: Trade Secret: Ν Hazardous Material Type: Not reported Last Updated: 2018-04-03T00:47:15.000 Chemical Name: WASTE 792 LIQUIDS W/PH <OR= 2 W/METALS Common Name: Acid and Alkaline Rinses: PBR, UNIT 1 (D002, D007) Case Number: Not reported Record ID: DEH2002-HUPFP-109623 Permit Status: Permit Renewed Active Permit: Υ DEH2017-HWAST-0131457 Child Record Id: Trade Secret: Ν Hazardous Material Type: Not reported Last Updated: 2018-04-03T00:47:15.000 Waste 131 - Waste aqueous soln /w reactive anion Chemical Name: Metal Plasma Dust w/Water (D007) Common Name: Case Number: Not reported DEH2002-HUPFP-109623 Record ID: Permit Status: Permit Renewed Active Permit: Child Record Id: DEH2017-HWAST-0131458 Trade Secret: Ν Hazardous Material Type: Not reported 2018-04-03T00:47:15.000 Last Updated: Chemical Name: Waste 331 - Off Spec, Aged or Surplus Organics Common Name: Lab Pack - Silicones and Resins Case Number: Not reported

TC6133299.2s Page 387

Database(s)

EDR ID Number EPA ID Number

### CHEMTRONICS INC (Continued)

1000294639

Record ID: DEH2002-HUPFP-109623 Permit Status: Permit Renewed Active Permit: Y Child Record Id: DEH2017-HWAST-0131459 Trade Secret: Ν Hazardous Material Type: Not reported 2018-04-03T00:47:15.000 Last Updated: Waste 141 - Off-spec, aged, surpl inorganics - Dye Solids Chemical Name: Ardrox Penetrant Dye Solids Common Name: Case Number: Not reported DEH2002-HUPFP-109623 Record ID: Permit Status: Permit Renewed Active Permit: Child Record Id: DEH2017-HWAST-0131460 Trade Secret: N Hazardous Material Type: Not reported Last Updated: 2018-04-03T00:47:15.000 Chemical Name: Waste 221 - Waste oil and water mix Common Name: Waste Machine Coolants and oily waters Case Number: Not reported Record ID: DEH2002-HUPFP-109623 Permit Status: Permit Renewed Active Permit: Y DEH2017-HWAST-0131461 Child Record Id: Trade Secret: N Hazardous Material Type: Not reported 2018-04-03T00:47:15.000 Last Updated: Chemical Name: Soda-Lime Glass Common Name: **Glass Impact Beads** Case Number: Not reported DEH2002-HUPFP-109623 Record ID: Permit Renewed Permit Status: Active Permit: Y Child Record Id: DEH2017-HWAST-0131462 Trade Secret: Ν Hazardous Material Type: Not reported Last Updated: 2018-04-03T00:47:15.000 Chemical Name: Waste 181- Other Inorganic solid waste - Sand & Dust Common Name: Waste Dusts and Sands w/ Metals, D007 Case Number: Not reported Record ID: DEH2002-HUPFP-109623 Permit Status: Permit Renewed Active Permit: Υ Child Record Id: DEH2017-HWAST-0131463 Trade Secret: Ν Hazardous Material Type: Not reported 2018-04-03T00:47:15.000 Last Updated: Chemical Name: Waste 331 - Off Spec, Aged or Surplus Organics - Aerosols Common Name: Waste Aerosols Case Number: Not reported Record ID: DEH2002-HUPFP-109623 Permit Status: Permit Renewed

Y

Ν

Y

Ν

Υ

Ν

Not reported

Not reported

Not reported

Not reported

Not reported

Not reported

Database(s)

EDR ID Number **EPA ID Number** 

#### **CHEMTRONICS INC (Continued)**

Hazardous Material Type:

Active Permit:

Last Updated:

Record ID:

Permit Status:

Active Permit:

Trade Secret:

Last Updated:

Chemical Name:

Common Name:

Case Number:

Permit Status:

Active Permit:

Trade Secret:

Last Updated:

Chemical Name:

Common Name:

Case Number:

Permit Status:

Active Permit:

Last Updated:

Case Number:

Permit Status:

Active Permit:

Last Updated:

Chemical Name:

Common Name:

Case Number:

Permit Status:

Active Permit:

Child Record Id:

Record ID:

Child Record Id: Trade Secret:

Hazardous Material Type:

Record ID:

Chemical Name: Common Name:

Child Record Id: Trade Secret:

Hazardous Material Type:

Record ID:

Child Record Id:

Hazardous Material Type:

Record ID:

Child Record Id:

Hazardous Material Type:

Chemical Name:

Common Name: Case Number:

Child Record Id: Trade Secret:

DEH2017-HWAST-0131464 2018-04-03T00:47:15.000 Waste 331 - Off Spec, Aged or Surplus Organics - Liq Paint Paint Waste (D001, D007, F003, F005) DEH2002-HUPFP-109623 Permit Renewed DEH2017-HWAST-0131465 2018-04-03T00:47:15.000 Waste 352 - Other organic solids - Paint solids Waste Paint solids and Debris (D007, D008, D035, F003, F005) DEH2002-HUPFP-109623 Permit Renewed DEH2017-HWAST-0131466 2018-04-03T00:47:15.000 WASTE 791 LIQUIDS WITH PH <OR= 2 Acid and Alkaline Rinses - Unit 3, CA, Bldg 6 DEH2002-HUPFP-109623

Permit Renewed DEH2017-HWAST-0131467 Ν Not reported 2018-04-03T00:47:15.000 WASTE 902 INFECTIOUS WASTE, SHARPS Onsite Medical Care, Sharps, M. 1 BACK Not reported

DEH2002-HUPFP-109623 Permit Renewed Υ DEH2017-HWAST-0131468 Ν Not reported 2018-04-03T00:47:15.000 Waste 181- Other Inorganic solid waste -Filters w/ metals Waste Metal Plasma Spray Filters (D007) Not reported

DEH2002-HUPFP-109623 Permit Renewed Υ DEH2017-HWAST-0131469

Database(s)

EDR ID Number EPA ID Number

# CHEMTRONICS INC (Continued)

MTRONICS INC (Continued)	
Trade Secret:	N
Hazardous Material Type:	Not reported
Last Updated:	2018-04-03T00:47:15.000
Chemical Name:	Waste 181- Other Inorganic Solid Waste - Oily Absorb
Common Name:	Contaminated absorbant and debris with oil
Case Number:	Not reported
Record ID:	DEH2002-HUPFP-109623
Permit Status:	Permit Renewed
Active Permit:	Y
Child Record Id:	DEH2017-HWAST-0131470
Trade Secret:	N
Hazardous Material Type:	Not reported
Last Updated:	2018-04-03T00:47:15.000
Chemical Name:	Waste 331 - Off Spec, Aged or Surplus Organics - Citrus Cleaner
Common Name:	Waste Citrus cleaner
Case Number:	Not reported
Record ID:	DEH2002-HUPFP-109623
Permit Status:	Permit Renewed
Active Permit:	Y
Child Record Id:	DEH2017-HWAST-0131471
Trade Secret:	N
Hazardous Material Type:	Not reported
Last Updated:	2018-04-03T00:47:15.000
Chemical Name:	Waste 181- Other organic solid waste - Metal Plasma Dust
Common Name:	Waste Metal Plasma Spray Dust (D007)
Case Number:	Not reported
Record ID:	DEH2002-HUPFP-109623
Permit Status:	Permit Renewed
Active Permit:	Y
Child Record Id:	DEH2017-HWAST-0131472
Trade Secret:	N
Hazardous Material Type:	Not reported
Last Updated:	2018-04-03T00:47:15.000
Chemical Name:	Waste 181- Other Inorganic solid waste
Common Name:	Waste Waterjet cutter sand w/ metal debris D007
Case Number:	Not reported
Record ID:	DEH2002-HUPFP-109623
Permit Status:	Permit Renewed
Active Permit:	Y
Child Record Id:	DEH2017-HWAST-0131473
Trade Secret:	N
Hazardous Material Type:	Not reported
Last Updated:	2018-04-03T00:47:15.000
Chemical Name:	Waste 181- Other Inorganic solid waste- Waterjet sand NR
Common Name:	Waste Waterjet cutter sand, Non-RCRA
Case Number:	Not reported
Record ID:	DEH2002-HUPFP-109623
Permit Status:	Permit Renewed
Active Permit:	Y
Child Record Id:	DEH2017-HWAST-0131474
Trade Secret:	N
Hazardous Material Type:	Not reported

EDR ID Number

Database(s)

EPA ID Number

# **CHEMTRONICS INC (Continued)**

Last Updated:	2018-04-03T00:47:15.000
Chemical Name:	Waste 181- Other Inorganic solid waste - Steel Shot
Common Name:	Steel Shot, spent (Non-RCRA)
Case Number:	
Case Number.	Not reported
Record ID:	DEH2002-HUPFP-109623
Permit Status:	Permit Renewed
Active Permit:	
Child Record Id:	DEH2017-HWAST-0131475
Trade Secret:	Ν
Hazardous Material Type:	Not reported
Last Updated:	2018-04-03T00:47:15.000
Chemical Name:	Waste 181- Other Inorganic solid waste - Blast Media
Common Name:	Blast Media (Non-RCRA)
Case Number:	Not reported
Record ID:	DEH2002-HUPFP-109623
Permit Status:	Permit Renewed
Active Permit:	Y
Child Record Id:	DEH2017-HWAST-0131477
Trade Secret:	Ν
Hazardous Material Type:	Not reported
Last Updated:	2018-04-03T00:47:15.000
Chemical Name:	Waste 132 Aqueous Solution w/ Metals - Chrome Water (Alodine Soln)
Common Name:	Alodine Rinse Water
Case Number:	
Case Number.	Not reported
Record ID:	DEH2002-HUPFP-109623
Permit Status:	Permit Renewed
Active Permit:	Y
Child Record Id:	DEH2017-HWAST-0131478
Trade Secret:	N
Hazardous Material Type:	Not reported
Last Updated:	2018-04-03T00:47:15.000
Chemical Name:	Waste 181 - Other inorganic solid waste - Hardface Stripper Salts
Common Name:	Hardface Stripper Tank Bottom Waste
Case Number:	Not reported
Record ID:	DEH2002-HUPFP-109623
Permit Status:	Permit Renewed
Active Permit:	Y
	•
Child Record Id:	DEH2017-HWAST-0131479
Trade Secret:	N National states
Hazardous Material Type:	Not reported
Last Updated:	2018-04-03T00:47:15.000
Chemical Name:	Waste 171 - Metal Sludge - Grinding Booth Sludge
Common Name:	Grinding Booth Sludge
Case Number:	Not reported
Record ID:	DEH2002-HUPFP-109623
Permit Status:	Permit Renewed
Active Permit:	
Child Record Id:	DEH2017-HCHEM-0153204
Trade Secret:	N
Hazardous Material Type:	Mixture
Last Updated:	2018-04-03T00:47:13.000
Chemical Name:	OIL - BASE

Database(s)

EDR ID Number EPA ID Number

### **CHEMTRONICS INC (Continued)**

Croda Fluid Preservative oil Common Name: Case Number: Mixture Record ID: DEH2002-HUPFP-109623 Permit Status: Permit Renewed Active Permit: Y DEH2017-HCHEM-0153205 Child Record Id: Trade Secret: Ν Hazardous Material Type: Pure Last Updated: 2018-04-03T00:47:13.000 Chemical Name: SODIUM CARBONATE (SODA ASH) Sodium Carbonate (SODA ASH) Common Name: Case Number: 497-19-8 DEH2002-HUPFP-109623 Record ID: Permit Status: Permit Renewed Active Permit: Y DEH2017-HCHEM-0153206 Child Record Id: Trade Secret: Ν Hazardous Material Type: Pure Last Updated: 2018-04-03T00:47:13.000 Chemical Name: CARBON DIOXIDE CYLINDER Common Name: Carbon Dioxide Cylinder Case Number: 124-38-9 Record ID: DEH2002-HUPFP-109623 Permit Status: Permit Renewed Active Permit: Υ DEH2017-HCHEM-0153207 Child Record Id: Trade Secret: Ν Hazardous Material Type: Mixture Last Updated: 2018-04-03T00:47:13.000 Chemical Name: EXXON MOBILE DTE LUBRICATION OILS Common Name: Exxon Mobile DTE Lubrication Oils MXTURE Case Number: Record ID: DEH2002-HUPFP-109623 Permit Status: Permit Renewed Active Permit: Υ DEH2017-HCHEM-0153194 Child Record Id: Trade Secret: Ν Hazardous Material Type: Pure Last Updated: 2018-04-03T00:47:13.000 Chemical Name: HELIUM GAS-BULK Helium Gas- Bulk Common Name: Case Number: 7727-37-9 DEH2002-HUPFP-109623 Record ID: Permit Status: Permit Renewed Active Permit: Υ Child Record Id: DEH2019-HCHEM-0210273 Trade Secret: Ν Hazardous Material Type: Mixture Last Updated: 2020-01-30T02:12:23.000 Chemical Name: Aerospace Primers w/ Chromium Common Name: Aerospace Primers w/ Chromium Case Number: Mixture

Database(s)

EDR ID Number EPA ID Number

# **CHEMTRONICS INC (Continued)**

#### d)

EMIRONICS INC (Continued)	
Record ID:	DEH2002-HUPFP-109623
Permit Status:	Permit Renewed
Active Permit:	Y
Child Record Id:	DEH2019-HCHEM-0210274
Trade Secret:	N
Hazardous Material Type:	Mixture
Last Updated:	2020-01-30T02:12:23.000
Chemical Name:	25% NaOH
Common Name:	Alkaline Cleaning Solutions n.o.s
Case Number:	1310-73-2
Case Number.	1310-73-2
Record ID:	DEH2002-HUPFP-109623
Permit Status:	Permit Renewed
Active Permit:	Y
Child Record Id:	ь DEH2019-HCHEM-0210283
Trade Secret:	N
Hazardous Material Type:	Pure
Last Updated:	2020-01-30T02:12:23.000
Chemical Name:	ARGON GAS, CYLINDER
Common Name:	Argon gas, cylinder
Case Number:	7440-37-1
Record ID:	DEH2002-HUPFP-109623
Permit Status:	Permit Renewed
Active Permit:	Y
Child Record Id:	DEH2019-HCHEM-0210322
Trade Secret:	N
Hazardous Material Type:	Pure
Last Updated:	2020-01-30T02:12:23.000
Chemical Name:	Tartaric Acid
Common Name:	Tartaric Acid
Case Number:	87-69-4
Case Number.	07-03-4
Record ID:	DEH2002-HUPFP-109623
Permit Status:	Permit Renewed
Active Permit:	Y
Child Record Id:	DEH2019-HCHEM-0210323
Trade Secret:	Ν
Hazardous Material Type:	Pure
Last Updated:	2020-01-30T02:12:23.000
Chemical Name:	Toluene
Common Name:	Toluene
Case Number:	108-88-3
Record ID:	DEH2002-HUPFP-109623
Permit Status:	Permit Renewed
Active Permit:	Y
Child Record Id:	DEH2019-HCHEM-0210324
Trade Secret:	Ν
Hazardous Material Type:	Mixture
Last Updated:	2020-01-30T02:12:23.000
Chemical Name:	TRIM MICROSOL 585XT, MACHINE TOOL COOLANT
Common Name:	TRIM Microsol 585XT, Machine Tool Coolant (Concentrate)
Case Number:	Mixture
Record ID:	
Record ID: Permit Status:	DEH2002-HUPFP-109623 Permit Renewed

Database(s)

EDR ID Number EPA ID Number

# CHEMTRONICS INC (Continued)

EMIRONICS INC (Continued)	
Active Permit:	Y
Child Record Id:	DEH2019-HCHEM-0210325
Trade Secret:	N
Hazardous Material Type:	Mixture
Last Updated:	2020-01-30T02:12:23.000
Chemical Name:	Bonderite C-IC SmutgoNC akaTURCO LIQUID SMUT-GO
Common Name:	Turco Liquid Smut-Go
Case Number:	Mixture
Record ID:	DEH2002-HUPFP-109623
Permit Status:	Permit Renewed
Active Permit:	Y
Child Record Id:	DEH2019-HCHEM-0210329
Trade Secret:	N
Hazardous Material Type:	Mixture
Last Updated:	2020-01-30T02:12:23.000
Chemical Name:	Xylene
Common Name:	Xylene
Case Number:	1330-20-7
Record ID:	DEH2002-HUPFP-109623
Permit Status:	Permit Renewed
Active Permit:	Y
Child Record Id:	DEH2019-HWAST-0182649
Trade Secret:	N
Hazardous Material Type:	Not reported
Last Updated:	2020-01-30T02:12:33.000
Chemical Name:	Waste 222 - Oil/water Separation Sludge
Common Name:	Oily Sludge
Case Number:	Not reported
Record ID:	DEH2002-HUPFP-109623
Permit Status:	Permit Renewed
Active Permit:	Y
Child Record Id:	DEH2019-HWAST-0182650
Trade Secret:	N
Hazardous Material Type:	Not reported
Last Updated:	2020-01-30T02:12:33.000
Chemical Name:	Waste 181- Other Inorganic solid waste - Paint Filters
Common Name:	Paint Booth Filters (D007, D008)
Case Number:	Not reported
Record ID:	DEH2002-HUPFP-109623
Permit Status:	Permit Renewed
Active Permit:	Y
Child Record Id:	DEH2019-HWAST-0182651
Trade Secret:	N
Hazardous Material Type:	Not reported
Last Updated:	2020-01-30T02:12:33.000
Chemical Name:	Waste 331 - Off Spec, Aged or Surplus Organics - Liq Paint
Common Name:	Paint Waste (D001, D007, F003, F005)
Case Number:	Not reported
Record ID:	DEH2002-HUPFP-109623
Permit Status:	Permit Renewed
Active Permit:	Y
Child Record Id:	DEH2019-HWAST-0182652

Database(s)

EDR ID Number EPA ID Number

# CHEMTRONICS INC (Continued)

MTRONICS INC (Continued)	
Trade Secret:	N
Hazardous Material Type:	Not reported
Last Updated:	2020-01-30T02:12:33.000
Chemical Name:	Waste 181- Other Inorganic solid waste - Steel Shot
Common Name:	Steel Shot, spent (Non-RCRA)
Case Number:	Not reported
Record ID:	DEH2002-HUPFP-109623
Permit Status:	Permit Renewed
Active Permit:	Y
Child Record Id:	DEH2019-HWAST-0182656
Trade Secret:	N
Hazardous Material Type:	Not reported
Last Updated:	2020-01-30T02:12:33.000
Chemical Name:	WASTE 792 -Liquids with pH <or= 2="" metals<="" td="" w=""></or=>
Common Name:	Waste Etchants, Acid, Inconel and Titanium: PBR, Unit1
Case Number:	Not reported
Record ID:	DEH2002-HUPFP-109623
Permit Status:	Permit Renewed
Active Permit:	Y
Child Record Id:	DEH2019-HCHEM-0210266
Trade Secret:	N
Hazardous Material Type:	Mixture
Last Updated:	2020-01-30T02:12:23.000
Chemical Name:	AC-824-ST-1A-0 Maskant (80% Oxsol 100)
Common Name:	AC-824-ST-1A-0 Maskant (80% Oxsol 100)
Case Number:	98-56-6
Record ID:	DEH2002-HUPFP-109623
Permit Status:	Permit Renewed
Active Permit:	Y
Child Record Id:	DEH2019-HCHEM-0210267
Trade Secret:	N
Hazardous Material Type:	Pure
Last Updated:	2020-01-30T02:12:23.000
Chemical Name:	ACETYLENE GAS
Common Name:	Acetylene Gas
Case Number:	74-86-2
Record ID:	DEH2002-HUPFP-109623
Permit Status:	Permit Renewed
Active Permit:	Y
Child Record Id:	DEH2019-HCHEM-0210268
Trade Secret:	N
Hazardous Material Type:	Mixture
Last Updated:	2020-01-30T02:12:23.000
Chemical Name:	HF 10% & NITRIC 40%
Common Name:	Acid Cleaning Solutions (Chem-brite)
Case Number:	Mixture
Record ID:	DEH2002-HUPFP-109623
Permit Status:	Permit Renewed
Active Permit:	Y
Child Record Id:	DEH2019-HCHEM-0210269
Trade Secret:	N
Hazardous Material Type:	Mixture

Database(s)

EDR ID Number EPA ID Number

#### **CHEMTRONICS INC (Continued)**

Last Updated: 2020-01-30T02:12:23.000 Acid Solution Chemical Name: Common Name: Acid Cleaning Solutions (small Tanks) Case Number: Mixture DEH2002-HUPFP-109623 Record ID: Permit Status: Permit Renewed Active Permit: Υ Child Record Id: DEH2019-HCHEM-0210270 Trade Secret: Ν Hazardous Material Type: Mixture 2020-01-30T02:12:23.000 Last Updated: Chemical Name: 15 - 30% Hydrochloric Acid Common Name: Acid Pickle Solution Case Number: 7647-01-0 Record ID: DEH2002-HUPFP-109623 Permit Status: Permit Renewed Active Permit: Υ DEH2019-HCHEM-0210271 Child Record Id: Trade Secret: Ν Hazardous Material Type: Mixture Last Updated: 2020-01-30T02:12:23.000 Chemical Name: ACRYLIC PAINTS- WATER BASED Acrylic paints - water based Common Name: Case Number: Mixture Record ID: DEH2002-HUPFP-109623 Permit Status: Permit Renewed Active Permit: Υ Child Record Id: DEH2019-HCHEM-0210272 Trade Secret: Ν Hazardous Material Type: Mixture Last Updated: 2020-01-30T02:12:23.000 ACTIVOL 1357 (SURFACTANT) Chemical Name: Activol 1357 (Surfactant) Common Name: Case Number: Mixture DEH2002-HUPFP-109623 Record ID: Permit Status: Permit Renewed Active Permit: Υ Child Record Id: DEH2019-HCHEM-0210275 Trade Secret: Ν Hazardous Material Type: Mixture 2020-01-30T02:12:23.000 Last Updated: Chemical Name: Sodium Hydroxide solution Common Name: Alkaline Cleaning Solutions n.o.s (small tanks) Case Number: Mixture Record ID: DEH2002-HUPFP-109623 Permit Status: Permit Renewed Active Permit: DEH2019-HCHEM-0210276 Child Record Id: Trade Secret: Ν Hazardous Material Type: Mixture 2020-01-30T02:12:23.000 Last Updated: Chemical Name: Almco 2260D Finishing Compound (surfactant)

Database(s)

EDR ID Number **EPA ID Number** 

### **CHEMTRONICS INC (Continued)**

Record ID:

Record ID:

Record ID:

Record ID:

Record ID:

Common Name: Almco 2260D Finishing Compound (surfactant) Case Number: Mixture DEH2002-HUPFP-109623 Permit Status: Permit Renewed Active Permit: DEH2019-HCHEM-0210277 Child Record Id: Trade Secret: Ν Hazardous Material Type: Mixture Last Updated: 2020-01-30T02:12:23.000 Chemical Name: CHROMIC ACID Alodine 1200 (Chemical conversion coating) Common Name: Case Number: mixture DEH2002-HUPFP-109623 Permit Status: Permit Renewed Active Permit: Y DEH2019-HCHEM-0210279 Child Record Id: Trade Secret: Ν Hazardous Material Type: Mixture Last Updated: 2020-01-30T02:12:23.000 Chemical Name: ETHYLENE GLYCOL Common Name: Antifreeze Case Number: 107-21-1 DEH2002-HUPFP-109623 Permit Status: Permit Renewed Active Permit: Y DEH2019-HCHEM-0210280 Child Record Id: Trade Secret: Ν Hazardous Material Type: Mixture Last Updated: 2020-01-30T02:12:23.000 Chemical Name: ARDROX 9704 FLUORESCENT DYE PENETRANT Common Name: Ardrox 9704 Fluorescent Dye Penetrant Case Number: Mixture DEH2002-HUPFP-109623 Permit Status: Permit Renewed Active Permit: Υ DEH2019-HCHEM-0210281 Child Record Id: Trade Secret: Ν Hazardous Material Type: Mixture Last Updated: 2020-01-30T02:12:23.000 ARDOX 9814 FLUORESCENT DYE PENETRANT Chemical Name: Common Name: Ardrox 9814 Fluorescent Dye Penetrant Case Number: Mixture DEH2002-HUPFP-109623 Permit Status: Permit Renewed Active Permit: Υ Child Record Id: DEH2019-HCHEM-0210282 Trade Secret: Ν Hazardous Material Type: Mixture 2020-01-30T02:12:23.000 Last Updated: ARDOX 9881 EMULSIFIER Chemical Name: Common Name: Ardrox 9881 Emulsifier Case Number: Mixture

Database(s)

EDR ID Number EPA ID Number

# **CHEMTRONICS INC (Continued)**

INTRONICS INC (Continued)	
Record ID: Permit Status: Active Permit: Child Record Id:	DEH2002-HUPFP-109623 Permit Renewed Y DEH2019-HCHEM-0210285
Trade Secret:	Ν
Hazardous Material Type: Last Updated:	Mixture 2020-01-30T02:12:23.000
Chemical Name: Common Name:	Sodium Hydroxide Solution 50% Caustic Soda Solution 50%
Case Number:	1310-73-2
Record ID: Permit Status:	DEH2002-HUPFP-109623 Permit Renewed
Active Permit:	Y
Child Record Id:	DEH2019-HCHEM-0210286 N
Trade Secret: Hazardous Material Type:	Pure
Last Updated:	2020-01-30T02:12:23.000
Chemical Name: Common Name:	D-LIMONENE 90% Citrus Stripper / Cleaner
Case Number:	5989-27-5
Record ID:	DEH2002-HUPFP-109623
Permit Status: Active Permit:	Permit Renewed Y
Child Record Id:	DEH2019-HCHEM-0210287
Trade Secret: Hazardous Material Type:	N Mixture
Last Updated:	2020-01-30T02:12:23.000
Chemical Name: Common Name:	OIL - BASE Croda Fluid Preservative oil
Case Number:	Mixture
Record ID: Permit Status:	DEH2002-HUPFP-109623 Permit Renewed
Active Permit:	Y
Child Record Id: Trade Secret:	DEH2019-HCHEM-0210288 N
Hazardous Material Type:	Pure
Last Updated: Chemical Name:	2020-01-30T02:12:23.000 DIESEL FUEL OIL
Common Name:	Diesel Fuel Oil
Case Number:	68476-34-6
Record ID: Permit Status:	DEH2002-HUPFP-109623 Permit Renewed
Active Permit:	Y
Child Record Id: Trade Secret:	DEH2019-HCHEM-0210293 N
Hazardous Material Type:	Pure
Last Updated:	2020-01-30T02:12:23.000
Chemical Name: Common Name:	EXXON MOBILE DTE LUBRICATION OILS Exxon Mobile DTE Lubrication Oils
Case Number:	Mixture
Record ID: Permit Status:	DEH2002-HUPFP-109623 Permit Renewed
r ennit Status.	

Database(s)

EDR ID Number EPA ID Number

#### **CHEMTRONICS INC (Continued)**

Active Permit: Y DEH2019-HCHEM-0210294 Child Record Id: Trade Secret: Ν Hazardous Material Type: Pure 2020-01-30T02:12:23.000 Last Updated: Chemical Name: Exxon Mobile Vactra Oils 1,2,3,4 Exxon Mobile Vactra Oils 1,2,3,4 Common Name: Case Number: Mixture Record ID: DEH2002-HUPFP-109623 Permit Status: Permit Renewed Active Permit: Y Child Record Id: DEH2019-HCHEM-0210296 Trade Secret: Ν Hazardous Material Type: Pure Last Updated: 2020-01-30T02:12:23.000 Chemical Name: ALMANDITE GARNET Common Name: Garnet Abrasive Sand Case Number: 1302-62-1 Record ID: DEH2002-HUPFP-109623 Permit Status: Permit Renewed Active Permit: Υ Child Record Id: DEH2019-HCHEM-0210297 Trade Secret: Ν Hazardous Material Type: Pure 2020-01-30T02:12:23.000 Last Updated: Chemical Name: Heavy Petroleum Lubricating Oils, Various Common Name: Heavy Petroleum Lubricating Oils, Various Case Number: Mixture Record ID: DEH2002-HUPFP-109623 Permit Status: Permit Renewed Active Permit: DEH2019-HCHEM-0210301 Child Record Id: Trade Secret: Ν Hazardous Material Type: Mixture 2020-01-30T02:12:23.000 Last Updated: HYDROFLUORIC ACID 49% Chemical Name: Common Name: Hydrofluoric Acid 49% Case Number: Mixture Record ID: DEH2002-HUPFP-109623 Permit Status: Permit Renewed Active Permit: Υ DEH2019-HCHEM-0210302 Child Record Id: Trade Secret: Ν Hazardous Material Type: Pure 2020-01-30T02:12:23.000 Last Updated: Chemical Name: HYDROGEN GAS Common Name: Hydrogen Gas Case Number: 1333-74-0 Record ID: DEH2002-HUPFP-109623 Permit Status: Permit Renewed Active Permit: Υ Child Record Id: DEH2019-HCHEM-0210303

Database(s)

EDR ID Number **EPA ID Number** 

#### **CHEMTRONICS INC (Continued)**

Trade Secret: Ν Pure Hazardous Material Type: Last Updated: 2020-01-30T02:12:23.000 Chemical Name: HYDROTEX AIR COMPRESSOR OIL Common Name: Hydrotex Air Compressor Oil 64742-65-0 Case Number: DEH2002-HUPFP-109623 Record ID: Permit Status: Permit Renewed Active Permit: Y DEH2019-HCHEM-0210304 Child Record Id: Trade Secret: Ν Hazardous Material Type: Pure Last Updated: 2020-01-30T02:12:23.000 Chemical Name: ISOPROPYL ALCOHOL, ANHYDROUS Common Name: Isopropyl Alcohol, Anhydrous Case Number: 67-63-0 DEH2002-HUPFP-109623 Record ID: Permit Renewed Permit Status: Active Permit: Y Child Record Id: DEH2019-HCHEM-0210305 Trade Secret: Ν Hazardous Material Type: Pure 2020-01-30T02:12:23.000 Last Updated: Chemical Name: Liquid Argon, Bulk Liquid Argon, Bulk Common Name: Case Number: 7440-37-1 DEH2002-HUPFP-109623 Record ID: Permit Status: Permit Renewed Active Permit: Child Record Id: DEH2019-HCHEM-0210306 Trade Secret: Ν Pure Hazardous Material Type: 2020-01-30T02:12:23.000 Last Updated: Chemical Name: Liquid Nitrogen, Bulk Common Name: Liquid Nitrogen, Bulk Case Number: 7727-37-9 DEH2002-HUPFP-109623 Record ID: Permit Status: Permit Renewed Active Permit: Υ DEH2019-HCHEM-0210310 Child Record Id: Trade Secret: Ν Hazardous Material Type: Mixture Last Updated: 2020-01-30T02:12:23.000 Chemical Name: METEX M629 SALT Metex M629 Salt Common Name: Case Number: Mixture Record ID: DEH2002-HUPFP-109623 Permit Status: Permit Renewed Active Permit: DEH2019-HCHEM-0210311 Child Record Id: Trade Secret: Ν Hazardous Material Type: Mixture

Database(s)

EDR ID Number **EPA ID Number** 

#### **CHEMTRONICS INC (Continued)**

Last Updated: Chemical Name:

Last Updated: 2020-01-30T02:12:23.000 Chemical Name: NITRIC ACID 67% Common Name: Nitric Acid 67% Case Number: 7697-37-2 Record ID: DEH2002-HUPFP-109623 Permit Status: Permit Renewed Active Permit: Υ Child Record Id: DEH2019-HCHEM-0210312 Trade Secret: Ν Hazardous Material Type: Mixture 2020-01-30T02:12:23.000 Last Updated: SILICA POWDER Chemical Name: Common Name: Novacite 200 Abrasive powder Case Number: 14808-60-7 Record ID: DEH2002-HUPFP-109623 Permit Status: Permit Renewed Active Permit: Υ DEH2019-HCHEM-0210313 Child Record Id: Trade Secret: Ν Hazardous Material Type: Not reported Last Updated: 2020-01-30T02:12:23.000 Chemical Name: Waste 223 - Unspecified Oil containing waste Common Name: Oily Debris Case Number: Waste Record ID: DEH2002-HUPFP-109623 Permit Status: Permit Renewed Active Permit: Υ Child Record Id: DEH2019-HCHEM-0210317 Trade Secret: Ν Hazardous Material Type: Mixture 2020-01-30T02:12:23.000 Last Updated: PHOTO-FIXER, DEVELOPER, CLEANER Chemical Name: Common Name: Photo-fixer, Developer, Cleaner Case Number: Mixture Record ID: DEH2002-HUPFP-109623 Permit Status: Permit Renewed Active Permit: Υ Child Record Id: DEH2019-HCHEM-0210318 Trade Secret: Ν Hazardous Material Type: Pure 2020-01-30T02:12:23.000 Last Updated: PROPANE Chemical Name: Common Name: Propane Case Number: 74-98-6 Record ID: DEH2002-HUPFP-109623 Permit Status: Permit Renewed Active Permit: DEH2019-HCHEM-0210319 Child Record Id: Trade Secret: Ν Hazardous Material Type: Pure

2020-01-30T02:12:23.000

ROCHELLE SALTS

Database(s)

EDR ID Number **EPA ID Number** 

### **CHEMTRONICS INC (Continued)**

Record ID:

Record ID:

Record ID:

Record ID:

Record ID:

Common Name: Rochelle salts 6381-59-5 Case Number: DEH2002-HUPFP-109623 Permit Status: Permit Renewed Active Permit: DEH2019-HCHEM-0210320 Child Record Id: Trade Secret: Ν Hazardous Material Type: Pure Last Updated: 2020-01-30T02:12:23.000 Chemical Name: SODIUM CARBONATE (SODA ASH) Sodium Carbonate (SODA ASH) Common Name: Case Number: 497-19-8 DEH2002-HUPFP-109623 Permit Status: Permit Renewed Active Permit: Y DEH2019-HCHEM-0210321 Child Record Id: Trade Secret: Ν Hazardous Material Type: Mixture Last Updated: 2020-01-30T02:12:23.000 Chemical Name: 50/50 BLEND SOLVENT (TOLUENE 50% ALCOHOL 50%) Common Name: Solvent Blend 50/50 (Toluene 50% Alcohol 50%) Case Number: Mixture DEH2002-HUPFP-109623 Permit Status: Permit Renewed Active Permit: Y DEH2019-HCHEM-0210326 Child Record Id: Trade Secret: Ν Hazardous Material Type: Mixture Last Updated: 2020-01-30T02:12:23.000 Chemical Name: Bonderite C-AK 4181L Aero - aka TURCO T-4181 Common Name: Turco T-4181 Alkaline rust Remover Case Number: Mixture DEH2002-HUPFP-109623 Permit Status: Permit Renewed Active Permit: Υ DEH2019-HCHEM-0210327 Child Record Id: Trade Secret: Ν Hazardous Material Type: Pure Last Updated: 2020-01-30T02:12:23.000 Chemical Name: Vacuum Oils (Petroleum Base) Vacuum Oils (Petroleum Base) Common Name: Case Number: Mixture DEH2002-HUPFP-109623 Permit Status: Permit Renewed Active Permit: Υ Child Record Id: DEH2019-HCHEM-0210328 Trade Secret: Ν Hazardous Material Type: Mixture Last Updated: 2020-01-30T02:12:23.000 Chemical Name: BONDERITE C-AK VITKL AERO - aka Turco Vitro Klene Common Name: Vitro-klene Case Number: Mixture

Database(s)

EDR ID Number EPA ID Number

# CHEMTRONICS INC (Continued)

MTRONICS INC (Continued)	
Record ID:	DEH2002-HUPFP-109623
Permit Status:	Permit Renewed
Active Permit:	Y
Child Record Id:	DEH2019-HCHEM-0210330
Trade Secret:	N
Hazardous Material Type:	Mixture
Last Updated:	2020-01-30T02:12:23.000
Chemical Name:	ZIRBLAST CERAMIC MEDIA (ZIRCON SILICON DIOXIDE)
Common Name:	Zirblast Ceramic Media (Zircon Silicon Dioxide)
Case Number:	Mixture
Record ID:	DEH2002-HUPFP-109623
Permit Status:	Permit Renewed
Active Permit:	Y
Child Record Id:	DEH2019-HCHEM-0210331
Trade Secret:	N
Hazardous Material Type:	Mixture
Last Updated:	2020-01-30T02:12:23.000
Chemical Name:	Dimalloy 2005NS and Metco 73FNS-1
Common Name:	Metal Powder 2005/73-1
Case Number:	Mixture
Record ID:	DEH2002-HUPFP-109623
Permit Status:	Permit Renewed
Active Permit:	Y
Child Record Id:	DEH2019-HCHEM-0210332
Trade Secret:	N
Hazardous Material Type:	Mixture
Last Updated:	2020-01-30T02:12:23.000
Chemical Name:	Metco 444
Common Name:	Metal Powder 444
Case Number:	Mixture
Record ID:	DEH2002-HUPFP-109623
Permit Status:	Permit Renewed
Active Permit:	Y
Child Record Id:	DEH2019-HCHEM-0210333
Trade Secret:	N
Hazardous Material Type:	Mixture
Last Updated:	2020-01-30T02:12:23.000
Chemical Name:	Metco 450 NS
Common Name:	Metal Powder 450NS
Case Number:	Mixture
Record ID:	DEH2002-HUPFP-109623
Permit Status:	Permit Renewed
Active Permit:	Y
Child Record Id:	DEH2019-HCHEM-0210334
Trade Secret:	N
Hazardous Material Type:	Mixture
Last Updated:	2020-01-30T02:12:23.000
Chemical Name:	Amdry 500C/ Metco 58NS
Common Name:	Metal Powder 500C
Case Number:	Mixture
Record ID:	DEH2002-HUPFP-109623
Permit Status:	Permit Renewed

Database(s)

EDR ID Number **EPA ID Number** 

#### **CHEMTRONICS INC (Continued)**

Active Permit: Y DEH2019-HCHEM-0210335 Child Record Id: Trade Secret: Ν Hazardous Material Type: Mixture 2020-01-30T02:12:23.000 Last Updated: Chemical Name: Amdry 958 Metal Powder 958 Common Name: Case Number: Mixture Record ID: DEH2002-HUPFP-109623 Permit Status: Permit Renewed Active Permit: Y Child Record Id: DEH2019-HCHEM-0210336 Trade Secret: Ν Hazardous Material Type: Mixture 2020-01-30T02:12:23.000 Last Updated: Chemical Name: XPT-268 Common Name: Metal Powder XPT268 Case Number: Mixture Record ID: DEH2002-HUPFP-109623 Permit Status: Permit Renewed Active Permit: Υ Child Record Id: DEH2019-HCHEM-0210337 Trade Secret: Ν Hazardous Material Type: Mixture Last Updated: 2020-01-30T02:12:23.000 Chemical Name: Metco 447NS Common Name: Metal Powder 447 Case Number: Mixture Record ID: DEH2002-HUPFP-109623 Permit Status: Permit Renewed Active Permit: DEH2019-HWAST-0182632 Child Record Id: Trade Secret: Ν Hazardous Material Type: Not reported Last Updated: 2020-01-30T02:12:33.000 Waste 181- Other Inorganic solid waste - Acid Debris Chemical Name: Common Name: Absorbants and Debris w/ Acid (Non-RCRA) Case Number: Not reported Record ID: DEH2002-HUPFP-109623 Permit Status: Permit Renewed Active Permit: Υ DEH2019-HWAST-0182633 Child Record Id: Trade Secret: Ν Hazardous Material Type: Not reported Last Updated: 2020-01-30T02:12:33.000 Chemical Name: WASTE 791 - LIQUIDS WITH PH <OR= 2 Common Name: Acid and Alkaline Rinses - Unit 3, CA, Bldg 6 Case Number: Not reported Record ID: DEH2002-HUPFP-109623 Permit Status: Permit Renewed Active Permit: Υ Child Record Id: DEH2019-HWAST-0182636

Database(s) EPA I

EDR ID Number EPA ID Number

# CHEMTRONICS INC (Continued)

EMTRONICS INC (Continued)		1(
Trade Secret: Hazardous Material Type: Last Updated: Chemical Name: Common Name: Case Number:	N Not reported 2020-01-30T02:12:33.000 Waste 181 - Other Inorganic Solid Waste - Scrubber Packing Acid Gas Scrubber Packing Not reported	
Record ID: Permit Status: Active Permit: Child Record Id: Trade Secret: Hazardous Material Type: Last Updated: Chemical Name: Common Name: Case Number:	DEH2002-HUPFP-109623 Permit Renewed Y DEH2019-HWAST-0182638 N Not reported 2020-01-30T02:12:33.000 Waste 135 - Unspecified Aqueous Solution Aqueous Parts Washer solution Not reported	
Record ID: Permit Status: Active Permit: Child Record Id: Trade Secret: Hazardous Material Type: Last Updated: Chemical Name: Common Name: Case Number:	DEH2002-HUPFP-109623 Permit Renewed Y DEH2019-HWAST-0182639 N Not reported 2020-01-30T02:12:33.000 Waste 141 - Off-spec, aged, surpl inorganics - Dye Solids Ardrox Penetrant Dye Solids Not reported	
Record ID: Permit Status: Active Permit: Child Record Id: Trade Secret: Hazardous Material Type: Last Updated: Chemical Name: Common Name: Case Number:	DEH2002-HUPFP-109623 Permit Renewed Y DEH2019-HWAST-0182640 N Not reported 2020-01-30T02:12:33.000 Waste 181- Other Inorganic solid waste - Blast Media Blast Media (Non-RCRA) Not reported	
Record ID: Permit Status: Active Permit: Child Record Id: Trade Secret: Hazardous Material Type: Last Updated: Chemical Name: Common Name: Case Number:	DEH2002-HUPFP-109623 Permit Renewed Y DEH2019-HWAST-0182641 N Not reported 2020-01-30T02:12:33.000 Waste 132 - Aqueous Solution w/ Metals - Chrome Water (Alodine Solr Chromate painting wash water Not reported	1)
Record ID: Permit Status: Active Permit: Child Record Id: Trade Secret: Hazardous Material Type:	DEH2002-HUPFP-109623 Permit Renewed Y DEH2019-HWAST-0182642 N Not reported	

Database(s)

EDR ID Number EPA ID Number

# CHEMTRONICS INC (Continued)

EMTRONICS INC (Continued)	
Last Updated:	2020-01-30T02:12:33.000
Chemical Name:	Waste 181- Other Inorganic Solid Waste - Oily Absorb
Common Name:	Contaminated absorbant and debris with oil
Case Number:	Not reported
Record ID:	DEH2002-HUPFP-109623
Permit Status:	Permit Renewed
Active Permit:	Y
Child Record Id:	DEH2019-HWAST-0182644
Trade Secret:	N
Hazardous Material Type:	Not reported
Last Updated:	2020-01-30T02:12:33.000
Chemical Name:	Waste 171 - Metal Sludge - Grinding Booth Sludge
Common Name:	Grinding Booth Sludge
Case Number:	Not reported
Record ID:	DEH2002-HUPFP-109623
Permit Status:	Permit Renewed
Active Permit:	Y
Child Record Id:	DEH2019-HWAST-0182645
Trade Secret:	N
Hazardous Material Type:	Not reported
Last Updated:	2020-01-30T02:12:33.000
Chemical Name:	Waste 331 - Off Spec, Aged or Surplus Organics
Common Name:	Lab Pack - Silicones and Resins
Case Number:	Not reported
Record ID:	DEH2002-HUPFP-109623
Permit Status:	Permit Renewed
Active Permit:	Y
Child Record Id:	DEH2019-HWAST-0182646
Trade Secret:	N
Hazardous Material Type:	Not reported
Last Updated:	2020-01-30T02:12:33.000
Chemical Name:	WASTE 341 ORGANIC LIQUIDS W/HALOGENS
Common Name:	Maskant Waste (D001)
Case Number:	Not reported
Record ID:	DEH2002-HUPFP-109623
Permit Status:	Permit Renewed
Active Permit:	Y
Child Record Id:	DEH2019-HWAST-0182647
Trade Secret:	N
Hazardous Material Type:	Not reported
Last Updated:	2020-01-30T02:12:33.000
Chemical Name:	Waste 131 - Waste aqueous soln /w reactive anion
Common Name:	Metal Plasma Dust w/Water (D007)
Case Number:	Not reported
Record ID:	DEH2002-HUPFP-109623
Permit Status:	Permit Renewed
Active Permit:	Y
Child Record Id:	DEH2019-HWAST-0182648
Trade Secret:	N
Hazardous Material Type:	Not reported
Last Updated:	2020-01-30T02:12:33.000
Chemical Name:	Waste 181- Other Inorganic solid waste - Filter cake

Database(s)

EDR ID Number EPA ID Number

### CHEMTRONICS INC (Continued)

#### 1000294639

Common Name: Mixed Filter cake (F006) Not reported Case Number: Record ID: DEH2002-HUPFP-109623 Permit Status: Permit Renewed Active Permit: DEH2019-HWAST-0182653 Child Record Id: Trade Secret: Ν Hazardous Material Type: Not reported Last Updated: 2020-01-30T02:12:33.000 Chemical Name: Waste 331 - Off Spec, Aged or Surplus Organics - Aerosols Common Name: Waste Aerosols Case Number: Not reported DEH2002-HUPFP-109623 Record ID: Permit Status: Permit Renewed Active Permit: Y DEH2019-HWAST-0182654 Child Record Id: Trade Secret: Ν Hazardous Material Type: Not reported Last Updated: 2020-01-30T02:12:33.000 Chemical Name: Waste 331 - Off Spec, Aged or Surplus Organics - Citrus Cleaner Common Name: Waste Citrus cleaner Case Number: Not reported Record ID: DEH2002-HUPFP-109623 Permit Status: Permit Renewed Active Permit: Υ DEH2019-HWAST-0182655 Child Record Id: Trade Secret: Ν Hazardous Material Type: Not reported Last Updated: 2020-01-30T02:12:33.000 Chemical Name: Waste 181- Other Inorganic solid waste - Sand & Dust Common Name: Waste Dusts and Sands w/ Metals, D007 Case Number: Not reported Record ID: DEH2002-HUPFP-109623 Permit Status: Permit Renewed Active Permit: Υ DEH2019-HWAST-0182657 Child Record Id: Trade Secret: Ν Hazardous Material Type: Not reported Last Updated: 2020-01-30T02:12:33.000 Waste 181 - Other inorganic solid waste - Hardface Stripper Salts Chemical Name: Common Name: Waste Hardface Stripper Tank Bottom Case Number: Not reported DEH2002-HUPFP-109623 Record ID: Permit Status: Permit Renewed Active Permit: Υ Child Record Id: DEH2019-HWAST-0182658 Trade Secret: Ν Hazardous Material Type: Not reported Last Updated: 2020-01-30T02:12:33.000 Chemical Name: Waste 221 - Waste oil and water mix Waste Machine Coolants and oily waters Common Name: Case Number: Not reported

Database(s)

EDR ID Number EPA ID Number

### CHEMTRONICS INC (Continued)

1000294639

Record ID: DEH2002-HUPFP-109623 Permit Status: Permit Renewed Active Permit: Y Child Record Id: DEH2019-HWAST-0182659 Trade Secret: Ν Hazardous Material Type: Not reported 2020-01-30T02:12:33.000 Last Updated: Chemical Name: Waste 181- Other organic solid waste - Metal Plasma Dust Waste Metal Plasma Spray Dust (D007) Common Name: Case Number: Not reported DEH2002-HUPFP-109623 Record ID: Permit Status: Permit Renewed Active Permit: Child Record Id: DEH2019-HWAST-0182660 Trade Secret: N Hazardous Material Type: Not reported Last Updated: 2020-01-30T02:12:33.000 Chemical Name: Waste 181- Other Inorganic solid waste -Filters w/ metals Common Name: Waste Metal Plasma Spray Filters (D007) Case Number: Not reported Record ID: DEH2002-HUPFP-109623 Permit Status: Permit Renewed Active Permit: Y DEH2019-HWAST-0182661 Child Record Id: Trade Secret: N Hazardous Material Type: Not reported Last Updated: 2020-01-30T02:12:33.000 Chemical Name: Waste 352 - Other organic solids - Paint solids Waste Paint solids and Debris (D007, D008, D035, F003, F005) Common Name: Case Number: Not reported DEH2002-HUPFP-109623 Record ID: Permit Renewed Permit Status: Active Permit: Y Child Record Id: DEH2019-HWAST-0182662 Trade Secret: Ν Hazardous Material Type: Not reported Last Updated: 2020-01-30T02:12:33.000 Chemical Name: Waste 181- Other Inorganic solid waste - Water jet cutter sand RCRA Common Name: Waste Waterjet cutter sand w/ metal debris D007 Case Number: Not reported DEH2002-HUPFP-109623 Record ID: Permit Status: Permit Renewed Active Permit: Υ Child Record Id: DEH2019-HWAST-0182663 Trade Secret: Ν Hazardous Material Type: Not reported Last Updated: 2020-01-30T02:12:33.000 Chemical Name: Waste 181- Other Inorganic solid waste- Waterjet sand NR Common Name: Waste Waterjet cutter sand, Non-RCRA Not reported Case Number: Record ID: DEH2002-HUPFP-109623 Permit Status: Permit Renewed

Database(s)

EDR ID Number EPA ID Number

# CHEMTRONICS INC (Continued)

Active Permit: Child Record Id: Trade Secret: Hazardous Material Typ Last Updated: Chemical Name: Common Name: Case Number:	2020-01-30T02:12:33.000 WASTE 541 PHOTOCHEM/PHOTOPROC WASTE Waste X-ray Photoprocessing Film, Off-site recycling Not reported
Record ID:	DEH2002-HUPFP-109623
Permit Status:	Permit Renewed
Active Permit:	Y
Child Record Id:	DEH2019-HWAST-0182665
Trade Secret:	N
Hazardous Material Typ	pe: Not reported
Last Updated:	2020-01-30T02:12:33.000
Chemical Name:	Lead
Common Name:	Waste, Lead Tape/Foil
Case Number:	Not reported
SWEEPS UST: Name: Address: City: Status: Comp Number: Number: Board Of Equalization: Referral Date: Action Date: Created Date: Owner Tank Id: SWRCB Tank Id: Tank Status: Capacity: Active Date: Tank Use: STG: Content: Number Of Tanks:	CHEM-TRONICS INC 1150 W BRADLEY AVE EL CAJON Active 9623 9 44-022441 Not reported 06-26-92 02-29-88 Not reported 37-000-009623-000001 A 75000 Not reported CHEMICAL W Not reported 2
Name:	CHEM-TRONICS INC
Address:	1150 W BRADLEY AVE
City:	EL CAJON
Status:	Active
Comp Number:	9623
Number:	9
Board Of Equalization:	44-022441
Referral Date:	Not reported
Action Date:	06-26-92
Created Date:	02-29-88
Owner Tank Id:	Not reported
SWRCB Tank Id:	37-000-009623-000002
Tank Status:	A
Capacity:	9000
Active Date:	Not reported

Database(s)

EDR ID Number EPA ID Number

1000294639

# **CHEMTRONICS INC (Continued)**

Tank Use:	CHEMICAL
STG:	W
Content:	Not reported
Number Of Tanks:	Not reported

# HIST UST:

HIST UST:	
Name:	CHEM-TRONICS INC
Address:	1150 W BRADLEY
City,State,Zip:	EL CAJON, CA 92020
File Number:	0002ADC1
URL:	http://geotracker.waterboards.ca.gov/ustpdfs/pdf/0002ADC1.pdf
Region:	STATE
Facility ID:	0000024857
Facility Type:	Other
Other Type:	MANUFACTURING
Contact Name:	TIM DANIELSON
Telephone:	6194482320
Owner Name:	CHEM-TRONICS INC.
Owner Address:	1150 W. BRADLEY
Owner City,St,Zip:	EL CAJON, CA 92020
Total Tanks:	0002
Tank Num:	001
Container Num:	1
Year Installed:	1982
Tank Capacity:	00075000
Tank Used for:	WASTE
Type of Fuel:	Not reported
Container Construction Thickness:	1/2
Leak Detection:	Visual, Groundwater Monitoring Well
Tank Num:	002
Container Num:	2
Year Installed:	1978
Tank Capacity:	00009000
Tank Used for:	WASTE
Type of Fuel:	Not reported
Container Construction Thickness:	1/2
Leak Detection:	Visual
Click here for Geo Tracker PDF:	

CHMIRS:	
Name:	Not reported
Address:	1150 W BRADLEY
City,State,Zip:	EL CAJON, CA
OES Incident Number:	3-3297
OES notification:	06/30/2003
OES Date:	Not reported
OES Time:	Not reported
Date Completed:	Not reported
Property Use:	Not reported
Agency Id Number:	Not reported
Agency Incident Number:	Not reported
Time Notified:	Not reported
Time Completed:	Not reported

Database(s)

EDR ID Number EPA ID Number

1000294639

### **CHEMTRONICS INC (Continued)**

Surrounding Area: Estimated Temperature: Property Management: More Than Two Substances Involved?: Resp Agncy Personel # Of Decontaminated: Responding Agency Personel # Of Injuries: Responding Agency Personel # Of Fatalities: Others Number Of Decontaminated: Others Number Of Injuries: Others Number Of Fatalities: Vehicle Make/year: Vehicle License Number: Vehicle State: Vehicle Id Number: CA DOT PUC/ICC Number: Company Name: Reporting Officer Name/ID: Report Date: Facility Telephone: Waterway Involved: No Waterway: Spill Site: Cleanup By: Containment: What Happened: Type: Measure: Other: Date/Time: Year: Agency: Incident Date: Admin Agency: Amount: Contained: No Site Type: E Date: Substance: CUFT: 10 Gallons: Unknown: 0 Substance #2: Substance #3: Evacuations: 4 0 Number of Injuries: Number of Fatalities: 0 #1 Pipeline: #2 Pipeline: #3 Pipeline: #1 Vessel >= 300 Tons: #2 Vessel >= 300 Tons: #3 Vessel >= 300 Tons: Evacs: Injuries: Fatals: Comments: Description:

Not reported N/A Not reported Not reported Not reported Not reported Not reported Not reported 2003 **GKN** Aerospace 6/30/200312:00:00 AM San Diego County Health Services Dept. Not reported Industrial Plant Not reported Hydrogen 0.000000 Not reported Per caller, cause of the release is unknown.

TC6133299.2s Page 411

Database(s)

EDR ID Number EPA ID Number

1000294639

# **CHEMTRONICS INC (Continued)**

	Not you arted
Name:	Not reported
City,State,Zip:	EL CAJON, CA
OES Incident Number:	1-2555
OES notification:	05/02/2001
OES Date: OES Time:	Not reported
	Not reported
Date Completed:	Not reported
Property Use:	Not reported
Agency Id Number:	Not reported
Agency Incident Number: Time Notified:	Not reported Not reported
Time Completed:	
Surrounding Area:	Not reported Not reported
Estimated Temperature:	Not reported
Property Management:	Not reported
More Than Two Substances Involved?:	Not reported
Resp Agncy Personel # Of Decontaminated:	Not reported
Responding Agency Personel # Of Injuries:	Not reported
Responding Agency Personel # Of Fatalities:	•
Others Number Of Decontaminated:	Not reported
Others Number Of Injuries:	Not reported
Others Number Of Fatalities:	Not reported
Vehicle Make/year:	Not reported
Vehicle License Number:	Not reported
Vehicle State:	Not reported
Vehicle Id Number:	Not reported
CA DOT PUC/ICC Number:	Not reported
Company Name:	Not reported
Reporting Officer Name/ID:	Not reported
Report Date:	Not reported
Facility Telephone:	Not reported
Waterway Involved:	Yes
Waterway:	Forester Creek
Spill Site:	Not reported
Cleanup By:	Reporting Party
Containment:	Not reported
What Happened:	Not reported
Туре:	Not reported
Measure:	Not reported
Other:	Not reported
Date/Time:	Not reported
Year:	2001
Agency:	GKN Aerospace Chemtronics
Incident Date:	5/2/200112:00:00 AM
Admin Agency:	San Diego County Health Services Dept.
Amount:	Not reported
Contained:	Yes
Site Type:	Industrial Plant
E Date:	Not reported
Substance:	Acidic Water
Gallons:	10
Unknown:	0.00000
Substance #2:	Not reported
Substance #3:	Not reported
Evacuations:	0
Number of Injuries:	0

0

Not reported

Not reported

Not reported

Not reported

Not reported

Not reported Not reported

Not reported

Not reported

Not reported

A copper line on a chiller tank Broke and

Database(s)

EDR ID Number EPA ID Number

### 1000294639

#### **CHEMTRONICS INC (Continued)**

Number of Fatalities: #1 Pipeline: #2 Pipeline: #3 Pipeline: #1 Vessel >= 300 Tons: #2 Vessel >= 300 Tons: #3 Vessel >= 300 Tons: Evacs: Injuries: Fatals: Comments: Description:

Name: Address: 1150 City,State,Zip: **OES Incident Number: OES** notification: OES Date: OES Time: **Date Completed:** Property Use: Agency Id Number: Agency Incident Number: Time Notified: Time Completed: Surrounding Area: Estimated Temperature: Property Management: More Than Two Substances Involved? Resp Agncy Personel # Of Decontamin Responding Agency Personel # Of Inju Responding Agency Personel # Of Fata Others Number Of Decontaminated: Others Number Of Injuries: Others Number Of Fatalities: Vehicle Make/year: Vehicle License Number: Vehicle State: Vehicle Id Number: CA DOT PUC/ICC Number: Company Name: Reporting Officer Name/ID: Report Date: Facility Telephone: Waterway Involved: Waterway: Spill Site: Cleanup By: Containment: What Happened: Type: Measure: Other: Date/Time: Year:

	A copper line on a criller
	released the substance.
	Not reported
) W. BR	ADLEY
	EL CAJON, CA
	3-5855
	11/11/2003
	Not reported
:	Not reported
nated:	Not reported
iries:	Not reported
alities:	Not reported
	Reporting Party
	Not reported
	2003

Database(s)

EDR ID Number **EPA ID Number** 

#### **CHEMTRONICS INC (Continued)**

Agency:

Amount:

Contained:

Site Type:

E Date: Substance:

Gallons:

Unknown:

#1 Pipeline:

. #2 Pipeline:

#3 Pipeline:

Evacs:

Injuries:

Fatals:

Envid:

HPV Status:

Activity Date:

Activity Group:

Activity Status:

Activity Type:

Activity Status Date:

Comments:

Description:

1000294639 **GNT** Aerospace 11/11/200312:00:00 AM Incident Date: San Diego County Health Services Dept. Admin Agency: Not reported Yes Industrial Plant Not reported Hydrochloric and Nitric Acid 50 0 Substance #2: Not reported Substance #3: Not reported Evacuations: 0 Number of Injuries: 0 Number of Fatalities: 0 Not reported Not reported Not reported #1 Vessel >= 300 Tons: Not reported #2 Vessel >= 300 Tons: Not reported #3 Vessel >= 300 Tons: Not reported Not reported Not reported Not reported Not reported A power failure caused boiler to shut down. The acid backed up into lines and ate through those lines. The area has been cleaned up. US AIRS (AFS): 1000294639 Region Code: 09 County Code: CA073 AIR CASDS0000607300313 Programmatic ID: Facility Registry ID: 110000478536 D and B Number: Not reported CHEMTRONICS INC Facility Site Name: Primary SIC Code: 3724 NAICS Code: 336412 Default Air Classification Code: SMI Facility Type of Ownership Code: POF Air CMS Category Code: OTH Not reported US AIRS (AFS): Region Code: 09 Programmatic ID: AIR CASDS0000607300313 Facility Registry ID: 110000478536 Air Operating Status Code: OPR Default Air Classification Code: SMI Air Program: State Implementation Plan for National Primary and Secondary Ambient Air Quality Standards

> Case File Case File Resolved

Not reported

1992-02-19 00:00:00

Database(s)

EDR ID Number EPA ID Number

CHEMTRONICS INC (Continued)	1000294639
Region Code: Programmatic ID: Facility Registry ID: Air Operating Status Code: Default Air Classification Code: Air Program: Activity Date: Activity Status Date: Activity Group: Activity Group: Activity Type: Activity Status:	09 AIR CASDS0000607300313 110000478536 OPR SMI State Implementation Plan for National Primary and Secondary Ambient Air Quality Standards Not reported 1993-02-19 00:00:00 Case File Case File Resolved
Region Code:	09
Programmatic ID:	AIR CASDS0000607300313
Facility Registry ID:	110000478536
Air Operating Status Code:	OPR
Default Air Classification Code:	SMI
Air Program:	State Implementation Plan for National Primary and Secondary Ambient Air Quality Standards
Activity Date:	Not reported
Activity Status Date:	1994-09-01 00:00:00
Activity Group:	Case File
Activity Type:	Case File
Activity Status:	Resolved
Region Code:	09
Programmatic ID:	AIR CASDS0000607300313
Facility Registry ID:	110000478536
Air Operating Status Code:	OPR
Default Air Classification Code:	SMI
Air Program:	State Implementation Plan for National Primary and Secondary Ambient Air Quality Standards
Activity Date:	1992-09-25 00:00:00
Activity Status Date:	Not reported
Activity Group:	Compliance Monitoring
Activity Type:	Inspection/Evaluation
Activity Status:	Not reported
Region Code:	09
Programmatic ID:	AIR CASDS0000607300313
Facility Registry ID:	110000478536
Air Operating Status Code:	OPR
Default Air Classification Code:	SMI
Air Program:	State Implementation Plan for National Primary and Secondary Ambient Air Quality Standards
Activity Date:	1992-12-08 00:00:00
Activity Status Date:	Not reported
Activity Group:	Compliance Monitoring
Activity Type:	Inspection/Evaluation
Activity Status:	Not reported
Region Code:	09
Programmatic ID:	AIR CASDS0000607300313
Facility Registry ID:	110000478536
Air Operating Status Code:	OPR
Default Air Classification Code:	SMI
Air Program:	State Implementation Plan for National Primary and Secondary Ambient Air Quality Standards
Activity Date:	1994-09-27 00:00:00
Activity Status Date:	Not reported
Activity Group:	Compliance Monitoring

Database(s)

EDR ID Number EPA ID Number

1000294639

#### CHEMTRONICS INC (Continued)

Inspection/Evaluation Activity Type: Activity Status: Not reported Region Code: 09 AIR CASDS000607300313 Programmatic ID: Facility Registry ID: 110000478536 OPR Air Operating Status Code: Default Air Classification Code: SMI Air Program: State Implementation Plan for National Primary and Secondary Ambient Air Quality Standards Activity Date: 1995-09-20 00:00:00 Activity Status Date: Not reported **Compliance Monitoring** Activity Group: Activity Type: Inspection/Evaluation Activity Status: Not reported Region Code: 09 Programmatic ID: AIR CASDS000607300313 Facility Registry ID: 110000478536 Air Operating Status Code: OPR Default Air Classification Code: SMI Air Program: State Implementation Plan for National Primary and Secondary Ambient Air Quality Standards Activity Date: 1996-09-25 00:00:00 Activity Status Date: Not reported Activity Group: **Compliance Monitoring** Activity Type: Inspection/Evaluation Activity Status: Not reported Region Code: 09 AIR CASDS0000607300313 Programmatic ID: Facility Registry ID: 110000478536 Air Operating Status Code: OPR Default Air Classification Code: SMI Air Program: State Implementation Plan for National Primary and Secondary Ambient Air Quality Standards Activity Date: 1997-09-15 00:00:00 Activity Status Date: Not reported Activity Group: **Compliance Monitoring** Inspection/Evaluation Activity Type: Activity Status: Not reported Region Code: 09 AIR CASDS0000607300313 Programmatic ID: 110000478536 Facility Registry ID: Air Operating Status Code: OPR Default Air Classification Code: SMI Air Program: State Implementation Plan for National Primary and Secondary Ambient Air Quality Standards Activity Date: 1998-09-14 00:00:00 Activity Status Date: Not reported Activity Group: **Compliance Monitoring** Activity Type: Inspection/Evaluation Activity Status: Not reported Region Code: 09 AIR CASDS0000607300313 Programmatic ID: Facility Registry ID: 110000478536 Air Operating Status Code: OPR Default Air Classification Code: SMI Air Program: State Implementation Plan for National Primary and Secondary Ambient Air Quality Standards

Database(s)

EDR ID Number EPA ID Number

# CHEMTRONICS INC (Continued)

Activity Date:	1999-02-10 00:00:00
Activity Status Date:	Not reported
Activity Group:	Compliance Monitoring
Activity Type:	Inspection/Evaluation
Activity Status:	Not reported
Region Code:	09
Programmatic ID:	AIR CASDS0000607300313
Facility Registry ID:	110000478536
Air Operating Status Code:	OPR
Default Air Classification Code:	SMI
Air Program:	State Implementation Plan for National Primary and Secondary Ambient Air Quality Standards
Activity Date:	1999-03-18 00:00:00
Activity Status Date:	Not reported
Activity Group:	Compliance Monitoring
Activity Type:	Inspection/Evaluation
Activity Status:	Not reported
Region Code:	09
Programmatic ID:	AIR CASDS0000607300313
Facility Registry ID:	110000478536
Air Operating Status Code:	OPR
Default Air Classification Code:	SMI
Air Program:	State Implementation Plan for National Primary and Secondary Ambient Air Quality Standards
Activity Date:	2000-09-07 00:00:00
Activity Status Date:	Not reported
Activity Group:	Compliance Monitoring
Activity Type:	Inspection/Evaluation
Activity Status:	Not reported
Region Code:	09
Programmatic ID:	AIR CASDS0000607300313
Facility Registry ID:	110000478536
Air Operating Status Code:	OPR
Default Air Classification Code:	SMI
Air Program:	State Implementation Plan for National Primary and Secondary Ambient Air Quality Standards
Activity Date:	2001-09-24 00:00:00
Activity Status Date:	Not reported
Activity Group:	Compliance Monitoring
Activity Type:	Inspection/Evaluation
Activity Status:	Not reported
Region Code:	09
Programmatic ID:	AIR CASDS0000607300313
Facility Registry ID:	110000478536
Air Operating Status Code:	OPR
Default Air Classification Code:	SMI
Air Program:	State Implementation Plan for National Primary and Secondary Ambient Air Quality Standards
Activity Date:	2002-09-18 00:00:00
Activity Status Date:	Not reported
Activity Group:	Compliance Monitoring
Activity Type:	Inspection/Evaluation
Activity Status:	Not reported
Region Code:	09
Programmatic ID:	AIR CASDS0000607300313
Facility Registry ID:	110000478536

Database(s)

EDR ID Number EPA ID Number

#### **CHEMTRONICS INC (Continued)** 1000294639 OPR Air Operating Status Code: Default Air Classification Code: SMI Air Program: State Implementation Plan for National Primary and Secondary Ambient Air Quality Standards Activity Date: 2004-03-08 00:00:00 Activity Status Date: Not reported Activity Group: **Compliance Monitoring** Inspection/Evaluation Activity Type: Activity Status: Not reported Region Code: 09 AIR CASDS0000607300313 Programmatic ID: Facility Registry ID: 110000478536 Air Operating Status Code: OPR Default Air Classification Code: SMI Air Program: State Implementation Plan for National Primary and Secondary Ambient Air Quality Standards Activity Date: 2005-09-29 00:00:00 Activity Status Date: Not reported Activity Group: **Compliance Monitoring** Activity Type: Inspection/Evaluation Activity Status: Not reported Region Code: 09 Programmatic ID: AIR CASDS000607300313 Facility Registry ID: 110000478536 Air Operating Status Code: OPR Default Air Classification Code: SMI Air Program: State Implementation Plan for National Primary and Secondary Ambient Air Quality Standards Activity Date: 2007-07-16 00:00:00 Activity Status Date: Not reported Activity Group: **Compliance Monitoring** Activity Type: Inspection/Evaluation Activity Status: Not reported Region Code: 09 AIR CASDS0000607300313 Programmatic ID: Facility Registry ID: 110000478536 Air Operating Status Code: OPR Default Air Classification Code: SMI Air Program: State Implementation Plan for National Primary and Secondary Ambient Air Quality Standards Activity Date: 2008-03-28 00:00:00 Activity Status Date: Not reported **Compliance Monitoring** Activity Group: Activity Type: Inspection/Evaluation Activity Status: Not reported Region Code: 09 Programmatic ID: AIR CASDS0000607300313 Facility Registry ID: 110000478536 Air Operating Status Code: OPR Default Air Classification Code: SMI Air Program: State Implementation Plan for National Primary and Secondary Ambient Air Quality Standards Activity Date: 2009-03-26 00:00:00 Activity Status Date: Not reported Activity Group: **Compliance Monitoring** Activity Type: Inspection/Evaluation Activity Status: Not reported

Database(s)

EDR ID Number EPA ID Number

CHEMTRONICS INC (Continued)	1000294639
Region Code:	09
Programmatic ID:	AIR CASDS0000607300313
Facility Registry ID:	110000478536
Air Operating Status Code:	OPR
Default Air Classification Code:	SMI
Air Program:	State Implementation Plan for National Primary and Secondary Ambient Air Quality Standards
Activity Date:	2010-03-25 00:00:00
Activity Status Date:	Not reported
Activity Group:	Compliance Monitoring
Activity Type:	Inspection/Evaluation
Activity Status:	Not reported
Region Code:	09
Programmatic ID:	AIR CASDS0000607300313
Facility Registry ID:	110000478536
Air Operating Status Code:	OPR
Default Air Classification Code:	SMI
Air Program:	State Implementation Plan for National Primary and Secondary Ambient Air Quality Standards
Activity Date:	2011-03-24 00:00:00
Activity Status Date:	Not reported
Activity Group:	Compliance Monitoring
Activity Type:	Inspection/Evaluation
Activity Status:	Not reported
Region Code:	09
Programmatic ID:	AIR CASDS0000607300313
Facility Registry ID:	110000478536
Air Operating Status Code:	OPR
Default Air Classification Code:	SMI
Air Program: Activity Date:	State Implementation Plan for National Primary and Secondary Ambient Air Quality Standards 2012-03-22 00:00:00
Activity Status Date:	Not reported
Activity Group:	Compliance Monitoring
Activity Type:	Inspection/Evaluation
Activity Status:	Not reported
Region Code:	09
Programmatic ID:	AIR CASDS0000607300313
Facility Registry ID:	110000478536
Air Operating Status Code:	OPR
Default Air Classification Code:	SMI
Air Program: Activity Date:	State Implementation Plan for National Primary and Secondary Ambient Air Quality Standards 2013-03-28 00:00:00
Activity Status Date:	Not reported
Activity Group:	Compliance Monitoring
Activity Type:	Inspection/Evaluation
Activity Status:	Not reported
Region Code:	09
Programmatic ID:	AIR CASDS0000607300313
Facility Registry ID:	110000478536
Air Operating Status Code:	OPR
Default Air Classification Code:	SMI
Air Program:	State Implementation Plan for National Primary and Secondary Ambient Air Quality Standards
Activity Date:	2014-09-09 00:00:00
Activity Status Date:	Not reported
Activity Group:	Compliance Monitoring

Database(s)

EDR ID Number EPA ID Number

1000294639

#### CHEMTRONICS INC (Continued)

Activity Type: Inspection/Evaluation Activity Status: Not reported Region Code: 09 AIR CASDS0000607300313 Programmatic ID: Facility Registry ID: 110000478536 OPR Air Operating Status Code: Default Air Classification Code: SMI Air Program: State Implementation Plan for National Primary and Secondary Ambient Air Quality Standards Activity Date: 1992-02-19 00:00:00 Activity Status Date: 1992-02-19 00:00:00 Activity Group: **Enforcement Action** Activity Type: Administrative - Formal Activity Status: Final Order Issued Region Code: 09 Programmatic ID: AIR CASDS000607300313 Facility Registry ID: 110000478536 Air Operating Status Code: OPR Default Air Classification Code: SMI Air Program: State Implementation Plan for National Primary and Secondary Ambient Air Quality Standards Activity Date: 1993-02-19 00:00:00 1993-02-19 00:00:00 Activity Status Date: Activity Group: **Enforcement Action** Activity Type: Administrative - Formal Activity Status: Final Order Issued Region Code: 09 AIR CASDS0000607300313 Programmatic ID: Facility Registry ID: 110000478536 Air Operating Status Code: OPR Default Air Classification Code: SMI Air Program: State Implementation Plan for National Primary and Secondary Ambient Air Quality Standards Activity Date: 1992-11-01 00:00:00 Activity Status Date: 1992-11-01 00:00:00 Activity Group: **Enforcement Action** Activity Type: Administrative - Informal Activity Status: Achieved Region Code: 09 AIR CASDS0000607300313 Programmatic ID: 110000478536 Facility Registry ID: Air Operating Status Code: OPR Default Air Classification Code: SMI Air Program: State Implementation Plan for National Primary and Secondary Ambient Air Quality Standards Activity Date: 1994-01-26 00:00:00 Activity Status Date: 1994-01-26 00:00:00 Activity Group: **Enforcement Action** Activity Type: Administrative - Informal Activity Status: Achieved

NPDES:	
Name:	CHEMTRONICS
Address:	1150 W BRADLEY AVE
City,State,Zip:	EL CAJON, CA 92020
Facility Status:	Active

Database(s)

EDR ID Number EPA ID Number

### **CHEMTRONICS INC (Continued)**

NPDES Number: CAS000001 Region: 9 Agency Number: 0 Regulatory Measure ID: 218151 Place ID: Not reported Order Number: 97-03-DWQ 9 371000277 WDID: Regulatory Measure Type: Enrollee Program Type: Industrial Adoption Date Of Regulatory Measure: Not reported 03/06/1992 Effective Date Of Regulatory Measure: Termination Date Of Regulatory Measure: Not reported Expiration Date Of Regulatory Measure: Not reported **Discharge Address:** 1150 W Bradley Ave Discharge Name: **GKN** Aerospace Chem-tronics Inc **Discharge City:** El Cajon **Discharge State:** California Discharge Zip: 92020 Status: Not reported Status Date: Not reported **Operator Name:** Not reported **Operator Address:** Not reported Not reported **Operator City: Operator State:** Not reported Operator Zip: Not reported NPDES as of 03/2018: NPDES Number: CAS000001 Status: Active Agency Number: 0 Region: q Regulatory Measure ID: 218151 Order Number: 97-03-DWQ Regulatory Measure Type: Enrollee Place ID: Not reported 9 371000277 WDID: Program Type: Industrial Adoption Date Of Regulatory Measure: Not reported Effective Date Of Regulatory Measure: 03/06/1992 Expiration Date Of Regulatory Measure: Not reported Not reported Termination Date Of Regulatory Measure: GKN Aerospace Chem-tronics Inc Discharge Name: **Discharge Address:** 1150 W Bradley Ave **Discharge City:** El Cajon **Discharge State:** California Discharge Zip: 92020 **Received Date:** Not reported Processed Date: Not reported Status: Not reported Status Date: Not reported Place Size: Not reported Place Size Unit: Not reported Contact: Not reported Contact Title: Not reported Contact Phone: Not reported Contact Phone Ext: Not reported Contact Email: Not reported **Operator Name:** Not reported

Not reported

Database(s)

EDR ID Number EPA ID Number

### **CHEMTRONICS INC (Continued)**

**Operator Address:** 

**Operator City:** Operator State: Operator Zip: **Operator Contact: Operator Contact Title: Operator Contact Phone:** Operator Contact Phone Ext: Operator Contact Email: Operator Type: Developer: **Developer Address: Developer City: Developer State:** Developer Zip: **Developer Contact: Developer Contact Title:** Constype Linear Utility Ind: **Emergency Phone:** Emergency Phone Ext: Constype Above Ground Ind: Constype Below Ground Ind: Constype Cable Line Ind: Constype Comm Line Ind: Constype Commertial Ind: Constype Electrical Line Ind: Constype Gas Line Ind: Constype Industrial Ind: Constype Other Description: Constype Other Ind: Constype Recons Ind: Constype Residential Ind: Constype Transport Ind: Constype Utility Description: Constype Utility Ind: Constype Water Sewer Ind: Dir Discharge Uswater Ind: **Receiving Water Name:** Certifier: Certifier Title: Certification Date: Primary Sic: Secondary Sic: **Tertiary Sic:** NPDES Number: Status: Agency Number: Region: **Regulatory Measure ID:** Order Number: Regulatory Measure Type: Place ID: WDID: Program Type: Adoption Date Of Regulatory Measure: Effective Date Of Regulatory Measure:

Not reported 9 218151 Not reported Industrial Not reported

9 371000277

Not reported

Not reported

Not reported

Database(s)

EDR ID Number EPA ID Number

### **CHEMTRONICS INC (Continued)**

Expiration Date Of Regulatory Measure: Termination Date Of Regulatory Measure: Not reported Discharge Name: Discharge Address: **Discharge City: Discharge State:** Discharge Zip: Received Date: Processed Date: Status: Status Date: Place Size: Place Size Unit: Contact: Contact Title: Contact Phone: Contact Phone Ext: Contact Email: **Operator Name: Operator Address: Operator City: Operator State:** Operator Zip: **Operator Contact: Operator Contact Title: Operator Contact Phone: Operator Contact Phone Ext: Operator Contact Email:** Operator Type: Developer: Developer Address: **Developer City: Developer State:** Developer Zip: **Developer Contact:** Developer Contact Title: Constype Linear Utility Ind: **Emergency Phone:** Emergency Phone Ext: Constype Above Ground Ind: Constype Below Ground Ind: Constype Cable Line Ind: Constype Comm Line Ind: Constype Commertial Ind: Constype Electrical Line Ind: Constype Gas Line Ind: Constype Industrial Ind: Constype Other Description: Constype Other Ind: Constype Recons Ind: Constype Residential Ind: Constype Transport Ind: Constype Utility Description: Constype Utility Ind: Constype Water Sewer Ind: Dir Discharge Uswater Ind: **Receiving Water Name:** 

Not reported Not reported Not reported Not reported Not reported Not reported 05/09/2008 03/06/1992 Active 03/06/1992 25.4 Acres Randy Olms Sr Environmental Eng 619-258-5062 Not reported randy.olms@usa.gknaerospace.com **GKN** Aerospace Chem-tronics Inc 1150 W Bradley Ave El Cajon California 92020 Randy Olms Sr Environmental Eng 619-258-5062 Not reported randy.olms@usa.gknaerospace.com **Private Business** Not reported Not reported Not reported California Not reported Not reported Not reported Not reported 619-258-5062 Not reported Forester Creek

Database(s)

EDR ID Number EPA ID Number

#### **CHEMTRONICS INC (Continued)**

Certifier: Darren Levack VP and GM engine products west Certifier Title: Certification Date: 04-JUN-15 3724-Aircraft Engines and Engine Parts Primary Sic: Secondary Sic: Not reported Tertiary Sic: Not reported Name: CHEMTRONICS Address: 1150 W BRADLEY AVE City,State,Zip: EL CAJON, CA 92020 Facility Status: Not reported NPDES Number: Not reported Region: Not reported Agency Number: Not reported **Regulatory Measure ID:** Not reported Place ID: Not reported Not reported Order Number: WDID: 9 371000277 Regulatory Measure Type: Industrial Program Type: Not reported Adoption Date Of Regulatory Measure: Not reported Effective Date Of Regulatory Measure: Not reported Termination Date Of Regulatory Measure: Not reported Expiration Date Of Regulatory Measure: Not reported Discharge Address: Not reported **Discharge Name:** Not reported **Discharge City:** Not reported **Discharge State:** Not reported Discharge Zip: Not reported Status: Active Status Date: 03/06/1992 **Operator Name: GKN** Aerospace Chem-tronics Inc **Operator Address:** 1150 W Bradley Ave **Operator City:** El Cajon Operator State: California Operator Zip: 92020 NPDES as of 03/2018: CAS000001 NPDES Number: Status: Active Agency Number: 0 Region: 9 **Regulatory Measure ID:** 218151 97-03-DWQ Order Number: Regulatory Measure Type: Enrollee Place ID: Not reported WDID: 9 371000277 Program Type: Industrial Adoption Date Of Regulatory Measure: Not reported Effective Date Of Regulatory Measure: 03/06/1992 Expiration Date Of Regulatory Measure: Not reported Termination Date Of Regulatory Measure: Not reported Discharge Name: GKN Aerospace Chem-tronics Inc Discharge Address: 1150 W Bradley Ave **Discharge City:** El Cajon **Discharge State:** California Discharge Zip: 92020

Database(s)

EDR ID Number EPA ID Number

### **CHEMTRONICS INC (Continued)**

Received Date: Processed Date: Status: Status Date: Place Size: Place Size Unit: Contact: Contact Title: Contact Phone: Contact Phone Ext: Contact Email: **Operator Name: Operator Address: Operator City: Operator State:** Operator Zip: **Operator Contact: Operator Contact Title: Operator Contact Phone: Operator Contact Phone Ext: Operator Contact Email:** Operator Type: Developer: **Developer Address:** Developer City: Developer State: Developer Zip: **Developer Contact: Developer Contact Title:** Constype Linear Utility Ind: **Emergency Phone:** Emergency Phone Ext: Constype Above Ground Ind: Constype Below Ground Ind: Constype Cable Line Ind: Constype Comm Line Ind: Constype Commertial Ind: Constype Electrical Line Ind: Constype Gas Line Ind: Constype Industrial Ind: Constype Other Description: Constype Other Ind: Constype Recons Ind: Constype Residential Ind: Constype Transport Ind: Constype Utility Description: Constype Utility Ind: Constype Water Sewer Ind: Dir Discharge Uswater Ind: Receiving Water Name: Certifier: Certifier Title: Certification Date: Primary Sic: Secondary Sic: **Tertiary Sic:** 

Not reported Not reported

Database(s)

EDR ID Number EPA ID Number

### **CHEMTRONICS INC (Continued)**

NPDES Number: Status: Agency Number: Region: **Regulatory Measure ID:** Order Number: Regulatory Measure Type: Place ID: WDID: Program Type: Adoption Date Of Regulatory Measure: Effective Date Of Regulatory Measure: Expiration Date Of Regulatory Measure: Termination Date Of Regulatory Measure: Discharge Name: **Discharge Address: Discharge City: Discharge State:** Discharge Zip: Received Date: Processed Date: Status: Status Date: Place Size: Place Size Unit: Contact: Contact Title: Contact Phone: Contact Phone Ext: Contact Email: **Operator Name: Operator Address: Operator City: Operator State:** Operator Zip: **Operator Contact:** Operator Contact Title: **Operator Contact Phone: Operator Contact Phone Ext: Operator Contact Email:** Operator Type: Developer: **Developer Address: Developer City:** Developer State: Developer Zip: **Developer Contact: Developer Contact Title:** Constype Linear Utility Ind: **Emergency Phone:** Emergency Phone Ext: Constype Above Ground Ind: Constype Below Ground Ind: Constype Cable Line Ind: Constype Comm Line Ind: Constype Commertial Ind: Constype Electrical Line Ind:

Not reported Not reported Not reported 9 218151 Not reported Industrial Not reported 9 371000277 Not reported 05/09/2008 03/06/1992 Active 03/06/1992 25.4 Acres Randy Olms Sr Environmental Eng 619-258-5062 Not reported randy.olms@usa.gknaerospace.com GKN Aerospace Chem-tronics Inc 1150 W Bradley Ave El Cajon California 92020 Randy Olms Sr Environmental Eng 619-258-5062 Not reported randy.olms@usa.gknaerospace.com Private Business Not reported Not reported Not reported California Not reported Not reported Not reported Not reported 619-258-5062 Not reported Not reported Not reported Not reported Not reported Not reported Not reported

Not reported

Database(s)

EDR ID Number EPA ID Number

#### **CHEMTRONICS INC (Continued)**

Constype Gas Line Ind: Constype Industrial Ind: Constype Other Description: Constype Other Ind: Constype Recons Ind: Constype Residential Ind: Constype Transport Ind: Constype Utility Description: Constype Utility Ind: Constype Water Sewer Ind: Dir Discharge Uswater Ind: Receiving Water Name: Certifier: Certifier Title: Certification Date: Primary Sic: Secondary Sic: Tertiary Sic:

Not reported Y Forester Creek Darren Levack VP and GM engine products west 04-JUN-15 3724-Aircraft Engines and Engine Parts Not reported Not reported

### NOTIFY 65:

Name:	CHEM-TRONICS
Address:	1150 W. BRADLEY
City,State,Zip:	EL CAJON, CA 92020-1504
Date Reported:	Not reported
Staff Initials:	Not reported
Board File Number:	Not reported
Facility Type:	Not reported
Discharge Date:	Not reported
Issue Date:	Not reported
Incident Description:	Not reported

## CIWQS:

Name: Address: City,State,Zip: Agency: Agency Address: Place/Project Type: SIC/NAICS: Region: Program: **Regulatory Measure Status:** Regulatory Measure Type: Order Number: WDID: NPDES Number: Adoption Date: Effective Date: Termination Date: Expiration/Review Date: Design Flow: Major/Minor: Complexity: TTWQ: Enforcement Actions within 5 years:

CHEMTRONICS 1150 W BRADLEY AVE EL CAJON, CA 92020 **GKN** Aerospace Chem-tronics Inc 1150 W Bradley Ave, El Cajon, CA 92020 Industrial - Aircraft Engines and Engine Parts 3724 9 INDSTW Active Storm water industrial 2014-0057-DWQ 9 371000277 CAS000001 Not reported 03/06/1992 Not reported Not reported Not reported Not reported Not reported Not reported 0

Database(s)

EDR ID Number EPA ID Number

Violations within 5 years:	0
Latitude:	32.81684
Longitude:	-116.97801
CERS:	
Name:	CHEMTRONICS
Address:	1150 W BRADLEY AVE
City,State,Zip:	EL CAJON, CA 92020
Site ID:	529102
CERS ID:	214145
CERS Description:	Industrial Facility Storm Water
/iolations:	
Site ID:	529102
Site Name:	Chemtronics
Violation Date:	07-03-2000
Citation:	2014-0057-DWQ - Industrial General Permit
Violation Description:	Unauthorized Discharge
Violation Notes:	Chem-tronics spilled approximately 1,000 gallons of sodium hydroxide
violation redes.	to Forrester Creek because a sensor value on a tank malfunctioned
	allowing the tank to overflow. County Hazmat responded and reported
Violation Division	tank was overflowing 2 or 3 hours.
Violation Division:	Water Boards
Violation Program:	INDSTW
Violation Source:	SMARTS
Site ID:	529102
Site Name:	Chemtronics
Violation Date:	02-26-2002
Citation:	2014-0057-DWQ - Industrial General Permit
Violation Description:	SW - Deficient BMP Implementation
Violation Notes:	A. Discharge Prohibitions: potential non-storm water discharges
	observed throughout facility(unidentified yellow substance, leaking
	hose, coolant and sludge from wastewater treatment), inadequate
	containment for waste.
Violation Division:	Water Boards
Violation Program:	INDSTW
Violation Source:	SMARTS
Site ID:	529102 Characterization
Site Name:	Chemtronics
Violation Date:	02-26-2002
Citation:	2014-0057-DWQ - Industrial General Permit
Violation Description:	SW - Deficient BMP Implementation
Violation Notes:	Section B. MPRR: The sampling information required by B.3 and B.5 was
	incomplete
Violation Division:	Water Boards
Violation Program:	INDSTW
Violation Source:	SMARTS
Site ID:	529102
Site Name:	Chemtronics
Violation Date:	07-02-1999
Citation:	2014-0057-DWQ - Industrial General Permit
Violation Description:	SW - Deficient Report
Violation Notes:	Non-submittal of Annual Report. Due 7//1/1999
Violation Division:	Water Boards

Database(s)

EDR ID Number EPA ID Number

## CHEMTRONICS INC (Continued)

CHEMTRONICS INC (Continued)	100029463
Violation Program:	INDSTW
Violation Source:	SMARTS
Site ID:	529102
Site Name:	Chemtronics
Violation Date:	06-18-2002
Citation:	2014-0057-DWQ - Industrial General Permit
Violation Description:	Unauthorized Discharge
Violation Notes:	Violation of Section A: Inadequate SWPPP: unauthorized NSWD; Deficient BMPs: untreated oil spills and uncovered dismantling area
Violation Division:	Water Boards
Violation Program:	INDSTW
Violation Source:	SMARTS
Site ID:	529102
Site Name:	Chemtronics
Violation Date:	03-03-2004
Citation:	2014-0057-DWQ - Industrial General Permit
Violation Description:	SW - Deficient BMP Implementation
Violation Notes:	Issued NTC for deficient BMPs in violation of Effluent Limitation B.3
violation rules.	of the Permit. Correction to be completed by 4-3-04 and report of
	correction with revised SWPPP and BMPs are due on 4-8-04. GRF 3-24-04
Violation Division:	Water Boards
Violation Program:	INDSTW
Violation Source:	SMARTS
Site ID:	529102
Site Name:	Chemtronics
Violation Date:	02-26-2002
Citation:	2014-0057-DWQ - Industrial General Permit
Violation Description:	SW - Deficient BMP Implementation
Violation Notes:	Section A. SWPPP: BMPs stated in the SWPPP were not implemented at the
	facility
Violation Division:	Water Boards
Violation Program:	INDSTW
0	
Violation Source:	SMARTS
Site ID:	529102
Site Name:	Chemtronics
Violation Date:	12-11-2004
Citation:	2014-0057-DWQ - Industrial General Permit
Violation Description:	Unauthorized Discharge
Violation Notes:	On 12/11/04 a small amount of etching solution (nitric acid) spilled
	from the roof of chemtronics. Discharger notified DFG, OES, FWS.
	Reached Forrester Creek. Cleaned up by Chemtronics.
Violation Division:	Water Boards
Violation Program:	INDSTW
Violation Source:	SMARTS
Violation Source.	SWARTS
Evaluation:	
Eval General Type:	Compliance Evaluation Inspection
Eval Date:	02-26-2002
Violations Found:	No
Eval Type:	Industrial Storm Water Compliance Evaluation
Eval Notes:	Not reported
Eval Division:	Water Boards
	INDSTW
Eval Program:	

Database(s)

EDR ID Number EPA ID Number

#### **CHEMTRONICS INC (Continued)**

**Eval Source:** SMARTS Eval General Type: **Compliance Evaluation Inspection** Eval Date: 03-03-2004 Violations Found: No Industrial Storm Water Compliance Evaluation Eval Type: Eval Notes: Not reported Eval Division: Water Boards Eval Program: INDSTW Eval Source: SMARTS Eval General Type: **Case Development Inspection** Eval Date: 06-07-2002 Violations Found: No Eval Type: Industrial Storm Water Enforcement Follow-up **Eval Notes:** Not reported Eval Division: Water Boards Eval Program: INDSTW Eval Source: SMARTS **Enforcement Action:** Site ID: 529102 Site Name: Chemtronics Site Address: 1150 W BRADLEY AVE Site City: EL CAJON Site Zip: 92020 03-03-2004 Enf Action Date: Enf Action Type: Notice to Comply Enf Action Description: Notice to Comply Enf Action Notes: Issued Notice to Comply for deficient BMPs in violation of Permit's Effluent Violations B.3. Compliance to be achieved by 4-3-04 and report of correction to be received by 4-8-04 which should include a revised SWPPP with corrective BMPs. Enf Action Division: Water Boards Enf Action Program: INDSTW Enf Action Source: SMARTS Site ID: 529102 Site Name: Chemtronics 1150 W BRADLEY AVE Site Address: Site City: EL CAJON Site Zip: 92020 Enf Action Date: 06-07-2002 Enf Action Type: Notice to Comply Enf Action Description: Notice to Comply Enf Action Notes: Submit compliance report on correction plan by July 7,2002. Included in plan: Identify source of exceedance, revise SWPPP to provide improved BMPs, additon of aluminum to chemical monitoring Water Boards Enf Action Division: Enf Action Program: INDSTW Enf Action Source: SMARTS 529102 Site ID: Site Name: Chemtronics 1150 W BRADLEY AVE Site Address: Site City: EL CAJON Site Zip: 92020

Database(s)

EDR ID Number EPA ID Number

### **CHEMTRONICS INC (Continued)**

Enf Action Description:

Enf Action Date: Enf Action Type:

Enf Action Notes:

Enf Action Division:

Enf Action Program: Enf Action Source: 08-11-2000 Notice of Violation Notice of Violation Failure to submit the 99-2000 annual report Water Boards INDSTW SMARTS

#### Affiliation:

Affiliation Type Desc: Entity Name: Entity Title: Affiliation Address: Affiliation City: Affiliation State: Affiliation Country: Affiliation Zip: Affiliation Phone: Owner/Operator GKN Aerospace Chem-tronics Inc Operator 1150 W Bradley Ave El Cajon CA Not reported 92020 Not reported

Count: 0 records.

ORPHAN SUMMARY

 City
 EDR ID
 Site Name
 Site Address

Zip Database(s)

NO SITES FOUND

To maintain currency of the following federal and state databases, EDR contacts the appropriate governmental agency on a monthly or quarterly basis, as required.

**Number of Days to Update:** Provides confirmation that EDR is reporting records that have been updated within 90 days from the date the government agency made the information available to the public.

## STANDARD ENVIRONMENTAL RECORDS

### Federal NPL site list

#### NPL: National Priority List

National Priorities List (Superfund). The NPL is a subset of CERCLIS and identifies over 1,200 sites for priority cleanup under the Superfund Program. NPL sites may encompass relatively large areas. As such, EDR provides polygon coverage for over 1,000 NPL site boundaries produced by EPA's Environmental Photographic Interpretation Center (EPIC) and regional EPA offices.

Date of Government Version: 04/27/2020 Date Data Arrived at EDR: 05/06/2020 Date Made Active in Reports: 05/28/2020 Number of Days to Update: 22 Source: EPA Telephone: N/A Last EDR Contact: 06/30/2020 Next Scheduled EDR Contact: 10/12/2020 Data Release Frequency: Quarterly

NPL Site Boundaries

Sources:

EPA's Environmental Photographic Interpretation Center (EPIC) Telephone: 202-564-7333

EPA Region 1 Telephone 617-918-1143

EPA Region 3 Telephone 215-814-5418

EPA Region 4 Telephone 404-562-8033

EPA Region 5 Telephone 312-886-6686

EPA Region 10 Telephone 206-553-8665 EPA Region 6 Telephone: 214-655-6659

EPA Region 7 Telephone: 913-551-7247

EPA Region 8 Telephone: 303-312-6774

EPA Region 9 Telephone: 415-947-4246

### Proposed NPL: Proposed National Priority List Sites

A site that has been proposed for listing on the National Priorities List through the issuance of a proposed rule in the Federal Register. EPA then accepts public comments on the site, responds to the comments, and places on the NPL those sites that continue to meet the requirements for listing.

Date of Government Version: 04/27/2020 Date Data Arrived at EDR: 05/06/2020 Date Made Active in Reports: 05/28/2020 Number of Days to Update: 22 Source: EPA Telephone: N/A Last EDR Contact: 06/30/2020 Next Scheduled EDR Contact: 10/12/2020 Data Release Frequency: Quarterly

NPL LIENS: Federal Superfund Liens

Federal Superfund Liens. Under the authority granted the USEPA by CERCLA of 1980, the USEPA has the authority to file liens against real property in order to recover remedial action expenditures or when the property owner received notification of potential liability. USEPA compiles a listing of filed notices of Superfund Liens.

Date of Government Version: 10/15/1991 Date Data Arrived at EDR: 02/02/1994 Date Made Active in Reports: 03/30/1994 Number of Days to Update: 56 Source: EPA Telephone: 202-564-4267 Last EDR Contact: 08/15/2011 Next Scheduled EDR Contact: 11/28/2011 Data Release Frequency: No Update Planned

## Federal Delisted NPL site list

Delisted NPL: National Priority List Deletions

The National Oil and Hazardous Substances Pollution Contingency Plan (NCP) establishes the criteria that the EPA uses to delete sites from the NPL. In accordance with 40 CFR 300.425.(e), sites may be deleted from the NPL where no further response is appropriate.

Date of Government Version: 04/27/2020 Date Data Arrived at EDR: 05/06/2020 Date Made Active in Reports: 05/28/2020 Number of Days to Update: 22 Source: EPA Telephone: N/A Last EDR Contact: 06/30/2020 Next Scheduled EDR Contact: 10/12/2020 Data Release Frequency: Quarterly

## Federal CERCLIS list

FEDERAL FACILITY: Federal Facility Site Information listing

A listing of National Priority List (NPL) and Base Realignment and Closure (BRAC) sites found in the Comprehensive Environmental Response, Compensation and Liability Information System (CERCLIS) Database where EPA Federal Facilities Restoration and Reuse Office is involved in cleanup activities.

Date of Government Version: 04/03/2019 Date Data Arrived at EDR: 04/05/2019 Date Made Active in Reports: 05/14/2019 Number of Days to Update: 39 Source: Environmental Protection Agency Telephone: 703-603-8704 Last EDR Contact: 07/02/2020 Next Scheduled EDR Contact: 10/12/2020 Data Release Frequency: Varies

### SEMS: Superfund Enterprise Management System

SEMS (Superfund Enterprise Management System) tracks hazardous waste sites, potentially hazardous waste sites, and remedial activities performed in support of EPA's Superfund Program across the United States. The list was formerly know as CERCLIS, renamed to SEMS by the EPA in 2015. The list contains data on potentially hazardous waste sites that have been reported to the USEPA by states, municipalities, private companies and private persons, pursuant to Section 103 of the Comprehensive Environmental Response, Compensation, and Liability Act (CERCLA). This dataset also contains sites which are either proposed to or on the National Priorities List (NPL) and the sites which are in the screening and assessment phase for possible inclusion on the NPL.

Date of Government Version: 04/27/2020 Date Data Arrived at EDR: 05/06/2020 Date Made Active in Reports: 05/28/2020 Number of Days to Update: 22 Source: EPA Telephone: 800-424-9346 Last EDR Contact: 07/17/2020 Next Scheduled EDR Contact: 10/26/2020 Data Release Frequency: Quarterly

### Federal CERCLIS NFRAP site list

SEMS-ARCHIVE: Superfund Enterprise Management System Archive

SEMS-ARCHIVE (Superfund Enterprise Management System Archive) tracks sites that have no further interest under the Federal Superfund Program based on available information. The list was formerly known as the CERCLIS-NFRAP, renamed to SEMS ARCHIVE by the EPA in 2015. EPA may perform a minimal level of assessment work at a site while it is archived if site conditions change and/or new information becomes available. Archived sites have been removed and archived from the inventory of SEMS sites. Archived status indicates that, to the best of EPA's knowledge, assessment at a site has been completed and that EPA has determined no further steps will be taken to list the site on the National Priorities List (NPL), unless information indicates this decision was not appropriate or other considerations require a recommendation for listing at a later time. The decision does not necessarily mean that there is no hazard associated with a given site; it only means that. based upon available information, the location is not judged to be potential NPL site.

Date of Government Version: 04/27/2020 Date Data Arrived at EDR: 05/06/2020 Date Made Active in Reports: 05/28/2020 Number of Days to Update: 22

Source: EPA Telephone: 800-424-9346 Last EDR Contact: 07/17/2020 Next Scheduled EDR Contact: 10/26/2020 Data Release Frequency: Quarterly

## Federal RCRA CORRACTS facilities list

CORRACTS: Corrective Action Report

CORRACTS identifies hazardous waste handlers with RCRA corrective action activity.

Date of Government Version: 03/23/2020	Source: EPA
Date Data Arrived at EDR: 03/25/2020	Telephone: 800-424-9346
Date Made Active in Reports: 05/21/2020	Last EDR Contact: 06/22/2020
Number of Days to Update: 57	Next Scheduled EDR Contact: 10/05/2020
	Data Release Frequency: Quarterly

## Federal RCRA non-CORRACTS TSD facilities list

RCRA-TSDF: RCRA - Treatment, Storage and Disposal

RCRAInfo is EPA's comprehensive information system, providing access to data supporting the Resource Conservation and Recovery Act (RCRA) of 1976 and the Hazardous and Solid Waste Amendments (HSWA) of 1984. The database includes selective information on sites which generate, transport, store, treat and/or dispose of hazardous waste as defined by the Resource Conservation and Recovery Act (RCRA). Transporters are individuals or entities that move hazardous waste from the generator offsite to a facility that can recycle, treat, store, or dispose of the waste. TSDFs treat, store, or dispose of the waste.

Date of Government Version: 03/23/2020 Date Data Arrived at EDR: 03/25/2020 Date Made Active in Reports: 05/21/2020 Number of Days to Update: 57

Source: Environmental Protection Agency Telephone: (415) 495-8895 Last EDR Contact: 06/22/2020 Next Scheduled EDR Contact: 10/05/2020 Data Release Frequency: Quarterly

### Federal RCRA generators list

## RCRA-LQG: RCRA - Large Quantity Generators

RCRAInfo is EPA's comprehensive information system, providing access to data supporting the Resource Conservation and Recovery Act (RCRA) of 1976 and the Hazardous and Solid Waste Amendments (HSWA) of 1984. The database includes selective information on sites which generate, transport, store, treat and/or dispose of hazardous waste as defined by the Resource Conservation and Recovery Act (RCRA). Large quantity generators (LQGs) generate over 1,000 kilograms (kg) of hazardous waste, or over 1 kg of acutely hazardous waste per month.

Date of Government Version: 03/23/2020 Date Data Arrived at EDR: 03/25/2020 Date Made Active in Reports: 05/21/2020 Number of Days to Update: 57

Source: Environmental Protection Agency Telephone: (415) 495-8895 Last EDR Contact: 06/22/2020 Next Scheduled EDR Contact: 10/05/2020 Data Release Frequency: Quarterly

### RCRA-SQG: RCRA - Small Quantity Generators

RCRAInfo is EPA's comprehensive information system, providing access to data supporting the Resource Conservation and Recovery Act (RCRA) of 1976 and the Hazardous and Solid Waste Amendments (HSWA) of 1984. The database includes selective information on sites which generate, transport, store, treat and/or dispose of hazardous waste as defined by the Resource Conservation and Recovery Act (RCRA). Small quantity generators (SQGs) generate between 100 kg and 1,000 kg of hazardous waste per month.

Date of Government Version: 03/23/2020 Date Data Arrived at EDR: 03/25/2020 Date Made Active in Reports: 05/21/2020 Number of Days to Update: 57 Source: Environmental Protection Agency Telephone: (415) 495-8895 Last EDR Contact: 06/22/2020 Next Scheduled EDR Contact: 10/05/2020 Data Release Frequency: Quarterly

RCRA-VSQG: RCRA - Very Small Quantity Generators (Formerly Conditionally Exempt Small Quantity Generators) RCRAInfo is EPA's comprehensive information system, providing access to data supporting the Resource Conservation and Recovery Act (RCRA) of 1976 and the Hazardous and Solid Waste Amendments (HSWA) of 1984. The database includes selective information on sites which generate, transport, store, treat and/or dispose of hazardous waste as defined by the Resource Conservation and Recovery Act (RCRA). Very small quantity generators (VSQGs) generate less than 100 kg of hazardous waste, or less than 1 kg of acutely hazardous waste per month.

Date of Government Version: 03/23/2020 Date Data Arrived at EDR: 03/25/2020 Date Made Active in Reports: 05/21/2020 Number of Days to Update: 57 Source: Environmental Protection Agency Telephone: (415) 495-8895 Last EDR Contact: 06/22/2020 Next Scheduled EDR Contact: 10/05/2020 Data Release Frequency: Quarterly

### Federal institutional controls / engineering controls registries

### LUCIS: Land Use Control Information System

LUCIS contains records of land use control information pertaining to the former Navy Base Realignment and Closure properties.

Date of Government Version: 05/15/2020Source: Department of the NavyDate Data Arrived at EDR: 05/19/2020Telephone: 843-820-7326Date Made Active in Reports: 06/18/2020Last EDR Contact: 05/14/2020Number of Days to Update: 30Next Scheduled EDR Contact: 08/24/2020Data Release Frequency: Varies

## US ENG CONTROLS: Engineering Controls Sites List

A listing of sites with engineering controls in place. Engineering controls include various forms of caps, building foundations, liners, and treatment methods to create pathway elimination for regulated substances to enter environmental media or effect human health.

Date of Government Version: 02/13/2020	Source: Environmental Protection Agency
Date Data Arrived at EDR: 02/20/2020	Telephone: 703-603-0695
Date Made Active in Reports: 05/15/2020	Last EDR Contact: 05/15/2020
Number of Days to Update: 85	Next Scheduled EDR Contact: 09/07/2020
	Data Release Frequency: Varies

## US INST CONTROLS: Institutional Controls Sites List

A listing of sites with institutional controls in place. Institutional controls include administrative measures, such as groundwater use restrictions, construction restrictions, property use restrictions, and post remediation care requirements intended to prevent exposure to contaminants remaining on site. Deed restrictions are generally required as part of the institutional controls.

Date of Government Version: 02/13/2020SDate Data Arrived at EDR: 02/20/2020DDate Made Active in Reports: 05/15/2020DNumber of Days to Update: 85N

Source: Environmental Protection Agency Telephone: 703-603-0695 Last EDR Contact: 05/15/2020 Next Scheduled EDR Contact: 09/07/2020 Data Release Frequency: Varies

### Federal ERNS list

ERNS: Emergency Response Notification System

Emergency Response Notification System. ERNS records and stores information on reported releases of oil and hazardous substances.

Date of Government Version: 03/22/2020 Date Data Arrived at EDR: 03/24/2020 Date Made Active in Reports: 06/18/2020 Number of Days to Update: 86 Source: National Response Center, United States Coast Guard Telephone: 202-267-2180 Last EDR Contact: 06/22/2020 Next Scheduled EDR Contact: 10/05/2020 Data Release Frequency: Quarterly

## State- and tribal - equivalent NPL

### **RESPONSE:** State Response Sites

Identifies confirmed release sites where DTSC is involved in remediation, either in a lead or oversight capacity. These confirmed release sites are generally high-priority and high potential risk.

Date of Government Version: 04/27/2020	Source: Department of Toxic Substances Control
Date Data Arrived at EDR: 04/28/2020	Telephone: 916-323-3400
Date Made Active in Reports: 07/13/2020	Last EDR Contact: 04/28/2020
Number of Days to Update: 76	Next Scheduled EDR Contact: 08/10/2020
	Data Release Frequency: Quarterly

### State- and tribal - equivalent CERCLIS

### ENVIROSTOR: EnviroStor Database

The Department of Toxic Substances Control's (DTSC's) Site Mitigation and Brownfields Reuse Program's (SMBRP's) EnviroStor database identifes sites that have known contamination or sites for which there may be reasons to investigate further. The database includes the following site types: Federal Superfund sites (National Priorities List (NPL)); State Response, including Military Facilities and State Superfund; Voluntary Cleanup; and School sites. EnviroStor provides similar information to the information that was available in CalSites, and provides additional site information, including, but not limited to, identification of formerly-contaminated properties that have been released for reuse, properties where environmental deed restrictions have been recorded to prevent inappropriate land uses, and risk characterization information that is used to assess potential impacts to public health and the environment at contaminated sites.

Date of Government Version: 04/27/2020 Date Data Arrived at EDR: 04/28/2020 Date Made Active in Reports: 07/13/2020 Number of Days to Update: 76 Source: Department of Toxic Substances Control Telephone: 916-323-3400 Last EDR Contact: 04/28/2020 Next Scheduled EDR Contact: 08/10/2020 Data Release Frequency: Quarterly

## State and tribal landfill and/or solid waste disposal site lists

### SWF/LF (SWIS): Solid Waste Information System

Active, Closed and Inactive Landfills. SWF/LF records typically contain an inventory of solid waste disposal facilities or landfills. These may be active or i nactive facilities or open dumps that failed to meet RCRA Section 4004 criteria for solid waste landfills or disposal sites.

Date of Government Version: 02/10/2020 Date Data Arrived at EDR: 02/11/2020 Date Made Active in Reports: 04/20/2020 Number of Days to Update: 69 Source: Department of Resources Recycling and Recovery Telephone: 916-341-6320 Last EDR Contact: 05/12/2020 Next Scheduled EDR Contact: 08/24/2020 Data Release Frequency: Quarterly

#### State and tribal leaking storage tank lists

LUST REG 9: Leaking Underground Storage Tanl Orange, Riverside, San Diego counties. For i Control Board's LUST database.	k Report more current information, please refer to the State Water Resources
Date of Government Version: 03/01/2001 Date Data Arrived at EDR: 04/23/2001 Date Made Active in Reports: 05/21/2001 Number of Days to Update: 28	Source: California Regional Water Quality Control Board San Diego Region (9) Telephone: 858-637-5595 Last EDR Contact: 09/26/2011 Next Scheduled EDR Contact: 01/09/2012 Data Release Frequency: No Update Planned
LUST REG 4: Underground Storage Tank Leak Li Los Angeles, Ventura counties. For more cur Board's LUST database.	ist rrent information, please refer to the State Water Resources Control
Date of Government Version: 09/07/2004 Date Data Arrived at EDR: 09/07/2004 Date Made Active in Reports: 10/12/2004 Number of Days to Update: 35	Source: California Regional Water Quality Control Board Los Angeles Region (4) Telephone: 213-576-6710 Last EDR Contact: 09/06/2011 Next Scheduled EDR Contact: 12/19/2011 Data Release Frequency: No Update Planned
	EOTRACKER) Sites included in GeoTracker. GeoTracker is the Water Boards data management ential to impact, water quality in California, with emphasis on groundwater.
Date of Government Version: 05/13/2020 Date Data Arrived at EDR: 05/13/2020 Date Made Active in Reports: 05/15/2020 Number of Days to Update: 2	Source: State Water Resources Control Board Telephone: see region list Last EDR Contact: 06/09/2020 Next Scheduled EDR Contact: 09/21/2020 Data Release Frequency: Quarterly
LUST REG 1: Active Toxic Site Investigation Del Norte, Humboldt, Lake, Mendocino, Mod please refer to the State Water Resources Co	oc, Siskiyou, Sonoma, Trinity counties. For more current information, ontrol Board's LUST database.
Date of Government Version: 02/01/2001 Date Data Arrived at EDR: 02/28/2001 Date Made Active in Reports: 03/29/2001 Number of Days to Update: 29	Source: California Regional Water Quality Control Board North Coast (1) Telephone: 707-570-3769 Last EDR Contact: 08/01/2011 Next Scheduled EDR Contact: 11/14/2011 Data Release Frequency: No Update Planned
LUST REG 2: Fuel Leak List Leaking Underground Storage Tank locations Clara, Solano, Sonoma counties.	s. Alameda, Contra Costa, Marin, Napa, San Francisco, San Mateo, Santa
Date of Government Version: 09/30/2004 Date Data Arrived at EDR: 10/20/2004 Date Made Active in Reports: 11/19/2004 Number of Days to Update: 30	Source: California Regional Water Quality Control Board San Francisco Bay Region (2) Telephone: 510-622-2433 Last EDR Contact: 09/19/2011 Next Scheduled EDR Contact: 01/02/2012 Data Release Frequency: No Update Planned
LUST REG 6L: Leaking Underground Storage Tar For more current information, please refer to	nk Case Listing the State Water Resources Control Board's LUST database.
Date of Government Version: 09/09/2003 Date Data Arrived at EDR: 09/10/2003 Date Made Active in Reports: 10/07/2003 Number of Days to Update: 27	Source: California Regional Water Quality Control Board Lahontan Region (6) Telephone: 530-542-5572 Last EDR Contact: 09/12/2011 Next Scheduled EDR Contact: 12/26/2011 Data Release Frequency: No Lindate Planned

Data Release Frequency: No Update Planned

Data of Covernment Version, 05/10/2002	Source: California Regional Water Quality Control Roard Control Coast Design (2)
Date of Government Version: 05/19/2003 Date Data Arrived at EDR: 05/19/2003 Date Made Active in Reports: 06/02/2003 Number of Days to Update: 14	Source: California Regional Water Quality Control Board Central Coast Region (3) Telephone: 805-542-4786 Last EDR Contact: 07/18/2011 Next Scheduled EDR Contact: 10/31/2011 Data Release Frequency: No Update Planned
LUST REG 8: Leaking Underground Storage Tank California Regional Water Quality Control Board's to the State Water Resources Control Board's	ard Santa Ana Region (8). For more current information, please refer
Date of Government Version: 02/14/2005 Date Data Arrived at EDR: 02/15/2005 Date Made Active in Reports: 03/28/2005 Number of Days to Update: 41	Source: California Regional Water Quality Control Board Santa Ana Region (8) Telephone: 909-782-4496 Last EDR Contact: 08/15/2011 Next Scheduled EDR Contact: 11/28/2011 Data Release Frequency: No Update Planned
UST REG 7: Leaking Underground Storage Tank Leaking Underground Storage Tank locations	Case Listing . Imperial, Riverside, San Diego, Santa Barbara counties.
Date of Government Version: 02/26/2004 Date Data Arrived at EDR: 02/26/2004 Date Made Active in Reports: 03/24/2004 Number of Days to Update: 27	Source: California Regional Water Quality Control Board Colorado River Basin Region (7 Telephone: 760-776-8943 Last EDR Contact: 08/01/2011 Next Scheduled EDR Contact: 11/14/2011 Data Release Frequency: No Update Planned
Dorado, Fresno, Glenn, Kern, Kings, Lake, La	: Database s. Alameda, Alpine, Amador, Butte, Colusa, Contra Costa, Calveras, El assen, Madera, Mariposa, Merced, Modoc, Napa, Nevada, Placer, Plumas, tanislaus, Sutter, Tehama, Tulare, Tuolumne, Yolo, Yuba counties.
Date of Government Version: 07/01/2008 Date Data Arrived at EDR: 07/22/2008 Date Made Active in Reports: 07/31/2008 Number of Days to Update: 9	Source: California Regional Water Quality Control Board Central Valley Region (5) Telephone: 916-464-4834 Last EDR Contact: 07/01/2011 Next Scheduled EDR Contact: 10/17/2011 Data Release Frequency: No Update Planned
UST REG 6V: Leaking Underground Storage Tar Leaking Underground Storage Tank locations	nk Case Listing 5. Inyo, Kern, Los Angeles, Mono, San Bernardino counties.
Date of Government Version: 06/07/2005 Date Data Arrived at EDR: 06/07/2005 Date Made Active in Reports: 06/29/2005 Number of Days to Update: 22	Source: California Regional Water Quality Control Board Victorville Branch Office (6) Telephone: 760-241-7365 Last EDR Contact: 09/12/2011 Next Scheduled EDR Contact: 12/26/2011 Data Release Frequency: No Update Planned
NDIAN LUST R1: Leaking Underground Storage A listing of leaking underground storage tank	
Date of Government Version: 10/01/2019 Date Data Arrived at EDR: 12/04/2019 Date Made Active in Reports: 02/10/2020 Number of Days to Update: 68	Source: EPA Region 1 Telephone: 617-918-1313 Last EDR Contact: 05/20/2020 Next Scheduled EDR Contact: 08/03/2020

LUSTs on Indian land in New Mexico and Oklahoma.

	Date of Government Version: 10/02/2019 Date Data Arrived at EDR: 12/04/2019 Date Made Active in Reports: 02/10/2020 Number of Days to Update: 68	Source: EPA Region 6 Telephone: 214-665-6597 Last EDR Contact: 05/20/2020 Next Scheduled EDR Contact: 08/03/2020 Data Release Frequency: Varies
IN	DIAN LUST R5: Leaking Underground Storage T Leaking underground storage tanks located or	ัanks on Indian Land า Indian Land in Michigan, Minnesota and Wisconsin.
	Date of Government Version: 10/01/2019 Date Data Arrived at EDR: 12/04/2019 Date Made Active in Reports: 02/10/2020 Number of Days to Update: 68	Source: EPA, Region 5 Telephone: 312-886-7439 Last EDR Contact: 05/20/2020 Next Scheduled EDR Contact: 08/03/2020 Data Release Frequency: Varies
IN	DIAN LUST R7: Leaking Underground Storage T LUSTs on Indian land in Iowa, Kansas, and No	
	Date of Government Version: 10/15/2019 Date Data Arrived at EDR: 12/17/2019 Date Made Active in Reports: 02/10/2020 Number of Days to Update: 55	Source: EPA Region 7 Telephone: 913-551-7003 Last EDR Contact: 05/20/2020 Next Scheduled EDR Contact: 08/03/2020 Data Release Frequency: Varies
IN	DIAN LUST R4: Leaking Underground Storage T LUSTs on Indian land in Florida, Mississippi a	
	Date of Government Version: 10/10/2019 Date Data Arrived at EDR: 12/05/2019 Date Made Active in Reports: 02/10/2020 Number of Days to Update: 67	Source: EPA Region 4 Telephone: 404-562-8677 Last EDR Contact: 05/20/2020 Next Scheduled EDR Contact: 08/03/2020 Data Release Frequency: Varies
IN	DIAN LUST R10: Leaking Underground Storage LUSTs on Indian land in Alaska, Idaho, Orego	
	Date of Government Version: 10/11/2019 Date Data Arrived at EDR: 12/04/2019 Date Made Active in Reports: 02/10/2020 Number of Days to Update: 68	Source: EPA Region 10 Telephone: 206-553-2857 Last EDR Contact: 05/20/2020 Next Scheduled EDR Contact: 08/03/2020 Data Release Frequency: Varies
IN	DIAN LUST R8: Leaking Underground Storage T LUSTs on Indian land in Colorado, Montana, N	anks on Indian Land North Dakota, South Dakota, Utah and Wyoming.
	Date of Government Version: 10/03/2019 Date Data Arrived at EDR: 12/04/2019 Date Made Active in Reports: 02/14/2020 Number of Days to Update: 72	Source: EPA Region 8 Telephone: 303-312-6271 Last EDR Contact: 05/20/2020 Next Scheduled EDR Contact: 08/03/2020 Data Release Frequency: Varies
IN	DIAN LUST R9: Leaking Underground Storage T LUSTs on Indian land in Arizona, California, N	
	Date of Government Version: 10/04/2019 Date Data Arrived at EDR: 12/04/2019 Date Made Active in Reports: 02/27/2020 Number of Days to Update: 85	Source: Environmental Protection Agency Telephone: 415-972-3372 Last EDR Contact: 05/20/2020 Next Scheduled EDR Contact: 08/03/2020 Data Release Erequency: Varies

Data Release Frequency: Varies

## CPS-SLIC: Statewide SLIC Cases (GEOTRACKER)

Cleanup Program Sites (CPS; also known as Site Cleanups [SC] and formerly known as Spills, Leaks, Investigations, and Cleanups [SLIC] sites) included in GeoTracker. GeoTracker is the Water Boards data management system for sites that impact, or have the potential to impact, water quality in California, with emphasis on groundwater.

sites that impact, of have the potential to impa	det, water quality in Gamornia, with emphasis on groundwater.	
Date of Government Version: 05/13/2020 Date Data Arrived at EDR: 05/13/2020 Date Made Active in Reports: 05/14/2020 Number of Days to Update: 1	Source: State Water Resources Control Board Telephone: 866-480-1028 Last EDR Contact: 06/09/2020 Next Scheduled EDR Contact: 09/21/2020 Data Release Frequency: Varies	
SLIC REG 1: Active Toxic Site Investigations The SLIC (Spills, Leaks, Investigations and C from spills, leaks, and similar discharges.	leanup) program is designed to protect and restore water quality	
Date of Government Version: 04/03/2003 Date Data Arrived at EDR: 04/07/2003 Date Made Active in Reports: 04/25/2003 Number of Days to Update: 18	Source: California Regional Water Quality Control Board, North Coast Region (1) Telephone: 707-576-2220 Last EDR Contact: 08/01/2011 Next Scheduled EDR Contact: 11/14/2011 Data Release Frequency: No Update Planned	
SLIC REG 2: Spills, Leaks, Investigation & Cleanu The SLIC (Spills, Leaks, Investigations and C from spills, leaks, and similar discharges.	p Cost Recovery Listing leanup) program is designed to protect and restore water quality	
Date of Government Version: 09/30/2004 Date Data Arrived at EDR: 10/20/2004 Date Made Active in Reports: 11/19/2004 Number of Days to Update: 30	Source: Regional Water Quality Control Board San Francisco Bay Region (2) Telephone: 510-286-0457 Last EDR Contact: 09/19/2011 Next Scheduled EDR Contact: 01/02/2012 Data Release Frequency: No Update Planned	
SLIC REG 3: Spills, Leaks, Investigation & Cleanup Cost Recovery Listing The SLIC (Spills, Leaks, Investigations and Cleanup) program is designed to protect and restore water quality from spills, leaks, and similar discharges.		
Date of Government Version: 05/18/2006 Date Data Arrived at EDR: 05/18/2006 Date Made Active in Reports: 06/15/2006 Number of Days to Update: 28	Source: California Regional Water Quality Control Board Central Coast Region (3) Telephone: 805-549-3147 Last EDR Contact: 07/18/2011 Next Scheduled EDR Contact: 10/31/2011 Data Release Frequency: No Update Planned	
SLIC REG 4: Spills, Leaks, Investigation & Cleanu The SLIC (Spills, Leaks, Investigations and C from spills, leaks, and similar discharges.	p Cost Recovery Listing leanup) program is designed to protect and restore water quality	
Date of Government Version: 11/17/2004 Date Data Arrived at EDR: 11/18/2004 Date Made Active in Reports: 01/04/2005 Number of Days to Update: 47	Source: Region Water Quality Control Board Los Angeles Region (4) Telephone: 213-576-6600 Last EDR Contact: 07/01/2011 Next Scheduled EDR Contact: 10/17/2011 Data Release Frequency: No Update Planned	
SLIC REG 5: Spills, Leaks, Investigation & Cleanu The SLIC (Spills, Leaks, Investigations and C from spills, leaks, and similar discharges.	p Cost Recovery Listing leanup) program is designed to protect and restore water quality	
Date of Government Version: 04/01/2005 Date Data Arrived at EDR: 04/05/2005 Date Made Active in Reports: 04/21/2005 Number of Days to Update: 16	Source: Regional Water Quality Control Board Central Valley Region (5) Telephone: 916-464-3291 Last EDR Contact: 09/12/2011 Next Scheduled EDR Contact: 12/26/2011 Data Release Frequency: No Update Planned	

SLIC REG 6V: Spills, Leaks, Investigation & Clear The SLIC (Spills, Leaks, Investigations and C from spills, leaks, and similar discharges.	nup Cost Recovery Listing cleanup) program is designed to protect and restore water quality
Date of Government Version: 05/24/2005 Date Data Arrived at EDR: 05/25/2005 Date Made Active in Reports: 06/16/2005 Number of Days to Update: 22	Source: Regional Water Quality Control Board, Victorville Branch Telephone: 619-241-6583 Last EDR Contact: 08/15/2011 Next Scheduled EDR Contact: 11/28/2011 Data Release Frequency: No Update Planned
SLIC REG 6L: SLIC Sites The SLIC (Spills, Leaks, Investigations and C from spills, leaks, and similar discharges.	cleanup) program is designed to protect and restore water quality
Date of Government Version: 09/07/2004 Date Data Arrived at EDR: 09/07/2004 Date Made Active in Reports: 10/12/2004 Number of Days to Update: 35	Source: California Regional Water Quality Control Board, Lahontan Region Telephone: 530-542-5574 Last EDR Contact: 08/15/2011 Next Scheduled EDR Contact: 11/28/2011 Data Release Frequency: No Update Planned
SLIC REG 7: SLIC List The SLIC (Spills, Leaks, Investigations and C from spills, leaks, and similar discharges.	cleanup) program is designed to protect and restore water quality
Date of Government Version: 11/24/2004 Date Data Arrived at EDR: 11/29/2004 Date Made Active in Reports: 01/04/2005 Number of Days to Update: 36	Source: California Regional Quality Control Board, Colorado River Basin Region Telephone: 760-346-7491 Last EDR Contact: 08/01/2011 Next Scheduled EDR Contact: 11/14/2011 Data Release Frequency: No Update Planned
SLIC REG 8: Spills, Leaks, Investigation & Cleanu The SLIC (Spills, Leaks, Investigations and C from spills, leaks, and similar discharges.	p Cost Recovery Listing leanup) program is designed to protect and restore water quality
Date of Government Version: 04/03/2008 Date Data Arrived at EDR: 04/03/2008 Date Made Active in Reports: 04/14/2008 Number of Days to Update: 11	Source: California Region Water Quality Control Board Santa Ana Region (8) Telephone: 951-782-3298 Last EDR Contact: 09/12/2011 Next Scheduled EDR Contact: 12/26/2011 Data Release Frequency: No Update Planned
SLIC REG 9: Spills, Leaks, Investigation & Cleanu The SLIC (Spills, Leaks, Investigations and C from spills, leaks, and similar discharges.	p Cost Recovery Listing leanup) program is designed to protect and restore water quality
Date of Government Version: 09/10/2007 Date Data Arrived at EDR: 09/11/2007 Date Made Active in Reports: 09/28/2007 Number of Days to Update: 17	Source: California Regional Water Quality Control Board San Diego Region (9) Telephone: 858-467-2980 Last EDR Contact: 08/08/2011 Next Scheduled EDR Contact: 11/21/2011 Data Release Frequency: No Update Planned
State and tribal registered storage tank lists	
FEMA UST: Underground Storage Tank Listing A listing of all FEMA owned underground stor	rage tanks.
Date of Government Version: 02/01/2020	Source: FEMA

Date of Government Version: 02/01/2020 Date Data Arrived at EDR: 03/19/2020 Date Made Active in Reports: 06/09/2020 Number of Days to Update: 82	Source: FEMA Telephone: 202-646-5797 Last EDR Contact: 07/06/2020 Next Scheduled EDR Contact: 10/19/2020 Data Release Frequency: Varies
	Data Release Frequency: Varies

UST: Active UST Facilities Active UST facilities gathered from the local reg	gulatory agencies	
Date of Government Version: 03/09/2020 Date Data Arrived at EDR: 03/10/2020 Date Made Active in Reports: 05/20/2020 Number of Days to Update: 71	Source: SWRCB Telephone: 916-341-5851 Last EDR Contact: 06/09/2020 Next Scheduled EDR Contact: 09/21/2020 Data Release Frequency: Semi-Annually	
MILITARY UST SITES: Military UST Sites (GEOTRA Military ust sites	ACKER)	
Date of Government Version: 05/13/2020 Date Data Arrived at EDR: 05/13/2020 Date Made Active in Reports: 05/15/2020 Number of Days to Update: 2	Source: State Water Resources Control Board Telephone: 866-480-1028 Last EDR Contact: 06/09/2020 Next Scheduled EDR Contact: 09/21/2020 Data Release Frequency: Varies	
UST CLOSURE: Proposed Closure of Underground Storage Tank (UST) Cases UST cases that are being considered for closure by either the State Water Resources Control Board or the Executive Director have been posted for a 60-day public comment period. UST Case Closures being proposed for consideration by the State Water Resources Control Board. These are primarily UST cases that meet closure criteria under the decisional framework in State Water Board Resolution No. 92-49 and other Board orders. UST Case Closures proposed for consideration by the Executive Director pursuant to State Water Board Resolution No. 2012-0061. These are cases that meet the criteria of the Low-Threat UST Case Closure Policy. UST Case Closure Review Denials and Approved Orders.		
Date of Government Version: 03/09/2020 Date Data Arrived at EDR: 03/11/2020 Date Made Active in Reports: 05/26/2020 Number of Days to Update: 76	Source: State Water Resources Control Board Telephone: 916-327-7844 Last EDR Contact: 06/09/2020 Next Scheduled EDR Contact: 09/21/2020 Data Release Frequency: Varies	
AST: Aboveground Petroleum Storage Tank Facilitie A listing of aboveground storage tank petroleum		
Date of Government Version: 07/06/2016 Date Data Arrived at EDR: 07/12/2016 Date Made Active in Reports: 09/19/2016 Number of Days to Update: 69	Source: California Environmental Protection Agency Telephone: 916-327-5092 Last EDR Contact: 06/10/2020 Next Scheduled EDR Contact: 09/28/2020 Data Release Frequency: Varies	
INDIAN UST R7: Underground Storage Tanks on Indian Land The Indian Underground Storage Tank (UST) database provides information about underground storage tanks on Indian land in EPA Region 7 (Iowa, Kansas, Missouri, Nebraska, and 9 Tribal Nations).		
Date of Government Version: 10/11/2019 Date Data Arrived at EDR: 12/04/2019 Date Made Active in Reports: 02/10/2020 Number of Days to Update: 68	Source: EPA Region 7 Telephone: 913-551-7003 Last EDR Contact: 05/20/2020 Next Scheduled EDR Contact: 08/03/2020 Data Release Frequency: Varies	
INDIAN UST R5: Underground Storage Tanks on Inc The Indian Underground Storage Tank (UST) da land in EPA Region 5 (Michigan, Minnesota and	atabase provides information about underground storage tanks on Indian	
Date of Government Version: 10/01/2019 Date Data Arrived at EDR: 12/04/2019 Date Made Active in Reports: 02/10/2020 Number of Days to Update: 68	Source: EPA Region 5 Telephone: 312-886-6136 Last EDR Contact: 05/20/2020 Next Scheduled EDR Contact: 08/03/2020 Data Release Frequency: Varies	

INDIAN UST R9: Underground Storage Tanks on Indian Land The Indian Underground Storage Tank (UST) database provides information about underground storage tanks on Indian land in EPA Region 9 (Arizona, California, Hawaii, Nevada, the Pacific Islands, and Tribal Nations).

Date of Government Version: 10/04/2019	Source: EPA Region 9
Date Data Arrived at EDR: 12/04/2019	Telephone: 415-972-3368
Date Made Active in Reports: 02/27/2020	Last EDR Contact: 05/20/2020
Number of Days to Update: 85	Next Scheduled EDR Contact: 08/03/2020
	Data Release Frequency: Varies

INDIAN UST R10: Underground Storage Tanks on Indian Land

The Indian Underground Storage Tank (UST) database provides information about underground storage tanks on Indian land in EPA Region 10 (Alaska, Idaho, Oregon, Washington, and Tribal Nations).

Date of Government Version: 10/11/2019	Source: EPA Region 10
Date Data Arrived at EDR: 12/04/2019	Telephone: 206-553-2857
Date Made Active in Reports: 02/10/2020	Last EDR Contact: 05/20/2020
Number of Days to Update: 68	Next Scheduled EDR Contact: 08/03/2020
	Data Release Frequency: Varies

INDIAN UST R1: Underground Storage Tanks on Indian Land

The Indian Underground Storage Tank (UST) database provides information about underground storage tanks on Indian land in EPA Region 1 (Connecticut, Maine, Massachusetts, New Hampshire, Rhode Island, Vermont and ten Tribal Nations).

Date of Government Version: 10/01/2019 Date Data Arrived at EDR: 12/04/2019 Date Made Active in Reports: 02/10/2020 Number of Days to Update: 68 Source: EPA, Region 1 Telephone: 617-918-1313 Last EDR Contact: 05/20/2020 Next Scheduled EDR Contact: 08/03/2020 Data Release Frequency: Varies

INDIAN UST R6: Underground Storage Tanks on Indian Land

The Indian Underground Storage Tank (UST) database provides information about underground storage tanks on Indian land in EPA Region 6 (Louisiana, Arkansas, Oklahoma, New Mexico, Texas and 65 Tribes).

Date of Government Version: 10/02/2019 Date Data Arrived at EDR: 12/04/2019 Date Made Active in Reports: 02/10/2020 Number of Days to Update: 68 Source: EPA Region 6 Telephone: 214-665-7591 Last EDR Contact: 05/20/2020 Next Scheduled EDR Contact: 08/03/2020 Data Release Frequency: Varies

INDIAN UST R8: Underground Storage Tanks on Indian Land

The Indian Underground Storage Tank (UST) database provides information about underground storage tanks on Indian land in EPA Region 8 (Colorado, Montana, North Dakota, South Dakota, Utah, Wyoming and 27 Tribal Nations).

Date of Government Version: 10/03/2019 Date Data Arrived at EDR: 12/04/2019 Date Made Active in Reports: 02/14/2020 Number of Days to Update: 72 Source: EPA Region 8 Telephone: 303-312-6137 Last EDR Contact: 05/20/2020 Next Scheduled EDR Contact: 08/03/2020 Data Release Frequency: Varies

INDIAN UST R4: Underground Storage Tanks on Indian Land

The Indian Underground Storage Tank (UST) database provides information about underground storage tanks on Indian land in EPA Region 4 (Alabama, Florida, Georgia, Kentucky, Mississippi, North Carolina, South Carolina, Tennessee and Tribal Nations)

Date of Government Version: 10/10/2019	Source: EPA Region 4
Date Data Arrived at EDR: 12/05/2019	Telephone: 404-562-9424
Date Made Active in Reports: 02/10/2020	Last EDR Contact: 05/20/2020
Number of Days to Update: 67	Next Scheduled EDR Contact: 08/03/2020
	Data Release Frequency: Varies

### State and tribal voluntary cleanup sites

INDIAN VCP R1: Voluntary Cleanup Priority Listing A listing of voluntary cleanup priority sites located on Indian Land located in Region 1.

on 1
8-1102
06/17/2020
R Contact: 10/05/2020
iency: Varies

INDIAN VCP R7: Voluntary Cleanup Priority Lisitng

A listing of voluntary cleanup priority sites located on Indian Land located in Region 7.

Date of Government Version: 03/20/2008	Source: EPA, Region 7
Date Data Arrived at EDR: 04/22/2008	Telephone: 913-551-7365
Date Made Active in Reports: 05/19/2008	Last EDR Contact: 04/20/2009
Number of Days to Update: 27	Next Scheduled EDR Contact: 07/20/2009
	Data Release Frequency: Varies

VCP: Voluntary Cleanup Program Properties

Contains low threat level properties with either confirmed or unconfirmed releases and the project proponents have request that DTSC oversee investigation and/or cleanup activities and have agreed to provide coverage for DTSC's costs.

Date of Government Version: 04/27/2020 Date Data Arrived at EDR: 04/28/2020 Date Made Active in Reports: 07/13/2020 Number of Days to Update: 76 Source: Department of Toxic Substances Control Telephone: 916-323-3400 Last EDR Contact: 04/28/2020 Next Scheduled EDR Contact: 08/10/2020 Data Release Frequency: Quarterly

### State and tribal Brownfields sites

BROWNFIELDS: Considered Brownfieds Sites Listing

A listing of sites the SWRCB considers to be Brownfields since these are sites have come to them through the MOA Process.

Date of Government Version: 03/23/2020 Date Data Arrived at EDR: 03/24/2020 Date Made Active in Reports: 06/05/2020 Number of Days to Update: 73 Source: State Water Resources Control Board Telephone: 916-323-7905 Last EDR Contact: 06/22/2020 Next Scheduled EDR Contact: 10/05/2020 Data Release Frequency: Quarterly

## ADDITIONAL ENVIRONMENTAL RECORDS

### Local Brownfield lists

US BROWNFIELDS: A Listing of Brownfields Sites

Brownfields are real property, the expansion, redevelopment, or reuse of which may be complicated by the presence or potential presence of a hazardous substance, pollutant, or contaminant. Cleaning up and reinvesting in these properties takes development pressures off of undeveloped, open land, and both improves and protects the environment. Assessment, Cleanup and Redevelopment Exchange System (ACRES) stores information reported by EPA Brownfields grant recipients on brownfields properties assessed or cleaned up with grant funding as well as information on Targeted Brownfields Assessments performed by EPA Regions. A listing of ACRES Brownfield sites is obtained from Cleanups in My Community provides information on Brownfields properties for which information is reported back to EPA, as well as areas served by Brownfields grant programs.

Date of Government Version: 06/01/2020 Date Data Arrived at EDR: 06/02/2020 Date Made Active in Reports: 06/09/2020 Number of Days to Update: 7 Source: Environmental Protection Agency Telephone: 202-566-2777 Last EDR Contact: 06/02/2020 Next Scheduled EDR Contact: 09/28/2020 Data Release Frequency: Semi-Annually

## Local Lists of Landfill / Solid Waste Disposal Sites

## WMUDS/SWAT: Waste Management Unit Database

Waste Management Unit Database System. WMUDS is used by the State Water Resources Control Board staff and the Regional Water Quality Control Boards for program tracking and inventory of waste management units. WMUDS is composed of the following databases: Facility Information, Scheduled Inspections Information, Waste Management Unit Information, SWAT Program Information, SWAT Report Summary Information, SWAT Report Summary Data, Chapter 15 (formerly Subchapter 15) Information, Chapter 15 Monitoring Parameters, TPCA Program Information, RCRA Program Information, Closure Information, and Interested Parties Information.

Date of Government Version: 04/01/2000 Date Data Arrived at EDR: 04/10/2000 Date Made Active in Reports: 05/10/2000 Number of Days to Update: 30	Source: State Water Resources Control Board Telephone: 916-227-4448 Last EDR Contact: 07/21/2020 Next Scheduled EDR Contact: 11/09/2020 Data Release Frequency: No Update Planned
SWRCY: Recycler Database A listing of recycling facilities in California.	
Date of Government Version: 03/09/2020 Date Data Arrived at EDR: 03/10/2020 Date Made Active in Reports: 05/19/2020 Number of Days to Update: 70	Source: Department of Conservation Telephone: 916-323-3836 Last EDR Contact: 06/09/2020 Next Scheduled EDR Contact: 09/21/2020 Data Release Frequency: Quarterly
HAULERS: Registered Waste Tire Haulers Listing A listing of registered waste tire haulers.	
Date of Government Version: 11/15/2019 Date Data Arrived at EDR: 11/15/2019 Date Made Active in Reports: 01/23/2020 Number of Days to Update: 69	Source: Integrated Waste Management Board Telephone: 916-341-6422 Last EDR Contact: 05/06/2020 Next Scheduled EDR Contact: 08/24/2020 Data Release Frequency: Varies
INDIAN ODI: Report on the Status of Open Dumps Location of open dumps on Indian land.	on Indian Lands
Date of Government Version: 12/31/1998 Date Data Arrived at EDR: 12/03/2007 Date Made Active in Reports: 01/24/2008 Number of Days to Update: 52	Source: Environmental Protection Agency Telephone: 703-308-8245 Last EDR Contact: 07/21/2020 Next Scheduled EDR Contact: 11/09/2020 Data Release Frequency: Varies
ODI: Open Dump Inventory An open dump is defined as a disposal facility Subtitle D Criteria.	that does not comply with one or more of the Part 257 or Part 258
Date of Government Version: 06/30/1985 Date Data Arrived at EDR: 08/09/2004 Date Made Active in Reports: 09/17/2004 Number of Days to Update: 39	Source: Environmental Protection Agency Telephone: 800-424-9346 Last EDR Contact: 06/09/2004 Next Scheduled EDR Contact: N/A Data Release Frequency: No Update Planned
DEBRIS REGION 9: Torres Martinez Reservation I A listing of illegal dump sites location on the T County and northern Imperial County, Californ	orres Martinez Indian Reservation located in eastern Riverside
Date of Government Version: 01/12/2009 Date Data Arrived at EDR: 05/07/2009 Date Made Active in Reports: 09/21/2009 Number of Days to Update: 137	Source: EPA, Region 9 Telephone: 415-947-4219 Last EDR Contact: 07/14/2020 Next Scheduled EDR Contact: 11/02/2020 Data Release Frequency: No Update Planned

## IHS OPEN DUMPS: Open Dumps on Indian Land

A listing of all open dumps located on Indian Land in the United States.

Date of Government Version: 04/01/2014	Source: Department of Health & Human Serivces, Indian Health Service
Date Data Arrived at EDR: 08/06/2014	Telephone: 301-443-1452
Date Made Active in Reports: 01/29/2015	Last EDR Contact: 05/01/2020
Number of Days to Update: 176	Next Scheduled EDR Contact: 08/10/2020
	Data Release Frequency: Varies

## Local Lists of Hazardous waste / Contaminated Sites

US HIST CDL: National Clandestine Laboratory Register

A listing of clandestine drug lab locations that have been removed from the DEAs National Clandestine Laboratory Register.

Date of Government Version: 03/18/2020 Date Data Arrived at EDR: 03/19/2020 Date Made Active in Reports: 06/09/2020 Number of Days to Update: 82 Source: Drug Enforcement Administration Telephone: 202-307-1000 Last EDR Contact: 05/18/2020 Next Scheduled EDR Contact: 09/07/2020 Data Release Frequency: No Update Planned

## HIST CAL-SITES: Calsites Database

The Calsites database contains potential or confirmed hazardous substance release properties. In 1996, California EPA reevaluated and significantly reduced the number of sites in the Calsites database. No longer updated by the state agency. It has been replaced by ENVIROSTOR.

Date of Government Version: 08/08/2005 Date Data Arrived at EDR: 08/03/2006 Date Made Active in Reports: 08/24/2006 Number of Days to Update: 21 Source: Department of Toxic Substance Control Telephone: 916-323-3400 Last EDR Contact: 02/23/2009 Next Scheduled EDR Contact: 05/25/2009 Data Release Frequency: No Update Planned

## SCH: School Property Evaluation Program

This category contains proposed and existing school sites that are being evaluated by DTSC for possible hazardous materials contamination. In some cases, these properties may be listed in the CalSites category depending on the level of threat to public health and safety or the environment they pose.

Date of Government Version: 04/27/2020 Date Data Arrived at EDR: 04/28/2020 Date Made Active in Reports: 07/13/2020 Number of Days to Update: 76 Source: Department of Toxic Substances Control Telephone: 916-323-3400 Last EDR Contact: 04/28/2020 Next Scheduled EDR Contact: 08/10/2020 Data Release Frequency: Quarterly

## CDL: Clandestine Drug Labs

A listing of drug lab locations. Listing of a location in this database does not indicate that any illegal drug lab materials were or were not present there, and does not constitute a determination that the location either requires or does not require additional cleanup work.

Date of Government Version: 12/31/2018 Date Data Arrived at EDR: 02/05/2020 Date Made Active in Reports: 04/15/2020 Number of Days to Update: 70 Source: Department of Toxic Substances Control Telephone: 916-255-6504 Last EDR Contact: 07/09/2020 Next Scheduled EDR Contact: 10/19/2020 Data Release Frequency: Varies

### TOXIC PITS: Toxic Pits Cleanup Act Sites

Toxic PITS Cleanup Act Sites. TOXIC PITS identifies sites suspected of containing hazardous substances where cleanup has not yet been completed.

Date of Government Version: 07/01/1995 Date Data Arrived at EDR: 08/30/1995 Date Made Active in Reports: 09/26/1995 Number of Days to Update: 27 Source: State Water Resources Control Board Telephone: 916-227-4364 Last EDR Contact: 01/26/2009 Next Scheduled EDR Contact: 04/27/2009 Data Release Frequency: No Update Planned

### CERS HAZ WASTE: CERS HAZ WASTE

List of sites in the California Environmental Protection Agency (CalEPA) Regulated Site Portal which fall under the Hazardous Chemical Management, Hazardous Waste Onsite Treatment, Household Hazardous Waste Collection, Hazardous Waste Generator, and RCRA LQ HW Generator programs.

Date of Government Version: 04/20/2020	Source: CalEPA
Date Data Arrived at EDR: 04/21/2020	Telephone: 916-323-2514
Date Made Active in Reports: 07/13/2020	Last EDR Contact: 07/21/2020
Number of Days to Update: 83	Next Scheduled EDR Contact: 11/02/2020
	Data Release Frequency: Quarterly

### US CDL: Clandestine Drug Labs

A listing of clandestine drug lab locations. The U.S. Department of Justice ("the Department") provides this web site as a public service. It contains addresses of some locations where law enforcement agencies reported they found chemicals or other items that indicated the presence of either clandestine drug laboratories or dumpsites. In most cases, the source of the entries is not the Department, and the Department has not verified the entry and does not guarantee its accuracy. Members of the public must verify the accuracy of all entries by, for example, contacting local law enforcement and local health departments.

Date of Government Version: 03/18/2020	Source: Drug Enforcement Administration
Date Data Arrived at EDR: 03/19/2020	Telephone: 202-307-1000
Date Made Active in Reports: 06/09/2020	Last EDR Contact: 05/18/2020
Number of Days to Update: 82	Next Scheduled EDR Contact: 09/07/2020
	Data Release Frequency: Quarterly

### PFAS: PFAS Contamination Site Location Listing

A listing of PFAS contaminated sites included in the GeoTracker database.

Date of Government Version: 03/09/2020	Source: State Water Resources Control Board
Date Data Arrived at EDR: 03/10/2020	Telephone: 866-480-1028
Date Made Active in Reports: 05/19/2020	Last EDR Contact: 06/09/2020
Number of Days to Update: 70	Next Scheduled EDR Contact: 09/21/2020
	Data Release Frequency: Varies

### Local Lists of Registered Storage Tanks

SWEEPS UST: SWEEPS UST Listing

Statewide Environmental Evaluation and Planning System. This underground storage tank listing was updated and maintained by a company contacted by the SWRCB in the early 1990's. The listing is no longer updated or maintained. The local agency is the contact for more information on a site on the SWEEPS list.

Date of Government Version: 06/01/1994	Source: State Water Resources Control Board
Date Data Arrived at EDR: 07/07/2005	Telephone: N/A
Date Made Active in Reports: 08/11/2005	Last EDR Contact: 06/03/2005
Number of Days to Update: 35	Next Scheduled EDR Contact: N/A
	Data Release Frequency: No Update Planned

## UST MENDOCINO: Mendocino County UST Database

A listing of underground storage tank locations in Mendocino County.

Date of Government Version: 12/19/2019	
Date Data Arrived at EDR: 12/23/2019	
Date Made Active in Reports: 02/21/2020	
Number of Days to Update: 60	

Source: Department of Public Health Telephone: 707-463-4466 Last EDR Contact: 05/15/2020 Next Scheduled EDR Contact: 09/07/2020 Data Release Frequency: Annually

HIST UST: Hazardous Substance Storage Container Database

The Hazardous Substance Storage Container Database is a historical listing of UST sites. Refer to local/county source for current data.

Date of Government Version: 10/15/1990 Date Data Arrived at EDR: 01/25/1991 Date Made Active in Reports: 02/12/1991 Number of Days to Update: 18 Source: State Water Resources Control Board Telephone: 916-341-5851 Last EDR Contact: 07/26/2001 Next Scheduled EDR Contact: N/A Data Release Frequency: No Update Planned

SAN FRANCISCO AST: Aboveground Storage Tank Site Listing Aboveground storage tank sites

Date of Government Version: 05/04/2020	Source: San Francisco County Department of Public Health
Date Data Arrived at EDR: 05/06/2020	Telephone: 415-252-3896
Date Made Active in Reports: 07/17/2020	Last EDR Contact: 04/23/2020
Number of Days to Update: 72	Next Scheduled EDR Contact: 08/17/2020
	Data Release Frequency: Varies

CERS TANKS: California Environmental Reporting System (CERS) Tanks List of sites in the California Environmental Protection Agency (CalEPA) Regulated Site Portal which fall under the Aboveground Petroleum Storage and Underground Storage Tank regulatory programs.

Date of Government Version: 04/20/2020 Date Data Arrived at EDR: 04/21/2020 Date Made Active in Reports: 07/09/2020 Number of Days to Update: 79 Source: California Environmental Protection Agency Telephone: 916-323-2514 Last EDR Contact: 07/21/2020 Next Scheduled EDR Contact: 11/02/2020 Data Release Frequency: Quarterly

## CA FID UST: Facility Inventory Database

The Facility Inventory Database (FID) contains a historical listing of active and inactive underground storage tank locations from the State Water Resource Control Board. Refer to local/county source for current data.

Date of Government Version: 10/31/1994 Date Data Arrived at EDR: 09/05/1995 Date Made Active in Reports: 09/29/1995 Number of Days to Update: 24 Source: California Environmental Protection Agency Telephone: 916-341-5851 Last EDR Contact: 12/28/1998 Next Scheduled EDR Contact: N/A Data Release Frequency: No Update Planned

## Local Land Records

LIENS: Environmental Liens Listing

A listing of property locations with environmental liens for California where DTSC is a lien holder.

Date of Government Version: 03/03/2020 Date Data Arrived at EDR: 03/05/2020 Date Made Active in Reports: 05/14/2020 Number of Days to Update: 70 Source: Department of Toxic Substances Control Telephone: 916-323-3400 Last EDR Contact: 05/27/2020 Next Scheduled EDR Contact: 09/14/2020 Data Release Frequency: Varies

## LIENS 2: CERCLA Lien Information

A Federal CERCLA ('Superfund') lien can exist by operation of law at any site or property at which EPA has spent Superfund monies. These monies are spent to investigate and address releases and threatened releases of contamination. CERCLIS provides information as to the identity of these sites and properties.

Date of Government Version: 04/27/2020 Date Data Arrived at EDR: 05/06/2020 Date Made Active in Reports: 05/28/2020 Number of Days to Update: 22 Source: Environmental Protection Agency Telephone: 202-564-6023 Last EDR Contact: 06/30/2020 Next Scheduled EDR Contact: 10/12/2020 Data Release Frequency: Semi-Annually

DEED: Deed Restriction Listing

Site Mitigation and Brownfields Reuse Program Facility Sites with Deed Restrictions & Hazardous Waste Management Program Facility Sites with Deed / Land Use Restriction. The DTSC Site Mitigation and Brownfields Reuse Program (SMBRP) list includes sites cleaned up under the program's oversight and generally does not include current or former hazardous waste facilities that required a hazardous waste facility permit. The list represents deed restrictions that are active. Some sites have multiple deed restrictions. The DTSC Hazardous Waste Management Program (HWMP) has developed a list of current or former hazardous waste facilities that have a recorded land use restriction at the local county recorder's office. The land use restrictions on this list were required by the DTSC HWMP as a result of the presence of hazardous substances that remain on site after the facility (or part of the facility) has been closed or cleaned up. The types of land use restriction include deed notice, deed restriction, or a land use restriction that binds current and future owners.

Date of Government Version: 03/02/2020 Date Data Arrived at EDR: 03/03/2020 Date Made Active in Reports: 05/13/2020 Number of Days to Update: 71 Source: DTSC and SWRCB Telephone: 916-323-3400 Last EDR Contact: 06/02/2020 Next Scheduled EDR Contact: 09/14/2020 Data Release Frequency: Semi-Annually

## **Records of Emergency Release Reports**

HMIRS: Hazardous Materials Information Reporting System Hazardous Materials Incident Report System. HMIRS contains hazardous material spill incidents reported to DOT.

Date of Government Version: 02/27/2020	Source: U.S. Department of Transportation
Date Data Arrived at EDR: 03/24/2020	Telephone: 202-366-4555
Date Made Active in Reports: 06/18/2020	Last EDR Contact: 06/23/2020
Number of Days to Update: 86	Next Scheduled EDR Contact: 10/05/2020
	Data Release Frequency: Quarterly

### CHMIRS: California Hazardous Material Incident Report System

California Hazardous Material Incident Reporting System. CHMIRS contains information on reported hazardous material incidents (accidental releases or spills).

Date of Government Version: 03/31/2020	Source: Office of Emergency Services
Date Data Arrived at EDR: 04/21/2020	Telephone: 916-845-8400
Date Made Active in Reports: 07/09/2020	Last EDR Contact: 07/21/2020
Number of Days to Update: 79	Next Scheduled EDR Contact: 11/02/2020
	Data Release Frequency: Semi-Annually

## LDS: Land Disposal Sites Listing (GEOTRACKER)

Land Disposal sites (Landfills) included in GeoTracker. GeoTracker is the Water Boards data management system for sites that impact, or have the potential to impact, water quality in California, with emphasis on groundwater.

Date of Government Version: 05/13/2020Source: State Water Quality Control BoardDate Data Arrived at EDR: 05/13/2020Telephone: 866-480-1028Date Made Active in Reports: 05/14/2020Last EDR Contact: 06/09/2020Number of Days to Update: 1Next Scheduled EDR Contact: 09/21/2020Data Release Frequency: Quarterly

### MCS: Military Cleanup Sites Listing (GEOTRACKER)

Military sites (consisting of: Military UST sites; Military Privatized sites; and Military Cleanup sites [formerly known as DoD non UST]) included in GeoTracker. GeoTracker is the Water Boards data management system for sites that impact, or have the potential to impact, water quality in California, with emphasis on groundwater.

Date of Government Version: 05/13/2020 Date Data Arrived at EDR: 05/13/2020 Date Made Active in Reports: 05/15/2020 Number of Days to Update: 2 Source: State Water Resources Control Board Telephone: 866-480-1028 Last EDR Contact: 06/09/2020 Next Scheduled EDR Contact: 09/21/2020 Data Release Frequency: Quarterly

### SPILLS 90: SPILLS90 data from FirstSearch

Spills 90 includes those spill and release records available exclusively from FirstSearch databases. Typically, they may include chemical, oil and/or hazardous substance spills recorded after 1990. Duplicate records that are already included in EDR incident and release records are not included in Spills 90.

Date of Government Version: 06/06/2012Source: FirstSearchDate Data Arrived at EDR: 01/03/2013Telephone: N/ADate Made Active in Reports: 02/22/2013Last EDR Contact: 01/03/2013Number of Days to Update: 50Next Scheduled EDR Contact: N/AData Release Frequency: No Update Planned

#### Other Ascertainable Records

### RCRA NonGen / NLR: RCRA - Non Generators / No Longer Regulated

RCRAInfo is EPA's comprehensive information system, providing access to data supporting the Resource Conservation and Recovery Act (RCRA) of 1976 and the Hazardous and Solid Waste Amendments (HSWA) of 1984. The database includes selective information on sites which generate, transport, store, treat and/or dispose of hazardous waste as defined by the Resource Conservation and Recovery Act (RCRA). Non-Generators do not presently generate hazardous waste.

Date of Government Version: 03/23/2020 Date Data Arrived at EDR: 03/25/2020 Date Made Active in Reports: 05/21/2020 Number of Days to Update: 57 Source: Environmental Protection Agency Telephone: (415) 495-8895 Last EDR Contact: 06/22/2020 Next Scheduled EDR Contact: 10/05/2020 Data Release Frequency: Quarterly

### FUDS: Formerly Used Defense Sites

The listing includes locations of Formerly Used Defense Sites properties where the US Army Corps of Engineers is actively working or will take necessary cleanup actions.

Date of Government Version: 01/28/2020 Date Data Arrived at EDR: 02/19/2020 Date Made Active in Reports: 05/14/2020 Number of Days to Update: 85 Source: U.S. Army Corps of Engineers Telephone: 202-528-4285 Last EDR Contact: 05/18/2020 Next Scheduled EDR Contact: 08/31/2020 Data Release Frequency: Varies

## DOD: Department of Defense Sites

This data set consists of federally owned or administered lands, administered by the Department of Defense, that have any area equal to or greater than 640 acres of the United States, Puerto Rico, and the U.S. Virgin Islands.

Date of Government Version: 12/31/2005
Date Data Arrived at EDR: 11/10/2006
Date Made Active in Reports: 01/11/2007
Number of Days to Update: 62

Source: USGS Telephone: 888-275-8747 Last EDR Contact: 07/09/2020 Next Scheduled EDR Contact: 10/19/2020 Data Release Frequency: Semi-Annually

## FEDLAND: Federal and Indian Lands

Federally and Indian administrated lands of the United States. Lands included are administrated by: Army Corps of Engineers, Bureau of Reclamation, National Wild and Scenic River, National Wildlife Refuge, Public Domain Land, Wilderness, Wilderness Study Area, Wildlife Management Area, Bureau of Indian Affairs, Bureau of Land Management, Department of Justice, Forest Service, Fish and Wildlife Service, National Park Service.

Date of Government Version: 04/02/2018
Date Data Arrived at EDR: 04/11/2018
Date Made Active in Reports: 11/06/2019
Number of Days to Update: 574

Source: U.S. Geological Survey Telephone: 888-275-8747 Last EDR Contact: 07/06/2020 Next Scheduled EDR Contact: 10/19/2020 Data Release Frequency: N/A

### SCRD DRYCLEANERS: State Coalition for Remediation of Drycleaners Listing

The State Coalition for Remediation of Drycleaners was established in 1998, with support from the U.S. EPA Office of Superfund Remediation and Technology Innovation. It is comprised of representatives of states with established drycleaner remediation programs. Currently the member states are Alabama, Connecticut, Florida, Illinois, Kansas, Minnesota, Missouri, North Carolina, Oregon, South Carolina, Tennessee, Texas, and Wisconsin.

Date of Government Version: 01/01/2017 Date Data Arrived at EDR: 02/03/2017 Date Made Active in Reports: 04/07/2017 Number of Days to Update: 63 Source: Environmental Protection Agency Telephone: 615-532-8599 Last EDR Contact: 05/15/2020 Next Scheduled EDR Contact: 08/24/2020 Data Release Frequency: Varies

US FIN ASSUR: Financial Assurance Information

All owners and operators of facilities that treat, store, or dispose of hazardous waste are required to provide proof that they will have sufficient funds to pay for the clean up, closure, and post-closure care of their facilities.

Date of Government Version: 03/23/2020 Date Data Arrived at EDR: 03/24/2020 Date Made Active in Reports: 06/18/2020 Number of Days to Update: 86 Source: Environmental Protection Agency Telephone: 202-566-1917 Last EDR Contact: 06/22/2020 Next Scheduled EDR Contact: 10/05/2020 Data Release Frequency: Quarterly

## EPA WATCH LIST: EPA WATCH LIST

EPA maintains a "Watch List" to facilitate dialogue between EPA, state and local environmental agencies on enforcement matters relating to facilities with alleged violations identified as either significant or high priority. Being on the Watch List does not mean that the facility has actually violated the law only that an investigation by EPA or a state or local environmental agency has led those organizations to allege that an unproven violation has in fact occurred. Being on the Watch List does not represent a higher level of concern regarding the alleged violations that were detected, but instead indicates cases requiring additional dialogue between EPA, state and local agencies - primarily because of the length of time the alleged violation has gone unaddressed or unresolved.

Date of Government Version: 08/30/2013 Date Data Arrived at EDR: 03/21/2014 Date Made Active in Reports: 06/17/2014 Number of Days to Update: 88 Source: Environmental Protection Agency Telephone: 617-520-3000 Last EDR Contact: 05/04/2020 Next Scheduled EDR Contact: 08/17/2020 Data Release Frequency: Quarterly

## 2020 COR ACTION: 2020 Corrective Action Program List

The EPA has set ambitious goals for the RCRA Corrective Action program by creating the 2020 Corrective Action Universe. This RCRA cleanup baseline includes facilities expected to need corrective action. The 2020 universe contains a wide variety of sites. Some properties are heavily contaminated while others were contaminated but have since been cleaned up. Still others have not been fully investigated yet, and may require little or no remediation. Inclusion in the 2020 Universe does not necessarily imply failure on the part of a facility to meet its RCRA obligations.

Date of Government Version: 09/30/2017 Date Data Arrived at EDR: 05/08/2018 Date Made Active in Reports: 07/20/2018 Number of Days to Update: 73 Source: Environmental Protection Agency Telephone: 703-308-4044 Last EDR Contact: 05/08/2020 Next Scheduled EDR Contact: 08/17/2020 Data Release Frequency: Varies

## TSCA: Toxic Substances Control Act

Toxic Substances Control Act. TSCA identifies manufacturers and importers of chemical substances included on the TSCA Chemical Substance Inventory list. It includes data on the production volume of these substances by plant site.

Date of Government Version: 12/31/2016 Date Data Arrived at EDR: 06/21/2017 Date Made Active in Reports: 01/05/2018 Number of Days to Update: 198 Source: EPA Telephone: 202-260-5521 Last EDR Contact: 06/17/2020 Next Scheduled EDR Contact: 09/28/2020 Data Release Frequency: Every 4 Years

TRIS: Toxic Chemical Release Inventory System

Toxic Release Inventory System. TRIS identifies facilities which release toxic chemicals to the air, water and land in reportable quantities under SARA Title III Section 313.

Date of Government Version: 12/31/2018 Date Data Arrived at EDR: 02/05/2020 Date Made Active in Reports: 04/24/2020 Number of Days to Update: 79 Source: EPA Telephone: 202-566-0250 Last EDR Contact: 05/21/2020 Next Scheduled EDR Contact: 08/31/2020 Data Release Frequency: Annually

SSTS: Section 7 Tracking Systems

Section 7 of the Federal Insecticide, Fungicide and Rodenticide Act, as amended (92 Stat. 829) requires all registered pesticide-producing establishments to submit a report to the Environmental Protection Agency by March 1st each year. Each establishment must report the types and amounts of pesticides, active ingredients and devices being produced, and those having been produced and sold or distributed in the past year.

Date of Government Version: 03/01/2020 Date Data Arrived at EDR: 04/21/2020 Date Made Active in Reports: 07/15/2020 Number of Days to Update: 85

Source: EPA Telephone: 202-564-4203 Last EDR Contact: 07/21/2020 Next Scheduled EDR Contact: 11/02/2020 Data Release Frequency: Annually

### ROD: Records Of Decision

Record of Decision. ROD documents mandate a permanent remedy at an NPL (Superfund) site containing technical and health information to aid in the cleanup.

Date of Government Version: 04/27/2020	Source: EPA
Date Data Arrived at EDR: 05/06/2020	Telephone: 703-416-022
Date Made Active in Reports: 05/28/2020	Last EDR Contact: 06/30
Number of Days to Update: 22	Next Scheduled EDR Co

Source: EPA Telephone: 703-416-0223 Last EDR Contact: 06/30/2020 Next Scheduled EDR Contact: 09/14/2020 Data Release Frequency: Annually

### RMP: Risk Management Plans

When Congress passed the Clean Air Act Amendments of 1990, it required EPA to publish regulations and guidance for chemical accident prevention at facilities using extremely hazardous substances. The Risk Management Program Rule (RMP Rule) was written to implement Section 112(r) of these amendments. The rule, which built upon existing industry codes and standards, requires companies of all sizes that use certain flammable and toxic substances to develop a Risk Management Program, which includes a(n): Hazard assessment that details the potential effects of an accidental release, an accident history of the last five years, and an evaluation of worst-case and alternative accidental releases; Prevention program that includes safety precautions and maintenance, monitoring, and employee training measures; and Emergency response program that spells out emergency health care, employee training measures and procedures for informing the public and response agencies (e.g the fire department) should an accident occur.

Date of Government Version: 11/05/2019 Date Data Arrived at EDR: 11/20/2019 Date Made Active in Reports: 04/17/2020 Number of Days to Update: 149 Source: Environmental Protection Agency Telephone: 202-564-8600 Last EDR Contact: 07/15/2020 Next Scheduled EDR Contact: 11/02/2020 Data Release Frequency: Varies

### RAATS: RCRA Administrative Action Tracking System

RCRA Administration Action Tracking System. RAATS contains records based on enforcement actions issued under RCRA pertaining to major violators and includes administrative and civil actions brought by the EPA. For administration actions after September 30, 1995, data entry in the RAATS database was discontinued. EPA will retain a copy of the database for historical records. It was necessary to terminate RAATS because a decrease in agency resources made it impossible to continue to update the information contained in the database.

Date of Government Version: 04/17/1995 Date Data Arrived at EDR: 07/03/1995 Date Made Active in Reports: 08/07/1995 Number of Days to Update: 35 Source: EPA Telephone: 202-564-4104 Last EDR Contact: 06/02/2008 Next Scheduled EDR Contact: 09/01/2008 Data Release Frequency: No Update Planned

PRP: Potentially Responsible Parties A listing of verified Potentially Responsible Parties		
Date of Government Version: 04/27/2020 Date Data Arrived at EDR: 05/06/2020 Date Made Active in Reports: 06/09/2020 Number of Days to Update: 34	Source: EPA Telephone: 202-564-6023 Last EDR Contact: 06/30/2020 Next Scheduled EDR Contact: 08/17/2020 Data Release Frequency: Quarterly	
PADS: PCB Activity Database System PCB Activity Database. PADS Identifies gener of PCB's who are required to notify the EPA of	rators, transporters, commercial storers and/or brokers and disposers f such activities.	
Date of Government Version: 10/09/2019 Date Data Arrived at EDR: 10/11/2019 Date Made Active in Reports: 12/20/2019 Number of Days to Update: 70	Source: EPA Telephone: 202-566-0500 Last EDR Contact: 07/13/2020 Next Scheduled EDR Contact: 10/19/2020 Data Release Frequency: Annually	
ICIS: Integrated Compliance Information System The Integrated Compliance Information System (ICIS) supports the information needs of the national enforcement and compliance program as well as the unique needs of the National Pollutant Discharge Elimination System (NPDES) program.		
Date of Government Version: 11/18/2016 Date Data Arrived at EDR: 11/23/2016 Date Made Active in Reports: 02/10/2017 Number of Days to Update: 79	Source: Environmental Protection Agency Telephone: 202-564-2501 Last EDR Contact: 06/30/2020 Next Scheduled EDR Contact: 10/19/2020 Data Release Frequency: Quarterly	
FTTS: FIFRA/ TSCA Tracking System - FIFRA (Federal Insecticide, Fungicide, & Rodenticide Act)/TSCA (Toxic Substances Control Act) FTTS tracks administrative cases and pesticide enforcement actions and compliance activities related to FIFRA, TSCA and EPCRA (Emergency Planning and Community Right-to-Know Act). To maintain currency, EDR contacts the Agency on a quarterly basis.		
Date of Government Version: 04/09/2009 Date Data Arrived at EDR: 04/16/2009 Date Made Active in Reports: 05/11/2009 Number of Days to Update: 25	Source: EPA/Office of Prevention, Pesticides and Toxic Substances Telephone: 202-566-1667 Last EDR Contact: 08/18/2017 Next Scheduled EDR Contact: 12/04/2017 Data Release Frequency: No Update Planned	
FTTS INSP: FIFRA/ TSCA Tracking System - FIFRA (Federal Insecticide, Fungicide, & Rodenticide Act)/TSCA (Toxic Substances Control Act) A listing of FIFRA/TSCA Tracking System (FTTS) inspections and enforcements.		
Date of Government Version: 04/09/2009 Date Data Arrived at EDR: 04/16/2009 Date Made Active in Reports: 05/11/2009 Number of Days to Update: 25	Source: EPA Telephone: 202-566-1667 Last EDR Contact: 08/18/2017 Next Scheduled EDR Contact: 12/04/2017 Data Release Frequency: No Update Planned	
	y Commission and contains a list of approximately 8,100 sites which th are subject to NRC licensing requirements. To maintain currency, 	
Date of Government Version: 10/25/2019 Date Data Arrived at EDR: 10/25/2019 Date Made Active in Reports: 01/15/2020 Number of Days to Update: 82	Source: Nuclear Regulatory Commission Telephone: 301-415-7169 Last EDR Contact: 07/20/2020 Next Scheduled EDR Contact: 11/02/2020 Data Release Frequency: Quarterly	

## COAL ASH DOE: Steam-Electric Plant Operation Data A listing of power plants that store ash in surface ponds.

Date of Government Version: 12/31/2018	Source: Department of Energy
Date Data Arrived at EDR: 12/04/2019	Telephone: 202-586-8719
Date Made Active in Reports: 01/15/2020	Last EDR Contact: 06/05/2020
Number of Days to Update: 42	Next Scheduled EDR Contact: 09/14/2020 Data Release Frequency: Varies

COAL ASH EPA: Coal Combustion Residues Surface Impoundments List A listing of coal combustion residues surface impoundments with high hazard potential ratings.

-	
Date of Government Version: 01/12/2017	Source: Environmental Protection Agency
Date Data Arrived at EDR: 03/05/2019	Telephone: N/A
Date Made Active in Reports: 11/11/2019	Last EDR Contact: 06/01/2020
Number of Days to Update: 251	Next Scheduled EDR Contact: 09/14/2020
	Data Release Frequency: Varies

### PCB TRANSFORMER: PCB Transformer Registration Database

The database of PCB transformer registrations that includes all PCB registration submittals.

Date of Government Version: 09/13/2019	Source: Environmental Protection Agency
Date Data Arrived at EDR: 11/06/2019	Telephone: 202-566-0517
Date Made Active in Reports: 02/10/2020	Last EDR Contact: 05/08/2020
Number of Days to Update: 96	Next Scheduled EDR Contact: 08/17/2020
	Data Release Frequency: Varies

### **RADINFO:** Radiation Information Database

The Radiation Information Database (RADINFO) contains information about facilities that are regulated by U.S. Environmental Protection Agency (EPA) regulations for radiation and radioactivity.

Date of Government Version: 07/01/2019 Date Data Arrived at EDR: 07/01/2019 Date Made Active in Reports: 09/23/2019 Number of Days to Update: 84 Source: Environmental Protection Agency Telephone: 202-343-9775 Last EDR Contact: 06/24/2020 Next Scheduled EDR Contact: 10/12/2020 Data Release Frequency: Quarterly

## HIST FTTS: FIFRA/TSCA Tracking System Administrative Case Listing

A complete administrative case listing from the FIFRA/TSCA Tracking System (FTTS) for all ten EPA regions. The information was obtained from the National Compliance Database (NCDB). NCDB supports the implementation of FIFRA (Federal Insecticide, Fungicide, and Rodenticide Act) and TSCA (Toxic Substances Control Act). Some EPA regions are now closing out records. Because of that, and the fact that some EPA regions are not providing EPA Headquarters with updated records, it was decided to create a HIST FTTS database. It included records that may not be included in the newer FTTS database updates. This database is no longer updated.

Date of Government Version: 10/19/2006	Source: Environmental Protection Agency
Date Data Arrived at EDR: 03/01/2007	Telephone: 202-564-2501
Date Made Active in Reports: 04/10/2007	Last EDR Contact: 12/17/2007
Number of Days to Update: 40	Next Scheduled EDR Contact: 03/17/2008
	Data Release Frequency: No Update Planned

### HIST FTTS INSP: FIFRA/TSCA Tracking System Inspection & Enforcement Case Listing

A complete inspection and enforcement case listing from the FIFRA/TSCA Tracking System (FTTS) for all ten EPA regions. The information was obtained from the National Compliance Database (NCDB). NCDB supports the implementation of FIFRA (Federal Insecticide, Fungicide, and Rodenticide Act) and TSCA (Toxic Substances Control Act). Some EPA regions are now closing out records. Because of that, and the fact that some EPA regions are not providing EPA Headquarters with updated records, it was decided to create a HIST FTTS database. It included records that may not be included in the newer FTTS database updates. This database is no longer updated.

D D	Pate of Government Version: 10/19/2006 Pate Data Arrived at EDR: 03/01/2007 Pate Made Active in Reports: 04/10/2007 Number of Days to Update: 40	Source: Environmental Protection Agency Telephone: 202-564-2501 Last EDR Contact: 12/17/2008 Next Scheduled EDR Contact: 03/17/2008 Data Release Frequency: No Update Planned
	PS: Incident and Accident Data epartment of Transporation, Office of Pipeline	e Safety Incident and Accident data.
D D	Pate of Government Version: 01/02/2020 Pate Data Arrived at EDR: 01/28/2020 Pate Made Active in Reports: 04/17/2020 Number of Days to Update: 80	Source: Department of Transporation, Office of Pipeline Safety Telephone: 202-366-4595 Last EDR Contact: 04/28/2020 Next Scheduled EDR Contact: 08/10/2020 Data Release Frequency: Quarterly
CONSENT: Superfund (CERCLA) Consent Decrees Major legal settlements that establish responsibility and standards for cleanup at NPL (Superfund) sites. Released periodically by United States District Courts after settlement by parties to litigation matters.		
D	Date of Government Version: 06/30/2020 Date Data Arrived at EDR: 07/15/2020 Date Made Active in Reports: 07/21/2020 Iumber of Days to Update: 6	Source: Department of Justice, Consent Decree Library Telephone: Varies Last EDR Contact: 07/06/2020 Next Scheduled EDR Contact: 10/19/2020 Data Release Frequency: Varies
BRS: Biennial Reporting System The Biennial Reporting System is a national system administered by the EPA that collects data on the generation and management of hazardous waste. BRS captures detailed data from two groups: Large Quantity Generators (LQG) and Treatment, Storage, and Disposal Facilities.		
D D	Pate of Government Version: 12/31/2015 Pate Data Arrived at EDR: 02/22/2017 Pate Made Active in Reports: 09/28/2017 Number of Days to Update: 218	Source: EPA/NTIS Telephone: 800-424-9346 Last EDR Contact: 06/22/2020 Next Scheduled EDR Contact: 10/05/2020 Data Release Frequency: Biennially
INDIAN RESERV: Indian Reservations This map layer portrays Indian administered lands of the United States that have any area equal to or greater than 640 acres.		
D	Date of Government Version: 12/31/2014 Date Data Arrived at EDR: 07/14/2015 Date Made Active in Reports: 01/10/2017 Number of Days to Update: 546	Source: USGS Telephone: 202-208-3710 Last EDR Contact: 07/07/2020 Next Scheduled EDR Contact: 10/19/2020 Data Release Frequency: Semi-Annually
FUSRAP: Formerly Utilized Sites Remedial Action Program DOE established the Formerly Utilized Sites Remedial Action Program (FUSRAP) in 1974 to remediate sites where radioactive contamination remained from Manhattan Project and early U.S. Atomic Energy Commission (AEC) operations.		
D D	Pate of Government Version: 08/08/2017 Pate Data Arrived at EDR: 09/11/2018 Pate Made Active in Reports: 09/14/2018 Number of Days to Update: 3	Source: Department of Energy Telephone: 202-586-3559 Last EDR Contact: 04/29/2020 Next Scheduled EDR Contact: 08/17/2020 Data Release Frequency: Varies
	A: Uranium Mill Tailings Sites Iranium ore was mined by private companies t	for federal government use in national defense programs. When the mills

Uranium ore was mined by private companies for federal government use in national defense programs. When the mills shut down, large piles of the sand-like material (mill tailings) remain after uranium has been extracted from the ore. Levels of human exposure to radioactive materials from the piles are low; however, in some cases tailings were used as construction materials before the potential health hazards of the tailings were recognized.

Date of Government Version: 08/30/2019 Date Data Arrived at EDR: 11/15/2019 Date Made Active in Reports: 01/28/2020 Number of Days to Update: 74	Source: Department of Energy Telephone: 505-845-0011 Last EDR Contact: 05/18/2020 Next Scheduled EDR Contact: 08/31/2020 Data Release Frequency: Varies
LEAD SMELTER 1: Lead Smelter Sites A listing of former lead smelter site locations.	
Date of Government Version: 04/27/2020 Date Data Arrived at EDR: 05/06/2020 Date Made Active in Reports: 05/28/2020 Number of Days to Update: 22	Source: Environmental Protection Agency Telephone: 703-603-8787 Last EDR Contact: 06/30/2020 Next Scheduled EDR Contact: 10/12/2020 Data Release Frequency: Varies
	ere secondary lead smelting was done from 1931and 1964. These sites gestion or inhalation of contaminated soil or dust
Date of Government Version: 04/05/2001 Date Data Arrived at EDR: 10/27/2010 Date Made Active in Reports: 12/02/2010 Number of Days to Update: 36	Source: American Journal of Public Health Telephone: 703-305-6451 Last EDR Contact: 12/02/2009 Next Scheduled EDR Contact: N/A Data Release Frequency: No Update Planned
on air pollution point sources regulated by the information comes from source reports by var steel mills, factories, and universities, and pro	System Facility Subsystem (AFS) Information Retrieval System (AIRS). AFS contains compliance data e U.S. EPA and/or state and local air regulatory agencies. This ious stationary sources of air pollution, such as electric power plants, wides information about the air pollutants they produce. Action, al level plant data. It is used to track emissions and compliance
Date of Government Version: 10/12/2016 Date Data Arrived at EDR: 10/26/2016 Date Made Active in Reports: 02/03/2017 Number of Days to Update: 100	Source: EPA Telephone: 202-564-2496 Last EDR Contact: 09/26/2017 Next Scheduled EDR Contact: 01/08/2018 Data Release Frequency: Annually
US AIRS MINOR: Air Facility System Data A listing of minor source facilities.	
Date of Government Version: 10/12/2016 Date Data Arrived at EDR: 10/26/2016 Date Made Active in Reports: 02/03/2017 Number of Days to Update: 100	Source: EPA Telephone: 202-564-2496 Last EDR Contact: 09/26/2017 Next Scheduled EDR Contact: 01/08/2018 Data Release Frequency: Annually
US MINES: Mines Master Index File Contains all mine identification numbers issue violation information.	ed for mines active or opened since 1971. The data also includes
Date of Government Version: 02/11/2020 Date Data Arrived at EDR: 02/25/2020 Date Made Active in Reports: 05/21/2020 Number of Days to Update: 86	Source: Department of Labor, Mine Safety and Health Administration Telephone: 303-231-5959 Last EDR Contact: 05/21/2020 Next Scheduled EDR Contact: 09/07/2020 Data Release Frequency: Semi-Annually
MINES VIOLATIONS: MSHA Violation Assessmer Mines violation and assessment information.	nt Data Department of Labor, Mine Safety & Health Administration.

Mines violation and assessment information. Department of Labor, Mine Safety & Health Administration.

Date of Government Version: 03/31/2020 Date Data Arrived at EDR: 04/01/2020 Date Made Active in Reports: 05/21/2020 Number of Days to Update: 50 Source: DOL, Mine Safety & Health Admi Telephone: 202-693-9424 Last EDR Contact: 05/27/2020 Next Scheduled EDR Contact: 09/14/2020 Data Release Frequency: Quarterly

US MINES 2: Ferrous and Nonferrous Metal Mines Database Listing

This map layer includes ferrous (ferrous metal mines are facilities that extract ferrous metals, such as iron ore or molybdenum) and nonferrous (Nonferrous metal mines are facilities that extract nonferrous metals, such as gold, silver, copper, zinc, and lead) metal mines in the United States.

Date of Government Version: 01/16/2018	Source: USGS
Date Data Arrived at EDR: 02/28/2020	Telephone: 703-648-7709
Date Made Active in Reports: 05/22/2020	Last EDR Contact: 05/27/2020
Number of Days to Update: 84	Next Scheduled EDR Contact: 09/07/2020
	Data Release Frequency: Varies

#### US MINES 3: Active Mines & Mineral Plants Database Listing

Active Mines and Mineral Processing Plant operations for commodities monitored by the Minerals Information Team of the USGS.

Date of Government Version: 04/14/2011 Date Data Arrived at EDR: 06/08/2011 Date Made Active in Reports: 09/13/2011 Number of Days to Update: 97 Source: USGS Telephone: 703-648-7709 Last EDR Contact: 05/21/2020 Next Scheduled EDR Contact: 09/07/2020 Data Release Frequency: Varies

### ABANDONED MINES: Abandoned Mines

An inventory of land and water impacted by past mining (primarily coal mining) is maintained by OSMRE to provide information needed to implement the Surface Mining Control and Reclamation Act of 1977 (SMCRA). The inventory contains information on the location, type, and extent of AML impacts, as well as, information on the cost associated with the reclamation of those problems. The inventory is based upon field surveys by State, Tribal, and OSMRE program officials. It is dynamic to the extent that it is modified as new problems are identified and existing problems are reclaimed.

Date of Government Version: 03/05/2020 Date Data Arrived at EDR: 03/06/2020 Date Made Active in Reports: 05/29/2020 Number of Days to Update: 84 Source: Department of Interior Telephone: 202-208-2609 Last EDR Contact: 06/19/2020 Next Scheduled EDR Contact: 09/21/2020 Data Release Frequency: Quarterly

### FINDS: Facility Index System/Facility Registry System

Facility Index System. FINDS contains both facility information and 'pointers' to other sources that contain more detail. EDR includes the following FINDS databases in this report: PCS (Permit Compliance System), AIRS (Aerometric Information Retrieval System), DOCKET (Enforcement Docket used to manage and track information on civil judicial enforcement cases for all environmental statutes), FURS (Federal Underground Injection Control), C-DOCKET (Criminal Docket System used to track criminal enforcement actions for all environmental statutes), FFIS (Federal Facilities Information System), STATE (State Environmental Laws and Statutes), and PADS (PCB Activity Data System).

Date of Government Version: 02/03/2020 Date Data Arrived at EDR: 03/03/2020 Date Made Active in Reports: 05/28/2020 Number of Days to Update: 86 Source: EPA Telephone: (415) 947-8000 Last EDR Contact: 06/02/2020 Next Scheduled EDR Contact: 09/14/2020 Data Release Frequency: Quarterly

#### UXO: Unexploded Ordnance Sites

A listing of unexploded ordnance site locations

Date of Government Version: 12/31/2017 Date Data Arrived at EDR: 01/17/2019 Date Made Active in Reports: 04/01/2019 Number of Days to Update: 74 Source: Department of Defense Telephone: 703-704-1564 Last EDR Contact: 07/09/2020 Next Scheduled EDR Contact: 10/26/2020 Data Release Frequency: Varies

Date of Government Version: 05/31/2018	Source: Environmental Protection Access
Date Data Arrived at EDR: 07/26/2018	Source: Environmental Protection Agency Telephone: 202-564-0527
Date Made Active in Reports: 10/05/2018	Last EDR Contact: 05/18/2020
Number of Days to Update: 71	Next Scheduled EDR Contact: 09/07/2020 Data Release Frequency: Varies
ECHO: Enforcement & Compliance History Inform ECHO provides integrated compliance and e	ation nforcement information for about 800,000 regulated facilities nationwide.
Date of Government Version: 04/04/2020	Source: Environmental Protection Agency
Date Data Arrived at EDR: 04/07/2020	Telephone: 202-564-2280
Date Made Active in Reports: 06/26/2020 Number of Days to Update: 80	Last EDR Contact: 07/02/2020 Next Scheduled EDR Contact: 10/19/2020
Number of Days to Optiate. 80	Data Release Frequency: Quarterly
UELS PROGRAM: EPA Fuels Program Register	ed Listing
This listing includes facilities that are register Programs. All companies now are required to	ed under the Part 80 (Code of Federal Regulations) EPA Fuels submit new and updated registrations.
Date of Government Version: 02/18/2020	Source: EPA
Date Data Arrived at EDR: 02/19/2020 Date Made Active in Reports: 05/14/2020	Telephone: 800-385-6164 Last EDR Contact: 05/19/2020
Number of Days to Update: 85	Next Scheduled EDR Contact: 08/31/2020
	Data Release Frequency: Quarterly
CA BOND EXP. PLAN: Bond Expenditure Plan Department of Health Services developed a Hazardous Substance Cleanup Bond Act fun	site-specific expenditure plan as the basis for an appropriation of ds. It is not updated.
Date of Government Version: 01/01/1989	Source: Department of Health Services
Date Data Arrived at EDR: 07/27/1994 Date Made Active in Reports: 08/02/1994	Telephone: 916-255-2118 Last EDR Contact: 05/31/1994
Number of Days to Update: 6	Next Scheduled EDR Contact: N/A
	Data Release Frequency: No Update Planned
CORTESE: "Cortese" Hazardous Waste & Substa The sites for the list are designated by the St Board (SWF/LS), and the Department of Tox	ate Water Resource Control Board (LUST), the Integrated Waste
Date of Government Version: 03/23/2020	Source: CAL EPA/Office of Emergency Information
Date Data Arrived at EDR: 03/24/2020	Telephone: 916-323-3400
Date Made Active in Reports: 06/05/2020	Last EDR Contact: 06/22/2020
Number of Days to Update: 73	Next Scheduled EDR Contact: 10/05/2020 Data Release Frequency: Quarterly
CUPA LIVERMORE-PLEASANTON: CUPA Facili list of facilities associated with the various CL	
Date of Government Version: 05/01/2019	Source: Livermore-Pleasanton Fire Department
Date Data Arrived at EDR: 05/14/2019	Telephone: 925-454-2361
Date Made Active in Reports: 07/17/2019 Number of Days to Update: 64	Last EDR Contact: 05/15/2020 Next Scheduled EDR Contact: 08/24/2020
	Data Release Frequency: Varies

Date of Government Version: 05/04/2020 Date Data Arrived at EDR: 05/06/2020 Date Made Active in Reports: 07/17/2020 Number of Days to Update: 72	Source: San Francisco County Department of Environmental Health Telephone: 415-252-3896 Last EDR Contact: 04/23/2020 Next Scheduled EDR Contact: 08/17/2020 Data Release Frequency: Varies	
DRYCLEAN AVAQMD: Antelope Valley Air Quality A listing of dry cleaners in the Antelope Valley	• • •	
Date of Government Version: 02/27/2020 Date Data Arrived at EDR: 02/28/2020 Date Made Active in Reports: 05/07/2020 Number of Days to Update: 69	Source: Antelope Valley Air Quality Management District Telephone: 661-723-8070 Last EDR Contact: 05/27/2020 Next Scheduled EDR Contact: 09/14/2020 Data Release Frequency: Varies	
power laundries, family and commercial; garm	EPA ID numbers. These are facilities with certain SIC codes: nent pressing and cleaner's agents; linen supply; coin-operated laundries ; carpet and upholster cleaning; industrial launderers; laundry and	
Date of Government Version: 12/04/2019 Date Data Arrived at EDR: 01/29/2020 Date Made Active in Reports: 04/09/2020 Number of Days to Update: 71	Source: Department of Toxic Substance Control Telephone: 916-327-4498 Last EDR Contact: 05/27/2020 Next Scheduled EDR Contact: 09/14/2020 Data Release Frequency: Annually	
DRYCLEAN SOUTH COAST: South Coast Air Quality Management District Drycleaner Listing A listing of dry cleaners in the South Coast Air Quality Management District		
Date of Government Version: 03/25/2020 Date Data Arrived at EDR: 03/26/2020 Date Made Active in Reports: 06/15/2020 Number of Days to Update: 81	Source: South Coast Air Quality Management District Telephone: 909-396-3211 Last EDR Contact: 05/15/2020 Next Scheduled EDR Contact: 09/07/2020 Data Release Frequency: Varies	
EMI: Emissions Inventory Data Toxics and criteria pollutant emissions data co	ollected by the ARB and local air pollution agencies.	
Date of Government Version: 12/31/2017 Date Data Arrived at EDR: 06/24/2019 Date Made Active in Reports: 08/22/2019 Number of Days to Update: 59	Source: California Air Resources Board Telephone: 916-322-2990 Last EDR Contact: 06/16/2020 Next Scheduled EDR Contact: 09/28/2020 Data Release Frequency: Varies	
ENF: Enforcement Action Listing A listing of Water Board Enforcement Actions. Formal is everything except Oral/Verbal Communication, Notice of Violation, Expedited Payment Letter, and Staff Enforcement Letter.		
Date of Government Version: 04/03/2020 Date Data Arrived at EDR: 04/07/2020 Date Made Active in Reports: 04/15/2020 Number of Days to Update: 8	Source: State Water Resoruces Control Board Telephone: 916-445-9379 Last EDR Contact: 07/21/2020 Next Scheduled EDR Contact: 11/02/2020 Data Release Frequency: Varies	
Financial Assurance 1: Financial Assurance Inform Financial Assurance information	nation Listing	
Date of Government Version: 04/09/2020 Date Data Arrived at EDR: 04/10/2020 Date Made Active in Reports: 07/01/2020 Number of Days to Update: 82	Source: Department of Toxic Substances Control Telephone: 916-255-3628 Last EDR Contact: 07/14/2020 Next Scheduled EDR Contact: 11/02/2020 Data Release Frequency: Varies	

#### Financial Assurance 2: Financial Assurance Information Listing

A listing of financial assurance information for solid waste facilities. Financial assurance is intended to ensure that resources are available to pay for the cost of closure, post-closure care, and corrective measures if the owner or operator of a regulated facility is unable or unwilling to pay.

Date of Government Version: 02/19/2020	Source: California Integrated Waste Management Board
Date Data Arrived at EDR: 02/20/2020	Telephone: 916-341-6066
Date Made Active in Reports: 04/24/2020	Last EDR Contact: 04/29/2020
Number of Days to Update: 64	Next Scheduled EDR Contact: 08/24/2020
	Data Release Frequency: Varies

### HAZNET: Facility and Manifest Data

Facility and Manifest Data. The data is extracted from the copies of hazardous waste manifests received each year by the DTSC. The annual volume of manifests is typically 700,000 - 1,000,000 annually, representing approximately 350,000 - 500,000 shipments. Data are from the manifests submitted without correction, and therefore many contain some invalid values for data elements such as generator ID, TSD ID, waste category, and disposal method. This database begins with calendar year 1993.

Date of Government Version: 12/31/2019	Source: California Environmental Protection Agency
Date Data Arrived at EDR: 04/15/2020	Telephone: 916-255-1136
Date Made Active in Reports: 07/02/2020	Last EDR Contact: 07/06/2020
Number of Days to Update: 78	Next Scheduled EDR Contact: 10/19/2020
	Data Release Frequency: Annually

### ICE: ICE

Contains data pertaining to the Permitted Facilities with Inspections / Enforcements sites tracked in Envirostor.

Date of Government Version: 02/18/2020	Source
Date Data Arrived at EDR: 02/19/2020	Teleph
Date Made Active in Reports: 04/24/2020	Last E
Number of Days to Update: 65	Next S

Source: Department of Toxic Subsances Control Telephone: 877-786-9427 Last EDR Contact: 05/18/2020 Next Scheduled EDR Contact: 08/31/2020 Data Release Frequency: Quarterly

### HIST CORTESE: Hazardous Waste & Substance Site List

The sites for the list are designated by the State Water Resource Control Board [LUST], the Integrated Waste Board [SWF/LS], and the Department of Toxic Substances Control [CALSITES]. This listing is no longer updated by the state agency.

Date of Government Version: 04/01/2001 Date Data Arrived at EDR: 01/22/2009 Date Made Active in Reports: 04/08/2009 Number of Days to Update: 76 Source: Department of Toxic Substances Control Telephone: 916-323-3400 Last EDR Contact: 01/22/2009 Next Scheduled EDR Contact: N/A Data Release Frequency: No Update Planned

### HWP: EnviroStor Permitted Facilities Listing

Detailed information on permitted hazardous waste facilities and corrective action ("cleanups") tracked in EnviroStor.

Date of Government Version: 02/18/2020	Source: Department of Toxic Substances Control
Date Data Arrived at EDR: 02/19/2020	Telephone: 916-323-3400
Date Made Active in Reports: 04/24/2020	Last EDR Contact: 05/18/2020
Number of Days to Update: 65	Next Scheduled EDR Contact: 08/31/2020
	Data Release Frequency: Quarterly

### HWT: Registered Hazardous Waste Transporter Database

A listing of hazardous waste transporters. In California, unless specifically exempted, it is unlawful for any person to transport hazardous wastes unless the person holds a valid registration issued by DTSC. A hazardous waste transporter registration is valid for one year and is assigned a unique registration number.

Date of Government Version: 04/06/2020	Source: Department of Toxic Substances Control
Date Data Arrived at EDR: 04/08/2020	Telephone: 916-440-7145
Date Made Active in Reports: 06/26/2020	Last EDR Contact: 07/07/2020
Number of Days to Update: 79	Next Scheduled EDR Contact: 10/19/2020
	Data Release Frequency: Quarterly

MINES: Mines Site Location Listing A listing of mine site locations from the Office of	of Mine Reclamation.	
Date of Government Version: 03/09/2020 Date Data Arrived at EDR: 03/10/2020 Date Made Active in Reports: 05/19/2020 Number of Days to Update: 70	Source: Department of Conservation Telephone: 916-322-1080 Last EDR Contact: 06/09/2020 Next Scheduled EDR Contact: 09/21/2020 Data Release Frequency: Quarterly	
	WMP) ensures the proper handling and disposal of medical waste by permitting it Facilities (PDF) and Transfer Stations (PDF) throughout the	
Date of Government Version: 02/12/2020 Date Data Arrived at EDR: 03/03/2020 Date Made Active in Reports: 05/14/2020 Number of Days to Update: 72	Source: Department of Public Health Telephone: 916-558-1784 Last EDR Contact: 06/02/2020 Next Scheduled EDR Contact: 09/14/2020 Data Release Frequency: Varies	
NPDES: NPDES Permits Listing A listing of NPDES permits, including stormwater.		
Date of Government Version: 02/10/2020 Date Data Arrived at EDR: 02/11/2020 Date Made Active in Reports: 04/20/2020 Number of Days to Update: 69	Source: State Water Resources Control Board Telephone: 916-445-9379 Last EDR Contact: 05/12/2020 Next Scheduled EDR Contact: 08/24/2020 Data Release Frequency: Quarterly	
	he Department of Pesticide Regulation. The DPR issues licenses that apply or sell pesticides; Pest control dealers and brokers; pplications.	
Date of Government Version: 03/02/2020 Date Data Arrived at EDR: 03/03/2020 Date Made Active in Reports: 05/14/2020 Number of Days to Update: 72	Source: Department of Pesticide Regulation Telephone: 916-445-4038 Last EDR Contact: 06/02/2020 Next Scheduled EDR Contact: 09/14/2020 Data Release Frequency: Quarterly	
PROC: Certified Processors Database A listing of certified processors.		
Date of Government Version: 03/09/2020 Date Data Arrived at EDR: 03/10/2020 Date Made Active in Reports: 05/19/2020 Number of Days to Update: 70	Source: Department of Conservation Telephone: 916-323-3836 Last EDR Contact: 06/09/2020 Next Scheduled EDR Contact: 09/21/2020 Data Release Frequency: Quarterly	
<b>o</b> 1	to counties by the State Water Resources Control Board and the tabase is no longer updated by the reporting agency.	
Date of Government Version: 03/12/2020 Date Data Arrived at EDR: 03/13/2020 Date Made Active in Reports: 05/21/2020 Number of Days to Update: 69	Source: State Water Resources Control Board Telephone: 916-445-3846 Last EDR Contact: 06/10/2020 Next Scheduled EDR Contact: 09/28/2020 Data Release Frequency: No Lipdate Planned	

Data Release Frequency: No Update Planned

### UIC: UIC Listing

A listing of wells identified as underground injection wells, in the California Oil and Gas Wells database.

Date of Government Version: 03/09/2020 Date Data Arrived at EDR: 03/10/2020 Date Made Active in Reports: 05/19/2020 Number of Days to Update: 70

Source: Deaprtment of Conservation Telephone: 916-445-2408 Last EDR Contact: 06/09/2020 Next Scheduled EDR Contact: 09/21/2020 Data Release Frequency: Varies

UIC GEO: Underground Injection Control Sites (GEOTRACKER) Underground control injection sites

Date of Government Version: 05/13/2020 Date Data Arrived at EDR: 05/13/2020 Date Made Active in Reports: 05/15/2020 Number of Days to Update: 2

Source: State Water Resource Control Board Telephone: 866-480-1028 Last EDR Contact: 06/09/2020 Next Scheduled EDR Contact: 09/21/2020 Data Release Frequency: Varies

### WASTEWATER PITS: Oil Wastewater Pits Listing

Water officials discovered that oil producers have been dumping chemical-laden wastewater into hundreds of unlined pits that are operating without proper permits. Inspections completed by the Central Valley Regional Water Quality Control Board revealed the existence of previously unidentified waste sites. The water boards review found that more than one-third of the region's active disposal pits are operating without permission.

Date of Government Version: 11/19/2019 Date Data Arrived at EDR: 01/07/2020 Date Made Active in Reports: 03/09/2020 Number of Days to Update: 62

Source: RWQCB, Central Valley Region Telephone: 559-445-5577 Last EDR Contact: 07/09/2020 Next Scheduled EDR Contact: 10/19/2020 Data Release Frequency: Varies

#### WDS: Waste Discharge System

Sites which have been issued waste discharge requirements.

Date of Government Version: 06/19/2007	Source: State Water Resources Control Board
Date Data Arrived at EDR: 06/20/2007	Telephone: 916-341-5227
Date Made Active in Reports: 06/29/2007	Last EDR Contact: 05/07/2020
Number of Days to Update: 9	Next Scheduled EDR Contact: 08/31/2020 Data Release Frequency: No Update Planned

#### WIP: Well Investigation Program Case List

Well Investigation Program case in the San Gabriel and San Fernando Valley area.

Date of Government Version: 07/03/2009	Source: Los Angeles Water Quality Control Board
Date Data Arrived at EDR: 07/21/2009	Telephone: 213-576-6726
Date Made Active in Reports: 08/03/2009	Last EDR Contact: 06/17/2020
Number of Days to Update: 13	Next Scheduled EDR Contact: 10/05/2020
	Data Release Frequency: No Update Planned

MILITARY PRIV SITES: Military Privatized Sites (GEOTRACKER) Military privatized sites

Date of Government Version: 05/13/2020 Date Data Arrived at EDR: 05/13/2020 Date Made Active in Reports: 05/15/2020 Number of Days to Update: 2

Source: State Water Resources Control Board Telephone: 866-480-1028 Last EDR Contact: 06/09/2020 Next Scheduled EDR Contact: 09/21/2020 Data Release Frequency: Varies

PROJECT: Project Sites (GEOTRACKER) Projects sites

Date of Government Version: 05/13/2020 Date Data Arrived at EDR: 05/13/2020 Date Made Active in Reports: 05/15/2020 Number of Days to Update: 2 Source: State Water Resources Control Board Telephone: 866-480-1028 Last EDR Contact: 06/09/2020 Next Scheduled EDR Contact: 09/21/2020 Data Release Frequency: Varies

### WDR: Waste Discharge Requirements Listing

In general, the Waste Discharge Requirements (WDRs) Program (sometimes also referred to as the "Non Chapter 15 (Non 15) Program") regulates point discharges that are exempt pursuant to Subsection 20090 of Title 27 and not subject to the Federal Water Pollution Control Act. Exemptions from Title 27 may be granted for nine categories of discharges (e.g., sewage, wastewater, etc.) that meet, and continue to meet, the preconditions listed for each specific exemption. The scope of the WDRs Program also includes the discharge of wastes classified as inert, pursuant to section 20230 of Title 27.

Date of Government Version: 03/09/2020 Date Data Arrived at EDR: 03/10/2020 Date Made Active in Reports: 05/19/2020 Number of Days to Update: 70 Source: State Water Resources Control Board Telephone: 916-341-5810 Last EDR Contact: 06/09/2020 Next Scheduled EDR Contact: 09/21/2020 Data Release Frequency: Quarterly

### CIWQS: California Integrated Water Quality System

The California Integrated Water Quality System (CIWQS) is a computer system used by the State and Regional Water Quality Control Boards to track information about places of environmental interest, manage permits and other orders, track inspections, and manage violations and enforcement activities.

Date of Government Version: 03/02/2020 Date Data Arrived at EDR: 03/03/2020 Date Made Active in Reports: 05/13/2020 Number of Days to Update: 71 Source: State Water Resources Control Board Telephone: 866-794-4977 Last EDR Contact: 06/02/2020 Next Scheduled EDR Contact: 09/14/2020 Data Release Frequency: Varies

#### CERS: CalEPA Regulated Site Portal Data

The CalEPA Regulated Site Portal database combines data about environmentally regulated sites and facilities in California into a single database. It combines data from a variety of state and federal databases, and provides an overview of regulated activities across the spectrum of environmental programs for any given location in California. These activities include hazardous materials and waste, state and federal cleanups, impacted ground and surface waters, and toxic materials

Date of Government Version: 04/20/2020 Date Data Arrived at EDR: 04/21/2020 Date Made Active in Reports: 07/13/2020 Number of Days to Update: 83 Source: California Environmental Protection Agency Telephone: 916-323-2514 Last EDR Contact: 07/21/2020 Next Scheduled EDR Contact: 11/02/2020 Data Release Frequency: Varies

NON-CASE INFO: Non-Case Information Sites (GEOTRACKER) Non-Case Information sites

Date of Government Version: 05/13/2020 Date Data Arrived at EDR: 05/13/2020 Date Made Active in Reports: 05/15/2020 Number of Days to Update: 2 Source: State Water Resources Control Board Telephone: 866-480-1028 Last EDR Contact: 06/09/2020 Next Scheduled EDR Contact: 09/21/2020 Data Release Frequency: Varies

OTHER OIL GAS: Other Oil & Gas Projects Sites (GEOTRACKER) Other Oil & Gas Projects sites

Date of Government Version: 05/13/2020	Source: State Water Resources Control Board
Date Data Arrived at EDR: 05/13/2020	Telephone: 866-480-1028
Date Made Active in Reports: 05/15/2020	Last EDR Contact: 06/09/2020
Number of Days to Update: 2	Next Scheduled EDR Contact: 09/21/2020
	Data Release Frequency: Varies

PROD WATER PONDS: Produced Water Ponds Sites (GEOTRACKER) Produced water ponds sites		
Date of Government Version: 05/13/2020 Date Data Arrived at EDR: 05/13/2020 Date Made Active in Reports: 05/15/2020 Number of Days to Update: 2	Source: State Water Resources Control Board Telephone: 866-480-1028 Last EDR Contact: 06/09/2020 Next Scheduled EDR Contact: 09/21/2020 Data Release Frequency: Varies	
SAMPLING POINT: Sampling Point ? Public Sites (GEOTRACKER) Sampling point - public sites		
Date of Government Version: 05/13/2020 Date Data Arrived at EDR: 05/13/2020 Date Made Active in Reports: 05/15/2020 Number of Days to Update: 2	Source: State Water Resources Control Board Telephone: 866-480-1028 Last EDR Contact: 06/09/2020 Next Scheduled EDR Contact: 09/21/2020 Data Release Frequency: Varies	
WELL STIM PROJ: Well Stimulation Project (GEOTRACKER) Includes areas of groundwater monitoring plans, a depiction of the monitoring network, and the facilities, boundaries, and subsurface characteristics of the oilfield and the features (oil and gas wells, produced water ponds, UIC wells, water supply wells, etc?) being monitored		
Date of Government Version: 05/13/2020 Date Data Arrived at EDR: 05/13/2020 Date Made Active in Reports: 05/15/2020 Number of Days to Update: 2	Source: State Water Resources Control Board Telephone: 866-480-1028 Last EDR Contact: 06/09/2020 Next Scheduled EDR Contact: 09/21/2020 Data Release Frequency: Varies	
HWTS: Hazardous Waste Tracking System DTSC maintains the Hazardous Waste Tracking System that stores ID number information since the early 1980s and manifest data since 1993. The system collects both manifest copies from the generator and destination facility.		
Date of Government Version: 04/08/2020 Date Data Arrived at EDR: 04/09/2020 Date Made Active in Reports: 07/01/2020 Number of Days to Update: 83	Source: Department of Toxic Substances Control Telephone: 916-324-2444 Last EDR Contact: 06/29/2020 Next Scheduled EDR Contact: 10/19/2020 Data Release Frequency: Varies	
	tion system that contains data on National Pollutant Discharge Elimination S tracks the permit, compliance, and enforcement status of NPDES	
Date of Government Version: 07/14/2011 Date Data Arrived at EDR: 08/05/2011 Date Made Active in Reports: 09/29/2011 Number of Days to Update: 55	Source: EPA, Office of Water Telephone: 202-564-2496 Last EDR Contact: 06/08/2020 Next Scheduled EDR Contact: 09/21/2020 Data Release Frequency: Semi-Annually	
PCS INACTIVE: Listing of Inactive PCS Permits An inactive permit is a facility that has shut do	own or is no longer discharging.	
Date of Government Version: 11/05/2014	Source: EPA	

Date of Government Version: 11/05/2014	Source: EPA
Date Data Arrived at EDR: 01/06/2015	Telephone: 202-564-2496
Date Made Active in Reports: 05/06/2015	Last EDR Contact: 07/09/2020
Number of Days to Update: 120	Next Scheduled EDR Contact: 10/19/2020
	Data Release Frequency: Semi-Annually

#### PCS ENF: Enforcement data No description is available for this data

Date of Government Version: 12/31/2014 Date Data Arrived at EDR: 02/05/2015 Date Made Active in Reports: 03/06/2015 Number of Days to Update: 29

MINES MRDS: Mineral Resources Data System Mineral Resources Data System

> Date of Government Version: 04/06/2018 Date Data Arrived at EDR: 10/21/2019 Date Made Active in Reports: 10/24/2019 Number of Days to Update: 3

Source: EPA Telephone: 202-564-2497 Last EDR Contact: 07/01/2020 Next Scheduled EDR Contact: 10/19/2020 Data Release Frequency: Varies

Source: USGS Telephone: 703-648-6533 Last EDR Contact: 05/21/2020 Next Scheduled EDR Contact: 09/07/2020 Data Release Frequency: Varies

### EDR HIGH RISK HISTORICAL RECORDS

### EDR Exclusive Records

EDR MGP: EDR Proprietary Manufactured Gas Plants

The EDR Proprietary Manufactured Gas Plant Database includes records of coal gas plants (manufactured gas plants) compiled by EDR's researchers. Manufactured gas sites were used in the United States from the 1800's to 1950's to produce a gas that could be distributed and used as fuel. These plants used whale oil, rosin, coal, or a mixture of coal, oil, and water that also produced a significant amount of waste. Many of the byproducts of the gas production, such as coal tar (oily waste containing volatile and non-volatile chemicals), sludges, oils and other compounds are potentially hazardous to human health and the environment. The byproduct from this process was frequently disposed of directly at the plant site and can remain or spread slowly, serving as a continuous source of soil and groundwater contamination.

Date of Government Version: N/A Date Data Arrived at EDR: N/A Date Made Active in Reports: N/A Number of Days to Update: N/A Source: EDR, Inc. Telephone: N/A Last EDR Contact: N/A Next Scheduled EDR Contact: N/A Data Release Frequency: No Update Planned

### EDR Hist Auto: EDR Exclusive Historical Auto Stations

EDR has searched selected national collections of business directories and has collected listings of potential gas station/filling station/service station sites that were available to EDR researchers. EDR's review was limited to those categories of sources that might, in EDR's opinion, include gas station/filling station/service station establishments. The categories reviewed included, but were not limited to gas, gas station, gasoline station, filling station, auto, automobile repair, auto service station, service station, etc. This database falls within a category of information EDR classifies as "High Risk Historical Records", or HRHR. EDR's HRHR effort presents unique and sometimes proprietary data about past sites and operations that typically create environmental concerns, but may not show up in current government records searches.

Date of Government Version: N/A Date Data Arrived at EDR: N/A Date Made Active in Reports: N/A Number of Days to Update: N/A Source: EDR, Inc. Telephone: N/A Last EDR Contact: N/A Next Scheduled EDR Contact: N/A Data Release Frequency: Varies

### EDR Hist Cleaner: EDR Exclusive Historical Cleaners

EDR has searched selected national collections of business directories and has collected listings of potential dry cleaner sites that were available to EDR researchers. EDR's review was limited to those categories of sources that might, in EDR's opinion, include dry cleaning establishments. The categories reviewed included, but were not limited to dry cleaners, cleaners, laundry, laundromat, cleaning/laundry, wash & dry etc. This database falls within a category of information EDR classifies as "High Risk Historical Records", or HRHR. EDR's HRHR effort presents unique and sometimes proprietary data about past sites and operations that typically create environmental concerns, but may not show up in current government records searches.

Date of Government Version: N/A Date Data Arrived at EDR: N/A Date Made Active in Reports: N/A Number of Days to Update: N/A Source: EDR, Inc. Telephone: N/A Last EDR Contact: N/A Next Scheduled EDR Contact: N/A Data Release Frequency: Varies

### EDR RECOVERED GOVERNMENT ARCHIVES

### Exclusive Recovered Govt. Archives

RGA LF: Recovered Government Archive Solid Waste Facilities List

The EDR Recovered Government Archive Landfill database provides a list of landfills derived from historical databases and includes many records that no longer appear in current government lists. Compiled from Records formerly available from the Department of Resources Recycling and Recovery in California.

Date of Government Version: N/A Date Data Arrived at EDR: 07/01/2013 Date Made Active in Reports: 01/13/2014 Number of Days to Update: 196 Source: Department of Resources Recycling and Recovery Telephone: N/A Last EDR Contact: 06/01/2012 Next Scheduled EDR Contact: N/A Data Release Frequency: Varies

RGA LUST: Recovered Government Archive Leaking Underground Storage Tank

The EDR Recovered Government Archive Leaking Underground Storage Tank database provides a list of LUST incidents derived from historical databases and includes many records that no longer appear in current government lists. Compiled from Records formerly available from the State Water Resources Control Board in California.

Date of Government Version: N/A Date Data Arrived at EDR: 07/01/2013 Date Made Active in Reports: 12/30/2013 Number of Days to Update: 182 Source: State Water Resources Control Board Telephone: N/A Last EDR Contact: 06/01/2012 Next Scheduled EDR Contact: N/A Data Release Frequency: Varies

### COUNTY RECORDS

#### ALAMEDA COUNTY:

CS ALAMEDA: Contaminated Sites

A listing of contaminated sites overseen by the Toxic Release Program (oil and groundwater contamination from chemical releases and spills) and the Leaking Underground Storage Tank Program (soil and ground water contamination from leaking petroleum USTs).

Date of Government Version: 01/09/2019 Date Data Arrived at EDR: 01/11/2019 Date Made Active in Reports: 03/05/2019 Number of Days to Update: 53 Source: Alameda County Environmental Health Services Telephone: 510-567-6700 Last EDR Contact: 06/30/2020 Next Scheduled EDR Contact: 10/19/2020 Data Release Frequency: Semi-Annually

UST ALAMEDA: Underground Tanks

Underground storage tank sites located in Alameda county.

Date of Government Version: 06/30/2020	Source: Alameda County Environmental Health Services
Date Data Arrived at EDR: 07/01/2020	Telephone: 510-567-6700
Date Made Active in Reports: 07/17/2020	Last EDR Contact: 06/30/2020
Number of Days to Update: 16	Next Scheduled EDR Contact: 10/19/2020
	Data Release Frequency: Semi-Annually

AMADOR COUNTY:

CUPA AMADOR: CUPA Facility List Cupa Facility List

> Date of Government Version: 05/18/2020 Date Data Arrived at EDR: 05/19/2020 Date Made Active in Reports: 06/01/2020 Number of Days to Update: 13

BUTTE COUNTY:

CUPA BUTTE: CUPA Facility Listing Cupa facility list.

> Date of Government Version: 04/21/2017 Date Data Arrived at EDR: 04/25/2017 Date Made Active in Reports: 08/09/2017 Number of Days to Update: 106

Source: Amador County Environmental Health Telephone: 209-223-6439 Last EDR Contact: 05/18/2020 Next Scheduled EDR Contact: 08/17/2020 Data Release Frequency: Varies

Source: Public Health Department Telephone: 530-538-7149 Last EDR Contact: 06/30/2020 Next Scheduled EDR Contact: 10/19/2020 Data Release Frequency: No Update Planned

### CALVERAS COUNTY:

CUPA CALVERAS: CUPA Facility Listing Cupa Facility Listing

> Date of Government Version: 03/27/2020 Date Data Arrived at EDR: 03/31/2020 Date Made Active in Reports: 06/15/2020 Number of Days to Update: 76

Source: Calveras County Environmental Health Telephone: 209-754-6399 Last EDR Contact: 06/17/2020 Next Scheduled EDR Contact: 10/05/2020 Data Release Frequency: Quarterly

### COLUSA COUNTY:

CUPA COLUSA: CUPA Facility List Cupa facility list.

> Date of Government Version: 04/06/2020 Date Data Arrived at EDR: 04/23/2020 Date Made Active in Reports: 07/10/2020 Number of Days to Update: 78

Source: Health & Human Services Telephone: 530-458-0396 Last EDR Contact: 04/06/2020 Next Scheduled EDR Contact: 08/17/2020 Data Release Frequency: Semi-Annually

### CONTRA COSTA COUNTY:

SL CONTRA COSTA: Site List

List includes sites from the underground tank, hazardous waste generator and business plan/2185 programs.

Date of Government Version: 04/01/2020 Date Data Arrived at EDR: 04/20/2020 Date Made Active in Reports: 07/06/2020 Number of Days to Update: 77 Source: Contra Costa Health Services Department Telephone: 925-646-2286 Last EDR Contact: 07/21/2020 Next Scheduled EDR Contact: 11/09/2020 Data Release Frequency: Semi-Annually

DEL NORTE COUNTY:

### CUPA DEL NORTE: CUPA Facility List Cupa Facility list

Date of Government Version: 04/16/2020 Date Data Arrived at EDR: 04/20/2020 Date Made Active in Reports: 07/08/2020 Number of Days to Update: 79

Source: Del Norte County Environmental Health Division Telephone: 707-465-0426 Last EDR Contact: 07/21/2020 Next Scheduled EDR Contact: 11/09/2020 Data Release Frequency: Varies

### EL DORADO COUNTY:

CUPA EL DORADO: CUPA Facility List CUPA facility list.

> Date of Government Version: 05/07/2020 Date Data Arrived at EDR: 05/07/2020 Date Made Active in Reports: 07/23/2020 Number of Days to Update: 77

Source: El Dorado County Environmental Management Department Telephone: 530-621-6623 Last EDR Contact: 07/21/2020 Next Scheduled EDR Contact: 11/09/2020 Data Release Frequency: Varies

### FRESNO COUNTY:

### CUPA FRESNO: CUPA Resources List

Certified Unified Program Agency. CUPA's are responsible for implementing a unified hazardous materials and hazardous waste management regulatory program. The agency provides oversight of businesses that deal with hazardous materials, operate underground storage tanks or aboveground storage tanks.

Date of Government Version: 01/10/2020 Date Data Arrived at EDR: 03/31/2020 Date Made Active in Reports: 06/15/2020 Number of Days to Update: 76 Source: Dept. of Community Health Telephone: 559-445-3271 Last EDR Contact: 06/30/2020 Next Scheduled EDR Contact: 10/12/2020 Data Release Frequency: Semi-Annually

### GLENN COUNTY:

CUPA GLENN: CUPA Facility List Cupa facility list

> Date of Government Version: 01/22/2018 Date Data Arrived at EDR: 01/24/2018 Date Made Active in Reports: 03/14/2018 Number of Days to Update: 49

Source: Glenn County Air Pollution Control District Telephone: 830-934-6500 Last EDR Contact: 07/14/2020 Next Scheduled EDR Contact: 11/02/2020 Data Release Frequency: No Update Planned

### HUMBOLDT COUNTY:

CUPA HUMBOLDT: CUPA Facility List CUPA facility list.

> Date of Government Version: 05/19/2020 Date Data Arrived at EDR: 05/20/2020 Date Made Active in Reports: 06/15/2020 Number of Days to Update: 26

Source: Humboldt County Environmental Health Telephone: N/A Last EDR Contact: 05/14/2020 Next Scheduled EDR Contact: 08/31/2020 Data Release Frequency: Semi-Annually

#### IMPERIAL COUNTY:

CUPA IMPERIAL: CUPA Facility List Cupa facility list.

> Date of Government Version: 04/09/2020 Date Data Arrived at EDR: 04/10/2020 Date Made Active in Reports: 07/01/2020 Number of Days to Update: 82

Source: San Diego Border Field Office Telephone: 760-339-2777 Last EDR Contact: 07/14/2020 Next Scheduled EDR Contact: 11/02/2020 Data Release Frequency: Varies

### INYO COUNTY:

CUPA INYO: CUPA Facility List Cupa facility list.

> Date of Government Version: 04/02/2018 Date Data Arrived at EDR: 04/03/2018 Date Made Active in Reports: 06/14/2018 Number of Days to Update: 72

Source: Inyo County Environmental Health Services Telephone: 760-878-0238 Last EDR Contact: 05/07/2020 Next Scheduled EDR Contact: 08/31/2020 Data Release Frequency: Varies

### KERN COUNTY:

UST KERN: Underground Storage Tank Sites & Tank Listing Kern County Sites and Tanks Listing.

Date of Government Version: 04/29/2020 Date Data Arrived at EDR: 05/05/2020 Date Made Active in Reports: 07/17/2020 Number of Days to Update: 73 Source: Kern County Environment Health Services Department Telephone: 661-862-8700 Last EDR Contact: 04/23/2020 Next Scheduled EDR Contact: 08/17/2020 Data Release Frequency: Quarterly

### KINGS COUNTY:

CUPA KINGS: CUPA Facility List

A listing of sites included in the county's Certified Unified Program Agency database. California's Secretary for Environmental Protection established the unified hazardous materials and hazardous waste regulatory program as required by chapter 6.11 of the California Health and Safety Code. The Unified Program consolidates the administration, permits, inspections, and enforcement activities.

Date of Government Version: 02/13/2020 Date Data Arrived at EDR: 02/14/2020 Date Made Active in Reports: 04/24/2020 Number of Days to Update: 70 Source: Kings County Department of Public Health Telephone: 559-584-1411 Last EDR Contact: 05/07/2020 Next Scheduled EDR Contact: 08/31/2020 Data Release Frequency: Varies

#### LAKE COUNTY:

CUPA LAKE: CUPA Facility List Cupa facility list

> Date of Government Version: 04/20/2020 Date Data Arrived at EDR: 04/28/2020 Date Made Active in Reports: 07/14/2020 Number of Days to Update: 77

Source: Lake County Environmental Health Telephone: 707-263-1164 Last EDR Contact: 07/08/2020 Next Scheduled EDR Contact: 10/26/2020 Data Release Frequency: Varies

### LASSEN COUNTY:

Cl	JPA LASSEN: CUPA Facility List Cupa facility list	
	Date of Government Version: 01/30/2020 Date Data Arrived at EDR: 01/31/2020 Date Made Active in Reports: 04/09/2020 Number of Days to Update: 69	Source: Lassen County Environmental Health Telephone: 530-251-8528 Last EDR Contact: 07/14/2020 Next Scheduled EDR Contact: 11/02/2020 Data Release Frequency: Varies
LC	DS ANGELES COUNTY:	
AC		nation is at or above the MCL as designated by region 9 EPA office. Date area is a cleanup plan of lead-impacted soil surrounding the former
	Date of Government Version: 03/30/2009 Date Data Arrived at EDR: 03/31/2009 Date Made Active in Reports: 10/23/2009 Number of Days to Update: 206	Source: N/A Telephone: N/A Last EDR Contact: 06/10/2020 Next Scheduled EDR Contact: 09/28/2020 Data Release Frequency: No Update Planned
Н	MS LOS ANGELES: HMS: Street Number List Industrial Waste and Underground Storage Ta	ink Sites.
	Date of Government Version: 03/26/2020 Date Data Arrived at EDR: 03/26/2020 Date Made Active in Reports: 06/15/2020 Number of Days to Update: 81	Source: Department of Public Works Telephone: 626-458-3517 Last EDR Contact: 06/30/2020 Next Scheduled EDR Contact: 10/19/2020 Data Release Frequency: Semi-Annually
LF	LOS ANGELES: List of Solid Waste Facilities Solid Waste Facilities in Los Angeles County.	
	Date of Government Version: 04/13/2020 Date Data Arrived at EDR: 04/14/2020 Date Made Active in Reports: 07/01/2020 Number of Days to Update: 78	Source: La County Department of Public Works Telephone: 818-458-5185 Last EDR Contact: 07/13/2020 Next Scheduled EDR Contact: 10/26/2020 Data Release Frequency: Varies
LF	LOS ANGELES CITY: City of Los Angeles Land Landfills owned and maintained by the City of	
	Date of Government Version: 01/01/2019 Date Data Arrived at EDR: 01/15/2019 Date Made Active in Reports: 03/07/2019 Number of Days to Update: 51	Source: Engineering & Construction Division Telephone: 213-473-7869 Last EDR Contact: 07/08/2020 Next Scheduled EDR Contact: 10/26/2020 Data Release Frequency: Varies
LC	OS ANGELES AST: Active & Inactive AST Inventor A listing of active & inactive above ground petr Angeles.	ory roleum storage tank site locations, located in the City of Los
	Date of Government Version: 06/01/2019 Date Data Arrived at EDR: 06/25/2019 Date Made Active in Reports: 08/22/2019 Number of Days to Update: 58	Source: Los Angeles Fire Department Telephone: 213-978-3800 Last EDR Contact: 06/25/2020 Next Scheduled EDR Contact: 10/05/2020

Next Scheduled EDR Contact: 10/05/2020

Data Release Frequency: Varies

Number of Days to Update: 58

#### LOS ANGELES CO LF METHANE: Methane Producing Landfills

This data was created on April 30, 2012 to represent known disposal sites in Los Angeles County that may produce and emanate methane gas. The shapefile contains disposal sites within Los Angeles County that once accepted degradable refuse material. Information used to create this data was extracted from a landfill survey performed by County Engineers (Major Waste System Map, 1973) as well as historical records from CalRecycle, Regional Water Quality Control Board, and Los Angeles County Department of Public Health

Date of Government Version: 04/30/2012	Source: Los Angeles County Department of Public Works
Date Data Arrived at EDR: 04/17/2019	Telephone: 626-458-6973
Date Made Active in Reports: 05/29/2019	Last EDR Contact: 07/13/2020
Number of Days to Update: 42	Next Scheduled EDR Contact: 10/26/2020
	Data Release Frequency: No Update Planned

LOS ANGELES HM: Active & Inactive Hazardous Materials Inventory A listing of active & inactive hazardous materials facility locations, located in the City of Los Angeles.

Date of Government Version: 06/01/2019 Date Data Arrived at EDR: 06/25/2019 Date Made Active in Reports: 08/22/2019 Number of Days to Update: 58 Source: Los Angeles Fire Department Telephone: 213-978-3800 Last EDR Contact: 06/25/2020 Next Scheduled EDR Contact: 10/05/2020 Data Release Frequency: Varies

### LOS ANGELES UST: Active & Inactive UST Inventory

A listing of active & inactive underground storage tank site locations and underground storage tank historical sites, located in the City of Los Angeles.

Date of Government Version: 06/01/2019 Date Data Arrived at EDR: 06/25/2019 Date Made Active in Reports: 08/22/2019 Number of Days to Update: 58 Source: Los Angeles Fire Department Telephone: 213-978-3800 Last EDR Contact: 06/25/2020 Next Scheduled EDR Contact: 10/05/2020 Data Release Frequency: Varies

#### SITE MIT LOS ANGELES: Site Mitigation List Industrial sites that have had some sort of spill or complaint.

Date of Government Version: 03/25/2020Source: CommonDate Data Arrived at EDR: 04/14/2020Telephone: 323Date Made Active in Reports: 07/01/2020Last EDR ContaNumber of Days to Update: 78Next Scheduled

Source: Community Health Services Telephone: 323-890-7806 Last EDR Contact: 07/17/2020 Next Scheduled EDR Contact: 10/26/2020 Data Release Frequency: Annually

UST EL SEGUNDO: City of El Segundo Underground Storage Tank Underground storage tank sites located in El Segundo city.

Date of Government Version: 01/21/2017 Date Data Arrived at EDR: 04/19/2017 Date Made Active in Reports: 05/10/2017 Number of Days to Update: 21 Source: City of El Segundo Fire Department Telephone: 310-524-2236 Last EDR Contact: 07/08/2020 Next Scheduled EDR Contact: 10/26/2020 Data Release Frequency: No Update Planned

#### UST LONG BEACH: City of Long Beach Underground Storage Tank Underground storage tank sites located in the city of Long Beach.

Date of Government Version: 04/22/2019Source: City of Long Beach Fire DepartmentDate Data Arrived at EDR: 04/23/2019Telephone: 562-570-2563Date Made Active in Reports: 06/27/2019Last EDR Contact: 07/14/2020Number of Days to Update: 65Next Scheduled EDR Contact: 11/02/2020Data Release Frequency: Varies

UST TORRANCE: City of Torrance Underground Storage Tank Underground storage tank sites located in the city of Torrance.

Date of Government Version: 06/27/2019 Date Data Arrived at EDR: 07/30/2019 Date Made Active in Reports: 10/02/2019 Number of Days to Update: 64 Source: City of Torrance Fire Department Telephone: 310-618-2973 Last EDR Contact: 07/14/2020 Next Scheduled EDR Contact: 11/02/2020 Data Release Frequency: Semi-Annually

### MADERA COUNTY:

#### CUPA MADERA: CUPA Facility List

A listing of sites included in the county's Certified Unified Program Agency database. California's Secretary for Environmental Protection established the unified hazardous materials and hazardous waste regulatory program as required by chapter 6.11 of the California Health and Safety Code. The Unified Program consolidates the administration, permits, inspections, and enforcement activities.

Date of Government Version: 02/24/2020 Date Data Arrived at EDR: 02/25/2020 Date Made Active in Reports: 05/07/2020 Number of Days to Update: 72 Source: Madera County Environmental Health Telephone: 559-675-7823 Last EDR Contact: 05/07/2020 Next Scheduled EDR Contact: 08/31/2020 Data Release Frequency: Varies

### MARIN COUNTY:

UST MARIN: Underground Storage Tank Sites Currently permitted USTs in Marin County.

> Date of Government Version: 09/26/2018 Date Data Arrived at EDR: 10/04/2018 Date Made Active in Reports: 11/02/2018 Number of Days to Update: 29

Source: Public Works Department Waste Management Telephone: 415-473-6647 Last EDR Contact: 06/24/2020 Next Scheduled EDR Contact: 10/12/2020 Data Release Frequency: Semi-Annually

### MERCED COUNTY:

CUPA MERCED: CUPA Facility List CUPA facility list.

> Date of Government Version: 11/18/2019 Date Data Arrived at EDR: 11/20/2019 Date Made Active in Reports: 01/03/2020 Number of Days to Update: 44

Source: Merced County Environmental Health Telephone: 209-381-1094 Last EDR Contact: 05/06/2020 Next Scheduled EDR Contact: 08/17/2020 Data Release Frequency: Varies

### MONO COUNTY:

CUPA MONO: CUPA Facility List CUPA Facility List

> Date of Government Version: 02/21/2020 Date Data Arrived at EDR: 03/05/2020 Date Made Active in Reports: 05/13/2020 Number of Days to Update: 69

Source: Mono County Health Department Telephone: 760-932-5580 Last EDR Contact: 05/15/2020 Next Scheduled EDR Contact: 09/07/2020 Data Release Frequency: Varies

### MONTEREY COUNTY:

### CUPA MONTEREY: CUPA Facility Listing

CUPA Program listing from the Environmental Health Division.

Date of Government Version: 11/06/2019	Source: Monterey County Health Department
Date Data Arrived at EDR: 11/07/2019	Telephone: 831-796-1297
Date Made Active in Reports: 01/08/2020	Last EDR Contact: 07/08/2020
Number of Days to Update: 62	Next Scheduled EDR Contact: 10/12/2020
	Data Release Frequency: Varies

#### NAPA COUNTY:

LUST NAPA: Sites With Reported Contamination

A listing of leaking underground storage tank sites located in Napa county.

Date of Government Version: 01/09/2017 Date Data Arrived at EDR: 01/11/2017 Date Made Active in Reports: 03/02/2017 Number of Days to Update: 50

Source: Napa County Department of Environmental Management Telephone: 707-253-4269 Last EDR Contact: 05/15/2020 Next Scheduled EDR Contact: 09/07/2020 Data Release Frequency: No Update Planned

UST NAPA: Closed and Operating Underground Storage Tank Sites Underground storage tank sites located in Napa county.

Date of Government Version: 09/05/2019	Source: Napa County Department of Environmental Management
Date Data Arrived at EDR: 09/09/2019	Telephone: 707-253-4269
Date Made Active in Reports: 10/31/2019	Last EDR Contact: 05/15/2020
Number of Days to Update: 52	Next Scheduled EDR Contact: 09/07/2020
	Data Release Frequency: No Update Planned

### NEVADA COUNTY:

CUPA NEVADA: CUPA Facility List CUPA facility list.

> Date of Government Version: 02/05/2020 Date Data Arrived at EDR: 02/06/2020 Date Made Active in Reports: 04/15/2020 Number of Days to Update: 69

Source: Community Development Agency Telephone: 530-265-1467 Last EDR Contact: 07/21/2020 Next Scheduled EDR Contact: 11/09/2020 Data Release Frequency: Varies

### ORANGE COUNTY:

IND\_SITE ORANGE: List of Industrial Site Cleanups Petroleum and non-petroleum spills.

Date of Government Version: 01/02/2020 Date Data Arrived at EDR: 02/05/2020 Date Made Active in Reports: 04/15/2020 Number of Days to Update: 70

Source: Health Care Agency Telephone: 714-834-3446 Last EDR Contact: 05/04/2020 Next Scheduled EDR Contact: 08/17/2020 Data Release Frequency: Annually

### LUST ORANGE: List of Underground Storage Tank Cleanups Orange County Underground Storage Tank Cleanups (LUST).

Date of Government Version: 01/02/2020 Date Data Arrived at EDR: 02/05/2020 Date Made Active in Reports: 04/15/2020 Number of Days to Update: 70

Source: Health Care Agency Telephone: 714-834-3446 Last EDR Contact: 05/04/2020 Next Scheduled EDR Contact: 08/17/2020 Data Release Frequency: Quarterly

UST ORANGE: List of Underground Storage Tank Facilities Orange County Underground Storage Tank Facilities (UST).

Date of Government Version: 05/01/2020 Date Data Arrived at EDR: 05/05/2020 Date Made Active in Reports: 07/17/2020 Number of Days to Update: 73 Source: Health Care Agency Telephone: 714-834-3446 Last EDR Contact: 05/05/2020 Next Scheduled EDR Contact: 08/17/2020 Data Release Frequency: Quarterly

### PLACER COUNTY:

MS PLACER: Master List of Facilities

List includes aboveground tanks, underground tanks and cleanup sites.

Date of Government Version: 03/02/2020 Date Data Arrived at EDR: 03/03/2020 Date Made Active in Reports: 05/13/2020 Number of Days to Update: 71 Source: Placer County Health and Human Services Telephone: 530-745-2363 Last EDR Contact: 05/27/2020 Next Scheduled EDR Contact: 09/14/2020 Data Release Frequency: Semi-Annually

### PLUMAS COUNTY:

CUPA PLUMAS: CUPA Facility List Plumas County CUPA Program facilities.

> Date of Government Version: 03/31/2019 Date Data Arrived at EDR: 04/23/2019 Date Made Active in Reports: 06/26/2019 Number of Days to Update: 64

Source: Plumas County Environmental Health Telephone: 530-283-6355 Last EDR Contact: 07/14/2020 Next Scheduled EDR Contact: 11/02/2020 Data Release Frequency: Varies

#### RIVERSIDE COUNTY:

LUST RIVERSIDE: Listing of Underground Tank Cleanup Sites Riverside County Underground Storage Tank Cleanup Sites (LUST).

Date of Government Version: 03/10/2020 Date Data Arrived at EDR: 03/11/2020 Date Made Active in Reports: 05/20/2020 Number of Days to Update: 70 Source: Department of Environmental Health Telephone: 951-358-5055 Last EDR Contact: 02/10/2020 Next Scheduled EDR Contact: 09/28/2020 Data Release Frequency: Quarterly

UST RIVERSIDE: Underground Storage Tank Tank List Underground storage tank sites located in Riverside county.

Date of Government Version: 03/10/2020 Date Data Arrived at EDR: 03/11/2020 Date Made Active in Reports: 05/20/2020 Number of Days to Update: 70 Source: Department of Environmental Health Telephone: 951-358-5055 Last EDR Contact: 06/10/2020 Next Scheduled EDR Contact: 09/28/2020 Data Release Frequency: Quarterly

### SACRAMENTO COUNTY:

CS SACRAMENTO: Toxic Site Clean-Up List

List of sites where unauthorized releases of potentially hazardous materials have occurred.

Date of Government Version: 02/18/2020
Date Data Arrived at EDR: 03/31/2020
Date Made Active in Reports: 06/15/2020
Number of Days to Update: 76

Source: Sacramento County Environmental Management Telephone: 916-875-8406 Last EDR Contact: 07/02/2020 Next Scheduled EDR Contact: 10/12/2020 Data Release Frequency: Quarterly

### ML SACRAMENTO: Master Hazardous Materials Facility List

Any business that has hazardous materials on site - hazardous material storage sites, underground storage tanks, waste generators.

Date of Government Version: 02/24/2020 Date Data Arrived at EDR: 03/31/2020 Date Made Active in Reports: 06/17/2020 Number of Days to Update: 78 Source: Sacramento County Environmental Management Telephone: 916-875-8406 Last EDR Contact: 07/02/2020 Next Scheduled EDR Contact: 10/12/2020 Data Release Frequency: Quarterly

### SAN BENITO COUNTY:

CUPA SAN BENITO: CUPA Facility List Cupa facility list

> Date of Government Version: 04/24/2020 Date Data Arrived at EDR: 04/28/2020 Date Made Active in Reports: 07/13/2020 Number of Days to Update: 76

Source: San Benito County Environmental Health Telephone: N/A Last EDR Contact: 04/23/2020 Next Scheduled EDR Contact: 08/17/2020 Data Release Frequency: Varies

### SAN BERNARDINO COUNTY:

PERMITS SAN BERNARDINO: Hazardous Material Permits

This listing includes underground storage tanks, medical waste handlers/generators, hazardous materials handlers, hazardous waste generators, and waste oil generators/handlers.

Date of Government Version: 02/25/2020Source: San Bernardino County Fire Department Hazardous Materials DivisionDate Data Arrived at EDR: 02/26/2020Telephone: 909-387-3041Date Made Active in Reports: 05/07/2020Last EDR Contact: 04/23/2020Number of Days to Update: 71Next Scheduled EDR Contact: 08/17/2020Data Release Frequency: Quarterly

### SAN DIEGO COUNTY:

#### HMMD SAN DIEGO: Hazardous Materials Management Division Database

The database includes: HE58 - This report contains the business name, site address, business phone number, establishment 'H' permit number, type of permit, and the business status. HE17 - In addition to providing the same information provided in the HE58 listing, HE17 provides inspection dates, violations received by the establishment, hazardous waste generated, the quantity, method of storage, treatment/disposal of waste and the hauler, and information on underground storage tanks. Unauthorized Release List - Includes a summary of environmental contamination cases in San Diego County (underground tank cases, non-tank cases, groundwater contamination, and soil contamination are included.)

Date of Government Version: 03/02/2020 Date Data Arrived at EDR: 03/03/2020 Date Made Active in Reports: 05/13/2020 Number of Days to Update: 71 Source: Hazardous Materials Management Division Telephone: 619-338-2268 Last EDR Contact: 06/02/2020 Next Scheduled EDR Contact: 09/14/2020 Data Release Frequency: Quarterly

### LF SAN DIEGO: Solid Waste Facilities San Diego County Solid Waste Facilities.

Date of Government Version: 04/18/2018 Date Data Arrived at EDR: 04/24/2018 Date Made Active in Reports: 06/19/2018 Number of Days to Update: 56 Source: Department of Health Services Telephone: 619-338-2209 Last EDR Contact: 07/14/2020 Next Scheduled EDR Contact: 11/02/2020 Data Release Frequency: Varies

### SAN DIEGO CO LOP: Local Oversight Program Listing

A listing of all LOP release sites that are or were under the County of San Diego's jurisdiction. Included are closed or transferred cases, open cases, and cases that did not have a case type indicated. The cases without a case type are mostly complaints; however, some of them could be LOP cases.

Date of Government Version: 04/09/2020 Date Data Arrived at EDR: 04/10/2020 Date Made Active in Reports: 06/26/2020 Number of Days to Update: 77 Source: Department of Environmental Health Telephone: 858-505-6874 Last EDR Contact: 07/14/2020 Next Scheduled EDR Contact: 11/02/2020 Data Release Frequency: Varies

### SAN DIEGO CO SAM: Environmental Case Listing

The listing contains all underground tank release cases and projects pertaining to properties contaminated with hazardous substances that are actively under review by the Site Assessment and Mitigation Program.

Date of Government Version: 03/23/2010 Date Data Arrived at EDR: 06/15/2010 Date Made Active in Reports: 07/09/2010 Number of Days to Update: 24 Source: San Diego County Department of Environmental Health Telephone: 619-338-2371 Last EDR Contact: 05/27/2020 Next Scheduled EDR Contact: 09/14/2020 Data Release Frequency: No Update Planned

### SAN FRANCISCO COUNTY:

LUST SAN FRANCISCO: Local Oversite Facilities

A listing of leaking underground storage tank sites located in San Francisco county.

Date of Government Version: 09/19/2008	Source: Department Of Public Health San Francisco County
Date Data Arrived at EDR: 09/19/2008	Telephone: 415-252-3920
Date Made Active in Reports: 09/29/2008	Last EDR Contact: 04/23/2020
Number of Days to Update: 10	Next Scheduled EDR Contact: 08/17/2020
	Data Release Frequency: No Update Planned

#### UST SAN FRANCISCO: Underground Storage Tank Information Underground storage tank sites located in San Francisco county.

Date of Government Version: 05/04/2020 Source:

Date Data Arrived at EDR: 05/06/2020 Date Made Active in Reports: 07/17/2020 Number of Days to Update: 72 Source: Department of Public Health Telephone: 415-252-3920 Last EDR Contact: 04/23/2020 Next Scheduled EDR Contact: 08/17/2020 Data Release Frequency: Quarterly

#### SAN JOAQUIN COUNTY:

UST SAN JOAQUIN: San Joaquin Co. UST

A listing of underground storage tank locations in San Joaquin county.

Date of Government Version: 06/22/2018	Source: Environmental Health Department
Date Data Arrived at EDR: 06/26/2018	Telephone: N/A
Date Made Active in Reports: 07/11/2018	Last EDR Contact: 06/10/2020
Number of Days to Update: 15	Next Scheduled EDR Contact: 09/28/2020
	Data Release Frequency: Semi-Annually

SAN LUIS OBISPO COUNTY:

CUPA SAN LUIS OBISPO: CUPA Facility List Cupa Facility List.	
Date of Government Version: 02/18/2020 Date Data Arrived at EDR: 02/20/2020 Date Made Active in Reports: 04/24/2020 Number of Days to Update: 64	Source: San Luis Obispo County Public Health Department Telephone: 805-781-5596 Last EDR Contact: 05/07/2020 Next Scheduled EDR Contact: 08/31/2020 Data Release Frequency: Varies
SAN MATEO COUNTY:	
BI SAN MATEO: Business Inventory List includes Hazardous Materials Business PI	an, hazardous waste generators, and underground storage tanks.
Date of Government Version: 02/20/2020 Date Data Arrived at EDR: 02/20/2020 Date Made Active in Reports: 04/24/2020 Number of Days to Update: 64	Source: San Mateo County Environmental Health Services Division Telephone: 650-363-1921 Last EDR Contact: 06/12/2020 Next Scheduled EDR Contact: 09/21/2020 Data Release Frequency: Annually
LUST SAN MATEO: Fuel Leak List A listing of leaking underground storage tank s	ites located in San Mateo county.
Date of Government Version: 03/29/2019 Date Data Arrived at EDR: 03/29/2019 Date Made Active in Reports: 05/29/2019 Number of Days to Update: 61	Source: San Mateo County Environmental Health Services Division Telephone: 650-363-1921 Last EDR Contact: 06/03/2020 Next Scheduled EDR Contact: 09/21/2020 Data Release Frequency: Semi-Annually
SANTA BARBARA COUNTY:	
CUPA SANTA BARBARA: CUPA Facility Listing CUPA Program Listing from the Environmenta	I Health Services division.
Date of Government Version: 09/08/2011 Date Data Arrived at EDR: 09/09/2011 Date Made Active in Reports: 10/07/2011 Number of Days to Update: 28	Source: Santa Barbara County Public Health Department Telephone: 805-686-8167 Last EDR Contact: 05/07/2020 Next Scheduled EDR Contact: 08/31/2020 Data Release Frequency: No Update Planned
SANTA CLARA COUNTY:	
CUPA SANTA CLARA: Cupa Facility List Cupa facility list	
Date of Government Version: 02/14/2020 Date Data Arrived at EDR: 02/19/2020 Date Made Active in Reports: 04/24/2020 Number of Days to Update: 65	Source: Department of Environmental Health Telephone: 408-918-1973 Last EDR Contact: 05/07/2020 Next Scheduled EDR Contact: 08/31/2020 Data Release Frequency: Varies
HIST LUST SANTA CLARA: HIST LUST - Fuel Leak Site Activity Report A listing of open and closed leaking underground storage tanks. This listing is no longer updated by the county. Leaking underground storage tanks are now handled by the Department of Environmental Health.	
Date of Government Version: 03/29/2005 Date Data Arrived at EDR: 03/30/2005 Date Made Active in Reports: 04/21/2005 Number of Days to Update: 22	Source: Santa Clara Valley Water District Telephone: 408-265-2600 Last EDR Contact: 03/23/2009 Next Scheduled EDR Contact: 06/22/2009 Data Release Frequency: No Lindate Planned

Next Scheduled EDR Contact: 06/22/2009 Data Release Frequency: No Update Planned

### LUST SANTA CLARA: LOP Listing

A listing of leaking underground storage tanks located in Santa Clara county.

Date of Government Version: 03/03/2014	
Date Data Arrived at EDR: 03/05/2014	
Date Made Active in Reports: 03/18/2014	
Number of Days to Update: 13	

Source: Department of Environmental Health Telephone: 408-918-3417 Last EDR Contact: 05/15/2020 Next Scheduled EDR Contact: 09/07/2020 Data Release Frequency: No Update Planned

SAN JOSE HAZMAT: Hazardous Material Facilities Hazardous material facilities, including underground storage tank sites.

Date of Government Version: 04/22/2020 Date Data Arrived at EDR: 04/24/2020 Date Made Active in Reports: 05/07/2020 Number of Days to Update: 13	Source: City of San Jose Fire Department Telephone: 408-535-7694 Last EDR Contact: 04/23/2020 Next Scheduled EDR Contact: 08/17/2020 Data Release Frequency: Annually
	Data Release Frequency. Annually

### SANTA CRUZ COUNTY:

CUPA SANTA CRUZ: CUPA Facility List CUPA facility listing.

Date of Government Version: 01/21/2017 Date Data Arrived at EDR: 02/22/2017 Date Made Active in Reports: 05/23/2017 Number of Days to Update: 90 Source: Santa Cruz County Environmental Health Telephone: 831-464-2761 Last EDR Contact: 05/07/2020 Next Scheduled EDR Contact: 08/31/2020 Data Release Frequency: Varies

### SHASTA COUNTY:

CUPA SHASTA: CUPA Facility List Cupa Facility List.

> Date of Government Version: 06/15/2017 Date Data Arrived at EDR: 06/19/2017 Date Made Active in Reports: 08/09/2017 Number of Days to Update: 51

Source: Shasta County Department of Resource Management Telephone: 530-225-5789 Last EDR Contact: 05/07/2020 Next Scheduled EDR Contact: 08/31/2020 Data Release Frequency: Varies

### SOLANO COUNTY:

LUST SOLANO: Leaking Underground Storage Tanks

A listing of leaking underground storage tank sites located in Solano county.

Date of Government Version: 06/04/2019	Source: Solano County Department of Environmental Management
Date Data Arrived at EDR: 06/06/2019	Telephone: 707-784-6770
Date Made Active in Reports: 08/13/2019	Last EDR Contact: 05/26/2020
Number of Days to Update: 68	Next Scheduled EDR Contact: 09/13/2020
	Data Release Frequency: Quarterly

#### UST SOLANO: Underground Storage Tanks

Underground storage tank sites located in Solano county.

Date of Government Version: 03/02/2020	Source: Solano County Department of Environmental Management
Date Data Arrived at EDR: 03/04/2020	Telephone: 707-784-6770
Date Made Active in Reports: 05/14/2020	Last EDR Contact: 06/23/2020
Number of Days to Update: 71	Next Scheduled EDR Contact: 09/14/2020
	Data Release Frequency: Quarterly

SONOMA COUNTY:

### CUPA SONOMA: Cupa Facility List Cupa Facility list

Date of Government Version: 02/25/2020 Date Data Arrived at EDR: 02/26/2020 Date Made Active in Reports: 03/11/2020 Number of Days to Update: 14 Source: County of Sonoma Fire & Emergency Services Department Telephone: 707-565-1174 Last EDR Contact: 06/30/2020 Next Scheduled EDR Contact: 10/05/2020 Data Release Frequency: Varies

## LUST SONOMA: Leaking Underground Storage Tank Sites

A listing of leaking underground storage tank sites located in Sonoma county.

Date of Government Version: 04/03/2020	Source: Department of Health Services
Date Data Arrived at EDR: 04/08/2020	Telephone: 707-565-6565
Date Made Active in Reports: 06/26/2020	Last EDR Contact: 06/17/2020
Number of Days to Update: 79	Next Scheduled EDR Contact: 10/05/2020
	Data Release Frequency: Quarterly

### STANISLAUS COUNTY:

CUPA STANISLAUS: CUPA Facility List Cupa facility list

> Date of Government Version: 02/04/2020 Date Data Arrived at EDR: 02/05/2020 Date Made Active in Reports: 04/15/2020 Number of Days to Update: 70

Source: Stanislaus County Department of Ennvironmental Protection Telephone: 209-525-6751 Last EDR Contact: 07/06/2020 Next Scheduled EDR Contact: 10/26/2020 Data Release Frequency: Varies

### SUTTER COUNTY:

UST SUTTER: Underground Storage Tanks Underground storage tank sites located in Sutter county.

Date of Government Version: 01/23/2020 Date Data Arrived at EDR: 03/03/2020 Date Made Active in Reports: 05/08/2020 Number of Days to Update: 66 Source: Sutter County Environmental Health Services Telephone: 530-822-7500 Last EDR Contact: 05/27/2020 Next Scheduled EDR Contact: 09/14/2020 Data Release Frequency: Semi-Annually

### TEHAMA COUNTY:

### CUPA TEHAMA: CUPA Facility List Cupa facilities

Date of Government Version: 03/16/2020 Date Data Arrived at EDR: 03/17/2020 Date Made Active in Reports: 05/26/2020 Number of Days to Update: 70 Source: Tehama County Department of Environmental Health Telephone: 530-527-8020 Last EDR Contact: 05/14/2020 Next Scheduled EDR Contact: 08/17/2020 Data Release Frequency: Varies

### TRINITY COUNTY:

CUPA TRINITY: CUPA Facility List Cupa facility list

Date of Government Version: 04/09/2020 Date Data Arrived at EDR: 04/10/2020 Date Made Active in Reports: 07/01/2020 Number of Days to Update: 82 Source: Department of Toxic Substances Control Telephone: 760-352-0381 Last EDR Contact: 07/14/2020 Next Scheduled EDR Contact: 11/02/2020 Data Release Frequency: Varies

### TULARE COUNTY:

CUPA TULARE: CUPA Facility List Cupa program facilities

> Date of Government Version: 02/10/2020 Date Data Arrived at EDR: 02/11/2020 Date Made Active in Reports: 04/20/2020 Number of Days to Update: 69

Source: Tulare County Environmental Health Services Division Telephone: 559-624-7400 Last EDR Contact: 05/14/2020 Next Scheduled EDR Contact: 08/17/2020 Data Release Frequency: Varies

### TUOLUMNE COUNTY:

CUPA TUOLUMNE: CUPA Facility List Cupa facility list

> Date of Government Version: 04/23/2018 Date Data Arrived at EDR: 04/25/2018 Date Made Active in Reports: 06/25/2018 Number of Days to Update: 61

Source: Divison of Environmental Health Telephone: 209-533-5633 Last EDR Contact: 07/14/2020 Next Scheduled EDR Contact: 11/02/2020 Data Release Frequency: Varies

### VENTURA COUNTY:

BWT VENTURA: Business Plan, Hazardous Waste Producers, and Operating Underground Tanks The BWT list indicates by site address whether the Environmental Health Division has Business Plan (B), Waste Producer (W), and/or Underground Tank (T) information.

Date of Government Version: 03/26/2020 Date Data Arrived at EDR: 04/23/2020 Date Made Active in Reports: 07/09/2020 Number of Days to Update: 77 Source: Ventura County Environmental Health Division Telephone: 805-654-2813 Last EDR Contact: 07/20/2020 Next Scheduled EDR Contact: 11/02/2020 Data Release Frequency: Quarterly

LF VENTURA: Inventory of Illegal Abandoned and Inactive Sites Ventura County Inventory of Closed, Illegal Abandoned, and Inactive Sites.

Date of Government Version: 12/01/20113Date Data Arrived at EDR: 12/01/20113Date Made Active in Reports: 01/19/20121Number of Days to Update: 494

Source: Environmental Health Division Telephone: 805-654-2813 Last EDR Contact: 06/24/2020 Next Scheduled EDR Contact: 10/12/2020 Data Release Frequency: No Update Planned

## LUST VENTURA: Listing of Underground Tank Cleanup Sites

Ventura County Underground Storage Tank Cleanup Sites (LUST).

Date of Government Version: 05/29/2008	Source: Environmental Health Division
Date Data Arrived at EDR: 06/24/2008	Telephone: 805-654-2813
Date Made Active in Reports: 07/31/2008	Last EDR Contact: 04/29/2020
Number of Days to Update: 37	Next Scheduled EDR Contact: 08/24/2020
	Data Release Frequency: No Update Planned

#### MED WASTE VENTURA: Medical Waste Program List

To protect public health and safety and the environment from potential exposure to disease causing agents, the Environmental Health Division Medical Waste Program regulates the generation, handling, storage, treatment and disposal of medical waste throughout the County.

Date of Government Version: 03/26/2020	Source: Ventura County Resource Management Agency
Date Data Arrived at EDR: 04/23/2020	Telephone: 805-654-2813
Date Made Active in Reports: 07/09/2020	Last EDR Contact: 07/20/2020
Number of Days to Update: 77	Next Scheduled EDR Contact: 11/02/2020
	Data Release Frequency: Quarterly

### UST VENTURA: Underground Tank Closed Sites List

Ventura County Operating Underground Storage Tank Sites (UST)/Underground Tank Closed Sites List.

Date of Government Version: 01/27/2020 Date Data Arrived at EDR: 03/10/2020 Date Made Active in Reports: 05/20/2020 Number of Days to Update: 71 Source: Environmental Health Division Telephone: 805-654-2813 Last EDR Contact: 06/09/2020 Next Scheduled EDR Contact: 09/21/2020 Data Release Frequency: Quarterly

### YOLO COUNTY:

UST YOLO: Underground Storage Tank Comprehensive Facility Report Underground storage tank sites located in Yolo county.

Date of Government Version: 03/23/2020 Date Data Arrived at EDR: 04/01/2020 Date Made Active in Reports: 06/17/2020 Number of Days to Update: 77 Source: Yolo County Department of Health Telephone: 530-666-8646 Last EDR Contact: 06/24/2020 Next Scheduled EDR Contact: 10/12/2020 Data Release Frequency: Annually

### YUBA COUNTY:

CUPA YUBA: CUPA Facility List	
CUPA facility listing for Yuba County.	

Date of Government Version: 04/27/2020 Date Data Arrived at EDR: 04/29/2020 Date Made Active in Reports: 07/17/2020 Number of Days to Update: 79 Source: Yuba County Environmental Health Department Telephone: 530-749-7523 Last EDR Contact: 07/21/2020 Next Scheduled EDR Contact: 11/09/2020 Data Release Frequency: Varies

### **OTHER DATABASE(S)**

Depending on the geographic area covered by this report, the data provided in these specialty databases may or may not be complete. For example, the existence of wetlands information data in a specific report does not mean that all wetlands in the area covered by the report are included. Moreover, the absence of any reported wetlands information does not necessarily mean that wetlands do not exist in the area covered by the report.

### CT MANIFEST: Hazardous Waste Manifest Data

Facility and manifest data. Manifest is a document that lists and tracks hazardous waste from the generator through transporters to a tsd facility.

Date of Government Version: 01/30/2020	Source: Department of Energy & Environmental Protection
Date Data Arrived at EDR: 01/30/2020	Telephone: 860-424-3375
Date Made Active in Reports: 03/09/2020	Last EDR Contact: 05/12/2020
Number of Days to Update: 39	Next Scheduled EDR Contact: 08/24/2020 Data Release Frequency: No Update Planned

Hazardous waste manifest information.	
Date of Government Version: 12/31/2018 Date Data Arrived at EDR: 04/10/2019 Date Made Active in Reports: 05/16/2019 Number of Days to Update: 36	Source: Department of Environmental Protection Telephone: N/A Last EDR Contact: 07/09/2020 Next Scheduled EDR Contact: 10/19/2020 Data Release Frequency: Annually
NY MANIFEST: Facility and Manifest Data Manifest is a document that lists and tracks facility.	hazardous waste from the generator through transporters to a TSD
Date of Government Version: 01/01/2019 Date Data Arrived at EDR: 04/29/2020 Date Made Active in Reports: 07/10/2020 Number of Days to Update: 72	Source: Department of Environmental Conservation Telephone: 518-402-8651 Last EDR Contact: 04/29/2020 Next Scheduled EDR Contact: 08/10/2020 Data Release Frequency: Quarterly
PA MANIFEST: Manifest Information Hazardous waste manifest information.	
Date of Government Version: 06/30/2018 Date Data Arrived at EDR: 07/19/2019 Date Made Active in Reports: 09/10/2019 Number of Days to Update: 53	Source: Department of Environmental Protection Telephone: 717-783-8990 Last EDR Contact: 07/09/2020 Next Scheduled EDR Contact: 10/26/2020 Data Release Frequency: Annually
RI MANIFEST: Manifest information Hazardous waste manifest information	
Date of Government Version: 12/31/2018 Date Data Arrived at EDR: 10/02/2019 Date Made Active in Reports: 12/10/2019 Number of Days to Update: 69	Source: Department of Environmental Management Telephone: 401-222-2797 Last EDR Contact: 05/14/2020 Next Scheduled EDR Contact: 08/31/2020 Data Release Frequency: Annually
WI MANIFEST: Manifest Information Hazardous waste manifest information.	
Date of Government Version: 05/31/2018 Date Data Arrived at EDR: 06/19/2019 Date Made Active in Reports: 09/03/2019 Number of Days to Update: 76	Source: Department of Natural Resources Telephone: N/A Last EDR Contact: 06/04/2020 Next Scheduled EDR Contact: 09/21/2020 Data Release Frequency: Annually
	s, Petrochemicals, Gas Liquids (LPG/NGL), and Specialty le (Natural Gas, Gas Liquids (LPG/NGL), and Specialty Gases

Gases (Miscellaneous)) N = Natural Gas Bundle (Natural Gas, Gas Liquids (LPG/NGL), and Specialty Gases (Miscellaneous)). This map includes information copyrighted by Endeavor Business Media. This information is provided on a best effort basis and Endeavor Business Media does not guarantee its accuracy nor warrant its fitness for any particular purpose. Such information has been reprinted with the permission of Endeavor Business Media.

## Electric Power Transmission Line Data

Source: Endeavor Business Media

This map includes information copyrighted by Endeavor Business Media. This information is provided on a best effort basis and Endeavor Business Media does not guarantee its accuracy nor warrant its fitness for any particular purpose. Such information has been reprinted with the permission of Endeavor Business Media.

Sensitive Receptors: There are individuals deemed sensitive receptors due to their fragile immune systems and special sensitivity to environmental discharges. These sensitive receptors typically include the elderly, the sick, and children. While the location of all sensitive receptors cannot be determined, EDR indicates those buildings and facilities - schools, daycares, hospitals, medical centers, and nursing homes - where individuals who are sensitive receptors are likely to be located.

AHA Hospitals: Source: American Hospital Association, Inc. Telephone: 312-280-5991 The database includes a listing of hospitals based on the American Hospital Association's annual survey of hospitals. Medical Centers: Provider of Services Listing Source: Centers for Medicare & Medicaid Services Telephone: 410-786-3000 A listing of hospitals with Medicare provider number, produced by Centers of Medicare & Medicaid Services, a federal agency within the U.S. Department of Health and Human Services. Nursing Homes Source: National Institutes of Health Telephone: 301-594-6248 Information on Medicare and Medicaid certified nursing homes in the United States. **Public Schools** Source: National Center for Education Statistics Telephone: 202-502-7300 The National Center for Education Statistics' primary database on elementary and secondary public education in the United States. It is a comprehensive, annual, national statistical database of all public elementary and secondary schools and school districts, which contains data that are comparable across all states. **Private Schools** Source: National Center for Education Statistics Telephone: 202-502-7300 The National Center for Education Statistics' primary database on private school locations in the United States. **Daycare Centers: Licensed Facilities** Source: Department of Social Services Telephone: 916-657-4041

Flood Zone Data: This data was obtained from the Federal Emergency Management Agency (FEMA). It depicts 100-year and 500-year flood zones as defined by FEMA. It includes the National Flood Hazard Layer (NFHL) which incorporates Flood Insurance Rate Map (FIRM) data and Q3 data from FEMA in areas not covered by NFHL.

Source: FEMA Telephone: 877-336-2627 Date of Government Version: 2003, 2015

NWI: National Wetlands Inventory. This data, available in select counties across the country, was obtained by EDR in 2002, 2005 and 2010 from the U.S. Fish and Wildlife Service.

State Wetlands Data: Wetland Inventory Source: Department of Fish and Wildlife Telephone: 916-445-0411

Current USGS 7.5 Minute Topographic Map Source: U.S. Geological Survey

### STREET AND ADDRESS INFORMATION

© 2015 TomTom North America, Inc. All rights reserved. This material is proprietary and the subject of copyright protection and other intellectual property rights owned by or licensed to Tele Atlas North America, Inc. The use of this material is subject to the terms of a license agreement. You will be held liable for any unauthorized copying or disclosure of this material.

## **GEOCHECK ®- PHYSICAL SETTING SOURCE ADDENDUM**

### TARGET PROPERTY ADDRESS

SLOPE ROAD 9463-9477A SLOPE ROAD **SANTEE, CA 92071** 

## TARGET PROPERTY COORDINATES

Latitude (North):	32.826873 - 32° 49' 36.74''
Longitude (West):	116.990471 - 116° 59' 25.70"
Universal Tranverse Mercator:	Zone 11
UTM X (Meters):	500891.9
UTM Y (Meters):	3631903.8
Elevation:	421 ft. above sea level

### USGS TOPOGRAPHIC MAP

Target Property Map:	5622884 EL CAJON, CA			
Version Date:	2012			
West Map:	5622828 LA MESA, CA			
Version Date:	2012			

EDR's GeoCheck Physical Setting Source Addendum is provided to assist the environmental professional in forming an opinion about the impact of potential contaminant migration.

Assessment of the impact of contaminant migration generally has two principle investigative components:

- Groundwater flow direction, and
   Groundwater flow velocity.

Groundwater flow direction may be impacted by surface topography, hydrology, hydrogeology, characteristics of the soil, and nearby wells. Groundwater flow velocity is generally impacted by the nature of the geologic strata.

## **GROUNDWATER FLOW DIRECTION INFORMATION**

Groundwater flow direction for a particular site is best determined by a qualified environmental professional using site-specific well data. If such data is not reasonably ascertainable, it may be necessary to rely on other sources of information, such as surface topographic information, hydrologic information, hydrogeologic data collected on nearby properties, and regional groundwater flow information (from deep aquifers).

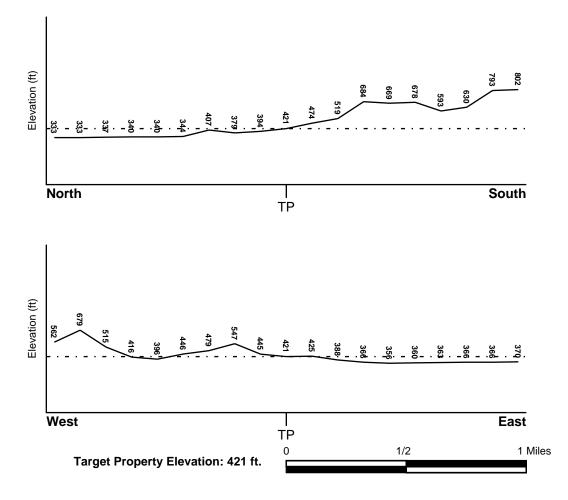
### **TOPOGRAPHIC INFORMATION**

Surface topography may be indicative of the direction of surficial groundwater flow. This information can be used to assist the environmental professional in forming an opinion about the impact of nearby contaminated properties or, should contamination exist on the target property, what downgradient sites might be impacted.

### TARGET PROPERTY TOPOGRAPHY

General Topographic Gradient: General NE

### SURROUNDING TOPOGRAPHY: ELEVATION PROFILES



Source: Topography has been determined from the USGS 7.5' Digital Elevation Model and should be evaluated on a relative (not an absolute) basis. Relative elevation information between sites of close proximity should be field verified.

## HYDROLOGIC INFORMATION

Surface water can act as a hydrologic barrier to groundwater flow. Such hydrologic information can be used to assist the environmental professional in forming an opinion about the impact of nearby contaminated properties or, should contamination exist on the target property, what downgradient sites might be impacted.

Refer to the Physical Setting Source Map following this summary for hydrologic information (major waterways and bodies of water).

### FEMA FLOOD ZONE

Flood Plain Panel at Target Property	FEMA Source Type
06073C1653G	FEMA FIRM Flood data
Additional Panels in search area:	FEMA Source Type
06073C1634G 06073C1661G	FEMA FIRM Flood data FEMA FIRM Flood data
NATIONAL WETLAND INVENTORY	NWI Electronic
NWI Quad at Target Property EL CAJON	Data Coverage YES - refer to the Overview Map and Detail Map

### HYDROGEOLOGIC INFORMATION

Hydrogeologic information obtained by installation of wells on a specific site can often be an indicator of groundwater flow direction in the immediate area. Such hydrogeologic information can be used to assist the environmental professional in forming an opinion about the impact of nearby contaminated properties or, should contamination exist on the target property, what downgradient sites might be impacted.

Site-Specific Hydrogeological Data*:			
Search Radius:	1.25 miles		
Status:	Not found		

### **AQUIFLOW®**

Search Radius: 1.000 Mile.

EDR has developed the AQUIFLOW Information System to provide data on the general direction of groundwater flow at specific points. EDR has reviewed reports submitted by environmental professionals to regulatory authorities at select sites and has extracted the date of the report, groundwater flow direction as determined hydrogeologically, and the depth to water table.

	LOCATION	GENERAL DIRECTION
MAP ID	FROM TP	GROUNDWATER FLOW
1	1/2 - 1 Mile SE	NE
3	1/2 - 1 Mile NNE	NNW
4	1/2 - 1 Mile NNE	Not Reported
5	1/2 - 1 Mile NE	Varies
1G	1/2 - 1 Mile NNE	NNW
2G	1/2 - 1 Mile NNE	Not Reported
3G	1/2 - 1 Mile NE	Varies

MAP ID 4G LOCATION FROM TP 1/2 - 1 Mile SE GENERAL DIRECTION GROUNDWATER FLOW NE

For additional site information, refer to Physical Setting Source Map Findings.

### **GROUNDWATER FLOW VELOCITY INFORMATION**

Groundwater flow velocity information for a particular site is best determined by a qualified environmental professional using site specific geologic and soil strata data. If such data are not reasonably ascertainable, it may be necessary to rely on other sources of information, including geologic age identification, rock stratigraphic unit and soil characteristics data collected on nearby properties and regional soil information. In general, contaminant plumes move more quickly through sandy-gravelly types of soils than silty-clayey types of soils.

### **GEOLOGIC INFORMATION IN GENERAL AREA OF TARGET PROPERTY**

Geologic information can be used by the environmental professional in forming an opinion about the relative speed at which contaminant migration may be occurring.

### **ROCK STRATIGRAPHIC UNIT**

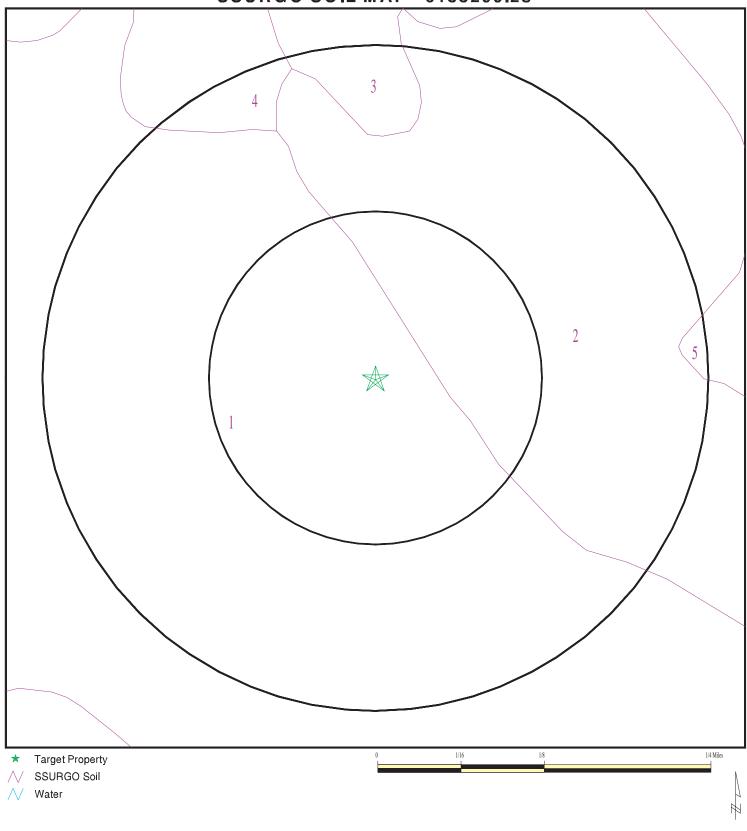
### **GEOLOGIC AGE IDENTIFICATION**

Plutonic and Intrusive Rocks

Era:	Mesozoic	Category:
System:	Cretaceous	
Series:	Cretaceous granitic rocks	
Code:	Kg (decoded above as Era, System &	Series)

Geologic Age and Rock Stratigraphic Unit Source: P.G. Schruben, R.E. Arndt and W.J. Bawiec, Geology of the Conterminous U.S. at 1:2,500,000 Scale - a digital representation of the 1974 P.B. King and H.M. Beikman Map, USGS Digital Data Series DDS - 11 (1994).

SSURGO SOIL MAP - 6133299.2s



		Royal Environmental Services John Royal 6133299.2s July 24, 2020 1:36 pm
	Copyri	ght © 2020 EDR, Inc. © 2015 TomTom Rel. 2015.

## DOMINANT SOIL COMPOSITION IN GENERAL AREA OF TARGET PROPERTY

The U.S. Department of Agriculture's (USDA) Soil Conservation Service (SCS) leads the National Cooperative Soil Survey (NCSS) and is responsible for collecting, storing, maintaining and distributing soil survey information for privately owned lands in the United States. A soil map in a soil survey is a representation of soil patterns in a landscape. The following information is based on Soil Conservation Service SSURGO data.

Soil Map ID: 1	
Soil Component Name:	DIABLO
Soil Surface Texture:	clay
Hydrologic Group:	Class D - Very slow infiltration rates. Soils are clayey, have a high water table, or are shallow to an impervious layer.
Soil Drainage Class:	Well drained
Hydric Status: Not hydric	
Corrosion Potential - Uncoated Steel:	High
Depth to Bedrock Min:	> 0 inches
Depth to Watertable Min:	> 0 inches

	Soil Layer Information						
	Boundary			Classification		Saturated hydraulic	
Layer	Upper	Lower	Soil Texture Class	AASHTO Group	Unified Soil	conductivity micro m/sec	Soil Reaction (pH)
1	0 inches	14 inches	clay	Silt-Clay Materials (more than 35 pct. passing No. 200), Clayey Soils.	Not reported	Max: Min:	Max: Min:
2	14 inches	31 inches	clay	Silt-Clay Materials (more than 35 pct. passing No. 200), Clayey Soils.	Not reported	Max: Min:	Max: Min:
3	31 inches	35 inches	weathered bedrock	Silt-Clay Materials (more than 35 pct. passing No. 200), Clayey Soils.	Not reported	Max: Min:	Max: Min:

### Soil Map ID: 2

Soil Component Name:	FALLBROOK
Soil Surface Texture:	sandy loam
Hydrologic Group:	Class B - Moderate infiltration rates. Deep and moderately deep, moderately well and well drained soils with moderately coarse textures.
Soil Drainage Class:	Well drained
Hydric Status: Not hydric	
Corrosion Potential - Uncoated Steel:	Moderate
Depth to Bedrock Min:	> 0 inches
Depth to Watertable Min:	> 0 inches

	1		Soil Layer	r Information		Saturated	
	Boundary			Classi	Classification		
Layer	Upper Lower		Soil Texture Class	AASHTO Group	Unified Soil	hydraulic conductivity micro m/sec	Soil Reaction (pH)
1	0 inches	7 inches	sandy loam	Silt-Clay Materials (more than 35 pct. passing No. 200), Silty Soils.	Not reported	Max: Min:	Max: Min:
2	7 inches	11 inches	loam	Silt-Clay Materials (more than 35 pct. passing No. 200), Silty Soils.	Not reported	Max: Min:	Max: Min:
3	11 inches	27 inches	sandy clay loam	Silt-Clay Materials (more than 35 pct. passing No. 200), Silty Soils.	Not reported	Max: Min:	Max: Min:
4	27 inches	40 inches	loam	Silt-Clay Materials (more than 35 pct. passing No. 200), Silty Soils.	Not reported	Max: Min:	Max: Min:
5	40 inches	44 inches	weathered bedrock	Silt-Clay Materials (more than 35 pct. passing No. 200), Silty Soils.	Not reported	Max: Min:	Max: Min:

Soil Map ID: 3	
Soil Component Name:	DIABLO
Soil Surface Texture:	clay
Hydrologic Group:	Class D - Very slow infiltration rates. Soils are clayey, have a high water table, or are shallow to an impervious layer.
Soil Drainage Class:	Well drained
Hydric Status: Not hydric	
Corrosion Potential - Uncoated Steel:	High
Depth to Bedrock Min:	> 0 inches
Depth to Watertable Min:	> 0 inches

Soil Layer Information							
	Bou	Indary		Classi	Classification		
Layer	Upper	Lower	Soil Texture Class	AASHTO Group	Unified Soil	hydraulic conductivity micro m/sec	Soil Reactior (pH)
1	0 inches	14 inches	clay	Silt-Clay Materials (more than 35 pct. passing No. 200), Clayey Soils.	Not reported	Max: Min:	Max: Min:
2	14 inches	31 inches	clay	Silt-Clay Materials (more than 35 pct. passing No. 200), Clayey Soils.	Not reported	Max: Min:	Max: Min:
3	31 inches	35 inches	weathered bedrock	Silt-Clay Materials (more than 35 pct. passing No. 200), Clayey Soils.	Not reported	Max: Min:	Max: Min:

Soil Map ID: 4	
Soil Component Name:	DIABLO
Soil Surface Texture:	clay
Hydrologic Group:	Class D - Very slow infiltration rates. Soils are clayey, have a high water table, or are shallow to an impervious layer.
Soil Drainage Class:	Well drained

Hydric Status: Not hydric

Corrosion Potential - Uncoated Steel: High

Depth to Bedrock Min: > 0 inches

Depth to Watertable Min: > 0 inches

Soil Layer Information							
	Bou	Indary		Classi	Classification		
Layer	Upper	Lower	Soil Texture Class	AASHTO Group	Unified Soil	hydraulic conductivity micro m/sec	Soil Reaction (pH)
1	0 inches	14 inches	clay	Silt-Clay Materials (more than 35 pct. passing No. 200), Clayey Soils.	Not reported	Max: Min:	Max: Min:
2	14 inches	31 inches	clay	Silt-Clay Materials (more than 35 pct. passing No. 200), Clayey Soils.	Not reported	Max: Min:	Max: Min:
3	31 inches	35 inches	weathered bedrock	Silt-Clay Materials (more than 35 pct. passing No. 200), Clayey Soils.	Not reported	Max: Min:	Max: Min:

Soil Map ID: 5	
Soil Component Name:	SALINAS
Soil Surface Texture:	clay loam
Hydrologic Group:	Class B - Moderate infiltration rates. Deep and moderately deep, moderately well and well drained soils with moderately coarse textures.
Soil Drainage Class:	Well drained
Hydric Status: Not hydric	
Corrosion Potential - Uncoated Steel:	High
Depth to Bedrock Min:	> 0 inches
Depth to Watertable Min:	> 0 inches

			Soil Laye	Information			
Boundary				Classi	Classification		
Layer	Upper	Lower	Soil Texture Class	AASHTO Group	Unified Soil	hydraulic conductivity micro m/sec	Soil Reaction (pH)
1	0 inches	22 inches	clay loam	Silt-Clay	FINE-GRAINED	Max: 4	Max: 8.4
				Materials (more than 35 pct. passing No.	SOILS, Silts and Clays (liquid limit less than	Min: 1.4	Min: 7.9
				200), Clayey Soils.	50%), Lean Clay		
2	22 inches	46 inches	clay loam	Silt-Clay Materials (more than 35 pct. passing No. 200), Clayey Soils.	FINE-GRAINED SOILS, Silts and Clays (liquid limit less than 50%), Lean Clay	Max: 4 Min: 1.4	Max: 8.4 Min: 7.9
3	46 inches	64 inches	loam	Silt-Clay Materials (more than 35 pct. passing No. 200), Clayey Soils.	FINE-GRAINED SOILS, Silts and Clays (liquid limit less than 50%), Lean Clay	Max: 4 Min: 1.4	Max: 8.4 Min: 7.9

#### LOCAL / REGIONAL WATER AGENCY RECORDS

EDR Local/Regional Water Agency records provide water well information to assist the environmental professional in assessing sources that may impact ground water flow direction, and in forming an opinion about the impact of contaminant migration on nearby drinking water wells.

#### WELL SEARCH DISTANCE INFORMATION

DATABASE	SEARCH DISTANCE (miles)
Federal USGS	1.000
Federal FRDS PWS	Nearest PWS within 1 mile
State Database	1.000

#### FEDERAL USGS WELL INFORMATION

		LOCATION
MAP ID	WELL ID	FROM TP
2	USGS40000129898	1/2 - 1 Mile NE

#### FEDERAL FRDS PUBLIC WATER SUPPLY SYSTEM INFORMATION

MAP ID	WELL ID	LOCATION FROM TP

#### FEDERAL FRDS PUBLIC WATER SUPPLY SYSTEM INFORMATION

		LOCATION
MAP ID	WELL ID	FROM TP
No PWS System Found		

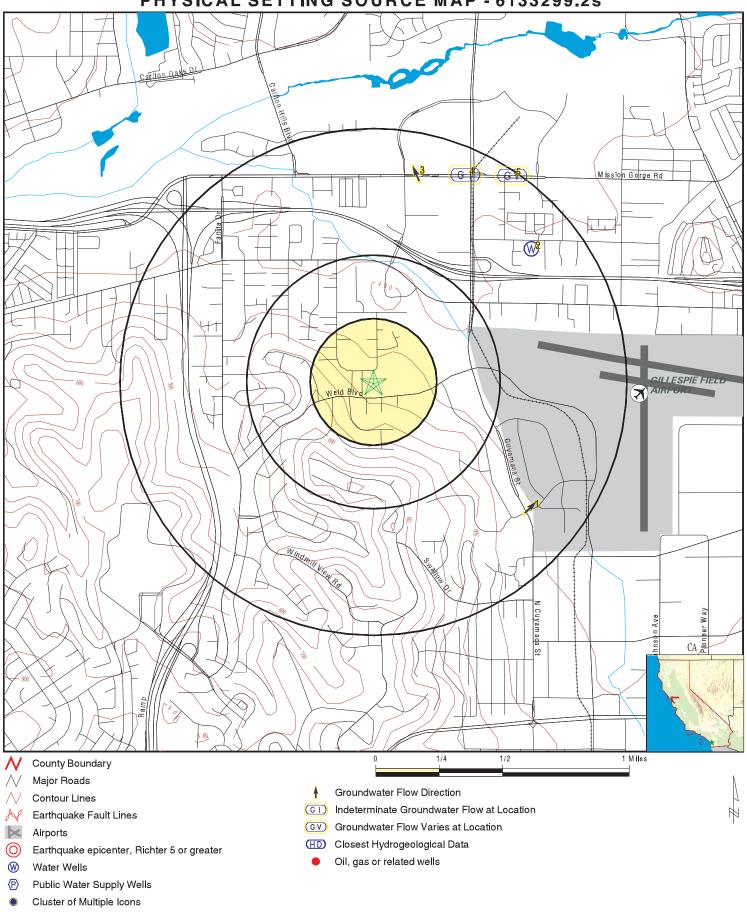
Note: PWS System location is not always the same as well location.

#### STATE DATABASE WELL INFORMATION

MAP ID No Wells Found WELL ID

LOCATION FROM TP

PHYSICAL SETTING SOURCE MAP - 6133299.2s



ADDRESS: 9463-9477A Slope Road Santee CA 92071	CLIENT: Royal Environmental Services CONTACT: John Royal INQUIRY #: 6133299.2s DATE: July 24, 2020 1:35 pm
	Copyright © 2020 EDR, Inc. © 2015 TomTom Rel. 2015.

## **GEOCHECK®- PHYSICAL SETTING SOURCE MAP FINDINGS**

Map ID Direction Distance Elevation					Database	EDR ID Number
1 SE 1/2 - 1 Mile Lower	Site ID: Groundwater Flow Shallow Water De Deep Water Depth Average Water De Date:	pth: 1:	Not Reported NE 13 29 Not Reported 04/08/1993		AQUIFLOW	34121
2 NE 1/2 - 1 Mile Lower					FED USGS	USGS40000129898
Organization Organization Monitor Loc Description: Drainage Ar Contrib Drai Aquifer: Formation T Construction Well Depth Well Hole D	n Name: :ation: : rea: inage Area: -ype: n Date: Units:	015S001W Not Report Not Report Not Report	eed eed Coastal Basin aquifers eed eed	nter Type: HUC: Drainage Area Units: Contrib Drainage Area Aquifer Type: Well Depth: Well Hole Depth:	Unts: Not F Not F Not F	0304 Reported Reported Reported Reported Reported
3 NNE 1/2 - 1 Mile Lower	Site ID: Groundwater Flow Shallow Water De Deep Water Dept Average Water De Date:	pth: 1:	Not Reported NNW Not Reported Not Reported 10 09/09/1988		AQUIFLOW	38454
4 NNE 1/2 - 1 Mile Lower	Site ID: Groundwater Flow Shallow Water De Deep Water Depth Average Water De Date:	pth: 1:	Not Reported Not Reported Not Reported 13 07/25/1988		AQUIFLOW	38759
5 NE 1/2 - 1 Mile Lower	Site ID: Groundwater Flow Shallow Water De Deep Water Depth Average Water De Date:	pth: 1:	Not Reported Varies 10.5 13 Not Reported 07/05/1995		AQUIFLOW	33855
1G NNE 1/2 - 1 Mile Lower	Site ID: Groundwater Flow Shallow Water De Deep Water Depth Average Water De Date:	pth: 1:	Not Reported NNW Not Reported Not Reported 10 09/09/1988		AQUIFLOW	38454

## **GEOCHECK®- PHYSICAL SETTING SOURCE MAP FINDINGS**

Map ID Direction Distance Elevation			Database	EDR ID Number
2G NNE 1/2 - 1 Mile Lower	Site ID: Groundwater Flow: Shallow Water Depth: Deep Water Depth: Average Water Depth: Date:	Not Reported Not Reported Not Reported Not Reported 13 07/25/1988	AQUIFLOW	38759
3G NE 1/2 - 1 Mile Lower	Site ID: Groundwater Flow: Shallow Water Depth: Deep Water Depth: Average Water Depth: Date:	Not Reported Varies 10.5 13 Not Reported 07/05/1995	AQUIFLOW	33855
4G SE 1/2 - 1 Mile Lower	Site ID: Groundwater Flow: Shallow Water Depth: Deep Water Depth: Average Water Depth: Date:	Not Reported NE 13 29 Not Reported 04/08/1993	AQUIFLOW	34121

## GEOCHECK® - PHYSICAL SETTING SOURCE MAP FINDINGS RADON

#### AREA RADON INFORMATION

State Database: CA Radon

Radon Test Results

Zipcode	Num Tests	> 4 pCi/L
92071	27	2

#### Federal EPA Radon Zone for SAN DIEGO County: 3

```
Note: Zone 1 indoor average level > 4 pCi/L.
: Zone 2 indoor average level >= 2 pCi/L and <= 4 pCi/L.
: Zone 3 indoor average level < 2 pCi/L.
```

Federal Area Radon Information for Zip Code: 92071

Number of sites tested: 1

Area	Average Activity	% <4 pCi/L	% 4-20 pCi/L	% >20 pCi/L
Living Area - 1st Floor	-0.100 pCi/L	100%	0%	0%
Living Area - 2nd Floor	Not Reported	Not Reported	Not Reported	Not Reported
Basement	Not Reported	Not Reported	Not Reported	Not Reported

#### **TOPOGRAPHIC INFORMATION**

USGS 7.5' Digital Elevation Model (DEM)

Source: United States Geologic Survey

EDR acquired the USGS 7.5' Digital Elevation Model in 2002 and updated it in 2006. The 7.5 minute DEM corresponds to the USGS 1:24,000- and 1:25,000-scale topographic quadrangle maps. The DEM provides elevation data with consistent elevation units and projection.

Current USGS 7.5 Minute Topographic Map Source: U.S. Geological Survey

#### HYDROLOGIC INFORMATION

Flood Zone Data: This data was obtained from the Federal Emergency Management Agency (FEMA). It depicts 100-year and 500-year flood zones as defined by FEMA. It includes the National Flood Hazard Layer (NFHL) which incorporates Flood Insurance Rate Map (FIRM) data and Q3 data from FEMA in areas not covered by NFHL.

Source: FEMA Telephone: 877-336-2627 Date of Government Version: 2003, 2015

NWI: National Wetlands Inventory. This data, available in select counties across the country, was obtained by EDR in 2002, 2005 and 2010 from the U.S. Fish and Wildlife Service.

State Wetlands Data: Wetland Inventory

Source: Department of Fish and Wildlife Telephone: 916-445-0411

#### HYDROGEOLOGIC INFORMATION

AQUIFLOW<sup>R</sup> Information System

Source: EDR proprietary database of groundwater flow information

EDR has developed the AQUIFLOW Information System (AIS) to provide data on the general direction of groundwater flow at specific points. EDR has reviewed reports submitted to regulatory authorities at select sites and has extracted the date of the report, hydrogeologically determined groundwater flow direction and depth to water table information.

#### **GEOLOGIC INFORMATION**

#### Geologic Age and Rock Stratigraphic Unit

Source: P.G. Schruben, R.E. Arndt and W.J. Bawiec, Geology of the Conterminous U.S. at 1:2,500,000 Scale - A digital representation of the 1974 P.B. King and H.M. Beikman Map, USGS Digital Data Series DDS - 11 (1994).

#### STATSGO: State Soil Geographic Database

Source: Department of Agriculture, Natural Resources Conservation Service (NRCS) The U.S. Department of Agriculture's (USDA) Natural Resources Conservation Service (NRCS) leads the national Conservation Soil Survey (NCSS) and is responsible for collecting, storing, maintaining and distributing soil survey information for privately owned lands in the United States. A soil map in a soil survey is a representation of soil patterns in a landscape. Soil maps for STATSGO are compiled by generalizing more detailed (SSURGO) soil survey maps.

SSURGO: Soil Survey Geographic Database

Source: Department of Agriculture, Natural Resources Conservation Service (NRCS) Telephone: 800-672-5559

SSURGO is the most detailed level of mapping done by the Natural Resources Conservation Service, mapping scales generally range from 1:12,000 to 1:63,360. Field mapping methods using national standards are used to construct the soil maps in the Soil Survey Geographic (SSURGO) database. SSURGO digitizing duplicates the original soil survey maps. This level of mapping is designed for use by landowners, townships and county natural resource planning and management.

## PHYSICAL SETTING SOURCE RECORDS SEARCHED

#### LOCAL / REGIONAL WATER AGENCY RECORDS

FEDERAL WATER WELLS

PWS: Public Water Systems

Source: EPA/Office of Drinking Water

Telephone: 202-564-3750

Public Water System data from the Federal Reporting Data System. A PWS is any water system which provides water to at least 25 people for at least 60 days annually. PWSs provide water from wells, rivers and other sources.

PWS ENF: Public Water Systems Violation and Enforcement Data

Source: EPA/Office of Drinking Water

Telephone: 202-564-3750

Violation and Enforcement data for Public Water Systems from the Safe Drinking Water Information System (SDWIS) after August 1995. Prior to August 1995, the data came from the Federal Reporting Data System (FRDS).

USGS Water Wells: USGS National Water Inventory System (NWIS) This database contains descriptive information on sites where the USGS collects or has collected data on surface water and/or groundwater. The groundwater data includes information on wells, springs, and other sources of groundwater.

STATE RECORDS

Water Well Database Source: Department of Water Resources Telephone: 916-651-9648

California Drinking Water Quality Database

Source: Department of Public Health

Telephone: 916-324-2319

The database includes all drinking water compliance and special studies monitoring for the state of California since 1984. It consists of over 3,200,000 individual analyses along with well and water system information.

#### **OTHER STATE DATABASE INFORMATION**

California Oil and Gas Well Locations

Source: Dept of Conservation, Geologic Energy Management Division Telephone: 916-323-1779 Oil and Gas well locations in the state.

California Earthquake Fault Lines

Source: California Division of Mines and Geology

The fault lines displayed on EDR's Topographic map are digitized quaternary fault lines prepared in 1975 by the United State Geological Survey. Additional information (also from 1975) regarding activity at specific fault lines comes from California's Preliminary Fault Activity Map prepared by the California Division of Mines and Geology.

#### RADON

State Database: CA Radon Source: Department of Public Health Telephone: 916-210-8558 Radon Database for California

Area Radon Information

Source: USGS Telephone: 703-356-4020

The National Radon Database has been developed by the U.S. Environmental Protection Agency

(USEPA) and is a compilation of the EPA/State Residential Radon Survey and the National Residential Radon Survey. The study covers the years 1986 - 1992. Where necessary data has been supplemented by information collected at private sources such as universities and research institutions.

## PHYSICAL SETTING SOURCE RECORDS SEARCHED

EPA Radon Zones Source: EPA Telephone: 703-356-4020 Sections 307 & 309 of IRAA directed EPA to list and identify areas of U.S. with the potential for elevated indoor radon levels.

#### OTHER

Airport Landing Facilities: Private and public use landing facilities Source: Federal Aviation Administration, 800-457-6656

Epicenters: World earthquake epicenters, Richter 5 or greater Source: Department of Commerce, National Oceanic and Atmospheric Administration

California Earthquake Fault Lines: The fault lines displayed on EDR's Topographic map are digitized quaternary fault lines, prepared in 1975 by the United State Geological Survey. Additional information (also from 1975) regarding activity at specific fault lines comes from California's Preliminary Fault Activity Map prepared by the California Division of Mines and Geology.

#### STREET AND ADDRESS INFORMATION

© 2015 TomTom North America, Inc. All rights reserved. This material is proprietary and the subject of copyright protection and other intellectual property rights owned by or licensed to Tele Atlas North America, Inc. The use of this material is subject to the terms of a license agreement. You will be held liable for any unauthorized copying or disclosure of this material.

**Slope Road** 9463-9477A Slope Road Santee, CA 92071

Inquiry Number: 6133299.5 July 27, 2020

# The EDR-City Directory Image Report



6 Armstrong Road Shelton, CT 06484 800.352.0050 www.edrnet.com

## **TABLE OF CONTENTS**

#### **SECTION**

**Executive Summary** 

Findings

**City Directory Images** 

*Thank you for your business.* Please contact EDR at 1-800-352-0050 with any questions or comments.

#### **Disclaimer - Copyright and Trademark Notice**

This Report contains certain information obtained from a variety of public and other sources reasonably available to Environmental Data Resources, Inc. It cannot be concluded from this Report that coverage information for the target and surrounding properties does not exist from other sources. NO WARRANTY EXPRESSED OR IMPLIED, IS MADE WHATSOEVER IN CONNECTION WITH THIS REPORT. ENVIRONMENTAL DATA RESOURCES, INC. SPECIFICALLY DISCLAIMS THE MAKING OF ANY SUCH WARRANTIES, INCLUDING WITHOUT LIMITATION, MERCHANTABILITY OR FITNESS FOR A PARTICULAR USE OR PURPOSE. ALL RISK IS ASSUMED BY THE USER. IN NO EVENT SHALL ENVIRONMENTAL DATA RESOURCES, INC. BE LIABLE TO ANYONE, WHETHER ARISING OUT OF ERRORS OR OMISSIONS, NEGLIGENCE, ACCIDENT OR ANY OTHER CAUSE, FOR ANY LOSS OR DAMAGE, INCLUDING. WITHOUT LIMITATION, SPECIAL, INCIDENTAL, CONSEQUENTIAL, OR EXEMPLARY DAMAGES. ANY LIABILITY ON THE PART OF ENVIRONMENTAL DATA RESOURCES, INC. IS STRICTLY LIMITED TO A REFUND OF THE AMOUNT PAID FOR THIS REPORT. Purchaser accepts this Report "AS IS". Any analyses, estimates, ratings, environmental risk levels or risk codes provided in this Report are provided for illustrative purposes only, and are not intended to provide, nor should they be interpreted as providing any facts regarding, or prediction orforecast of, any environmental risk for any property. Only a Phase I Environmental Site Assessment performed by an environmental professional can provide information regarding the environmental risk for any property. Additionally, the information provided in this Report is not to be construed as legal advice.

Copyright 2020 by Environmental Data Resources, Inc. All rights reserved. Reproduction in any media or format, in whole or in part, of any report or map of Environmental Data Resources, Inc. or its affiliates is prohibited without prior written permission.

EDR and its logos (including Sanborn and Sanborn Map) are trademarks of Environmental Data Resources, Inc. or its affiliates. All other trademarks used herein are the property of their respective owners.

## **EXECUTIVE SUMMARY**

#### DESCRIPTION

Environmental Data Resources, Inc.'s (EDR) City Directory Report is a screening tool designed to assist environmental professionals in evaluating potential liability on a target property resulting from past activities. EDR's City Directory Report includes a search of available city directory data at 5 year intervals.

#### **RECORD SOURCES**

EDR's Digital Archive combines historical directory listings from sources such as Cole Information and Dun & Bradstreet. These standard sources of property information complement and enhance each other to provide a more comprehensive report.

EDR is licensed to reproduce certain City Directory works by the copyright holders of those works. The purchaser of this EDR City Directory Report may include it in report(s) delivered to a customer. Reproduction of City Directories without permission of the publisher or licensed vendor may be a violation of copyright.



#### **RESEARCH SUMMARY**

The following research sources were consulted in the preparation of this report. A check mark indicates where information was identified in the source and provided in this report.

<u>Year</u>	Target Street	Cross Street	<u>Source</u>
2017	$\checkmark$	$\checkmark$	EDR Digital Archive
2014	$\checkmark$	$\checkmark$	EDR Digital Archive
2010	$\checkmark$	$\checkmark$	EDR Digital Archive
2005	$\checkmark$	$\checkmark$	EDR Digital Archive
2000	$\checkmark$	$\overline{\checkmark}$	EDR Digital Archive
1995	$\checkmark$	$\checkmark$	EDR Digital Archive
1992	$\checkmark$	$\overline{\checkmark}$	EDR Digital Archive
1986	$\checkmark$	$\checkmark$	Haines Criss-Cross Directory
1982	$\checkmark$	$\overline{\checkmark}$	Haines Criss-Cross Directory
1979	$\checkmark$	$\checkmark$	Haines Criss-Cross Directory
1975	$\checkmark$		Haines Criss-Cross Directory
1971	$\checkmark$		Haines Criss-Cross Directory
1964	$\checkmark$		Luskey Brothers
	$\checkmark$		Lusky Brothers
1960			Polk's City Directory
1955			Polk's City Directory

<b>EXECUTIVE</b>	SUMMARY
------------------	---------

<u>Year</u>

Target Street Cross Street

<u>Source</u>

## **FINDINGS**

#### TARGET PROPERTY STREET

pg A23

1971

9463-9477A Slope Road Santee, CA 92071

<u>Year</u>	<u>CD Image</u>	Source	
SLOPE RD			
1964	pg A24	Lusky Brothers	
1960	-	Polk's City Directory	Street not listed in Source
1955	-	Polk's City Directory	Street not listed in Source
<u>SLOPE ST</u>			
2017	pg A1	EDR Digital Archive	
2014	pg A3	EDR Digital Archive	
2010	pg A5	EDR Digital Archive	
2005	pg A7	EDR Digital Archive	
2000	pg A9	EDR Digital Archive	
1995	pg A11	EDR Digital Archive	
1992	pg A13	EDR Digital Archive	
1986	pg A15	Haines Criss-Cross Directory	
1982	pg A17	Haines Criss-Cross Directory	
1979	pg A19	Haines Criss-Cross Directory	
1975	pg A21	Haines Criss-Cross Directory	
1975	pg A22	Haines Criss-Cross Directory	

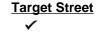
Haines Criss-Cross Directory

## FINDINGS

#### **CROSS STREETS**

<u>Year</u>	<u>CD Image</u>	Source	
WELD BLVD			
2017	pg. A2	EDR Digital Archive	
2014	pg. A4	EDR Digital Archive	
2010	pg. A6	EDR Digital Archive	
2005	pg. A8	EDR Digital Archive	
2000	pg. A10	EDR Digital Archive	
1995	pg. A12	EDR Digital Archive	
1992	pg. A14	EDR Digital Archive	
1986	pg. A16	Haines Criss-Cross Directory	
1982	pg. A18	Haines Criss-Cross Directory	
1979	pg. A20	Haines Criss-Cross Directory	
1975	-	Haines Criss-Cross Directory	Street not listed in Source
1971	-	Haines Criss-Cross Directory	Street not listed in Source
1964	-	Luskey Brothers	Street not listed in Source
1960	-	Polk's City Directory	Street not listed in Source
1955	-	Polk's City Directory	Street not listed in Source

**City Directory Images** 



-

Source EDR Digital Archive

## SLOPE ST 2017


9417	SHUNNARA, DAVE N
9418	RUELAS, ALICIA M
9428	ADAMSON, MICHAEL R
9432	GIVEN, STEPHANIE R
9433	MILES, KAREN E
9437	DEHESA, NATALIE
9440	ALEXANDER, ROY C
9443	GARCIA, WENCESLAO C
9456	JOHNSON, JULIA
9460	MILNICK, ANTHONY J
9463	OWENS, JASON
9464	REYNOLDS, MICHAEL K
9477	CLANCE, ANTHONY P
	CORINE, DIANGELA Y
	JARVIS, KEVIN E
	YOUSIF, BASHAR

-

Source EDR Digital Archive

## WELD BLVD 2017

- 1900 CODE 3 ELECTRICAL CUSTOM DECALS E L HOBBS INC GIBSON & BARNES FLIGHT SUITS MOELL MACHINE PALHEGYI DESIGNS
- 2201 NAGBY, RICHARD
- 2211 TOMA, AZHAR J



-

Source EDR Digital Archive

## SLOPE ST 2014

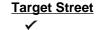
9410	OCCUPANT UNKNOWN,
9417	SHUNNARA, SANDY N
9418	RUELAS, ALICIA M
9428	ADAMSON, MICHAEL R
9432	OCCUPANT UNKNOWN,
9433	MILES, KAREN E
9437	OCCUPANT UNKNOWN,
9440	ALEXANDER, ROY C
9443	GARCIA, WENCESLAO C
9456	SUMMERS, RICK R
9459	ALLEN, BRAD
9460	KLATT, JOHN C
9463	OCCUPANT UNKNOWN,
9464	BOWEN, TAMMY L
9477	JARVIS, KEVIN E
	OCCUPANT UNKNOWN,

-

## WELD BLVD 2014

- 1900 CODE 3 ELECTRICAL
  E L HOBBS INC
  GIBSON & BARNES FLIGHT SUITS
  MOELL MACHINE
  PALHEGYI DESIGNS
  RACE CAR DYNAMICS
  2201 NAGBY, RICHARD
- 2201 NAGBY, RICHARD2211 OCCUPANT UNKNOWN,

6133299.5 Page: A4



-

Source EDR Digital Archive

## SLOPE ST 2010

9410 OCCUPANT UNKNOWN, 9417 SHUNNARA, SANDY N 9428 ADAMSON, MICHAEL R 9432 SNYDER, LINDSEY 9433 MILES, KAREN E 9437 OCCUPANT UNKNOWN, 9443 GARCIA, WENCESLAO C 9456 OCCUPANT UNKNOWN, 9459 OCCUPANT UNKNOWN, 9464 RICHARD, JED 9477 HOPKINS, ADAM JARVIS, ARTHUR S OCCUPANT UNKNOWN,

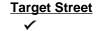
6133299.5 Page: A5

-

Source EDR Digital Archive

## WELD BLVD 2010

- 1900 CODE 3 ELECTRICAL GIBSON & BARNES GIBSON & BARNES FLIGHT SUIT PALHEGYI DESIGN RACE CAR DYNAMICS REYNOLDS MASON TOP NOTCH WAREHOUSE SOLUTIONS INC
- 2201 NAGBY, RICHARD
- 2211 PETER, SABAH A



-

Source EDR Digital Archive

## SLOPE ST 2005

9410	AVILA, JOSE A
9417	D N S MOBILE BOAT SERVICE
	DNS MOBILE BOAT SERVICE
	SHUNNARA, ISA
9428	ADAMSON, MICHAEL R
9432	OCCUPANT UNKNOWN,
9433	MILES, WALTER L
9437	OCCUPANT UNKNOWN,
9443	GARCIA, WENCESLAO C
9456	TRANSUE, TIFFANY E

MAHMOOD, MUKHTAR HOPKINS, ADAM

9459

9477

Source EDR Digital Archive

## WELD BLVD 2005

- 1756 FLETCHER HILLS DRIVING RANGE
- 1900 BOS PAUL HEAT TREATING
- BUCK COLLECTORS CLUB BUCK KNIVES INC

-

- 2201 NAGBY, RICHARD
- 2211 BROWN, EDDY R
- FUN BIKE SOLUTIONS LLC



-

Source EDR Digital Archive

## SLOPE ST 2000

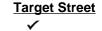
9410 MILES, EDWARD L 9417 OCCUPANT UNKNOWN, 9418 OCCUPANT UNKNOWN, 9428 ADAMSON, MICHAEL R 9432 OCCUPANT UNKNOWN, 9433 MILES, W L 9437 MARTIN, KAREN A 9440 OCCUPANT UNKNOWN, 9443 OCCUPANT UNKNOWN, 9456 PRATKO, MICHAEL E 9459 OCCUPANT UNKNOWN, Target Street

## WELD BLVD 2000

1756 FLETCHER HILLS GOLF RANGE

-

- 1840 SAN DIEGO COUNTY OF PARKS & RECREATION DEPARTMENT
- 1900 BOS PAUL HEAT TREATING BUCK COLLECTORS CLUB BUCK KNIVES INCORPORATED
- 2201 LUTHY, CHARLES L
- 2211 GAIPA, GAETANO A



-

Source EDR Digital Archive

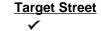
## SLOPE ST 1995

9410 BRILL, RICHARD
9428 ADAMSON, MICHAEL R
9432 HENDERSON, ROBERT J
9440 WEBER, CHARLES J
9456 FANTER, JACKIE
9459 ANCONA, CECI

## WELD BLVD 1995

- 1756 FLETCHER HILLS GOLF RANGE
- 1840 SAN DIEGO COUNTY PARKS & REC
- 1900 BUCK COLLECTORS CLUB PAUL BOS HEAT TREATING

-



-

Source EDR Digital Archive

## SLOPE ST 1992

9410 BRILL, RICHARD
9432 HENDERSON, ROBERT J
9440 WEBER, CHARLES J
9459 AVILA, RAFAEL

6133299.5 Page: A13

## WELD BLVD 1992

1756 FLETCHER HL GLF RNG

-

- 1840 SD CO PK&REC MNTC
- 1900 BOS PAUL HEAT TREAT
- BUCK KNIVES INC
- 2201 LUTHY, CHARLES L
- 2211 SMITH, RICHARD

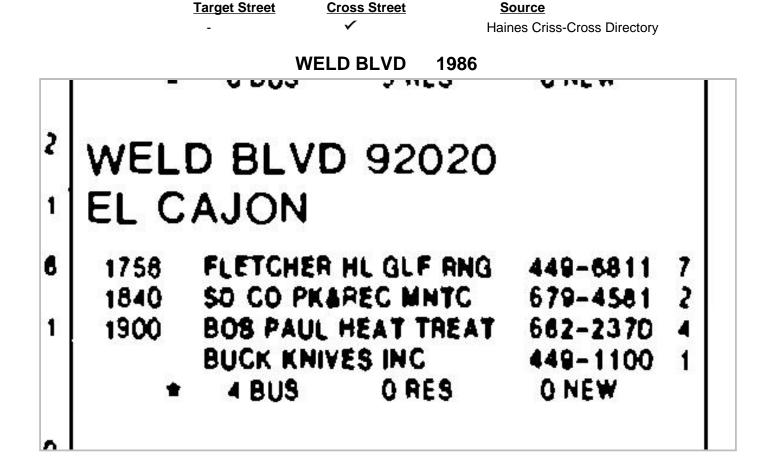
Target	Street
~	

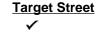
-

Source Haines Criss-Cross Directory

SLOPE ST 1986

SLOP	PE 9207	1 SAN	TEE	
9410	XXXX		00	1
94 18	XXXX		00	
9428	XXXX		00	1
9432	HENDERSON	ROBTJ	448-3585	
9433	XXXX		00	
9437	XXXX		00	
9440	WEBER CHA	S JOS	448-4846	
9456	BETTS MICH		562-2831	5
9459	CREAMER A		448-0902	
9463	TAYLOR S R	449-2463	5	
9466	MORRIS C M		448-5863	3 <del>7.</del> 8
9477	SHUNNARAH	449-4533	7	
*	0 BUS	12 RES	O NEW	





-

Source Haines Criss-Cross Directory

SLOPE ST 1982

SLOPE 92071	SANTEE
-------------	--------

9410	XXXX		00	
9418	XXXX	00		
9428	XXXX		00	
9432	HENOERSO	N ROBT J	448-3585	
9433	XXXX		00	
9437	ZIMMERLE	OAVID M	562-6660	+2
9440	WEBER CH	AS JOS	448-4846	
9456	NEVILLE R	00.8 8.00.000.8	562-4426	9
9459	CREAMER	ANCIL L	448-0902	4
9463	XXXX		00	
9466	MORRIS C	M	448-5863	
9477	SHUNNARA	_	449-4533	7
•	0 BUS	12 RES	1 NEW	

T	arg	get	Str	eet	

Cross Street  $\checkmark$ 

Source Haines Criss-Cross Directory

7

1

WELD BLVD 1982

## **WELD BLVD 92020** EL CAJON 1756 FLETCNER NL GLF RNG 449-8311 1840 SD CO PKS MNTNC NDO S79-4581+2 449-1100 1900 BUCK KNIVES INC 3 BUS 0 RES 1 NEW \*

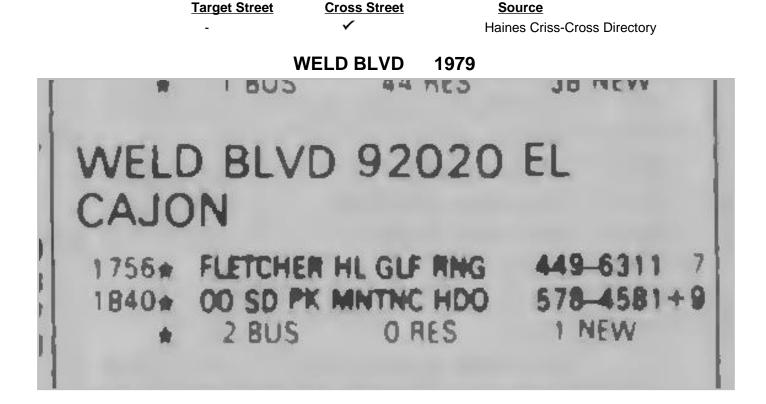


-

<u>Source</u> Haines Criss-Cross Directory

SLOPE ST 1979

9410	XXXX	00
9418	XXXX	00
9428	XXXX	00
9432	HENDERSON ROBT J	448-3585
9433	XXXX	00
9437	BELL CURTIS A	449-5482
9440	WEBER CHAS JOS	448-4846
9456	NEVILLE R	562-4426+
9459	CREAMER ANCIL L	448-0902
9463	XXXX	00
9466	MORRIS C M	448-5863
9477	SHUNNARAH ISA	449-4533
	O BUS 12 RES	1 NEW



Target Street Cross Street **Source**  $\checkmark$ Haines Criss-Cross Directory SLOPE ST 1975 SLOPE 92071 SANTEE 448-6243 1 941D FISH BYRON 9418 STRAHAN RILEY P 448-5156 9428\*JUNIPER WHLSL NRSRY449-3241 4 9432 HENOERSON ROBT J 448-3585 00 9433 XXXX 9437 BELL CURTIS R 449-5482 4

	]	Target S ✓	<u>Street</u>	<u>Cross</u> -	<u>Street</u>		Source Haines Criss-0	Cross Directory	
				SLOPE	ST	1975			
	PE					ç	2071	CONT.	-
944D	WE	BER	CH	A S	<b>J</b> 0	S	44	8-4846	
9459	CRI	EAN	1ER	ANC	IL.	L	44	8-0902	4
9463	GAI	RON	IE R	FRA	NK		44	8-5240	
9466	MOI	RR	S C	M			44	8-5863	
	•	1	803	5	9	RES	5	D NEW	

Target Street ✓ Cross Street

Source Haines Criss-Cross Directory

SLOPE ST 1971

# SLOPE 92071 SANTEE

```
5410 FISH BYRON
                       448-6243+1
9418 STRAHAN MAUDIE MRS 448-5156
     STRAHAN RILEY P 448-5156
9428 CARROLL RC8T J 448-5712+1
9432 HENCERSON ROST J 448-3585
9433 BIELKE JACK D
                       448-4134
9437 PARTAIN GEO EDH
                       448-2932
5440 WEBER CHAS JOS
                       448-4846
9459 TAYLOR BONNIE L
                       449-1587
                                0
     TAYLOR ROST T
                       449-1587
                                0
9463 GAPONER FRANK
                       448-5240
9466 MORRIS C M
                       448-5863
        O BUS
               12 RES
    #
                         2 NEW
```



....

-

<u>Source</u> Lusky Brothers

SLOPE RD 1964

WC	PE PL, E (SAN) - FROM I BL DF 9432 N ATLAS VIEW DR,	.K
EA		
8540	*Schmitt KH 448-	504
8554	*Marten DW 448-	117
8562	Morris EL 448-	483
	*Lumphrey NL Mrs 448-	
9418	*Strahan RP 448-	515
9428	*Nuttall CR	0100
9432	Frazier BJ Mrs 448-	0369
9433	*Painter DT448-	4951
9440	*Weber CJ 448-	4846
9456	*Loutzenhiser AF 448-4	4445
9466	*Morris CM	5863
9477	*Garderner CF 448-	5240
	*****	0210

Slope Road 9463-9477A Slope Road Santee, CA 92071

Inquiry Number: 6133299.3 July 24, 2020

## **Certified Sanborn® Map Report**



6 Armstrong Road, 4th floor Shelton, CT 06484 Toll Free: 800.352.0050 www.edrnet.com

# 07/24/20 Site Name: Client Name: Slope Road Royal Environmental Services 9463-9477A Slope Road 4704 50th Street Santee, CA 92071 SanDiego, CA 92115 EDR Inquiry # 6133299.3 Contact: John Royal

The Sanborn Library has been searched by EDR and maps covering the target property location as provided by Royal Environmental Services were identified for the years listed below. The Sanborn Library is the largest, most complete collection of fire insurance maps. The collection includes maps from Sanborn, Bromley, Perris & Browne, Hopkins, Barlow, and others. Only Environmental Data Resources Inc. (EDR) is authorized to grant rights for commercial reproduction of maps by the Sanborn Library LLC, the copyright holder for the collection. Results can be authenticated by visiting www.edrnet.com/sanborn.

The Sanborn Library is continually enhanced with newly identified map archives. This report accesses all maps in the collection as of the day this report was generated.

#### Certified Sanborn Results:

Certification # 1A70-4349-A858

PO# NA

Project Slope Road

#### **UNMAPPED PROPERTY**

This report certifies that the complete holdings of the Sanborn Library, LLC collection have been searched based on client supplied target property information, and fire insurance maps covering the target property were not found.



Sanborn® Library search results Certification #: 1A70-4349-A858

The Sanborn Library includes more than 1.2 million fire insurance maps from Sanborn, Bromley, Perris & Browne, Hopkins, Barlow and others which track historical property usage in approximately 12,000 American cities and towns. Collections searched:

Library of Congress	
---------------------	--

University Publications of America

EDR Private Collection

The Sanborn Library LLC Since 1866™

#### Limited Permission To Make Copies

Royal Environmental Services (the client) is permitted to make up to FIVE photocopies of this Sanborn Map transmittal and each fire insurance map accompanying this report solely for the limited use of its customer. No one other than the client is authorized to make copies. Upon request made directly to an EDR Account Executive, the client may be permitted to make a limited number of additional photocopies. This permission is conditioned upon compliance by the client, its customer and their agents with EDR's copyright policy; a copy of which is available upon request.

#### **Disclaimer - Copyright and Trademark Notice**

This Report contains certain information obtained from a variety of public and other sources reasonably available to Environmental Data Resources, Inc. It cannot be concluded from this Report that coverage information for the target and surrounding properties does not exist from other sources. NO WARRANTY EXPRESSED OR IMPLIED, IS MADE WHATSOEVER IN CONNECTION WITH THIS REPORT. ENVIRONMENTAL DATA RESOURCES, INC. SPECIFICALLY DISCLAIMS THE MAKING OF ANY SUCH WARRANTIES, INCLUDING WITHOUT LIMITATION, MERCHANTABILITY OR FITNESS FOR A PARTICULAR USE OR PURPOSE. ALL RISK IS ASSUMED BY THE USER. IN NO EVENT SHALL ENVIRONMENTAL DATA RESOURCES, INC. BE LIABLE TO ANYONE, WHETHER ARISING OUT OF ERRORS OR OMISSIONS, NEGLIGENCE, ACCIDENT OR ANY OTHER CAUSE, FOR ANY LOSS OF DAMAGE, INCLUDING, WITHOUT LIMITATION, SPECIAL, INCIDENTAL, CONSEQUENTIAL, OR EXEMPLARY DAMAGES. ANY LIABILITY ON THE PART OF ENVIRONMENTAL DATA RESOURCES, INC. IS STRICTLY LIMITED TO A REFUND OF THE AMOUNT PAID FOR THIS REPORT. Purchaser accepts this Report "AS IS". Any analyses, estimates, ratings, environmental risk levels or risk codes provided in this Report are provided for illustrative purposes only, and are not intended to provide, nor should they be interpreted as providing any facts regarding, or prediction or forecast of, any environmental risk for any property. Only a Phase I Environmental Site Assessment performed by an environmental professional can provide information regarding the environmental risk for any property. Additionally, the information provide in this Report is not to be construed as legal advice.

Copyright 2020 by Environmental Data Resources, Inc. All rights reserved. Reproduction in any media or format, in whole or in part, of any report or map of Environmental Data Resources, Inc., or its affiliates, is prohibited without prior written permission.

EDR and its logos (including Sanborn and Sanborn Map) are trademarks of Environmental Data Resources, Inc. or its affiliates. All other trademarks used herein are the property of their respective owners.